

dedect Department:

Economic Development, Environment, Conservation and Tourism North West Provincial Government REPUBLIC OF SOUTH AFRICA



AgriCentre Building Cnr. Dr. James Moroka & Stadium Rd Private Bag X2039 MMABATHO 2735 www.nwpg.gov.za

#### CHIEF DIRECTORATE: ENVIRONMENTAL SERVICES DIRECTORATE: ENVIRONMENTAL QUALITY MANAGEMENT

Enquiries: Ouma Skosana Tel: +27 (18) 389 5156 Email: <u>oskosana@nwpg.gov.za</u> Fax: +27(18) 384 0104

#### DETAILS AND EXPERTISE OF SPECIALIST AND DECLARATION OF INTEREST

(For official use only)

File Reference Number: NEAS Reference Number:

Date Received:

Application for authorisation in terms of the National Environmental Management Act, 1998 (Act No. 107 of 1998), as amended and the Environmental Impact Assessment Regulations, 2014

#### **PROJECT TITLE**

Rustenburg Base Metals Refinery Bulk Chemical Storage Facility Relocation Project

#### 1. Details of Specialist

| i. Details of opecialist             |   |                         |                |  |  |  |
|--------------------------------------|---|-------------------------|----------------|--|--|--|
| Type of Specialist:                  | Heritage Resources Management Consultant  |                         |                |  |  |  |
| Company Name:                        | Digby Wells Environmental   |                         |                |  |  |  |
| Contact person:                      | Shannon Hardwick  |                         |                |  |  |  |
| Postal address:                      | Private Bag X10046, Randburg  |                         |                |  |  |  |
| Postal code:                         | 2125  | Cell:                   | (083) 554 7808 |  |  |  |
| Telephone:                           | (011) 789 9495  | Fax:                    | (011) 789 9498 |  |  |  |
| E-mail:                              | Shannon.hardwick@digbywells.com   |                         |                |  |  |  |
| Professional affiliation(s) (if any) | Association of Southern African Professional Archaeologists (ASAPA), International Council on |                         |                |  |  |  |
|                                      | Monuments and Sites (ICOMOS)  |                         |                |  |  |  |
|                                      |   |                         |                |  |  |  |
| Project Consultant:                  | SRK Consulting (Pty) Ltd  |                         |                |  |  |  |
| Contact person:                      | Ndomupei Masawi   |                         |                |  |  |  |
| Postal address:                      | P O Box 35290, Menlo Park   |                         |                |  |  |  |
| Postal code:                         | 0102  | 0102 Cell: 082 379 5716 |                |  |  |  |
| Telephone:                           | 012 361 9812  | Fax:                    | 012 361 9921   |  |  |  |
| E-mail:                              | nmasawi@srk.co.za   | h                       | •              |  |  |  |







#### 2. Expertise of the Specialist including Curriculum vitae (Appendix 6 (1)(a)(ii) of EIA Regulations, 2014)

Shannon joined the Digby Wells team in May 2017 as a Heritage Management Intern and has most recently been appointed as a Heritage Resources Management Consultant. Shannon is an archaeologist who obtained a Master of Science (MSc) degree from the University of the Witwatersrand in 2013, specialising in historical archaeobotany in the Limpopo Province. She is a published co-author of one paper in Journal of Ethnobiology.

Since joining Digby Wells, Shannon has gained generalist experience through the compilation of various heritage assessments, including Heritage Scoping Reports (HSRs), HIAs, Heritage Basic Assessment Reports (HBARs) and Section 34 permit applications. Her other experience includes compiling a Community Health, Safety and Security Management Plan (CHSSMP) and various social baselines. Shannon's experience in the field includes pre-disturbance surveys in South Africa, Malawi and the Democratic Republic of the Congo and fieldwork in Malawi.

CV attached

Details and Expertise of Specialist and Declaration of Interest EIA Regulations, 2014



#### 3. Declaration by Specialist

I,---<u>Shannon Hardwick</u>-----( Name of Specialist) of -<u>Digby Wells Environmental</u>----(name of company) declare that;

- I act as an independent specialist in this application.
- I will perform the work relating to the application in an objective manner, even if this results in views and findings that are not favourable to the applicant.
- there are no circumstances that may compromise my objectivity in performing such work;
- I have expertise in conducting the specialist report relevant to this application, including knowledge of the Act, Regulations and any guidelines that have relevance to the proposed activity;
- I will comply with the Act, Regulations and all other applicable legislation;
- I have no, and will not engage in, conflicting interests in the undertaking of the activity;
- I undertake to disclose to the applicant/ Environmental Assessment Practitioner appointed by applicant and the competent authority all material information in my possession that reasonably has or may have the potential of influencing any decision to be taken with respect to the application by the competent authority; and the objectivity of any report, plan or document to be prepared by myself for submission to the competent authority;
- all the particulars furnished by me in this form are true and correct; and
- I realise that a false declaration is an offence in terms of Regulation 48 and is punishable in terms of Section 48B(2) of the Act.

Signature of the specialist

**Digby Wells Environmental** 

Name of company (if applicable)

07 December 2020

Date

Signature of the Commissioner of Oaths

2020 Decei

Date

torner

Designation

Official stamp:

**TUCY STEVENS** COMMISSIONER OF OATHS DIGBY WELLS HOUSE TURNBERRY OFFICE PARK 48 GROSVENOR ROAD ,BRYANSTON TEL: 011 789-9495

Details and Expertise of Specialist and Declaration of Interest EIA Regulations, 2014

Towards sustainable development and financial accountability in all our communities





Miss Shannon Hardwick Heritage Resources Management Consultant Social and Heritage Services Digby Wells Environmental

## **1** Education

| Date | Degree(s) or Diploma(s) obtained | Institution                     |
|------|----------------------------------|---------------------------------|
| 2013 | MSc (Archaeology)                | University of the Witwatersrand |
| 2010 | BSc (Honours) (Archaeology)      | University of the Witwatersrand |
| 2009 | BSc                              | University of the Witwatersrand |
| 2006 | Matric                           | Rand Park High School           |

## 2 Language Skills

| Language  | Written   | Spoken    |
|-----------|-----------|-----------|
| English   | Excellent | Excellent |
| Afrikaans | Fair      | Basic     |

## 3 Employment

| Period          | Company                         | Title/position  |
|-----------------|---------------------------------|---|
| 2019 to Present | Digby Wells Environmental       | Heritage Resources Management<br>Consultant           |
| 2017 to 2019    | Digby Wells Environmental       | Assistant Heritage Resources<br>Management Consultant |
| 2017 to 2017    | Digby Wells Environmental       | Social and Heritage Services Intern                   |
| 2016 to 2017    | Tarsus Academy                  | Facilitator   |
| 2011 to 2016    | University of the Witwatersrand | Teaching Assistant                                    |
| 2011            | University of the Witwatersrand | Collections Assistant                                 |



## 4 **Experience**

I joined the Digby Wells team in May 2017 as a Heritage Management Intern and has most recently been appointed as a Heritage Resources Management Consultant. I am an archaeologist and obtained a Master of Science (MSc) degree from the University of the Witwatersrand in 2013, specialising in historical archaeobotany in the Limpopo Province. I am a published co-author of one paper in *Journal of Ethnobiology*.

Since joining Digby Wells, I have gained generalist experience through the compilation of various heritage assessments, including Notification of Intent to Develop (NIDs), Heritage Scoping Reports (HSRs), Heritage Impact Assessment (HIA) reports, Heritage Basic Assessment Reports (HBARs) and permit applications to undertake permitted activities in terms of Sections 34 and 35 of the National Heritage Resources Act, 1999 (Act No. 25 of 1999) (NHRA). I have also obtained experience in compiling socio-economic documents, including a Community Health, Safety and Security Management Plan (CHSSMP) and social baselines and data analysis for Projects in South Africa, Malawi, Mali and Sierra Leone. My fieldwork experience includes heritage pre-disturbance surveys in South Africa, Malawi and the Democratic Republic of the Congo and social fieldwork in Malawi.

I am a registered member of the Association of Southern African Professional Archaeologists (ASAPA) and the International Council on Monuments and Sites (ICOMOS).

## 5 **Project Experience**

My project experience is listed in the table below.

| Project Title  | Name of Client                   |                                   | Date of | Project /<br>Experience<br>Description      |
|--|----------------------------------|-----------------------------------|---------|---|
| Environmental Authorisation<br>for the Dagsoom Coal Mining<br>Project near Ermelo,<br>Mpumalanga Province      | Dagsoom Coal<br>Mining (Pty) Ltd | Ermelo,<br>Mpumalanga<br>Province | Ongoing | Heritage Impact<br>Assessment               |
| Regional Tailings Storage<br>Facility Heritage Mitigations   | Ergo Mining (Pty)<br>Ltd         | Randfontein,<br>Gauteng           | Ongoing | Section 34 Permit<br>Application<br>Process |
| Weltervreden Mine<br>Environmental Authorisation,<br>Water Use Licence and Mining<br>Right Application Project | Mbuyelo Group<br>(Pty) Ltd       | Belfast,<br>Mpumalanga            | Ongoing | Heritage Impact<br>Assessment               |

#### **Project Experience**



| Project Title  | Name of Client  | Project<br>Location                                     | Date of<br>Completion | Project /<br>Experience<br>Description                 |
|--|---|---|-----------------------|--|
| Environmental Authorisation<br>for the proposed Lephalale<br>Pipeline Project, Limpopo<br>Province                                     | MDT Environmental<br>(Pty) Ltd  | Lephalale,<br>Limpopo<br>Province                       | 2019                  | Notification of<br>Intent to Develop                   |
| Heritage Resources<br>Management Process Update<br>for the Exxaro Matla Mine   | Exxaro Coal<br>Mpumalanga (Pty)<br>Ltd  | Kriel,<br>Mpumalanga<br>Province                        | 2019                  | Heritage Site<br>Management<br>Plan Update             |
| Environmental Authorisation<br>for the proposed Musina-<br>Makhado Special Economic<br>Zone Development Project,<br>Limpopo Province   | Limpopo Economic<br>Development<br>Agency   | Vhembe District<br>Municipality,<br>Limpopo<br>Province | Ongoing               | Heritage Impact<br>Assessment<br>Project<br>Management |
| Songwe Hills Rare Earth<br>Elements Project  | Mkango Resources<br>Limited   | Phalombe<br>District, Malawi                            | Ongoing               | Heritage Impact<br>Assessment                          |
| Elandsfontein Colliery Burial<br>Grounds and Graves Chance<br>Finds  | Anker Coal and<br>Mineral Holdings<br>SA (Pty) Ltd<br>Elandsfontein<br>Colliery (Pty) Ltd | Clewer,<br>Emalahleni,<br>Mpumalanga<br>Province        | December<br>2018      | Site Inspection<br>Project<br>Management               |
| Environmental Authorisation<br>Process to Decommission a<br>Conveyor Belt Servitude, Road<br>and Quarry at Twistdraai East<br>Colliery | Sasol Mining (Pty)<br>Ltd   | Secunda,<br>Mpumalanga<br>Province                      | Ongoing               | Notification of<br>Intent to Develop                   |
| Environmental and Social<br>Impact Assessment for the<br>Bougouni Lithium Project, Mali  | Future Minerals<br>S.A.R.L.   | Bougouni, Mali  | Ongoing               | Heritage Impact<br>Assessment                          |
| Environmental Authorisation<br>for the Nomalanga Estates<br>Expansion Project, KwaZulu-<br>Natal                                       | Nomalanga<br>Property Holdings<br>(Pty) Ltd   | Greytown.<br>KwaZulu-Natal                              | Ongoing               | Heritage Impact<br>Assessment                          |
| Environmental Authorisation<br>for the Temo Mine proposed<br>Rail, Road and Pipeline<br>Development, Limpopo<br>Province               | Temo Coal Mining<br>(Pty) Ltd   | Lephalale,<br>Limpopo<br>Province                       | Ongoing               | Heritage Impact<br>Assessment                          |



| Project Title   | Name of Client                         | Project<br>Location                                      | Date of<br>Completion | Project /<br>Experience<br>Description                   |
|---|--|--|-----------------------|--|
| Gorumbwa RAP Audit  | Randgold<br>Resources Limited          | Kibali Sector,<br>Democratic<br>Republic of the<br>Congo | December<br>2018      | Resettlement<br>Action Plan Audit                        |
| Sasol Sigma Defunct Colliery<br>Surface Mitigation Project:<br>Proposed Rover Diversion and<br>Flood Protection Berms   | Sasol Mining (Pty)<br>Ltd              | Sasolburg, Free<br>State Province                        | November<br>2018      | Notification of<br>Intent to Develop                     |
| Basic Assessment and<br>Regulation 31 Amendment /<br>Consolidation for Sigma<br>Colliery: Mooikraal and Sigma<br>Colliery: 3 Shaft                                | Sasol Mining (Pty)<br>Ltd              | Sasolburg, Free<br>State Province                        | Ongoing               | Notification of<br>Intent to Develop                     |
| Sasol Mining Sigma Colliery<br>Ash Backfilling Project,<br>Sasolburg, Free State<br>Province  | Sasol Mining (Pty)<br>Ltd              | Sasolburg, Free<br>State Province                        | July 2018             | Heritage Basic<br>Assessment<br>Report Update            |
| Constructed Landfill Site for<br>the Sierra Rutile Limited<br>Mining Operation, Southern<br>Province, Sierra Leone  | Sierra Rutile<br>Limited               | Southern<br>Province, Sierra<br>Leone                    | May 2019              | Social Impact<br>Assessment                              |
| Environmental Impact<br>Assessment for the Klipspruit<br>Colliery Water Treatment Plant<br>and associated pipeline,<br>Mpumalanga                                 | South32 SA Coal<br>Holdings (Pty) Ltd  | Ogies,<br>Mpumalanga<br>Province                         | Ongoing               | Notification of<br>Intent to Develop;<br>Social baseline |
| Proposed construction of a<br>Water Treatment Plant and<br>associated infrastructure for<br>the Treatment of Mine-Affected<br>Water at the Kilbarchan<br>Colliery | Eskom Holdings<br>SOC Limited          | Newcastle,<br>KwaZulu-Natal<br>Province                  | Ongoing               | Heritage Impact<br>Assessment                            |
| Belfast Implementation Project  | Exxaro Coal<br>Mpumalanga (Pty)<br>Ltd | Belfast,<br>Mpumalanga<br>Province                       | Ongoing               | Section 34 Permit<br>Application                         |



| Project Title  | Name of Client   | Project<br>Location                     | Date of<br>Completion | Project /<br>Experience<br>Description   |
|--|--|---|-----------------------|--|
| Newcastle Landfill Project   | GCS Water and<br>Environmental<br>Consultants                  | Newcastle,<br>KwaZulu-Natal             | March 2019            | Heritage Impact<br>Assessment  |
| NHRA Section 34 Permit<br>Application process for the<br>Davin and Queens Court<br>Buildings on Erf 173 and 174,<br>West Germiston, Gauteng<br>Province                                | IDC Architects   | Johannesburg,<br>Gauteng<br>Province    | May 2018              | Section 34 Permit<br>Application<br>Process  |
| Basic Assessment and<br>Environmental Management<br>Plan for the Proposed pipeline<br>from the Mbali Colliery to the<br>Tweefontein Water<br>Reclamation Plant,<br>Mpumalanga Province | HCI Coal (Pty) Ltd<br>Mbali Colliery                           | Ogies,<br>Mpumalanga<br>Province        | February<br>2018      | Heritage Basic<br>Assessment<br>Report   |
| The South African Radio<br>Astronomy Observatory<br>Square Kilometre Array<br>Heritage Impact Assessment<br>and Conservation<br>Management Plan Project                                | The South African<br>Radio Astronomy<br>Observatory<br>(SARAO) | Carnarvon,<br>Northern Cape<br>Province | July 2018             | Heritage Impact<br>Assessment;<br>Conservation<br>Management<br>Plan                   |
| Environmental Impact<br>Assessment for the proposed<br>Future Developments within<br>the Sun City Resort Complex   | Sun International<br>(Pty) Ltd                                 | Rustenburg,<br>North West<br>Province   | Ongoing               | Heritage Impact<br>Assessment<br>Conservation<br>Management<br>Plan<br>Social Baseline |
| Environmental Fatal Flaw<br>Analysis for the Mabula Filling<br>Station   | Mr van den Bergh   | Waterberg,<br>Limpopo<br>Province       | November<br>2017      | Fatal Flaw<br>Analysis   |
| Environmental Impact<br>Assessment for the Blyvoor<br>Gold Mining Project near<br>Carletonville, Gauteng<br>Province   | Blyvoor Gold<br>Capital (Pty) Ltd                              | Carletonville,<br>Gauteng               | Ongoing               | Notification of<br>Intent to Develop;<br>Social Baseline                               |



| Project Title   | Name of Client                         | Project<br>Location                      | Date of<br>Completion | Project /<br>Experience<br>Description                            |
|---|--|--|-----------------------|---|
| Heritage Resources<br>Management Process for the<br>Exxaro Matla Mine   | Exxaro Coal<br>Mpumalanga (Pty)<br>Ltd | Kriel,<br>Mpumalanga<br>Province         | October<br>2018       | Heritage Impact<br>Assessment                                     |
| Liwonde Additional Studies  | Mota-Engil Africa                      | Liwonde,<br>Malawi                       | June 2018             | Community<br>Health, Safety<br>and Security<br>Management<br>Plan |
| Environmental Impact<br>Assessment for the Millsite<br>TSF Complex  | Sibanye-Stillwater                     | Randfontein,<br>Gauteng                  | December<br>2017      | Heritage Impact<br>Assessment                                     |
| Heritage Resources<br>Management Process for the<br>Portion 296 of the farm<br>Zuurfontein 33 IR Proposed<br>Residential Establishment<br>Project | Shuma Africa<br>Projects (Pty) Ltd     | Ekurhuleni<br>(Johannesburg),<br>Gauteng | June 2017             | Notification of<br>Intent to Develop                              |
| NHRA Section 35<br>Archaeological Investigations,<br>Lanxess Chrome Mine, North-<br>West Province   | Lanxess Chrome<br>Mine (Pty) Ltd       | Rustenburg,<br>North West<br>Province    | August 2017           | Archaeological<br>Phase 2<br>Mitigation                           |
| Environmental and Social Input<br>for the Pre-Feasibility Study   | Birimium Gold                          | Bougouni, Mali                           | October<br>2018       | Pre-Feasibility<br>Study; Heritage<br>Impact<br>Assessment        |

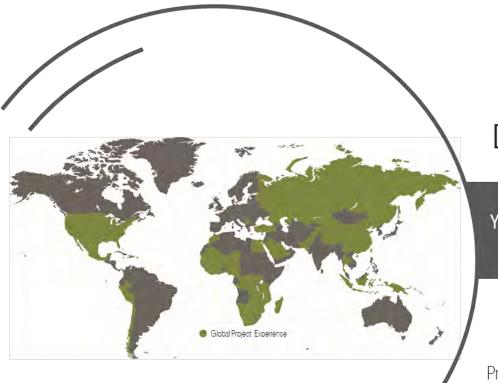
# 6 Professional Registration

| Position | Professional Body   | Member Number |
|----------|---|---------------|
| Member   | Association of Southern African Professional Archaeologists (ASAPA) | 451           |
| Member   | International Council on Monuments and Sites (ICOMOS)               | 38048         |



## 7 **Publications**

Esterhuysen, A.B. & Hardwick, S.K. 2017. Plant remains recovered from the 1854 siege of the Kekana Ndebele, Historic Cave, Makapan Valley, South Africa. *Journal of Ethnobiology* 37(1): 97-119.





Your Preferred Environmental and Social Solutions Partner

Providing innovative and sustainable solutions throughout the resources sector

# Heritage Resources Management Process for the Rustenburg Base Metals Refinery Bulk Chemical Storage Facility Relocation Project, North West Province

## **Heritage Impact Assessment**

Prepared for: SRK Consulting (South Africa) Pty Ltd Project Number: SRK6560

November 2020

Digby Wells and Associates (South Africa) (Pty) Ltd Company Registration: 2010/008577/07 Turnberry Office Park, Digby Wells House. 48 Grosvenor Road, Bryanston,2191 Phone: +27 (0) 11 789 9495 Fax: +27 (0) 11 789 9495 E-mail: info@digbywells.com Website: www.digbywells.com Directors: J Leaver (Chairman)\*, NA Mehlomakulu\*, A Mpelwane, DJ Otto, M Rafundisani \*Non-Executive



## This document has been prepared by Digby Wells Environmental.

| Report Type:  | Heritage Impact Assessment   |
|---------------|--|
| Project Name: | Heritage Resources Management Process for the Rustenburg<br>Base Metals Refinery Bulk Chemical Storage Facility<br>Relocation Project, North West Province |
| Project Code: | SRK6560  |

| Name  | Responsibility                               | Signature | Date     |
|---|--|-----------|----------|
| Shannon Hardwick<br>HRM Consultant<br>ASAPA Member: 451                                       | Pre-disturbance Survey<br>Report Compilation | Andwele   | November |
| Justin du Piesanie<br>Divisional Manager: Social and<br>Heritage Services<br>ASAPA Member 270 | Technical Review                             | Cillosani | 2020     |

This report is provided solely for the purposes set out in it and may not, in whole or in part, be used for any other purpose without Digby Wells Environmental prior written consent.





# DETAILS AND DECLARATION OF THE SPECIALIST

Digby Wells and Associates (South Africa) (Pty) Ltd

# Contact person: Shannon HardwickDigby Wells HouseTel: 011 789 9495Turnberry Office ParkFax: 011 789 949848 Grosvenor RoadE-mail: shannon.hardwick@digbywells.comBryanston2191

| Full name:          | Shannon Hardwick                         |
|---------------------|--|
| Title/ Position:    | Heritage Resources Management Consultant |
| Qualification(s):   | Master of Science (MSc) Archaeology      |
| Experience (years): | 3 years                                  |
| Registration(s):    | ASAPA, ICOMOS                            |

I, Shannon Hardwick, declare that: -

- I act as the independent specialist in this application;
- I will perform the work relating to the application in an objective manner, even if this results in views and findings that are not favourable to the applicant;
  - I declare that there are no circumstances that may compromise my objectivity in performing such work;
  - I have expertise in conducting the specialist report relevant to this application, including knowledge of the Act, Regulations and any guidelines that have relevance to the proposed activity;
- I will comply with the Act, Regulations and all other applicable legislation;
- I have no, and will not engage in, conflicting interests in the undertaking of the activity;
- I undertake to disclose to the applicant and the competent authority all material information in my possession that reasonably has or may have the potential of influencing - any decision to be taken with respect to the application by the competent authority; and - the objectivity of any report, plan or document to be prepared by myself for submission to the competent authority;
- All the particulars furnished by me in this form are true and correct; and
- I realise that a false declaration is an offence in terms of regulation 48 and is punishable in terms of section 24F of the Act.

faduch

November 2020

Signature of the Specialist

Date

DIGBY WELLS ENVIRONMENTAL www.digbywells.com



Findings, recommendations and conclusions provided in this report are based on the best available scientific methods and the author's professional knowledge and information at the time of compilation. Digby Wells employees involved in the compilation of this report, however, accept no liability for any actions, claims, demands, losses, liabilities, costs, damages and expenses arising from or in connection with services rendered, and by the use of the information contained in this document.

No form of this report may be amended or extended without the prior written consent of the author and/or a relevant reference to the report by the inclusion of an appropriately detailed citation.

Any recommendations, statements or conclusions drawn from or based on this report must clearly cite or make reference to this report. Whenever such recommendations, statements or conclusions form part of a main report relating to the current investigation, this report must be included in its entirety.



SRK6560

# **EXECUTIVE SUMMARY**

Anglo American Platinum Limited (hereinafter Anglo) operates the Rustenburg Base Metals Refinery (RMBR) near Rustenburg in the North West Province. RMBR requires chemical reagents to undertake the current operations; these are received at, stored in and distributed from the existing centralised Bulk Chemical Storage Facility. Due to a decline in the structural integrity of the existing infrastructure, RBMR intend to relocate the facility within the property (the Project).

To this end, RBMR appointed SRK Consulting (South Africa) (Pty) Ltd (hereinafter SRK) to undertake the necessary Environmental Impact Assessment (EIA) process in support of the Environmental Authorisation (EA) required for the Project in compliance with the National Environmental Management Act, 1998 (Act No. 107 of 1998) (NEMA) and the NEMA EIA Regulations, 2014 (Government Notice Regulation [GN R] 982 as amended by GN R 326).

In turn, SRK appointed Digby Wells Environmental (hereinafter Digby Wells) to undertake the Heritage Resources Management (HRM) process required in support of the EIA process and in compliance with the National Heritage Resources Act, 1999 (Act No. 25 of 1999) (NHRA). This document constitutes the Heritage Impact Assessment (HIA) report and included the completion of the following activities:

- Description of the predominant cultural landscape supported through primary and secondary data collection;
- Assessment of the Cultural Significance (CS) of the identified heritage resources;
- Identification of potential impacts to heritage resources based on the Project description and Project activities;
- An evaluation of the potential impacts to heritage resources relative to the sustainable socio-economic benefits that may result from the Project;
- Recommending feasible management measures and/or mitigation strategies to avoid and/or minimise negative impacts and enhance potential benefits resulting from the Project; and
- Submission of the HIA report to the Heritage Resource Authorities (HRAs) for Statutory Comment as required under Section 38(8) of the NHRA.

Digby Wells undertook a pre-disturbance survey of the Project area on 05 August 2020. The survey considered only the area considered as part of the preferred location alternative. The two additional alternative location footprints described in Section 2.1 were not surveyed.

Digby Wells did not identify any heritage resources within the proposed Project layout. This notwithstanding and, given the nature of archaeological materials, there is potential for RBMR to encounter unidentified heritage resources during Project activities. These risks are summarised in the table below.



SRK6560

| Summary | of the | Potential | <b>Risk to</b> | Heritage | Resources |  |
|---------|--------|-----------|----------------|----------|-----------|--|
|         |        |           |                |          |           |  |

| Unplanned event   | Potential impact   |
|---|--|
| Encountering unidentified <i>in situ</i> remnants of historical built environment resources during the implementation of the Project. | Damage or destruction of heritage resources<br>generally protected under Section 34 of the<br>NHRA |
| Accidental exposure of <i>in situ</i> archaeological material during the implementation of the Project.                               | Damage or destruction of heritage resources<br>generally protected under Section 35 of the<br>NHRA |
| Accidental exposure of <i>in situ</i> burial grounds or graves during the implementation of the Project.                              | Damage or destruction of heritage resources  |
| Accidental exposure of human remains during<br>the decommissioning and rehabilitation and<br>closure phases of the Project.           | generally protected under Section 36 of the NHRA.  |

To mitigate against these risks, Digby Wells recommends that RBMR develop a Chance Finds Protocol (CFP<sup>1</sup>) which must be approved by the HRAs and implemented prior to the commencement of Project activities.

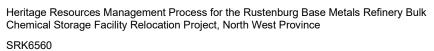
Based on Digby Wells' understanding of the Project, while considering the scope and location of the Project, defined cultural landscape and known heritage resources, Digby Wells does not object to the implementation of the Project from a heritage perspective, provided the recommendations described above and in Section 11 below.

<sup>&</sup>lt;sup>1</sup> Anglo internal policy requires all Anglo projects conform to the requirements of the International Finance Corporation (IFC) Performance Standards of Environmental and Social Sustainability (PS). This recommendation also addresses the requirements of IFC PS 8: Cultural Heritage.



# TABLE OF CONTENTS

| 1. In | troduction  | 1  |
|-------|---|----|
| 1.1.  | Terms of Reference  | 1  |
| 1.2.  | Scope of Work   | 1  |
| 1.3.  | Expertise of the Specialist                                   | 2  |
| 2. Pr | oject Description   | 3  |
| 2.1.  | Alternatives Considered                                       | 6  |
| 2.2.  | Proposed Infrastructure and Activities                        | 8  |
| 3. R  | elevant Legislation, Standards and Guidelines                 | 9  |
| 3.1.  | International Conventions                                     | 9  |
| 3.2.  | National Legislation and Policy                               | 9  |
| 3.3.  | Regional Regulatory Context                                   | 12 |
| 4. As | ssumptions, Limitations and Exclusions                        | 12 |
| 5. M  | ethodology  | 14 |
| 5.1.  | Defining the Study Area                                       | 14 |
| 5.2.  | Statement of Cultural Significance                            | 14 |
| 5.3.  | Definition of Heritage Impacts                                | 15 |
| 5.4.  | Secondary Data Collection                                     | 16 |
| 5.5.  | Primary Data Collection                                       | 17 |
| 5.6.  | Site Naming Convention  | 18 |
| 6. Fi | ndings and Discussion   | 18 |
| 6.1.  | Regional Cultural Heritage Baseline Description               | 18 |
| 6.2.  | Results from the Verification Survey                          | 23 |
| 6.2   | .1. Existing Environment                                      | 23 |
| 6.2   | .2. Newly Identified Heritage Resources                       | 25 |
| 6.2   | .3. Results of the Historical Layering                        | 26 |
| 6.3.  | Developmental Context and Anticipated Socio-economic Benefits | 29 |
| 7. In | ipact Assessment  | 30 |
| 7.1.  | Cultural Significance of the Identified Landscape             | 31 |





| 7.2 | 2. Heri | itage Impact Assessment                     | . 31 |
|-----|---------|---|------|
| -   | 7.2.1.  | Construction Phase                          | . 31 |
| -   | 7.2.2.  | Operational Phase                           | . 32 |
| -   | 7.2.3.  | Decommissioning Phase                       | . 32 |
| 7.3 | 8. Cun  | nulative Impacts                            | . 33 |
| 7.4 | l. Unp  | lanned and Low Risk Events                  | . 34 |
| 8.  | Enviror | nmental Management Plan                     | 35   |
| 9.  | Monito  | ring Programme                              | 37   |
| 10. | Consul  | tation and Stakeholder Comments             | 37   |
| 11. | Recom   | mendations                                  | 37   |
| 12. | Reasor  | ned Opinion Whether Project Should Proceed  | 38   |
| 12  | .1. Soc | io-economic Benefit versus Heritage Impacts | . 38 |
| 13. | Conclu  | sion  | 38   |
| 14. | Works   | Cited                                       | 39   |



# LIST OF TABLES

| Table 1-1: Expertise of the specialists    2                                       |
|--|
| Table 2-1: Project Phases and Associated Activities         8                      |
| Table 3-1: Applicable legislation considered in the HRM process         9          |
| Table 3-2: Applicable policies considered in the HRM process       12              |
| Table 4-1: Constraints and Limitations    13                                       |
| Table 5-1: Impact definition   |
| Table 5-2: Qualitative Data Sources  |
| Table 5-3: Aerial imagery considered    17   |
| Table 5-4: Feature and period codes relevant to this HIA                           |
| Table 6-1: Archaeological Periods in South Africa                                  |
| Table 6-2: Stonewalling types within the regional study area    21                 |
| Table 6-3: Ceramic facies within the local study area                              |
| Table 6-4: Summary of the Vegetation Setting of the Project         24             |
| Table 6-5: Employment Statistics within the Regional Study Area                    |
| Table 7-1: Construction Phase Interactions and Impacts of Activity         31      |
| Table 7-2: Operational Phase Interactions and Impacts of Activity         32       |
| Table 7-3: Decommissioning Phase Interactions and Impacts of Activity              |
| Table 7-4: Summary of Potential Cumulative Impacts         34                      |
| Table 7-5: Identified Heritage Risks that may arise for RBMR                       |
| Table 7-6: Identified Unplanned Events and Associated Impacts                      |
| Table 8-1: HRM Specialist Recommendations for the Environmental Management Plan 36 |



# LIST OF FIGURES

| Figure 2-1: Location of the Preferred Option                                    | 6  |
|---|----|
| Figure 2-2: Location of Alternative 1   | 7  |
| Figure 2-3: Location of Alternative 2   | 7  |
| Figure 6-1: Heritage Resources Identified within the Regional Study Area        | 20 |
| Figure 6-2: Results of the Verification Survey showing the Existing Environment | 25 |
| Figure 6-3: Results of the Historical Layering                                  | 27 |

# LIST OF PLANS

| Plan 1: Regional and Local Project Setting    | . 4 |
|---|-----|
| Plan 2: Proposed Infrastructure Layout        | . 5 |
| Plan 3: Results of the Pre-disturbance Survey | 28  |

# LIST OF APPENDICES

Appendix A: Glossary of Terms

Appendix B: Chance Find Procedure

Appendix C: HRM Methodology

Appendix D: Specialist CV



SRK6560

# ACRONYMS, ABBREVIATIONS AND DEFINITIONS

| Abbreviation | Meaning   |
|--------------|---|
| ASAPA        | Association of Southern African Professional Archaeologists   |
| ВА           | Bachelor of Arts, or Basic Assessment ( <i>the applicable term will be defined in the report</i> )  |
| BCE          | Before Common Era (also: Before Christ or BC)   |
| BID          | Background Information Document   |
| BSc          | Bachelor of Science   |
| с.           | Circa, meaning approximately  |
| CE           | Common Era (also: Anno Domini or AD)  |
| CFP          | Chance Find Protocol  |
| CRR          | Comments and Response Report  |
| CS           | Cultural Significance   |
| Digby Wells  | Digby Wells Environmental   |
| EA           | Environmental Authorisation   |
| EAP          | Environmental Assessment Practitioner   |
| EFC          | Early Farming Community (also known as Early Iron Age, see below)   |
| EIA          | Environmental Impact Assessment.  |
|              | Please note that EIA can also refer to the 'Early Iron Age'; however, in this document, this time period is referred to as 'Early Farming Community'. |
| EMP          | Environmental Management Plan   |
| EMPr         | Environmental Management Programme  |
| ESA          | Early Stone Age   |
| GIS          | Geographical Information System   |
| GN R         | Government Notice Regulation  |
| GPS          | Global Positioning System   |
| HIA          | Heritage Impact Assessment  |
| Hons         | Honours degree  |
| HRAs         | Heritage Resources Authorities  |
| HRM          | Heritage Resources Management   |
| HSMP         | Heritage Site Management Plan   |
| ICOMOS       | International Council on Monuments and Sites  |



SRK6560

| Abbreviation | Meaning  |
|--------------|--|
| Куа          | Thousand years ago   |
| LED          | Local Economic Development   |
| LFC          | Late Farming Community also known as Late Iron Age   |
| LSA          | Late Stone Age   |
| MIA          | Middle Iron Age  |
| MPRDA        | Mineral and Petroleum Resources Development Act, 2002 (Act No. 28 of 2002)   |
| MR           | Mining Right (boundary)  |
| MRA          | Mining Right Application   |
| MSA          | Middle Stone Age   |
| MSc          | Master of Science  |
| Муа          | Million years ago  |
| NEMA         | National Environmental Management Act, 1998 (Act No. 107 of 1998)  |
| NHRA         | National Heritage Resources Act, 1999 (Act No. 25 of 1999)   |
| NID          | Notification of Intent to Develop  |
| NWPHRA       | North West Provincial Heritage Resources Authority   |
| PHRA         | Provincial Heritage Resources Authority  |
| RBMR         | Rustenburg Base Metals Refinery  |
| RoD          | Record of Decision   |
| SAHRA        | South African Heritage Resources Agency  |
| SAHRIS       | South African Heritage Resources Information System  |
| SCF          | Statutory Comment Feedback   |
| SEP          | Stakeholder Engagement Process   |
| SoW          | Scope of Work  |
| ToR          | Terms of Reference   |
| Wits         | University of the Witwatersrand  |
| Werf         | A farmstead or multiple outbuildings associated with a farmhouse or agricultural activities. Plural: <i>werwe</i> (Afrikaans). |

Refer to Appendix A for a Glossary of Terms.



#### SRK6560

# NHRA and GN R 326 Appendix 6 Legislated Requirements

| Description   | App. 6 | NHRA      | Section     |
|---|--------|-----------|-------------|
| Declaration that the report author(s) is (are) independent.   | 1(b)   | -         | Page iii-iv |
| An indication of the scope of, and the purpose for which, the report was prepared.  | 1(c)   | -         | 1.1<br>1.2  |
| Details of the person who prepared the report and their expertise to carry out the specialist study.  | 1(a)   | -         | 1.3         |
| Outlines the legislative framework relevant to the specialist heritage study.   | -      | -         | 3           |
| Identifies the specific constraints and limitations of the HIA,<br>including any assumptions made and any uncertainties or gaps<br>in knowledge.  | 1(i)   | -         | 4           |
| Describes the methodology employed in the compilation of this HIA.  | 1(e)   | -         | 5           |
| An indication of the quality and age of base data used for the specialist report.   | 1(cA)  | -         | 5.4<br>14   |
| The duration, date and season of the site investigation and the relevance of the season to the outcome of the assessment.   | 1(d)   | -         | 5.5         |
| Provides the baseline cultural landscape.   | -      | 38(3)(a)  | 6           |
| Motivates for the defined CS of the identified heritage resources and landscape.  | -      | 38(3)(b)  | 7.1         |
| <ul> <li>A description of the potential impacts to heritage resources by project related activities, including: <ul> <li>Existing impacts on the site;</li> <li>Possible risks to heritage resources;</li> <li>Cumulative impacts of the proposed development;</li> <li>Acceptable levels of change; and</li> <li>Heritage-related risks to the project.</li> </ul> </li> </ul> | 1(cB)  | 38(3)(c)- | 7           |
| A description of the findings and potential implications of such findings on the impact of the proposed activity or activities.   | 1(j)   | 38(3)(c)  |             |
| Details of an assessment of the specific identified sensitivity of<br>the site related to the proposed activity or activities and its<br>associated structures and infrastructure, inclusive of a site plan<br>identifying site alternatives.   | 1(f)   | -         |             |
| Considers the development context to assess the socio-<br>economic benefits of the project in relation to the presented<br>impacts and risks.   | -      | 38(3)(d)  | 6.3<br>12.1 |



| Description   | App. 6 | NHRA                 | Section |
|---|--------|----------------------|---------|
| A description of any consultation process that was undertaken<br>during the course of preparing the specialist report and the<br>results of such consultation.  | 1(o)   | 38(3)(e)             | 10      |
| A summary and copies of any comments received during any consultation process and where applicable all responses thereto.   | 1(p)   | 38(3)(e)             | 10      |
| Details the specific recommendations based on the contents of the HIA.  | -      |                      | 11      |
| An identification of any areas to be avoided, including buffers.  | 1(g)   |                      |         |
| Any mitigation measures for inclusion in the Environmental<br>Management Programme (EMPr)   | 1(k)   | 38(3)(g)             | 8       |
| Any conditions for inclusion in the environmental authorisation.  | 1(I)   |                      | 11      |
| Any monitoring requirements for inclusion in the EMPr or environmental authorisation.   | 1(m)   |                      | 9       |
| <ul> <li>A reasoned opinion— <ul> <li>(i) whether the proposed activity, activities or portions thereof should be authorised;</li> <li>(iA) regarding the acceptability of the proposed activity or activities; and</li> <li>(ii) if the opinion is that the proposed activity, activities or portions thereof should be authorised, any avoidance, management and mitigation measures that should be included in the EMPr, and where applicable, the closure plan</li> </ul> </li> </ul> | 1(n)   | 38(3)(g)             | 12      |
| Collates the most salient points of the HIA and concludes with<br>the specific outcomes and recommendations of the study.   | -      | 38(3)(f)<br>38(3)(g) | 13      |
| Lists the source material used in the development of the report.  | 1(cA)  | -                    | 14      |
| A map superimposing the activity including the associated<br>structures and infrastructure on the environmental sensitivities<br>of the site including areas to be avoided, including buffers   | 1(h)   | -                    | Plan 3  |
| Any other information requested by the competent authority.   | 1(q)   | -                    | N/A     |



SRK6560

## 1. Introduction

Anglo American Platinum Limited's (hereinafter Anglo) Rustenburg Base Metals Refinery (RBMR) requires chemical reagents to undertake operations presently underway at the refinery. RBMR have an established centralised Bulk Chemical Storage Facility but now intends to relocate this within the existing RMBR premises (the Project). The proposed relocation requires Environmental Authorisation (EA).

To this end, RBMR appointed SRK Consulting (South Africa) (Pty) Ltd (hereinafter SRK) to undertake the Environmental Impact Assessment (EIA) process in support of the EA and in compliance with the National Environmental Management Act, 1998 (Act No. 107 of 1998) (NEMA) and the NEMA EIA Regulations, 2014 (Government Notice Regulation [GN R] 982 as amended by GN R 326).

SRK in turn appointed Digby Wells Environmental (hereinafter Digby Wells) to undertake the Heritage Resources Management (HRM) process required in support of the EIA process and in compliance with the National Heritage Resources Act, 1999 (Act No. 25 of 1999) (NHRA). This document constitutes the specialist Heritage Impact Assessment (HIA) report for submission to the Heritage Resource Authorities (HRAs): the South African Heritage Resources Agency (SAHRA) and the North West Provincial Heritage Resources Authority (NWPHRA).

## 1.1. Terms of Reference

SRK appointed Digby Wells to undertake an HRM process in support of the EIA process necessary for the construction of a new Bulk Chemical Storage Facility within the RBMR, as well as the paving of an informal road and the installation of siding on the existing railway. Digby Wells undertook the HRM process in compliance with Section 38(8) of the NHRA.

## 1.2. Scope of Work

The Scope of Work (SoW) for the specialist HRM process included the compilation of an HIA report to comply with the requirements encapsulated in Section 38(3) of the NHRA. Digby Wells completed the following activities as part of the SoW:

- Description of the predominant cultural landscape supported through primary and secondary data collection;
- Assessment of the Cultural Significance (CS) of the identified heritage resources;
- Identification of potential impacts to heritage resources based on the Project description and Project activities;
- An evaluation of the potential impacts to heritage resources relative to the sustainable socio-economic benefits that may result from the Project;



- Recommending feasible management measures and/or mitigation strategies to avoid and/or minimise negative impacts and enhance potential benefits resulting from the Project; and
- Submission of the HIA report to the HRAs for Statutory Comment as required under Section 38(8) of the NHRA.

## **1.3.** Expertise of the Specialist

Table 1-1 presents a summary of the expertise of the specialists involved in the compilation of this report. Appendix D includes the full CVs of these specialists.

| Team Member                                    | Bio Sketch   |  |
|--|--|--|
| Shannon Hardwick<br>ASAPA Member: 451          | Shannon joined the Digby Wells team in May 2017 as a Heritage<br>Management Intern and has most recently been appointed as a Heritage<br>Resources Management Consultant. Shannon is an archaeologist who<br>obtained a Master of Science (MSc) degree from the University of the<br>Witwatersrand in 2013, specialising in historical archaeobotany in the<br>Limpopo Province. She is a published co-author of one paper in <i>Journal</i><br><i>of Ethnobiology</i> .   |  |
| ICOMOS Member<br>38048<br>Years' Experience: 3 | Since joining Digby Wells, Shannon has gained generalist experience<br>through the compilation of various heritage assessments, including<br>Heritage Scoping Reports (HSRs), HIAs, Heritage Basic Assessment<br>Reports (HBARs) and Section 34 permit applications. Her other<br>experience includes compiling a Community Health, Safety and Security<br>Management Plan (CHSSMP) and various social baselines. Shannon's<br>experience in the field includes pre-disturbance surveys in South Africa,<br>Malawi and the Democratic Republic of the Congo and fieldwork in Malawi. |  |
| Justin du Piesanie                             | Justin is the Divisional Manager for Social and Heritage Services at Digby<br>Wells. Justin joined the company in August 2011 as an archaeologist and<br>was subsequently made HRM Manager in 2016 and Divisional Manager<br>in 2018. He obtained his Master of Science (MSc) degree in Archaeology<br>from the University of the Witwatersrand in 2008, specialising in the<br>Southern African Iron Age, Justin also attended asurase in architectural   |  |
| ASAPA Member 270<br>ASAPA CRM Unit             | Southern African Iron Age. Justin also attended courses in architectural<br>and urban conservation through the University of Cape Town's Faculty of<br>Engineering and the Built Environment Continuing Professional   |  |
| ICOMOS Member<br>14274                         | Development Programme in 2013. Justin is a professional member of the Association of Southern African Professional Archaeologists (ASAPA) and  |  |
| IAIAsa Member                                  | accredited by the association's Cultural Resources Management (CRM) section. He is also a member of the International Council on Monuments and Sites (ICOMOS) an advisory body to the UNESCO World Heritage  |  |
| Years' Experience: 12                          | and Sites (ICOMOS), an advisory body to the UNESCO World Heritage<br>Convention. He has over 12 years combined experience in HRM in South<br>Africa, including heritage assessments, archaeological mitigation, grave<br>relocation, NHRA Section 34 application processes, and Conservation<br>Management Plans (CMPs). Justin has gained further generalist  |  |

#### Table 1-1: Expertise of the specialists

SRK6560

Heritage Resources Management Process for the Rustenburg Base Metals Refinery Bulk Chemical Storage Facility Relocation Project, North West Province



| Team Member | Bio Sketch  |  |
|-------------|---|--|
|             | experience since his appointment at Digby Wells in Botswana, Burkina    |  |
|             | Faso, Cameroon, the Democratic Republic of Congo, Liberia, Malawi, Mali |  |
|             | and Senegal on projects that have required compliance with IFC          |  |
|             | requirements such as Performance Standard 8: Cultural Heritage.         |  |
|             | Furthermore, Justin has acted as a technical expert reviewer of HRM     |  |
|             | projects undertaken in Cameroon, Malawi and Senegal. Justin's current   |  |
|             | focus at Digby Wells is to develop the HRM process as an integrated     |  |
|             | discipline following international HRM principles and standards. This   |  |
|             | approach aims to provide clients with comprehensive, project-specific   |  |
|             | solutions that promote ethical heritage management and assist in        |  |
|             | achieving strategic objectives.   |  |

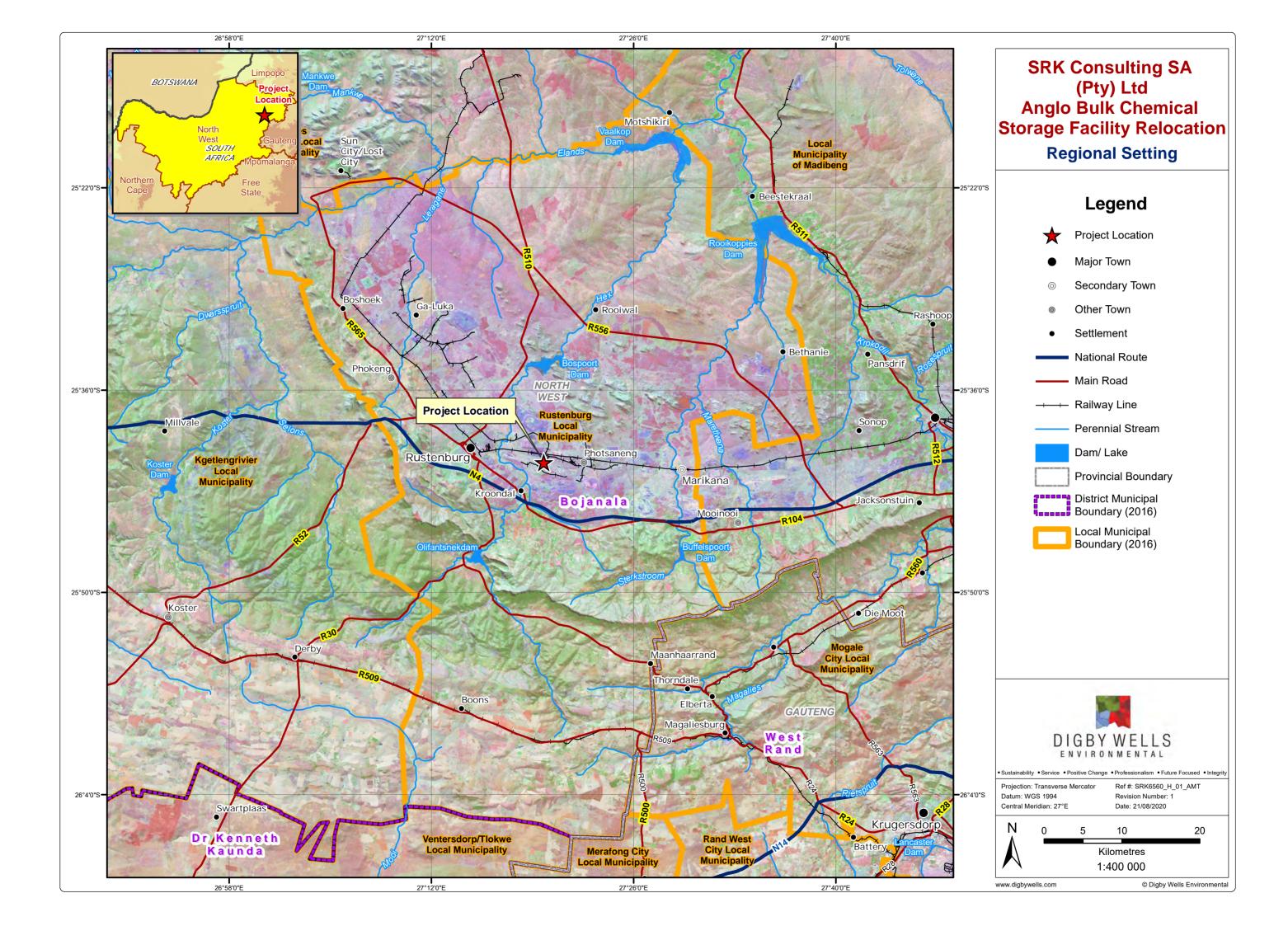
## 2. Project Description

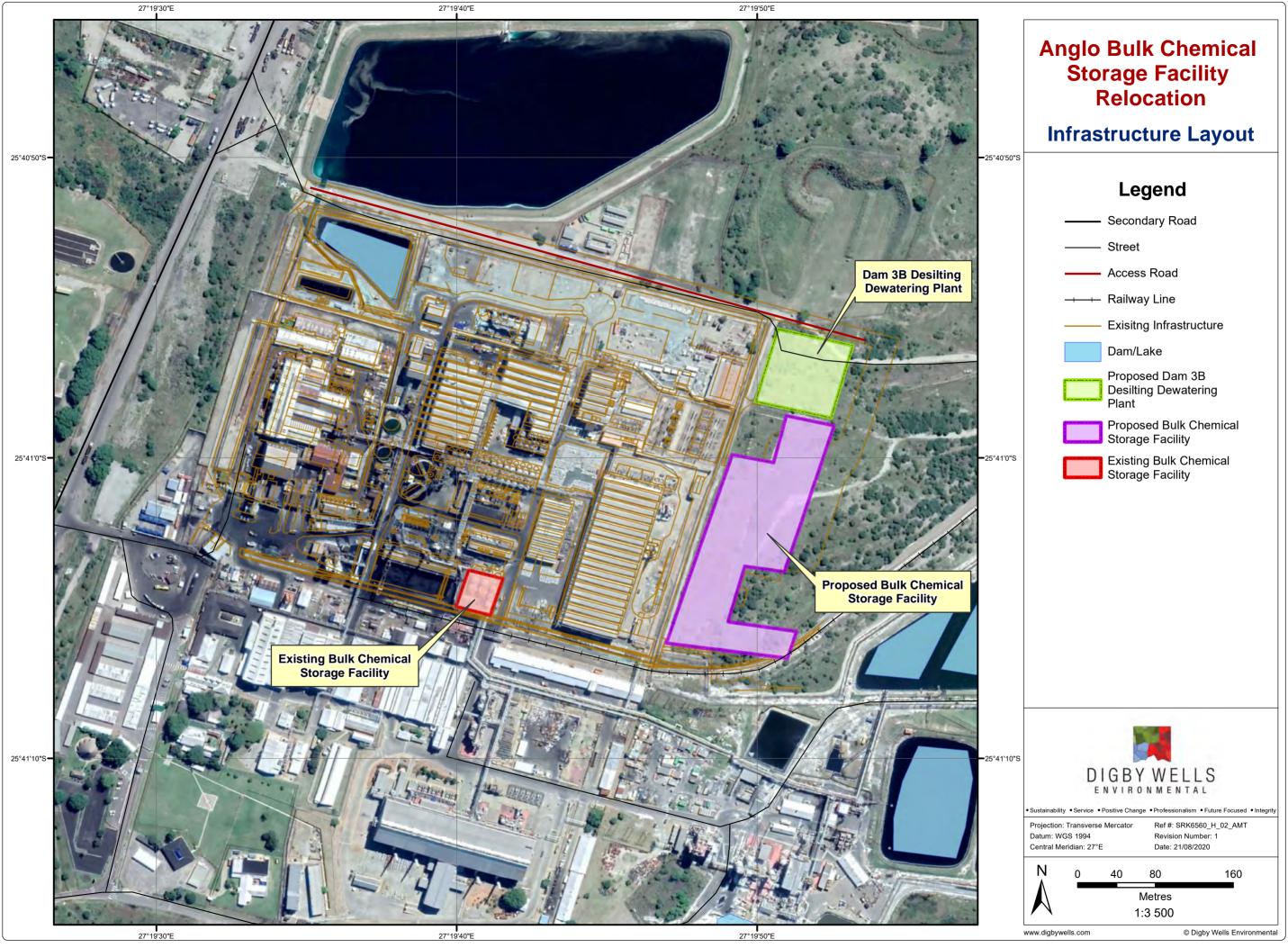
The RBMR is located near Rustenburg within the Rustenburg Local Municipality (RLM) of the Bojanala District Municipality (BDM), North West Province. Plan 1 presents the geographical setting within which the Project is located.

The reagents required for the RBMR operations are received at, stored in and distributed from the current centralised Bulk Chemical Storage Facility. The existing infrastructure is now older than 30 years and is no longer suitable for the storage of the chemical reagents. The structural integrity of the facility is unsound and continuous leaks and the loss of bund integrity leading to the contamination of the substrate underlying and adjacent to the storage facility. This has resulted in the heaving of the foundations.

RBMR has implemented monitoring and preventative measures to avoid any further chemical spills and in addition, RBMR have undertaken repairs around the bund to contain any further spills or leaks. These measures are short-term mitigations and will not contain a catastrophic failure or major rain event. The heaving of the soils and further leaks are expected to continue and will be exacerbated by the onset of the rainy season. RBMR therefore require a new Bulk Chemical Storage Facility.

The unpredictable nature of the heaving soils and the condition of the steel and concrete infrastructure contribute to the urgency of the Project. Plan 2 presents the existing RBMR infrastructure and the preferred proposed location for the new Bulk Chemical Storage Facility. The Project also includes paving the dirt road to facilitate access to the facility and installing siding on the railway to decrease the potential for chemical release into the air. The access road and railway are indicated in Plan 2.







SRK6560

## 2.1. Alternatives Considered

Three location alternatives were considered within the RBMR Boundary. RBMR undertook a location trade-off activity which considered the desirability of the locations and any technical issues presented by the alternatives. The details of the proposed alternatives and the location trade-off are presented in the Draft Scoping Report (DSR) compiled by SRK and will be included in the EIA report, also compiled by SRK.

The proposed location alternatives include:

- A location in the brownfields area east of the copper tank house outside the RBMR boundary fence (*the preferred option*). Figure 2-1 presents this alternative (*image supplied by SRK*);
- A location within the brownfields area east of the copper tank house inside the RBMR boundary fence (*Alternative 1*). Figure 2-2 presents the location of this alternative (*image supplied by SRK*); and
- A location in the brownfields area east of the nickel tank house within the RBMR boundary fence (*Alternative 2*). Figure 2-3 presents the location of this alternative (*image supplied by SRK*).



Figure 2-1: Location of the Preferred Option



SRK6560

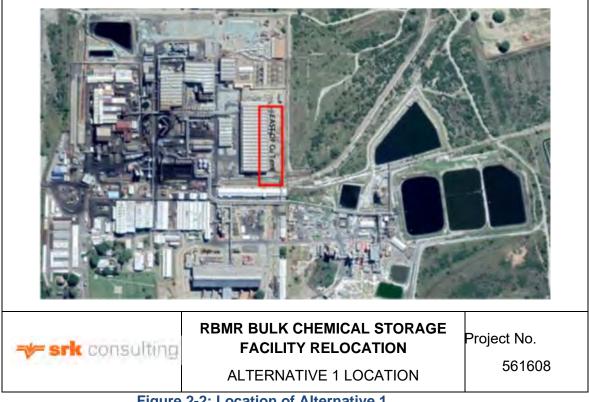


Figure 2-2: Location of Alternative 1

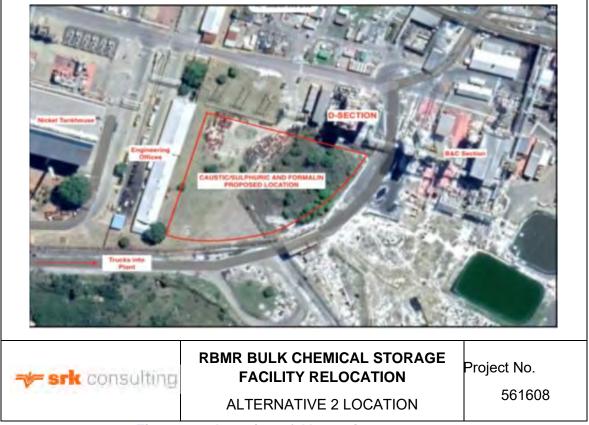


Figure 2-3: Location of Alternative 2



The preferred option (indicated in Plan 2) was chosen as it will:

- Reduce the interaction between vehicles and pedestrians by reducing the number of acid offloading trucks;
- Eliminate the traffic caused by rail deliveries within the RBMR facility; and
- Reduce congestion at the RBMR entrance gates and weighbridge.

RBMR will engineer the design of the storage facility to mitigate many of the significant risks identified and associated with the preferred option.

Only the preferred option was considered in this assessment. The HRM process excluded Alternative 1 and Alternative 2.

The HRM process considered the 'no-go' alternative. Should the Project not obtain approval, or not go ahead for any reason, the potential negative environmental impacts associated with the construction and operation of the new Bulk Chemical Storage Facility, the paving of the access road and the installation of siding on the existing railway will not occur. However, the potential benefits associated with the Project would also not occur.

Given the current condition of the existing Bulk Chemical Storage Facility, the no-go option is not feasible as the results of the failure of the short-term mitigations will compromise the safety of the plant and will include far-reaching environmental and socio-economic impacts.

## 2.2. Proposed Infrastructure and Activities

Table 2-1 presents a summary of the Project-related activities to be considered in the impact assessment.

| Project Phase            | Project Activity   |
|--------------------------|--|
|                          | Site and/or vegetation clearance   |
| Construction<br>Phase    | Construction of infrastructure   |
|                          | Installation of siding on railway line   |
|                          | Upgrade (paving) of access road  |
|                          | Receiving, storage and distribution of chemical reagents   |
| Operational<br>Phase     | Transportation of chemical reagents (road and rail)  |
|                          | Maintenance Activities and upkeep ( <i>where necessary</i> )   |
|                          | Demolition and removal of infrastructure:  |
| Decommissioning<br>Phase | Once operational activities have been concluded, the infrastructure will be demolished in line with the RBMR requirements. |
| 1 11030                  | Rehabilitation:  |
|                          | Project infrastructure must be rehabilitated in line with the RBMR requirements.   |

### Table 2-1: Project Phases and Associated Activities





| Project Phase | Project Activity                           |  |
|---------------|--|--|
|               | Post-closure monitoring and rehabilitation |  |

## 3. Relevant Legislation, Standards and Guidelines

This section describes the international, national and regional legislative documents and policy documents that inform the legislative and policy framework of the HRM process. The objective is to ensure that the assessments meet all stipulated requirements to ensure legal compliance and successful integration into the regional planning context.

## 3.1. International Conventions

Anglo internal policy requires all Anglo projects conform to the International Finance Corporation (IFC) Performance Standards of Environmental and Social Sustainability (PS). IFC PS 8: Cultural Heritage is of particular reference to this assessment. This HRM process considers the requirements of IFC PS 8 where applicable.

## 3.2. National Legislation and Policy

Table 3-1 presents a summary of the national legislation applicable to this HRM process and illustrates how it will be considered in the HIA. Table 3-2 below presents the applicable policies considered in the HIA process.

### Table 3-1: Applicable legislation considered in the HRM process

| Applicable legislation used to compile the report  |  | Reference where applied   |
|--|--|---|
| Applicable legislation used to compile the reportConstitution of the Republic of South Africa, 1996(Act No. 108 of 1996)Section 24 of the Constitution states that everyone has<br>the right to an environment that is not harmful to their<br>health or well-being and to have the environment<br>protected, for the benefit of present and future<br>generations, through reasonable legislative and other<br>measures, that –i.Prevent<br>pollutionpollutionand<br>ecological<br>degradation; |  | The HRM process was undertaken to<br>identify heritage resources and determine<br>heritage impacts associated with the<br>Project.<br>As part of the HRM process, applicable<br>mitigation measures, monitoring plans<br>and/or remediation were recommended to |
| iii. Secu<br>devel<br>while  | ote conservation; and<br>re ecologically sustainable<br>opment and use of natural resources<br>promoting justifiable economic and<br>development | ensure that any potential impacts ar<br>managed to acceptable levels to suppo<br>the rights as enshrined in the Constitutior  |





| Applicable legislation used to compile the report   | Reference where applied  |
|---|--|
| National Environmental Management Act, 1998 (Act<br>No. 107 of 1998)<br>The NEMA, as amended, was set in place in<br>accordance with section 24 of the Constitution of the<br>Republic of South Africa. Certain environmental<br>principles under NEMA have to be adhered to, to inform<br>decision making on issues affecting the environment.<br>Section 24 (1)(a), (b) and (c) of NEMA state that:<br>The potential impact on the environment, socio-<br>economic conditions and cultural heritage of activities<br>that require authorisation or permission by law and<br>which may significantly affect the environment, must be<br>considered, investigated and assessed prior to their<br>implementation and reported to the organ of state<br>charged by law with authorizing, permitting, or<br>otherwise allowing the implementation of an activity.<br>The Environmental Impact Assessment (EIA)<br>Regulations, Government Notice Regulation (GN)<br>R.982 were published on 04 December 2014 and<br>promulgated on 08 December 2014. Together with the<br>EIA Regulations, the Minister also published GN R.983<br>(Listing Notice No. 1), GN R.984 (Listing Notice No. 2)<br>and GN R.985 (Listing Notice No. 3) in terms of Sections<br>24(2) and 24D of the NEMA, as amended. | The application process was undertaken<br>in accordance with the principles of<br>Section 2 of NEMA as well as with the EIA<br>2017 Regulations, promulgated in terms of<br>NEMA.  |
| <ul> <li><u>GN R. 982: Environmental Impact Assessment</u><br/><u>Regulations, 2014 (as amended by GN R 326 of 7</u><br/><u>April 2017)</u><br/>These three listing notices set out a list of identified<br/>activities which may not commence without an<br/>Environmental Authorisation from the relevant<br/>Competent Authority through one of the following<br/>processes:</li> <li>Regulation GN R. 983 (as amended by<br/>GN R 327) - Listing Notice 1: This listing notice<br/>provides a list of various activities which require<br/>environmental authorisation and which must<br/>follow a basic assessment process.</li> <li>Regulation GN R. 984 (as amended by<br/>GN R 325) – Listing Notice 2: This listing notice<br/>provides a list of various activities which require<br/>environmental authorisation and which must<br/>follow a basic assessment process.</li> </ul>  | Refer to the Notification of Intent to<br>Develop (NID) or the EIA report for a full<br>description of the Listed Activities<br>triggered by the proposed Project.<br>To comply with the regulations, an EIA<br>process must be completed in support of<br>the EA application. This HIA was<br>completed to inform the EIA process to<br>comply with Section 24 of the NEMA. |



SRK6560

| Applicable legislation used to compile the report  | Reference where applied   |
|--|---|
| <ul> <li>Regulation GN R. 985 (as amended by<br/>GN R 324) – Listing Notice 3: This notice<br/>provides a list of various environmental<br/>activities which have been identified by<br/>provincial governmental bodies which if<br/>undertaken within the stipulated provincial<br/>boundaries will require environmental<br/>authorisation. The basic assessment process<br/>will need to be followed.</li> </ul>  |   |
| National Heritage Resources Act, 1999 (Act No. 25  |   |
| <ul> <li>of 1999) (NHRA)</li> <li>The NHRA is the overarching legislation that protects and regulates the management of heritage resources in South Africa, with specific reference to the following Sections: <ul> <li>5. General principles for HRM</li> <li>6. Principles for management of heritage resources</li> <li>7. Heritage assessment criteria and grading</li> <li>38. Heritage resources management</li> </ul> </li> <li>The Act requires that Heritage Resources Authorities (HRAs), be notified as early as possible of any developments that may exceed certain minimum thresholds in terms of Section 38(1), or when assessments of impacts on heritage resources are required by other legislation in terms of Section 38(8) of the Act.</li> </ul> | The HIA was compiled to comply with<br>Section 5, 38(3), (4) and (8) of the NHRA.<br>This HIA was submitted to the responsible<br>HRAs, which in this instance is SAHRA<br>and NWPHRA.    |
| <ul> <li>NHRA Regulations, 2000 (GN R 548)</li> <li>The NHRA Regulations regulate the general provisions and permit application process in respect of heritage resources included in the national estate. Applications must be made in accordance with these regulations. The following Chapters are applicable to this assessment: <ul> <li>II. Permit Applications and General Provisions for Permits;</li> <li>III: Application for Permit: National Heritage Site, Provincial Heritage Site, Provisionally-Protected Place or Structure older than 60 years;</li> <li>IV: Application for Permit: Archaeological or Palaeontological or Meteorite;</li> </ul> </li> </ul>  | The HRM process was undertaken with<br>cognisance of the applicable regulations.<br>The proposed mitigation strategies and<br>management measures must comply with<br>these requirements. |



| Арр | licable legislation used to compile the report                             | Reference where applied |
|-----|--|-------------------------|
|     | IX: Application for Permit: Burial Grounds and Graves;                     |                         |
|     | X: Procedure for Consultation regarding<br>Protected Area;                 |                         |
|     | XI: Procedure for Consultation regarding Burial<br>Grounds and Graves; and |                         |
|     | XII: Discovery of Previously Unknown Graves.                               |                         |

#### Table 3-2: Applicable policies considered in the HRM process

| Applicable policies used to compile the report   | Reference where applied   |
|--|---|
| SAHRA Archaeology, Palaeontology and Meteorites (APM)<br>Guidelines: Minimum Standards for the Archaeological and<br>Palaeontological Components of Impact Assessment<br>Reports (2007)  |   |
| <ul> <li>The guidelines provide the minimum standards that must be adhered to for the compilation of a HIA (2007). Chapter II Section 7 outlines the minimum requirements for inclusion in the heritage assessment as follows: <ul> <li>Background information on the Project;</li> <li>Background information on the cultural baseline;</li> <li>Description of the properties or affected environs;</li> <li>Description of identified sites or resources;</li> <li>Recommended field rating of the identified sites to comply with Section 38 of the NHRA;</li> <li>A statement of Cultural Significance in terms of Section 3(3) of the NHRA; and</li> <li>Recommendations for mitigation or management of identified heritage resources.</li> </ul> </li> </ul> | The HIA report was compiled to<br>adhere to the minimum<br>standards as defined by<br>Chapter II of the SAHRA<br>Minimum Standards (2007) |

## 3.3. Regional Regulatory Context

No applicable regional by-laws were identified or considered for this assessment. The HRM process was completed to comply with the requirements of the South African national legislative framework and IFC PS 8 as described above.

## 4. Assumptions, Limitations and Exclusions

Digby Wells encountered constraints and limitations during the compilation of this report. Table 4-1 presents an overview of these limitations and the consequences.



SRK6560

| Description  | Consequence   |
|--|---|
| Whilst every attempt was made to obtain the latest available information, the reviewed literature does not represent an exhaustive list of information sources for the various study areas.  | The cultural heritage baseline presented in Section 6.1 below is considered up to date and accurate.  |
| Archaeological resources commonly occur at<br>subsurface levels. These types of resources<br>cannot be adequately recorded or documented<br>by assessors without destructive and intrusive<br>methodologies and without the correct permits<br>issued in terms of Section 35 of the NHRA.  | The reviewed literature, previously completed<br>heritage assessments and the results of the field<br>survey are in themselves limited to surface<br>observations.<br>Subsurface tangible heritage may be exposed<br>during Project activities. Should this occur, RBMR<br>must alert the HRAs of the find and may need to<br>enlist the services of a suitably qualified<br>archaeologist to advise them on the way forward.                       |
| Only the preferred infrastructure layout was<br>assessed in the HRM process. The assessment<br>included the proposed paving of the current<br>gravel road to the Dam 3B Desilting Dewatering<br>Plant and installation of siding on the existing<br>railway line.<br>Alternative options 1 and 2 were excluded from<br>this process. | Where the preferred option is no longer feasible,<br>or is not implemented for any reason, the selected<br>alternative must be subject to in-field assessment<br>prior to the commencement of the construction<br>phase of the Project.<br>Any new or additional proposed infrastructure<br>must be assessed by a suitably qualified heritage<br>practitioner prior to implementation or<br>construction.   |
| Whilst every attempt was made to survey the extent of the site-specific study area <sup>2</sup> , this report does not present an exhaustive list of identified heritage resources.  | Every effort was made to cover the extent of the<br>site-specific study area, however, as noted<br>above, archaeological resources commonly<br>occur at subsurface levels.<br>Previously unidentified heritage resources may<br>be encountered. Should this occur, RBMR must<br>alert the HRAs of the find and may need to enlist<br>the services of a suitably qualified archaeologist<br>or palaeontologist to advise them on the way<br>forward. |
| The railway line was not assessed in the field.<br>This is an active railway line and was not<br>deemed safe to inspect or survey.   | The railway was constructed as part of the RBMR activities. No additional impacts to heritage resources are envisaged from the proposed installation of siding on the railway line.   |

<sup>&</sup>lt;sup>2</sup> Refer to Section5.1 for a description of the study area.



## 5. Methodology

The following section presents a summary of the methodologies employed in the HRM process. Appendix C includes a more detailed description of the HRM process methodologies.

## 5.1. Defining the Study Area

Heritage resources do not exist in isolation to the greater natural and social environment, which includes the socio-economic, social-political and socio-cultural aspects. To develop an applicable cultural baseline for the Project, Digby Wells defined three nested study areas to be considered. These include:

- The *site-specific* study area: the farm portions extent associated with the proposed Project, including a 500 m buffer area;
- The *local* study area: the area most likely to be influenced by any changes to heritage resources in the Project area, or where project development could cause heritage impacts. The local study area is defined as the area bounded by the local municipality and includes particular reference to the immediate surrounding properties or farms. The local study area is specifically examined to offer a backdrop to the socio-economic conditions within which the proposed development will occur. The local study area furthermore provides the local development and planning context that may contribute to cumulative impacts. The Project is situated in the RLM; and
- The regional study area: the area bounded by the district municipality demarcation. In this case, the Project is located in the BDM. Where necessary, the regional study area may be extended outside the boundaries of the district municipality to include areas closest to the Project area. The aim of this is to include much wider expressions of specific types of heritage resources and historical events. The regional study area also provides the regional development and planning context that may contribute to cumulative impacts.

#### 5.2. Statement of Cultural Significance

Digby Wells designed the significance rating process to provide a numerical rating of the CS of identified heritage resources. This process considers heritage resources assessment criteria set out in subsection 3(3) of the NHRA, which determines the intrinsic, comparative and contextual significance of identified heritage resources. A resource's importance rating is based on information obtained through review of available credible sources and representativity or uniqueness (i.e. known examples of similar resources to exist).

The rationale behind the heritage value matrix takes into account that a heritage resource's value is a direct indication of its sensitivity to change (i.e. impacts). Value, therefore, was determined prior to completing any assessment of impacts.

The matrix rated the potential, or importance, of an identified resource relative to its contribution to certain values – aesthetic, historical, scientific and social. Resource



significance is directly related to the impact on it that could result from Project activities, as it provided minimum accepted levels of change to the resource.

## 5.3. Definition of Heritage Impacts

Potential impacts to heritage resources may manifest differently across geographical areas or diverse communities when one considers the simultaneous effect to the tangible resource and social repercussions associated with the intangible aspects. Furthermore, potential impacts may concurrently influence the CS of heritage resources. This assessment therefore considers three broad categories adapted from Winter & Baumann (2005, p. 36). These are described in Table 5-1.

| Category          | Description  |  |  |
|-------------------|--|--|--|
| Direct Impact     | Affect the fabric or physical integrity of the heritage resource, for example destruction of an archaeological site or historical building. Direct impacts may be the most immediate and noticeable. Such impacts are usually ranked as the most intense but can often be erroneously assessed as high-ranking.  |  |  |
| Indirect Impact   | Occur later in time or at a different place from the causal activity, or as a result of a complex pathway. For example, restricted access to a heritage resource resulting in the gradual erosion of its CS that may be dependent on ritual patterns of access. Although the physical fabric of the resource is not affected through any direct impact, its significance is affected to the extent that it can ultimately result in the loss of the resource itself. |  |  |
|                   | Result from in-combination effects on heritage resources acting within a host<br>of processes that are insignificant when seen in isolation, but which<br>collectively have a significant effect. Cumulative effects can be:   |  |  |
|                   | • Additive: the simple sum of all the effects, e.g. the reclamation of a historical Tailings Storage Facility (TSF) will minimise the sense of the historic mining landscape.  |  |  |
| Cumulative Impact | • Synergistic: effects interact to produce a total effect greater than the sum of the individual effects, e.g. the removal of all historical TSFs will sterilise the historic mining landscape.  |  |  |
|                   | • Time crowding: frequent, repetitive impacts on a particular resource at the same time, e.g. the effect of regular blasting activities on a nearby rock art site or protected historical building could be high.  |  |  |
|                   | • Neutralizing: where the effects may counteract each other to reduce the overall effect, e.g. the effect of changes from a historic to modern mining landscape could reduce the overall impact on the sense-of-place of the study area.   |  |  |

#### Table 5-1: Impact definition





| Category | Description   |
|----------|---|
|          | <ul> <li>Space crowding: high spatial density of impacts on a heritage<br/>resource, e.g. density of new buildings resulting in suburbanisation<br/>of a historical rural landscape.</li> </ul> |

## 5.4. Secondary Data Collection

Data collection assists in the development of a cultural heritage baseline profile of the study area under consideration. Qualitative data was collected to inform this HIA and was primarily obtained through secondary information sources, i.e. desktop literature review and historical layering.

A survey of diverse information repositories was made to identify appropriate relevant information sources. These sources were analysed for credibility and relevance. These credible, relevant sources were then critically reviewed. The objectives of the literature review include:

- Gaining an understanding of the cultural landscape within which the proposed Project is located; and
- Identify any potential fatal flaws, sensitive areas, current social complexities and issues and known or possible tangible heritage.

Repositories that were surveyed included the South African Heritage Resources Information System (SAHRIS), online/electronic journals and platforms and select internet sources. This HIA includes a summary and discussion of the most relevant findings. Table 5-2 lists the sources consulted in the literature review (refer to Section 14 for more detailed references).

| Reviewed Secondary Data  |              |  |               |
|--|--------------|--|---------------|
|  | Datal        | bases  |               |
| Genealogical Society of South Africa (GSSA)<br>database (2011) |              | University of the Witwatersrand (WITS)<br>Archaeological Database (2010) |               |
| SAHRIS   |              | Wazimap (2017)   |               |
| Statistics South Africa (2011)                                 |              |  |               |
| SAHRIS Cases   |              |  |               |
| Map ID: 802  | Map ID: 772  |  | Case ID: 6688 |
| Map ID: 1200   | Map ID: 2368 |  |               |

#### Table 5-2: Qualitative Data Sources



SRK6560

| Reviewed Secondary Data   |  |                           |  |
|---------------------------|--|---------------------------|--|
| Cited Text                |  |                           |  |
| Behrens & Swanepoel, 2008 | Bojanala Platinum District<br>Municipality, 2020 | Clark, 1982               |  |
| Coetzee, 2008             | Deacon & Deacon, 1999                            | Esterhuysen & Smith, 2007 |  |
| Huffman, 2007             | Johnson, et al., 2006                            | Mitchell, 2002            |  |
| Mucina & Rutherford, 2010 | Open Up, 2017                                    | RLM, 2020                 |  |
| Tourism North West, 2020  | Winter & Baumann, 2005                           |                           |  |

Table 5-3 below lists the sources of historical imagery. Historical layering is a process whereby diverse cartographic sources from various time periods are layered chronologically using Geographic Information Systems (GIS). The rationale behind historical layering is threefold, as it:

- Enables a virtual representation of changes in the land use of a particular area over time;
- Provides relative dates based on the presence or absence of visible features; and
- Identified potential locations where heritage resources may exist within the study area.

#### Table 5-3: Aerial imagery considered

|            | Aerial photographs |           |          |            |      |                                       |
|------------|--------------------|-----------|----------|------------|------|---------------------------------------|
| Job<br>no. | Flight plan        | Photo no. | Map ref. | Area       | Date | Ref.                                  |
| 350        | 006                | 0555      | 2527     | Rustenburg | 1955 | National<br>Geographical<br>Institute |

## 5.5. Primary Data Collection

Shannon Hardwick undertook a pre-disturbance survey of the Project area (including only the preferred alternative) on 05 August 2020. The survey was pedestrian, although the access road was surveyed from the vehicle as it is an operational road used by vehicles. The existing railway line was not surveyed as it is also operational.

The survey was non-intrusive (i.e. no sampling was undertaken) and the aim of the surveys was to:

• Visually record the current state of the cultural landscape; and



• Record a representative sample of the visible, tangible heritage resources present within the development footprint area, site-specific study area and greater study area.

Identified heritage resources were recorded as waypoints using a handheld GPS device. The heritage resources were also recorded through written and photographic records. Plan 3 includes the results of the pre-disturbance survey.

## 5.6. Site Naming Convention

Heritage resources identified by Digby Wells during the field survey are prefixed by the SAHRIS case identification generated for this Project. Information on the relevant period or feature code and site number follows (e.g. 13794/BGG-001). The site name may be shortened on plans or figures to the period/feature code and site number (e.g. BGG-001). Table 5-4 presents a list of the relevant period and feature codes (refer to Section 6.1 for an explanation of what these terms mean).

| Feature or Period Code | Reference                   |
|------------------------|-----------------------------|
| BGG                    | Burial Grounds and Graves   |
| STE                    | (Historical) Structure      |
| HLP                    | Historical Layering Point   |
| LFC                    | Late Farming Community site |
| Wf                     | (Historical) Werf           |

#### Table 5-4: Feature and period codes relevant to this HIA

Heritage resources identified through secondary data collection were prefixed by the relevant SAHRIS case or map identification number (*where applicable*) and the original site name as used by the author of that assessment (e.g. 2881/Site 1).

## 6. Findings and Discussion

This section presents a description of the cultural heritage baseline informed through primary and secondary data collection. The section also includes a summary of the developmental context within which the Project is location and presents the potential socio-economic benefits anticipated to arise from the Project. As required by Section 38(3)(d) of the NHRA, the socioeconomic benefits are compared to the heritage impacts is considered in Section 12.1.

## 6.1. Regional Cultural Heritage Baseline Description

The Project area is predominantly underlain by geological layers comprising the Bushveld Complex (Johnson, et al., 2006). These layers are comprised of intrusive igneous rocks and



are of zero or insignificant palaeontological sensitivity<sup>3</sup> (SAHRA, 2013). As such, these features are not considered further in this assessment.

The cultural heritage baseline description considered the predominant cultural landscape based on the identified heritage resources within the regional and local study area. Table 6-1 presents the broad timeframes for the major periods of the past in South Africa.

| The Stone Age       | Early Stone Age (ESA)             | 2 million years ago (mya) to 250<br>thousand years ago (kya) |  |
|---------------------|-----------------------------------|--|--|
|                     | Middle Stone Age (MSA)            | 250 kya to 20 kya  |  |
|                     | Later Stone Age (LSA)             | 20 kya to 500 CE (Common Era4)                               |  |
| Farming Communities | Early Farming communities (EFC)   | 500 to 1400 CE   |  |
|                     | Late Farming Communities<br>(LFC) | 1100 to 1800 CE  |  |
| Historical Period   | _                                 | 1500 CE to 1994  |  |
|                     |                                   | (Behrens & Swanepoel, 2008)                                  |  |

#### Table 6-1: Archaeological Periods in South Africa

Adapted from Esterhuysen & Smith, (2007)

In total, 29 heritage resources were identified in the literature applicable to the regional, local and site-specific study areas. Figure 6-1 presents the breakdown of the identified heritage resources in terms of the archaeological periods. The predominant tangible heritage resources recorded in the area under consideration demonstrate affiliations with Farming Community Period, particularly the LFC and including one expression of rock art linked to this time period. This notwithstanding, expressions of the MSA and historical period (including burial grounds and graves and the historical built environment) have been recorded in the greater study area.

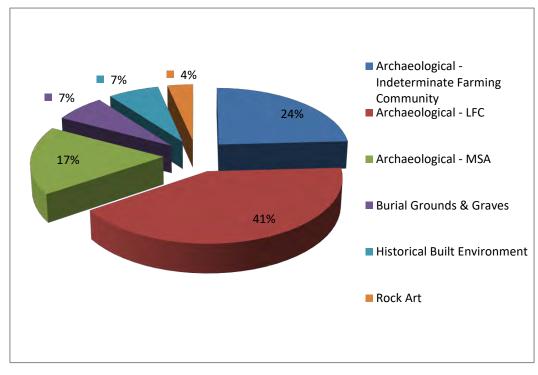
This section defines the cultural landscape through providing a brief description that offers the reader contextual information, as well as assists the identification of potential risks and impacts to the heritage resources.

<sup>&</sup>lt;sup>3</sup> As per the SAHRIS PSM, developments in areas of zero or insignificant palaeosensitivity do not require any palaeontological assessment. As such, any specialist palaeontological assessment has been excluded from the HRM process.

<sup>&</sup>lt;sup>4</sup> Common Era (CE) refers to the same period as *Anno Domini* ("In the year of our Lord", referred to as AD): i.e. the time after the accepted year of the birth of Jesus Christ and which forms the basis of the Julian and Gregorian calendars. Years before this time are referred to as 'Before Christ' (BC) or, here, BCE (Before Common Era).



SRK6560



#### Figure 6-1: Heritage Resources Identified within the Regional Study Area

The Stone Age in southern Africa comprises three broad periods, namely the ESA, MSA and LSA. These periods are characterised by the lithic tools and material culture produced by the various hominid species through time.

The ESA occurred between 2 mya and 250 kya. Lithics from this period comprise predominantly of large handaxes and cleavers made of coarse-grained materials (Esterhuysen & Smith, 2007). These tools are associated with *Australopithecus* and early *Homo* hominid species.

The MSA dates between approximately 300 kya and 20 kya. High proportions of minimallymodified blades, created using the Levallois technique, the use of good quality raw material and the use of bone tools, ochre and pendants characterise the early MSA lithic industries (Clark, 1982; Deacon & Deacon, 1999). These tools were made and used by archaic *Homo sapiens*.

The LSA dates from approximately 40 kya to the historical period. LSA lithics are specialised as specific tools each have specific uses (Mitchell, 2002). Assemblages from this period commonly include diagnostic tools such as scrapers and segments and may include bone points as well.

A review of the available literature demonstrated that the regional study area contains few expressions of the Stone Age (five records or 17% of the previously identified heritage resources). All these records represent the MSA and occur as scatters of artefacts and one isolated lithic (Huffman & Schoeman, 2002; Higgitt, et al., 2015).



The farming community period correlates to the movements of Bantu-speaking agropastoralists moving into southern Africa. Heritage resources associated with this period, specifically the LFC, were recorded in the regional study area. The 20 resources representing the LFC and indeterminate farming community period combined account for 69% of the identified heritage resources in the regional study area. These heritage resources occur as:

- Artefact scatters including decorated and undecorated pottery, grinding stones and hammer stones (van Schalkwyk & Pelser, 1999; Higgitt, et al., 2015);
- One instance of Rock Art engravings (Huffman & Schoeman, 2002); and
- Stonewalling of varying complexity, both with and without additional archaeological artefacts (van Schalkwyk & Pelser, 1999; 2001; Huffman & Schoeman, 2002; Coetzee, 2008; WITS, 2010; Higgitt, et al., 2015).

Archaeological material cultural remains serve as tangible markers of previous occupation. The most visible indicators include ceramics and stonewalling. Stonewalling is the most visible and easily identifiable indicator of occupation. Several variations based on construction technique, coursing, height, shape and internal divisions are known to occur within southern Africa (Huffman, 2007).

Molokwane type settlements are most commonly identified in the literature applicable to the area under consideration. These types of settlements are characterised by:

- Multiple arcs in the outer wall delineating the back courtyards of individual households surrounding a core;
- Small livestock kraals between cattle enclosures and front courtyards; and
- Daga houses in the centre establishing bilobial arrangement of households.

| Central Cattle Pattern |  |                       |  |
|------------------------|--|-----------------------|--|
| Moor Par               | k Cluster                                    | Ntsuanatsatsi Cluster |  |
| Moor Park              | 14 <sup>th</sup> to 16 <sup>th</sup> century | Туре N                | 15 <sup>th</sup> to 17 <sup>th</sup> century |
| Melora                 | 16 <sup>th</sup> century onwards             | Badfontein / Bokoni   | 16 <sup>th</sup> century                     |
| Kwamaza                | 18 <sup>th</sup> century to historic period. | Doornspruit           | 19 <sup>th</sup> century                     |
|                        |  | Klipriviersberg       | 19 <sup>th</sup> century                     |
|                        |  | Type V                | 19 <sup>th</sup> century                     |
|                        |  | Molok                 | wane   |
|                        |  | Туре Z                | 19 <sup>th</sup> century                     |
|                        |  | Туре В                | 19 <sup>th</sup> century                     |
|                        |  | Tukela                | 19 <sup>th</sup> century                     |

#### Table 6-2: Stonewalling types within the regional study area

After Huffman (2007)



Ceramics were an active part of cultural group dynamics, providing a social function through conveying symbols and metaphors. Because of this, archaeologists can use ceramics to show a relative cultural-historical temporal sequence to recognise ceramic users in the archaeological record (Huffman, 2007). Ceramic classification is universally used by archaeologists to establish relative cultural-historical temporal sequences within southern African Farming Communities. In this way, relative dates can be assigned to sites, as well as inferring tenuous cultural similarities or associations.

| Facies        | Period         | Characteristics   |
|---------------|----------------|---|
| Ntsuanatsatsi | 1450 - 1650 CE | Broad stamping in the neck and stamped arcades on the shoulder. Appliqué.                                 |
| Uitkomst      | 1650 – 1820 CE | Stamped arcades, appliqué and blocks of parallel incisions. Also includes stamping and chord impressions. |
| Rooiberg      | 1650 – 1750 CE | Stamped rim band and a mixture of stamped and incised bands with arcades and triangle in the neck.        |

#### Table 6-3: Ceramic facies within the local study area

After Huffman (2007)

The historical period<sup>5</sup> is commonly regarded as the period characterised by contact between Europeans and Bantu-speaking African groups and the written records associated with this interaction. However, the division between the LFC and historical period is artificial, as there is a large amount of overlap between the two.

The town of Kroondal is approximately 10 km away from the town of Rustenburg. Kroondal was established in 1843 on the farm Kronendal (which is now also known as Kroondal) (Tourism North West, 2020). The farm was registered in 1858 in the name Jan Michiel van Helsdingen. A German Lutheran mission was established on the farm. When the mission society could not afford to pay maintenance for anyone but the missionaries, workers left the mission station and settled nearby as independent farmers. The town was surveyed in 1889 and the school was established in 1892.

Rustenburg was originally settled in the 1840s by burghers led by Andries Pretorius (Tourism North West, 2020). The town was founded in 1851 and is the third oldest town within the former Transvaal Province.

Within the literature survey, four records of historical resources were identified. These resources account for 14% of the identified heritage resources. These resources occur as:

• Two instances of individual graves (van Schalkwyk & Pelser, 1999; 2001); and

<sup>&</sup>lt;sup>5</sup> In southern Africa, the last 500 years represents a formative period that is marked by enormous internal economic invention and political experimentation that shaped the cultural contours and categories of modern identities outside of European contact. This period is currently not well documented but is being explored through the 500 year initiative (Swanepoel, et al., 2008).



• The historical built environment, including structural remains and the historical townscape of Kroondal (van Schalkwyk & Pelser, 1999).

#### 6.2. Results from the Verification Survey

Shannon Hardwick undertook a pre-disturbance survey of the preferred proposed Project footprint on 05 August 2020. The survey was pedestrian and non-intrusive. Neither the existing gravel access road or the railway line were surveyed, as both are operational and pose a safety risk should they be surveyed. This notwithstanding, the access road was used to travel to the preferred location alternative and was surveyed from the vehicle.

The survey was recorded as GPS tracks and identified heritage resources were marked as waypoints. Identified heritage resources were also recorded through written notes and photographs. The GPS data are provided in Plan 3.

The following sections describe the observations made during the survey and the outcomes of the survey.

#### 6.2.1. Existing Environment

Table 6-4 presents a summary description of the natural environment for the Rustenburg area. Figure 6-2 below presents an overview of the environment at the time of the verification survey. The environment at the time of the verification survey was disturbed through anthropogenic and animal activities. There is evidence that cattle graze on the land within the proposed Project footprint.

Anthropogenic disturbances included the establishment of the existing RBMR infrastructure adjacent to the proposed Project footprint. Electric pylons have been constructed in and adjacent to the proposed Project footprint and large rocks have been deposited in the proposed footprint. It is assumed these rocks were encountered and relocated during the construction of the RBMR and/or electrical infrastructure. The elevated mound in Figure 6-2 is assumed to be natural, as RBMR have not used the location for the storage of waste rock or other material. Some areas of the footprint area are covered with loose gravel and there are vehicle tracks, indicating the establishment of informal roads in the proposed Project area.





#### Table 6-4: Summary of the Vegetation Setting of the Project

| Biome                       | Bio-region   | Vegetation Type  |  |
|-----------------------------|--|--|--|
|                             |  | Zeerust Thornveld (SVcb3)  |  |
|                             |  | Vegetation consists of deciduous, open to dense, short thorny<br>woodland with an herbaceous layer of grasses. This vegetation is<br>associated with the geological features of the Pretoria Group within the<br>Transvaal Supergroup.                             |  |
|                             |  | The vegetation unit is considered least threatened. Most transformation<br>of the vegetation unit has been through cultivation although some has<br>also occurred through urban transformation and some alien species.<br>Erosion in this unit is very low to low. |  |
|                             |  | Moot Plains Bushveld (SVcb8)   |  |
| Savanna Central<br>Bushveld | Vegetation is characterised by open to closed, low and often thorny<br>savanna and woodlands of varying height and density. The herbaceous<br>layer is comprised of grasses. This unit occurs on geological layers<br>associated with the Pretoria Group and the Malmani dolomites, both<br>from the Transvaal Supergroup, and mafic Bushveld intrusions.<br>The vegetation of this using is considered vulnerable. Cultivation, urban<br>expansion and scattered occurrences of alien vegetation contribute to<br>the transformation of this vegetation unit. Erosion in this unit ranges<br>from very low to moderate. |  |  |
|                             |  | Gold Reef Mountain Bushveld (SVcb9)  |  |
|                             | The tree and shrub layers in this vegetation type are continuous and the<br>herbaceous layer is dominated by grasses. The woody vegetation<br>differs according to the different orientations of the slopes covered by<br>this unit. Vegetation is associated with geological features of the<br>Pretoria Group as well as various subgroups in the Witwatersrand<br>Subgroup.   |  |  |
|                             |  | This vegetation type is considered least threatened and has been<br>transformed through cultivation and urban expansion. Erosion in this<br>unit is very low to low.   |  |

Adapted from Mucina & Rutherford (2010)







**Current Environment and Adjacent Infrastructure** 



Existing Railway and Gravel Access Road Figure 6-2: Results of the Verification Survey showing the Existing Environment

#### 6.2.2. Newly Identified Heritage Resources

A preliminary assessment of the Genealogical Society of South Africa (2011) database did not indicate any burial grounds are known to exist within the Project area.



No new heritage resources were identified during the pre-disturbance survey. This is most likely due to the disturbed nature of the proposed Project area, as described in Section 6.2.1 above.

#### 6.2.3. Results of the Historical Layering

Figure 6-3 presents an overview of the proposed Project area in 1955. The landscape shown in the historical imagery shows a landscape similar to the present-day environment, although it was not as built-up as today. The landscape is dominated by natural vegetation with a water course to the north and northeast of the RBMR. Parts of the areas comprise cultivated fields and roads were established within the area visible on the historical layering that do not follow the roads present in the area today.

There are two structural complexes adjacent to and overlapping with the current RBMR footprint. No structures were identified in the proposed Project footprint.

#### Heritage Impact Assessment

Heritage Resources Management Process for the Rustenburg Base Metals Refinery Bulk Chemical Storage Facility Relocation Project, North West Province

SRK6560



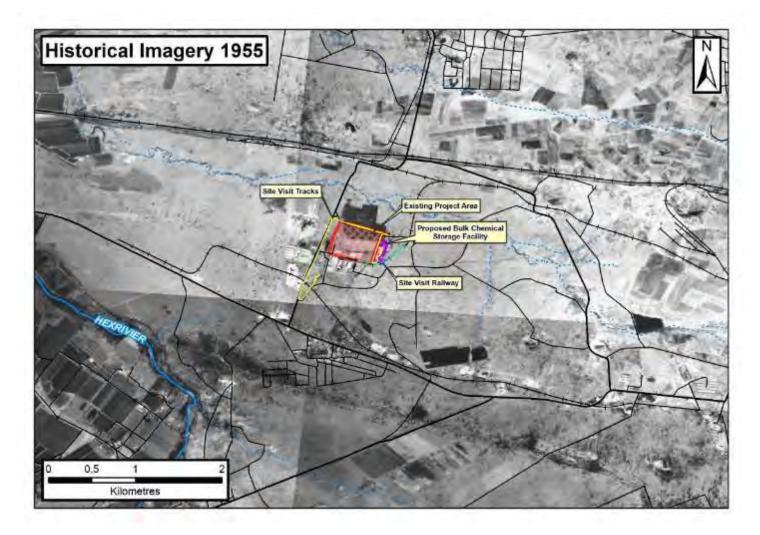
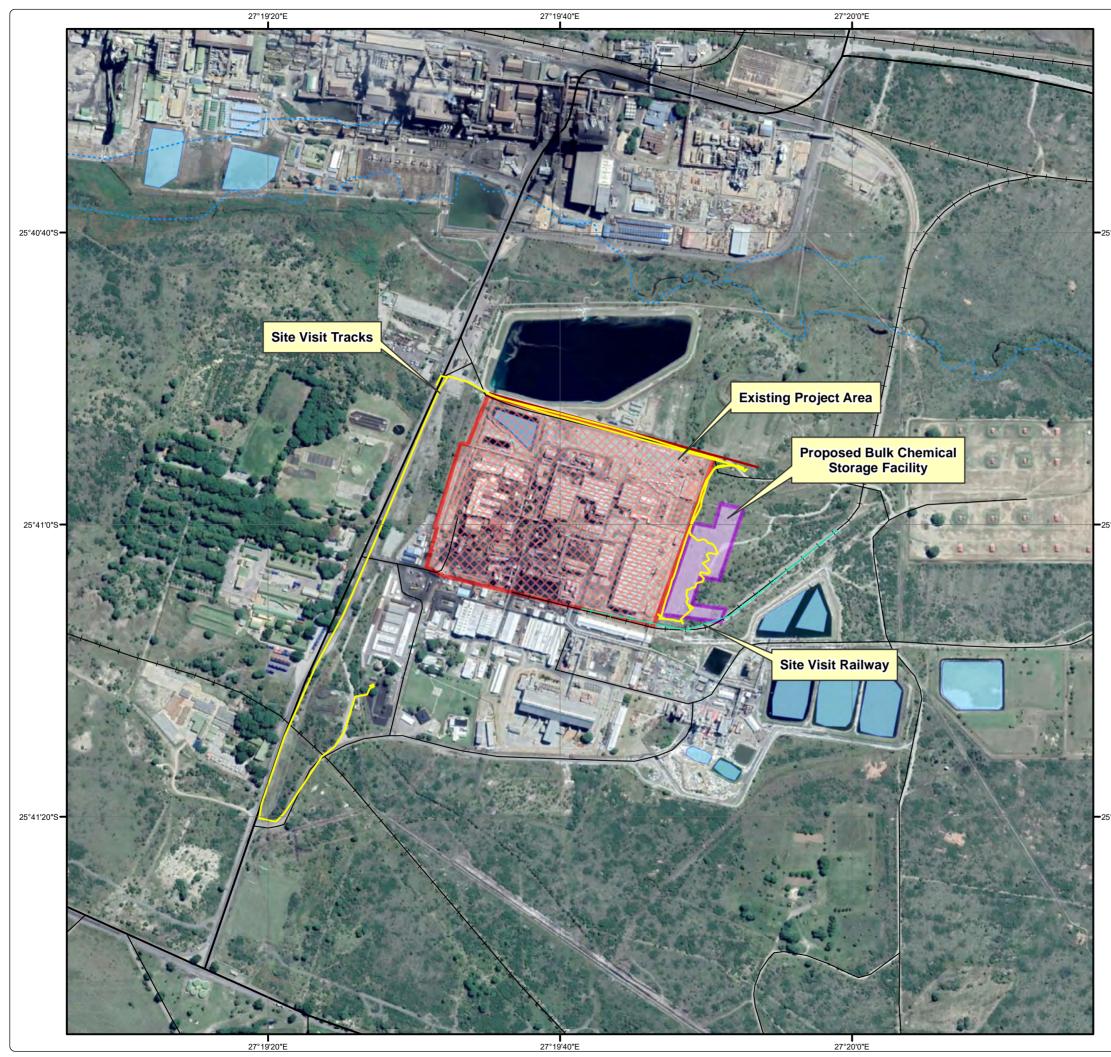


Figure 6-3: Results of the Historical Layering



|          | Anglo Bulk Chemical<br>Storage Facility<br>Relocation<br>Proposed<br>Infrastructure Layout   |
|----------|--|
| °40'40"S | Legend   |
| 4040 5   | Existing Project Area  |
|          | ——— Secondary Road   |
|          | Street   |
|          | Non-Perennial<br>Rivers/Streams  |
|          | —— Access Road   |
|          | -++ Railway Line   |
|          | Site Railway Line  |
|          | ——— Site Visit Tracks  |
| °41'0"S  | Proposed Bulk Chemical<br>Storage Facility   |
|          | Dam/Lake   |
|          |  |
| °41'20"S | DIGBY WELLS  |
|          | ENVIRONMENTAL  •Sustainability •Service •Positive Change •Professionalism •Future Focused •Integrity   |
|          | Projection: Transverse Mercator         Ref #: SRK6560_H_05_AMT           Datum: WGS 1994         Revision Number: 1           Central Meridian: 27°E         Date: 02/10/2020 |
|          | N 0 100 200 400  |
|          | Metres<br>1:8 000  |
|          | www.digbywells.com © Digby Wells Environmental   |



SRK6560

#### 6.3. Developmental Context and Anticipated Socio-economic Benefits

This section provides a brief overview<sup>6</sup> of the socio-economic context within with the Project will be situated. This section presents a summary of the information included in the Integrated Development Plans (IDPs) for the local and district municipalities (Bojanala Platinum District Municipality, 2020; RLM, 2020). Information from Wazimap (2017) has been used to supplement the IDP data.<sup>7</sup>

The 2011 census registered 3 748 435 people living in the North West Province (Wazimap, 2017). The province includes four district municipalities, of which BDM is the largest in terms of population size. The BDM includes five local municipalities, of which RLM is the largest in terms of population size. As of the 2011 Census, 1 507 506 people were residing in the BDM and 549 575 people were living in the RLM.

The RLM includes 45 wards and the Project is located in Ward 34. This ward is a combination of rural landscapes and urban settlements. The ward includes Entabeni, Mfidikoe and Bokamoso and a small portion of Rustenburg. As of the 2011 Census, Ward 34 had a population of 10 692, which is not the smallest of the wards in terms of population size, is one of the smaller wards in the RLM. Population sizes within the RLM vary from 3 112 to 25 299 residents (Wazimap, 2017).

Table 6-5 presents an overview of the employment status of the population. In this table, 'not applicable' refers to those who are not considered to be of working age (i.e. individuals younger than 18 and older than 65 years of age). Discouraged work-seekers refers to individuals who are unemployed but who are not actively seeking work.

| Statistics (2011)                    | Ward 34 |       | RLM     |       | BDM       |       |
|--------------------------------------|---------|-------|---------|-------|-----------|-------|
| Statistics (2011)                    | No.     | %     | No.     | %     | No.       | %     |
| Population                           | 10 692  | -     | 549 575 | -     | 1 507 506 | -     |
| Working Age Population (18<br>to 64) | 8 338   | 78%   | 375 961 | 68.4% | 958 451   | 63.6% |
| Employed                             | 3 873   | 36.2% | 196 080 | 35.7% | 436 692   | 29%   |
| Unemployed                           | 2 119   | 19.8% | 70 391  | 12.8% | 193 123   | 12.8% |
| Discouraged work-seeker              | 241     | 2.3%  | 11 265  | 2%    | 41 293    | 2.7%  |
| Not applicable                       | 2 102   | 19.7% | 150 971 | 27.5% | 478 117   | 31.7% |

<sup>&</sup>lt;sup>6</sup> Refer to the Social Impact Assessment (SIA) compiled in support of the EIA for a more detailed description of the current socio-economic baseline condition, the developmental context and the anticipated social benefits arising from the Project.

<sup>&</sup>lt;sup>7</sup> These data were used because it realigns the 2011 Census data captured and presented by Statistics South Africa (2011) with new municipal boundaries used in the 2016 Municipal Elections (Open Up, 2017). This report uses the Census 2011 data the 2016 Community Survey data are not yet available at ward level.





| Statistics (2011)             | Ward 34 |     | RLM     |     | BDM     |       |
|-------------------------------|---------|-----|---------|-----|---------|-------|
|                               | No.     | %   | No.     | %   | No.     | %     |
| Other not economically active | 2 357   | 22% | 120 867 | 22% | 358 280 | 23.8% |

Adapted from Statistics South Africa (2011) and Wazimap (2017)

The unemployment rate has been highlighted as an issue at the local municipality level as well as within several individual wards within the RLM. Ward 34 was not one of the wards within which unemployment was highlighted as a challenge or a need to be addressed by the community (RLM, 2020).

Within the BDM, the mining industry contributed the largest contribution to the Gross Value Added (GVA) to both the BDM and the North West economies (Bojanala Platinum District Municipality, 2020). In 2016, this contribution was 63.5% of the BDM economy and 77.3% of the provincial economy. The community services sector (which includes government services) and the finance sector are the second and third largest sectors respectively. The agriculture sector contributes the smallest portion.

The majority of the platinum mining activities within the BDM are located within the RLM (RLM, 2020). The mining belt runs parallel to the north of the Magaliesberg Mountains, extending from the Pilansberg to the City of Tshwane. The economic, social and physical characteristics of the RLM have largely been influenced by the mining activities established in the district and local municipality. Mining activities have influenced the settlement patterns by creating physical barriers and fragmenting settlements while simultaneously concentrating populations with the employment opportunities. Concentrations of informal settlements follow the mining belt, especially near the mine shafts.

The Executive Mayor in his foreword in the IDP noted a decline in productivity within the mining sector and related industries within the local municipality (RLM, 2020). As a result, the planning components of the RLM IDP have focused on developments in other sectors to reduce the unemployment levels in the municipality. This includes potential projects within the tourism sector linked to the mining heritage of the RLM.

The proposed Project is located in an area characterised by high unemployment levels. Mining is the largest contributor to the GVA for the BDM and the North West Province but is showing a decline in the RLM. As a result, the RLM intends to focus on the development of other sectors within the local municipality to address the high levels of unemployment.

## 7. Impact Assessment

This report considered the potential impacts that may be caused through the establishment and operation of the new Bulk Chemical Storage Facility, upgrade and operation of the existing access road and the installation of siding on the existing railway line as described in Section 2 above. No heritage resources were identified within the proposed development footprint area and therefore no direct impacts to heritage resources are envisaged. This notwithstanding,



the Project does pose the risk of cumulative impacts on the landscape and there is potential for low-risk and unplanned events to occur. These are discussed below.

## 7.1. Cultural Significance of the Identified Landscape

Heritage resources are intrinsic to the history and beliefs of communities. They characterise community identity and cultures and are finite, non-renewable and irreplaceable. Considering the innate value of heritage resources, HRM acknowledges that these have lasting worth as evidence of the origins of life, humanity and society. Notwithstanding the inherent value ascribed to heritage, it is incumbent on the assessor to determine the significance of these resources to allow for the implementation of appropriate management. This is achieved through assessing the value of heritage resources relative to the prescribed criteria encapsulated in policies and legal frameworks.

This section presents a statement of CS as is relevant to newly-identified heritage resources and the greater cultural landscape of the site-specific study area. The statement of significance considers the importance or the contribution of the identified heritage resources and the landscape to four broad value categories: aesthetic, historical, scientific and social, to summarise the CS and other values described in Section 3(3) of the NHRA.

No previously unknown heritage resources were identified in the proposed Project area and the CS of the cultural landscape within the site-specific area has not been assessed.

#### 7.2. Heritage Impact Assessment

The assessment of potential heritage resources considers the aforementioned activities associated with the Project, specifically the construction and operation of the new Bulk Chemical Storage Facility, upgrade and operation of the existing access road and the installation of siding on the existing railway line. Potential impacts from these activities are discussed below, grouped according to the three phases of the Project lifecycle.

#### 7.2.1. Construction Phase

Table 7-1 presents a summary of the activities comprising the construction phase of the Project (as described in Section 2.2) and summarises the potential risks of impacts to the heritage landscape posed by these activities.

| Interaction                      | Potential Impact   |
|----------------------------------|--|
| Site and/or vegetation clearance | Where Project infrastructure layouts occur on or<br>in proximity to heritage resources, these Project- |
| Construction of infrastructure   | related activities present the risk of a direct negative impacts to heritage resources afforded        |

#### Table 7-1: Construction Phase Interactions and Impacts of Activity



| Interaction                            | Potential Impact   |
|--|--|
| Installation of siding on railway line | general protection under Sections 34, 35 and/or<br>36 of the NHRA (i.e. historical structure,<br>archaeological and palaeontological resources |
| Upgrade (paving) of access road        | and/or burial grounds and graves). Direct<br>impacts can include damage to or destruction of<br>the heritage resource.                         |

No heritage resources were identified in proximity to or within the proposed Project layout. Digby Wells does not envisage any impact to the heritage resources of significance from the above-mentioned activities and has therefore not assessed these impacts further in this report.

## 7.2.2. Operational Phase

Table 7-2 presents a summary of the activities comprising the construction phase of the Project (as described in Section 2.2) and summarises the potential risks of impacts to the heritage landscape posed by these activities.

| Table 7-2: Operational | Phase Interactions a | and Impacts of Activity |
|------------------------|----------------------|-------------------------|
|                        |                      |                         |

| Interaction  | Potential Impact  |
|--|---|
| Receiving, storage and distribution of chemical reagents     | Where Project infrastructure layouts occur on or<br>in proximity to heritage resources, these Project-<br>related activities present the risk of a direct   |
| Transportation of chemical reagents (road and rail)          | negative impacts to heritage resources afforded<br>general protection under Sections 34, 35 and/or<br>36 of the NHRA (i.e. historical structure,<br>archaeological and palaeontological resources |
| Maintenance Activities and upkeep ( <i>where necessary</i> ) | and/or burial grounds and graves). Direct impacts can include damage to or destruction of the heritage resource.  |

No heritage resources were identified in proximity to or within the proposed Project layout. Digby Wells does not envisage any impact to the heritage resources of significance from the above-mentioned activities and has therefore not assessed these impacts further in this report.

## 7.2.3. Decommissioning Phase

Table 7-3 presents a summary of the activities comprising the construction phase of the Project (as described in Section 2.2) and summarises the potential risks of impacts to the heritage landscape posed by these activities.



| Interaction                                | Potential Impact   |  |
|--|--|--|
| Demolition and removal of infrastructure   | Where Project infrastructure layouts occur on or<br>in proximity to heritage resources, these Project-<br>related activities present the risk of a direct<br>negative impacts to heritage resources afforded<br>general protection under Sections 34, 35 and/or<br>36 of the NHRA (i.e. historical structure,<br>archaeological and palaeontological resources<br>and/or burial grounds and graves). Direct<br>impacts can include damage to or destruction of<br>the heritage resource. |  |
| Rehabilitation activities                  |  |  |
| Post-closure monitoring and rehabilitation | Should any infrastructure intended for demolition<br>increase in age to older than 60 years during the<br>Project lifecycle, the structure must be<br>considered a heritage structure. Any alterations<br>to these structures will be subject to a NHRA<br>Section 34 permit application process.  |  |

#### Table 7-3: Decommissioning Phase Interactions and Impacts of Activity

No heritage resources were identified in proximity to or within the proposed Project layout. Digby Wells does not envisage any impact to the heritage resources of significance from the above-mentioned activities and has therefore not assessed these impacts further in this report.

## 7.3. Cumulative Impacts

Cumulative impacts occur from in-combination effects of various impacts on heritage resources acting within a host of processes that result in an incremental effect. The importance of identifying and assessing cumulative impacts is that the whole is often greater than the sum of its parts. This implies that the total effect of multiple stressors or change processes acting simultaneously on a system may be greater than the sum of their effects when acting in isolation.

This Project in conjunction with other planned developments in line with the strategic development plans for the North West Province requires consideration to identify the possible in-combination effects of various impacts to known heritage resources. Table 7-4 presents a summary of the possible cumulative impacts of the Project.



SRK6560

#### Table 7-4: Summary of Potential Cumulative Impacts

| Туре               | Cumulative Impact   | Direction of<br>Impact | Extent of<br>Impact |
|--------------------|---|------------------------|---------------------|
| Space-<br>Crowding | The establishment of the proposed Bulk Chemical<br>Storage Facility adds to the existing infrastructure<br>within the study area and, in so doing, decreases the<br>area of open land on which heritage resources could<br>potentially exist. | Negative               | Site-specific       |

## 7.4. Unplanned and Low Risk Events

This section considers the potential risks to protected heritage resources, as well as the potential heritage risks that could arise *for* RBMR in terms of implementation of the Project. These two aspects are discussed separately.

Section 6.2.2 describes the heritage resources identified during the pre-disturbance survey; however, this is not an exhaustive list of all heritage resources within the proposed Project area. Should heritage resources be identified during Project activities, and where RBMR knowingly does not take proactive management measures, potential risks to RBMR may include litigation in terms of Section 51 of the NHRA and social or reputational repercussions. Table 7-5 presents a summary of the primary risks that may arise for RBMR.

#### Table 7-5: Identified Heritage Risks that may arise for RBMR

| Description  | Primary Risk   |
|--|--|
| Heritage resources with a high CS rating are inherently<br>sensitive to any development in so far that the continued<br>survival of the resource could be threatened. In addition<br>to this, certain heritage resources are formally protected<br>thereby restricting various development activities. | Negative Record of Decision (RoD) and/or<br>development restrictions issued by<br>NWPHRA and/or SAHRA in terms of<br>Section 38(8) of the NHRA.              |
| Impacting on heritage resources formally and generally<br>protected by the NHRA without following due process.<br>Due process may include social consultations and/or<br>permit application processes to SAHRA and/or<br>NWPHRA.   | <ul> <li>Fines;</li> <li>Penalties;</li> <li>Seizure of Equipment;</li> <li>Compulsory Repair / Cease Work<br/>Orders; and</li> <li>Imprisonment.</li> </ul> |

If additional heritage resources are identified during Project-related activities, the potential risks to those heritage resources will need to be assessed. Table 7-6 provides an overview of



these potential unplanned events, the subsequent impact that may occur and mitigation measures and management strategies to remove or reduce these risks.

| Unplanned event  | Potential impact  | Mitigation / Management /<br>Monitoring   |
|--|---|---|
| Encountering unidentified <i>in</i><br><i>situ</i> remnants of historical built<br>environment resources during<br>the implementation of the<br>Project. | Damage or destruction of<br>heritage resources generally<br>protected under Section 34 of<br>the NHRA |   |
| Accidental exposure of <i>in situ</i><br>archaeological material during<br>the implementation of the<br>Project.   | Damage or destruction of<br>heritage resources generally<br>protected under Section 35 of<br>the NHRA | Establish Chance Find<br>Procedures (CFPs) as a<br>condition of authorisation and in    |
| Accidental exposure of <i>in situ</i><br>burial grounds or graves during<br>the implementation of the<br>Project.  | Damage or destruction of<br>heritage resources generally  | conformance with IFC PS 8.<br>Refer to Section 11 for more<br>detailed recommendations. |
| Accidental exposure of human<br>remains during the<br>decommissioning and<br>rehabilitation and closure<br>phases of the Project.                        | protected under Section 36 of<br>the NHRA.  |   |

#### Table 7-6: Identified Unplanned Events and Associated Impacts

## 8. Environmental Management Plan

Table 8-1 below summarises the outcomes of the HRM process that must be included in the Environmental Management Plan (EMP).

#### Table 8-1: HRM Specialist Recommendations for the Environmental Management Plan

| Activities                              | Potential Impacts   | Aspects<br>Affected  | Phase   | Mitigation Measure                             | Mitigation Type | Time period for<br>implementation            |
|---|---|----------------------|---|--|-----------------|--|
| All Activities outlined     Section 2.2 | Damage to or destruction of previously unidentified heritage resources. | Cultural<br>Heritage | Construction<br>Operation<br>Decommissioning<br>Closure | <ul> <li>Develop and implement CFP.</li> </ul> | Control         | Before the<br>commencement of the<br>Project |





SRK6560

## 9. Monitoring Programme

Section 11 includes recommended mitigation measures and management strategies. These recommendations do not include a monitoring programme.

## **10. Consultation and Stakeholder Comments**

The formal consultation process affords Interested and Affected Parties (I&APs) opportunities to engage in the EIA process. The objectives of the Stakeholder Engagement Process (SEP) include the following:

- To ensure that I&APs are informed about the project;
- To provide I&APs with an opportunity to engage and provide comment on the project;
- To draw on local knowledge by identifying environmental and social concerns associated with the project;
- To involve I&APs in identifying methods in which concerns can be addressed;
- To verify that stakeholder comments have been accurately recorded; and
- To comply with the legal requirements.

The Public Participation Process (PPP) will be completed upon the distribution of the HIA as a process separate to the heritage specialist assessment. All formal consultation undertaken was associated with the PPP and the regulated 30-day public consultation period. Any relevant information or comments received during the are included in the Final Scoping Report (FSR) compiled by SRK. Should any I&AP comments be submitted in relevance to heritage resources during the SEP for the Draft EIA report, these will be considered in the final EIA Report.

Site surveys can often present an opportunity for informal consultation with specific stakeholders (usually farm owners, managers and employees). This consultation can result in the identification of burial grounds and graves – importantly, these could include formal burial grounds or graves, sometimes with no visible surface markers – or in the identification of sacred sites or other places of importance, which may not otherwise be identified. Digby Wells did not identify any opportunity for informal consultation during the pre-disturbance survey, as the Project area is located in an operational area which is not accessible to members of the public. The heritage consultant was accompanied by representatives from the RBMR.

## **11. Recommendations**

No heritage resources were identified within the proposed Project area. This is most likely due to the disturbed nature of the existing environment. This notwithstanding, there is still potential for RBMR to encounter unidentified heritage resources during Project-related activities. To minimise unplanned direct impacts to unidentified heritage resources, and where no such procedure has been developed during previous activities at the site, RBMR must develop a



generic CFP which must be approved by the HRAs and which must be implemented prior to the commencement of the Project. Appendix B includes a generic CFP.

## **12. Reasoned Opinion Whether Project Should Proceed**

Based on the understanding of the Project while considering the results of this assessment and the potential environmental impacts should the Project not go ahead, Digby Wells does not object to the Project from a heritage perspective provided the recommendations detailed above are adopted.

#### 12.1. Socio-economic Benefit versus Heritage Impacts

Based on a review of the applicable planning documents and available socio-economic data detailed in Section 6.3 above, the potential socio-economic benefits that will arise from the Project outweigh the identified risks and impacts to the known heritage resources within the site-specific study area. This statement is supported by the following statements:

- No heritage resources were identified in the site-specific study area and potential risks to unidentified heritage resources can be managed through the recommendations included in Section 11 above;
- The Project seeks to proactively mitigate or prevent a significant negative impact to the environment, which is expected to occur should the Project not go ahead; and
- Although not directly contributing to long-term employment opportunities, the implementation of the Project will ensure that operations at the RBMR will continue. Should the Project not go ahead, this may jeopardise operations and, in turn, current employment at the RBMR.

## 13. Conclusion

The aim of the HRM process was to comply with regulatory requirements contained within Section 38 of the NHRA through the following:

- Defining the cultural landscape within which the Project is situated;
- Identifying, as far as is feasible, heritage resources that may be impacted upon by the project as well as define the CS;
- Assessing the possible impacts to the identified heritage resources;
- Considering the socio-economic benefits of the Project; and
- Providing feasible mitigation and management measures to avoid, remove or reduce perceived impacts and risks.

These objectives were met as presented in Sections 6 through 12 above. Based on the understanding of the Project while considering the results of this assessment, Digby Wells does not object to the Project provided the recommendations detailed above are adopted.



SRK6560

## 14. Works Cited

Behrens, J. & Swanepoel, N., 2008. Historical Archaeologies of Southern Africa: Precedents and Prospects. In: N. Swanepoel, A. Esterhuysen & P. Bonner, eds. *Five Hundred Years Rediscovered: South African Precedents and Prospects.* Johannesburg: Wits University Press, pp. 23-39.

Bojanala Platinum District Municipality, 2020. *Reviewed Integrated Development Plan 2020-21,* Rustenburg: Unpublished Government Planning Document, available at http://www.bojanala.gov.za/Bojanala/idp/.

Clark, J., 1982. The cultures of the Middle Palaeolithic/Middle Stone Age. In: J. Clark, ed. *The Cambridge History of Africa, Volume 1: From the Earliest Times to c. 500 BC.* Cambridge: Cambridge University Press, pp. 248-341.

Coetzee, F. P., 2008. *Cultural Heritage Survey of the Farm Rietfontein 388 JQ, Rustenburg District, North West Province,* UNISA Department of Anthropology & Archaeology: Unpublished report prepared for TAC Drilling (Pty) Ltd. SAHRIS Map ID: 02368.

Deacon, H. & Deacon, J., 1999. Human Beginnings in South Africa. Cape Town: David Phillip.

Esterhuysen, A. & Smith, J., 2007. Stories in stone. In: P. Delius, ed. *Mpumalanga: History and Heritage: reclaiming the past, defining the future.* Pietermaritzburg: University of KwaZulu-Natal Press, pp. 41-67.

Genealogical Society of South Africa, 2011. *Google Earth Cemetery Initiative*. Google Earth Database: Genealogical Society of South Africa Database.

Higgitt, N., du Piesanie, J. & Nel, J., 2015. *Heritage Scoping Report: Lanxess Chrome Mine - Section 102 Amendment,* Digby Wells Environmental: Unpublished report prepared for Lanxess Chrome Mine (Pty) Ltd. SAHRIS Case ID: 6688.

Huffman, T. N., 2007. *Handbook to the Iron Age: The Archaeology of Pre-Colonial Farming Societies in Southern Africa.* Durban: University of KwaZulu-Natal Press.

Huffman, T. N. & Schoeman, M. H., 2002. *Archaeological Study for the Western Limb Tailings Re-treatment Project, Rustenburg,* Archaeological Resources Management: Unpublished report prepared for Anglo Platinum Management Services. SAHRIS Map ID: 00772.

Johnson, M. R., Anhauesser, C. R. & Thomas, R. J., 2006. *The Geology of South Africa.* 2009 Reprint (with minor corrections) ed. Johannesburg: Council for Geosciences.

Mitchell, P., 2002. *The Archaeology of Southern Africa.* Cambridge: Cambridge University Press.

Mucina, L. & Rutherford, M. C., 2010. *The Vegetation of South Africa, Lesotho and Swaziland.* CD Edition ed. Pretoria: South African National Biodiversity Insitute (SANBI).

Open Up, 2017. Wazimap updated with 2016 Municipal Election Results and new municipalities. [Online]



Availableat:<a href="https://openup.org.za/articles/wazimap-2016-update.html">https://openup.org.za/articles/wazimap-2016-update.html</a>[Accessed 10 September 2020].

RLM, 2020. *Rustenburg Local Municipality Integrated Development Plan Review: Financial Year 2020/21,* Rustenburg: Unpublished government planning document, available at: https://www.rustenburg.gov.za/document-category/idp/.

SAHRA, 2013. SAHRIS Fossil Heritage Layer Browser. [Online] Available at: <u>https://www.sahra.org.za/sahris/fossil-heritage-layer-browser</u> [Accessed 11 August 2020].

StatisticsSouthAfrica,2011.StatisticsbyPlace.[Online]Availableat:<a href="http://www.statssa.gov.za/?page\_id=964">http://www.statssa.gov.za/?page\_id=964</a>[Accessed 10 September 2020].

TourismNorthWest,2020.https://www.tourismnorthwest.co.za/.[Online]Availableat:<a href="https://www.tourismnorthwest.co.za/rustenburg-0">https://www.tourismnorthwest.co.za/rustenburg-0</a>[Accessed 20 August 2020].

TourismNorthWest,2020.Towns:Kroondal.[Online]Availableat:<a href="https://www.tourismnorthwest.co.za/">https://www.tourismnorthwest.co.za/</a>[Accessed 20 August 2020].

van Schalkwyk, J. A. & Pelser, A., 1999. *A Survey of Cultural Resources on the Farms Sruitfontein 341 JQ and Kafferskraal 342 JQ, Rustenburg District,* National Cultural History Museum: Unpublished report prepared for Metago Environmental Engineers. SAHRIS Map ID: 00802.

van Schalkwyk, J. A. & Pelser, A., 2001. *A Survey of Cultural Resources on the farm Kroondal 304 JQ, East of Rustenburg,* National Cultural History Museum: Unpublished report prepared for Kroondal Platinum Mines. SAHRIS Map ID: 01200.

| Wazimap,         | 2017.          | Wazimap. | [Online]               |
|------------------|----------------|----------|------------------------|
| Available        | at:            |          | https://wazimap.co.za/ |
| [Accessed 10 Sep | otember 2020]. |          |                        |

Winter, S. & Baumann, N., 2005. *Guidelines for involving heritage specialists in EIA processes: first edition.CSIR Report No ENV-S-C 2005 053 E,* Cape Town: Provincial Government of the Western Cape, Department of Environmental Affairs & Development Planning.

WITS, 2010. *Archaeological Site Database,* Johannesburg: Department of Geography, Archaeology and Environmental Science.



# Appendix A: Glossary of Terms



SRK6560

## **GLOSSARY OF TERMS**

| Term   | Definition   |  |
|--|--|--|
| Archaeological   | Material remains resulting from human activity that are in a state of disuse<br>and older than 100 years, including artefacts, human and hominid<br>remains and artificial features and structures. Rock art created through<br>human agency older than 100 years, including any area within 10 m of<br>such representation. Wrecks older than 60 years - either vessels or<br>aircraft - or any part thereof that was wrecked in South Africa on land,<br>internal or territorial waters, and any cargo, debris or artefacts found or<br>associated therewith. Features, structures and artefacts associated with<br>military history that are older than 75 years and the sites on which they<br>are found, e.g. battlefields. |  |
| Archaeologist  | A trained professional who uses scientific methods to excavate, record<br>and study archaeological sites and deposits.   |  |
| Artefact   | Any object manufactured or modified by human beings.   |  |
| Burial Grounds and<br>Graves Consultation<br>(BGGC)  | The regulated consultation process required in terms of Section 36 of the NHRA and Regulation GNR 548 to the Act when burial grounds and graves are identified within a project area.  |  |
| Ceramic (syn. pottery)   | In an archaeological context any vessel or other object produced from<br>natural clay that has been fired. Indigenous ceramics associated with<br>Farming Communities are low-fired wares, typically found as potsherds.<br>Imported and more historic ceramics generally include high-fired wares<br>such as porcelain, stoneware, etc.   |  |
| Ceramic facies /<br>facies   | <ul> <li>Subgroups of a primary ceramic tradition or sequence. Typically used ceramic analyses. Various facies are attributed to different tempor periods based of radiometric dates obtained from archaeologic contexts. Facies are often used to infer cultural identity of archaeologic groups. However, in context of this study identified ceramic facies mere provide a relative temporal context for archaeological sites in the landscape.</li> </ul>  |  |
| Ceramic traditionThe sequence of ceramic styles that develop out of each other<br>a continuum. A tradition is the primary group to which a<br>ceramic facies belong. A ceramic tradition can be broadly<br>with various linguistic and cultural groups, but do not represent<br>ethnic identity, especially during the LFC period. |  |  |
| Conservation   | In relation to heritage resources includes the protection, maintenance, preservation and sustainable use of places or objects so as to safeguard their cultural significance.  |  |



SRK6560

| Term                           | Definition  |  |
|--------------------------------|---|--|
| Cultural significance<br>(CS)  | The aesthetic, architectural, historical, scientific, social, spiritual, linguistic<br>or technological value or significance. A heritage may have cultural<br>significance or other special value because of its:<br>Importance in the community, or pattern of South Africa's history.<br>Possession of uncommon, rare or endangered aspects of South Africa's<br>natural or cultural heritage<br>Potential to yield information that will contribute to an understanding of<br>South Africa's natural or cultural heritage.<br>Importance in demonstrating the principal characteristics of a particular<br>class of South Africa's natural or cultural places or objects.<br>Importance in exhibiting particular aesthetic characteristics valued by a<br>community or cultural group.<br>Importance in demonstrating a high degree of creative or technical<br>achievement at a particular period.<br>Strong or special association with a particular community or cultural group<br>for social, cultural or spiritual reasons.<br>Strong or special association with the life or work of a person, group or<br>organisation of importance in the history of South Africa. |  |
| Development                    | Any physical intervention, excavation, or action, other than those caused<br>by natural forces, which may in the opinion of a heritage authority in any<br>way result in a change to the nature, appearance or physical nature of a<br>place, or influence its stability and future well-being, including:<br>Construction, alteration, demolition, removal or change of use of a place<br>or a structure at a place.<br>Carrying out any works on or over or under a place.<br>Subdivision or consolidation of land comprising, a place, including the<br>structures or airspace of a place.<br>Constructing or putting up for display signs or hoardings.<br>Any change to the natural or existing condition or topography of land.<br>Any removal or destruction of trees, or removal of vegetation or topsoil.  |  |
| Early Farming<br>Community/ies | The first Farming Communities (also known as Early Iron Age) that appear in the southern archaeological record during the early first millennium CE. The EFC period is generally dated from c. 200 CE to 1000 CE.   |  |
| Early Stone Age                | The South African ESA dates from ~3 Mya to c. 250 Kya. This period is associated with later <i>Australopithecus and</i> early <i>Homo</i> species. The lithic industries that characterise the ESA include Oldowan and Early Acheulian, typically as simple core tools, choppers handaxes and cleavers.   |  |
| Excavation                     | The scientific excavation, recording and retrieval of archaeological deposit and objects through the use of accepted archaeological procedures and methods, and excavate has a corresponding meaning.   |  |



SRK6560

| Term                     | Definition  |  |  |
|--------------------------|---|--|--|
| Farming<br>Community/ies | Term signifying the appearance in the southern African archaeological of<br>Bantu-speaking agricultural based societies from the early first<br>millennium CE. The term replaces the <i>Iron Age</i> as a more accurate<br>description for groups who practiced agriculture and animal husbandry,<br>extensive manufacture and use of ceramics, and metalworking. The<br>Farming Community period is divided into an Early and Late phase. The<br>use of Later Farming Communities especially removes the artificial<br>boundary between archaeology and history.   |  |  |
| Field Rating             | SAHRA requires heritage resources to be provisionally rated in<br>accordance with Section 7 of the NHRA that provides a three tier grading<br>system of resources that form part of the national estate. The rating<br>system distinguishes between four categories:<br>Grade I: Heritage resources with qualities so exceptional that they are of<br>special national significance.<br>Grade II: Heritage resources which, although forming part of the national<br>estate, can be considered to have special qualities which make them<br>significant within the context of a province or a region.<br>Grade III: Other heritage resources worthy of conservation.<br>General Protected: i.e. generally protected in terms of Sections 33 to 37<br>of the NHRA. |  |  |
| Formal protection        | Places with qualities so exceptional that they are of special national significance as national heritage sites or that have special qualities as provincial heritage sites.   |  |  |
| General protection       | Generalprotectionsareaffordedto:Objectsprotected in termsof lawsof foreignstates.Structuresolderthan60years.Archaeological and palaeontological sitesand material and meteorites.Burialgroundsandgraves.Public monumentsand memorials.graves.   |  |  |
| Grave                    | A place of interment and includes the contents, headstone or other marker of such a place, and any other structure on or associated with such place.  |  |  |



SRK6560

| Term                                | Definition   |  |  |
|-------------------------------------|--|--|--|
| Heritage Impact<br>Assessment (HIA) | An assessment of the cultural significance of, and possible impacts on, diverse heritage resources that may be affected by a proposed development. A HIA may include several specialist elements such as archaeological, built environment and palaeontological studies. The HIA must supply the heritage authority with sufficient information about the sites to assess, with confidence, whether or not it has any objection to a development, indicate the conditions upon which such development might proceed and assess which sites require permits for destruction, which sites require mitigation and what measures should be put in place to protect sites that should be conserved. The content of HIA reports are clearly outlined in Section 38(3) of the NHRA and SAHRA Minimum Standards. |  |  |
| Heritage resource                   | Any place or object of cultural significance.  |  |  |
| Heritage resources<br>management    | Process required when development is intended categorised as:<br>Any linear development exceeding 300m in length.<br>Construction of a bridge or similar structure exceeding 50 m in length.<br>Any activity which will change the character of a site exceeding 0.5<br>hectares in extent or involving three or more existing erven or<br>subdivisions thereof or that have been consolidated within the past five<br>years or costs of which will exceed a sum set in terms of regulations by<br>SAHRA or a provincial heritage resources authority.<br>Re-zoning of a site exceeding one hectare in extent.<br>Any other category of development provided for in regulations by SAHRA<br>or a provincial heritage resources authority.  |  |  |
| Heritage site                       | Any place declared to be a national heritage site by SAHRA or a place declared to be a provincial heritage site by a provincial heritage resources authority.  |  |  |
| Late Farming<br>Community/ies       | Farming Communities who either developed / evolved from EFC groups, or who migrated into southern African from the late first millennium / early second millennium CE. The LFC period evidences distinct changes in socio-political organisation, settlement patterns, trade and economic activities, including extensive trade routes. The LFC period is generally dated from c. 1000 CE well into the modern historical period of the nineteenth century.  |  |  |
| Late Stone Age                      | The South African LSA dates from ~30 Kya. This period is associated with modern <i>Homo sapiens sapiens</i> and the complex hunter-gatherer societies, ancestral to the Bushmen / San and Khoi. The LSA lithic assemblage contains microlithic technology and composite tools such as arrows commonly produced from fine-grained cryptocrystalines, quarts and chert. The LSA is also associated with archaeological rock art including both paintings and engravings.   |  |  |



SRK6560

| Term                            | Definition   |  |  |
|---------------------------------|--|--|--|
| Living / intangible<br>heritage | The intangible aspects of inherited culture that could include cultural tradition, oral history, performance, ritual, popular memory, skills and techniques, indigenous knowledge systems, the holistic approach to nature, society and social relationships.  |  |  |
| Management                      | In relation to heritage resources, includes the conservation, presentation and improvement of a place protected in terms of the NHRA.  |  |  |
| Middle Stone Age                | The South African MSA dates from ~300 Kya to c. 30 Kya. This period is associated with the changing behavioural patterns and the emergence of modern cognitive abilities in early <i>Homo sapiens species</i> . The lithic industries that characterise the MSA are typically more complex tools with diagnostic identifiers, including convergent flake scars, multi-faceted platforms, retouch and backing. Assemblages are characterised as refined lithic technologies such as prepared core techniques, retouched blades and points manufactured from good quality raw material.  |  |  |
| National estate                 | The national estate as defined in Section 3 of the NHRA, i.e. heritage resources of South Africa which are of cultural significance or other special value for the present community and for future generations. The national estate may include: Places, buildings, structures and equipment of cultural significance. Places to which oral traditions are attached or which are associated with living heritage. Historical settlements and townscapes. Landscapes and natural features of cultural significance. Geological sites of scientific or cultural significance. Graves and burial grounds, including ancestral graves, royal graves and graves of traditional leaders, graves of victims of conflict, graves of individuals designated by the Minister by notice in the Gazette, historical graves and cemeteries, and other human remains which are not covered in terms of the National Health Act, 2003. Sites of significance relating to the history of slavery in South Africa. Movable objects, including objects recovered from the soil or waters of South Africa, including archaeological specimens; objects to which oral traditions are attached or which are associated with living heritage; ethnographic art and objects; military objects; objects of decorative or fine art; objects of scientific or technological interest. Books, records, documents, photographic positives and negatives, graphic, film or video material or sound recordings, excluding those that are public records as defined in section 1(xiv) of the National Archives of South Africa Act, 1996 (Act No. 43 of 1996). |  |  |



| Term  | Definition  |  |
|---|---|--|
| Palaeontological  | Any fossilised remains or fossil trace of animals or plants which lived in<br>the geological past, other than fossil fuels or fossiliferous rock intended<br>for industrial use, and any site which contains such fossilised remains or<br>trance.  |  |
| Palaeontologist   | A trained professional who uses scientific methods to excavate, collect, record and study palaeontological sites and fossils.   |  |
| Pedestrian survey   | A method of examining a site in which surveyors, spaced at regular intervals, systematically walk over the area being investigated.   |  |
| Phase 1<br>Archaeological<br>Impact Assessment<br>(AIA)               | Phase 1 AIAs generally involve the identification and assessment of sites<br>during a field survey of a portion of land that is going to be affected by a<br>potentially destructive or landscape-altering activity.  |  |
| Phase 2<br>Archaeological<br>Impact Assessment<br>(AIA)               | Phase 2 AIAs are primarily based on salvage or mitigation excavations preceding development that will destroy or impact on a site. This may involve collecting of artefacts from the surface and / or excavation of representative samples of the artefactual material to allow characterisation of the site and the collection of suitable materials for dating the sites. Phase 2 AIAs aim to obtain a general idea of the age, significance and meaning of the site that is to be lost and to store a sample that can be consulted at a later date for research purposes. Phase 2 excavations can only be done under a permit issued by SAHRA, or other appropriate heritage agency, to the appointed archaeologist.   |  |
| Phase 3 Management<br>Plan / Conservation<br>Management Plan<br>(CMP) | On occasion, a site may require a Phase 3 programme involving the modification of the site or the incorporation of the site into the development itself as a site museum, a special conservation area or a display. Alternatively it is often possible to relocate or plan the development in such a way as to conserve the archaeological site or any other special heritage significance the place may have. For example, in a wilderness area or open space when sites are of public interest the development of interpretative material is recommended and adds value to the development. Permission for the development to proceed can be given only once the heritage resources authority is satisfied that measures are in place to ensure that the archaeological sites will not be damaged by the impact of the development or that they have been adequately recorded and sampled. Careful planning can minimise the impact of archaeological surveys on development projects by selecting options that cause the least amount of inconvenience and delay. The process as explained above allows the rescue and preservation of information relating to our past heritage for future generations. It balances the requirements of developers and the conservation and protection of our cultural heritage as required of SAHRA and the provincial heritage resources authorities (ASAPA). |  |



SRK6560

| Term   | Definition   |  |  |
|--|--|--|--|
| Pre-disturbance<br>survey<br>(syn. reconnaissance)   | A survey to record a site as it exists, with all the topographical and other information that can be collected, without excavation or other disturbance of the site.   |  |  |
| Reconnaissance   | A broad range of techniques involved in the location of archaeologic<br>sites, e.g. surface survey and the recording of surface artefacts ar<br>features, the sampling of natural and mineral resources, and sometime<br>testing of an area to assess the number and extent of archaeologic<br>resources. However, in terms of South African practice, reconnaissand<br>during a so-called Phase 1 AIA never includes sampling as this is<br>permitted activity, usually undertaken during so-called Phase 2 AIA<br>(ASAPA). |  |  |
| Site   | Any area of land, including land covered by water, and including any structures or objects thereon.  |  |  |
| <b>Structure</b> Any building, works, device or other facility made by people and fixed to land, and includes any fixtures, fittings and equipment as therewith. |  |  |  |
| Tangible heritage  | Physical heritage resources such as archaeological sites, historical buildings, burial grounds and graves, fossils, etc. Tangible heritage may be associated with intangible elements, e.g. the living cultural traditions, rituals and performances associated with burial grounds and graves and deceased persons.   |  |  |



# Appendix B: Chance Find Procedure

Heritage Resources Management Process for the Rustenburg Base Metals Refinery Bulk Chemical Storage Facility Relocation Project, North West Province



SRK6560

# **Chance Finds Protocol**

#### Archaeological Heritage

The regional cultural landscape includes archaeological resources and the RBMR may encounter such resources during Project activities. Should these heritage resources be encountered, all RBMR staff and contractors must implement the following steps:

- 1. All activities within the immediate vicinity must be halted and the archaeological heritage resource must be avoided;
- 2. The staff member or contractor who identified the Chance Find must inform the appropriate Responsible Person as to the find (Site Manager, Site Foreman or Environmental Control Officer [ECO]);
- 3. The Responsible Person, together with the person who identified the find, must record the details of the encounter. Such details include, but are not limited to, the time and date of the encounter, the context of the find and photographs indicating the scale of the find; and
- 4. The Responsible Person must contact a suitably qualified archaeologist to notify them of the find. The archaeologist will be able to advise RBMR on the significance of the find and the way forward. The way forward may require a site inspection and/or notification of the relevant Heritage Resource Authorities (HRAs).

#### **Burial Grounds and Graves**

The RBMR may encounter previously unidentified burial grounds or individual graves during Project-related activities. Should these heritage resources be encountered, all RBMR staff and contractors must implement the following steps:

- 1. All activities within the immediate vicinity must be halted and the archaeological heritage resource must be avoided;
- 2. The staff member or contractor who identified the Chance Find must inform the appropriate Responsible Person as to the find (as with the archaeological resources);
- 3. The Responsible Person, together with the person who identified the find, must record the details of the encounter. Such details include, but are not limited to, the time and date of the encounter, the context of the find and photographs indicating the condition and (*where possible*) the age of the find;
- 4. RBMR must notify the South African Police Services (SAPS) of the find;
- 5. The Responsible Person must notify the Burial Grounds and Graves (BGG) Unit of the South African Heritage Resources Agency (SAHRA);



- 6. The SAPS and SAHRA BGG Unit<sup>8</sup> must undertake a site inspection to determine the temporal context of the grave(s) to confirm whether the grave(s) is (are) forensic, an authentic burial grave (i.e. a grave older than 60 years old) or archaeological (i.e. a grave older than 100 years). The SAPS and SAHRA BGG Unit will also determine whether additional graves or burials exist within the vicinity of the chance find; and
- 7. The SAPS and SAHRA BGG Unit will advise RBMR of any requirements RBMR must undertake to mitigate or avoid any impacts to the chance find.

Where necessary, the Digby Wells HRM Unit is available to assist with the recommendations for the mitigation of accidental discoveries or the exposure of chance finds.

<sup>&</sup>lt;sup>8</sup> It must be noted, however, that SAHRA generally delegate their responsibility to archaeologists or heritage practitioners to inspect the grave site and submit a report on the findings to the SAHRA BGG Unit for consideration. Should this be required, RBMR must enlist the services of a suitably-qualified specialist to inspect the exposed grave(s) in consultation with the SAPS.



# Appendix C: HRM Methodology





# Cultural Significance, Field Rating and Impact Assessment

# **Methodology Statement**

Project Number:

ZZZ9999

Prepared for: Internal Document

June 2019

Digby Wells and Associates (South Africa) (Pty) Ltd Co. Reg. No. 2010/008577/07. Turnberry Office Park, 48 Grosvenor Road, Bryanston, 2191. Private Bag X10046, Randburg, 2125, South Africa Tel: +27 11 789 9495, Fax: +27 11 069 6801, info@digbywells.com, www.digbywells.com

Directors: GE Trusler (C.E.O), LF Stevens, J Leaver (Chairman)\*, NA Mehlomakulu\*, DJ Otto \*Non-Executive



#### This document has been prepared by Digby Wells Environmental.

| Report Type:                           | Methodology Stat                                 | Methodology Statement                                     |              |  |  |  |  |  |  |  |  |  |  |
|--|--|---|--------------|--|--|--|--|--|--|--|--|--|--|
| Project Name:                          | Cultural Significa                               | Cultural Significance, Field Rating and Impact Assessment |              |  |  |  |  |  |  |  |  |  |  |
| Project Code:                          | ZZZ9999  | ZZZ9999   |              |  |  |  |  |  |  |  |  |  |  |
|  | Revisio  | n History   |              |  |  |  |  |  |  |  |  |  |  |
| Name                                   | Responsibility                                   | Version   | Date         |  |  |  |  |  |  |  |  |  |  |
|  |  | Ver. 1  | May 2014     |  |  |  |  |  |  |  |  |  |  |
| Johan Nel<br>ASAPA Member 095          | HRM Unit Manager                                 | Ver. 2  | October 2014 |  |  |  |  |  |  |  |  |  |  |
|  |  | Ver. 3  | May 2015     |  |  |  |  |  |  |  |  |  |  |
|  |  | Ver. 4  | January 2016 |  |  |  |  |  |  |  |  |  |  |
| Justin du Piesanie<br>ASAPA Member 270 | Divisional Manager: Social and Heritage Services | Ver. 5  | June 2016    |  |  |  |  |  |  |  |  |  |  |
|  |  | Ver. 6  | June 2019    |  |  |  |  |  |  |  |  |  |  |

This report is provided solely for the purposes set out in it and may not, in whole or in part, be used for any other purpose without Digby Wells Environmental prior written consent.



# TABLE OF CONTENTS

| 1 |     | Ir | ntroduction   | .1 |
|---|-----|----|---|----|
| 2 |     | E  | Evaluation of Cultural Significance and Field Ratings | 1  |
|   | 2.1 |    | Cultural Significance Determination                   | 1  |
|   | 2.2 |    | Field Rating Determination                            | 2  |
| 3 |     | lr | mpact Assessment Methodology                          | .4 |
|   | 3.1 |    | Categorising Impacts to Cultural Heritage             | 6  |
|   | 3.2 |    | Impact Assessment                                     | 7  |
| 4 |     | R  | Recommended Management and Mitigation Measures1       | 1  |

# LIST OF FIGURES

| Figure 2-2: Field Ratings Methodology                             | . 2 |
|---|-----|
| Figure 2-1: CS Determination Methodology                          | . 3 |
| Figure 3-1: Graphical Representation of Impact Assessment Concept | . 5 |
| Figure 3-2: Example of how Potential Impacts are considered       | . 5 |

## LIST OF TABLES

| Table 3-1: Description of Duration, Extent, Intensity and Probability Ratings Used in           Impact Assessment |    |
|---|----|
| Table 3-2: Impact Significance Scores, Descriptions and Ratings   | 10 |
| Table 3-3 Relationship between Consequence, Probability and Significance  | 10 |
| Table 4-1: Minimum Recommended Management or Mitigation Requirements Consid         CS                            | 0  |

Methodology Statement Cultural Significance, Field Rating and Impact Assessment ZZZ9999



#### 1 Introduction

Cultural heritage resources are intrinsic to the history and beliefs of communities. They characterise community identity and cultures, are finite, non-renewable and irreplaceable. Considering the innate value of cultural heritage resources, Heritage Resources Management (HRM) acknowledges that these have lasting worth as evidence of the origins of life, humanity and society. It is incumbent of the assessor to determine the cultural significance<sup>1</sup> (CS) of cultural heritage resources to allow for the implementation of appropriate management. This is achieved through assessing cultural heritage resources' value relative to certain prescribed criteria encapsulated in policies and legal frameworks, such as the South African National Heritage Resources Act, 1999 (Act No. 25 of 1999) (NHRA).

Commensurate to the NHRA, with specific reference to Section 38, this methodology aims to ensure that clients protect cultural heritage during implementation of project activities by either avoiding, removing or reducing the intensity of adverse impacts to tangible<sup>2</sup> and intangible<sup>3</sup> cultural heritage resources within the defined area of influence.

The methodology to define CS and assess the potential effects of a project is discussed separately in the sections below.

#### 2 Evaluation of Cultural Significance and Field Ratings

#### 2.1 Cultural Significance Determination

Digby Wells developed a CS Determination Methodology to assign identified cultural heritage resources with a numerical CS rating in an objective as possible way and that can be independently reproduced provided that the same information sources are used, should this be required.

This methodology determines the intrinsic, comparative and contextual significance of identified cultural heritage resources by considering their:

- 1. Importance rated on a six-point scale against four criteria; and
- 2. Physical integrity rated on a five-point scale.

<sup>&</sup>lt;sup>1</sup> Cultural significance is defined as the intrinsic "aesthetic, architectural, historical, scientific, social, spiritual, linguistic or technological value or significance" of a cultural heritage resource. These attributes are combined and reduced to four themes used in the Digby Wells significance matrix: aesthetic, historical, scientific and social.

<sup>&</sup>lt;sup>2</sup> (i) Moveable or immovable objects, property, sites, structures, or groups of structures, having archaeological (prehistoric), paleontological, historical, cultural, artistic, and religious values; (ii) unique natural features or tangible objects that embody cultural values, such as sacred groves, rocks, lakes, and waterfalls.

<sup>&</sup>lt;sup>3</sup> Cultural knowledge, innovations, and practices of communities embodying traditional lifestyles.



The assigned ratings consider information obtained through a review of available credible sources and representativity or uniqueness (i.e. known examples of similar resources to exist), as well as the current preservation *status-quo* as observed.

Figure 2-2 depicts the CS formula and importance criteria, and it describes ratings on the importance physical integrity scales

#### 2.2 Field Rating Determination

Grading of heritage resources remains the responsibility of heritage resources authorities. However, the South African Heritage Resources Agency (SAHRA) Minimum Standards requires heritage reports include Field Ratings for identified resources to comply with section 38 of the NHRA. Section 7 of the NHRA provides for a system of grading of heritage resources that form part of the national estate and distinguishes between three categories.

The field rating process is designed to provide a numerical rating of the recommended grading of identified heritage resources. The evaluation is done as objectively as possible by integrating the field rating into the significance matrix.

Field ratings guide decision-making in terms of appropriate minimum required mitigation measures and consequent management responsibilities in accordance with Section 8 of the NHRA. Figure 2-1 presents the formula and the parameters used to determine the Field Ratings.

|       | rated against  |             |           |  |  |  |  |  |  |
|-------|--|-------------|-----------|--|--|--|--|--|--|
| Value | Field Rating   | Designation | Authority |  |  |  |  |  |  |
| 0     | Resource not assessed  | None        | None      |  |  |  |  |  |  |
| 1     | Resources afforded general protection in terms of Sections 34 to 37 of the NHRA and with negligible significance   | Grade IV C  |           |  |  |  |  |  |  |
| 2     | Resources afforded general protection in terms of Sections 34 to 37 of the NHRA and with low significance  | Grade IV B  |           |  |  |  |  |  |  |
| 3     | Resources afforded general protection in terms of Sections 34 to<br>37 of the NHRA and with medium-high significance   | Grade IV A  | Local     |  |  |  |  |  |  |
| 4     | Resources afforded general protection in terms of Sections 34 to<br>37 of the NHRA and with high significance  | Grade III B |           |  |  |  |  |  |  |
| 5     | Resources afforded general protection in terms of Sections 34 to<br>37 of the NHRA and with very high significance   | Grade II A  |           |  |  |  |  |  |  |
| 6     | Resources under formal protection that can be considered to<br>have special qualities that make them significant within a<br>province or region                | Grade II    | Provincia |  |  |  |  |  |  |
| 7     | Resources under formal protection that can be considered to<br>have special qualities that make them significant within a<br>national or international context | Grade I     | National  |  |  |  |  |  |  |

Figure 2-1: Field Ratings Methodology

Cultural Significance, Field Rating and Impact Assessment ZZZ9999




Figure 2-2: CS Determination Methodology



| uo of<br>om              |                                |
|--------------------------|--------------------------------|
| st                       |                                |
| ss, completeness or      | entirety of a resource or site |
| abric completely degr    | aded, original setting lost    |
| aning ascribed, extens   | ive encroachment on setting    |
| ty questionable) and n   | neaning evident, some          |
| neaning evident, limite  | d encroachment                 |
| ntial of high quality, m | eaning is well established, no |
|                          |                                |



#### 3 Impact Assessment Methodology

The rationale behind CS determination recognises that the value of a cultural heritage resource is a direct indication of its sensitivity to change (impacts) as well as the maximum acceptable levels of change to the resource. Therefore, the assessor must determine CS prior to the completion of any impact assessment.

These requirements in terms of international best practice standards are integrated into the impact assessment methodology to guide both assessments of impacts and recommendations for mitigation and management of resources.

The following are terms and definitions applicable to the Environmental Impact Assessment (EIA) concept (ISO 14001):

- Project Activity: Activities associated with the Project that result in an environmental interaction during various phases, i.e. construction, operation and decommissioning, e.g., new processing plant, new stockpiles, development of open pit, dewatering, water treatment plant;
- Environmental Interaction: An element or characteristic of an activity, product, or service that interacts or can interact with the environment. Environmental interactions can cause environmental impacts (but may not necessarily do so). They can have either beneficial impacts or adverse impacts and can have a direct and decisive impact on the environment or contribute only partially or indirectly to a larger environmental change;
- Environmental Aspect: Various natural and human environments that an activity may interact with. These environments extend from within the activity itself to the global system, and include air, water, land, flora, fauna (including people) and natural resources of all kinds; and
- Environmental Impact: A change to the environment that is caused either partly or entirely by one or more environmental interactions. An environmental interaction can have either a direct and decisive impact on the environment or contribute only partially or indirectly to a larger environmental change. In addition, it can have either a beneficial environmental impact or an adverse environmental impact.

The assessment process identified potential issues and impacts through examination of:

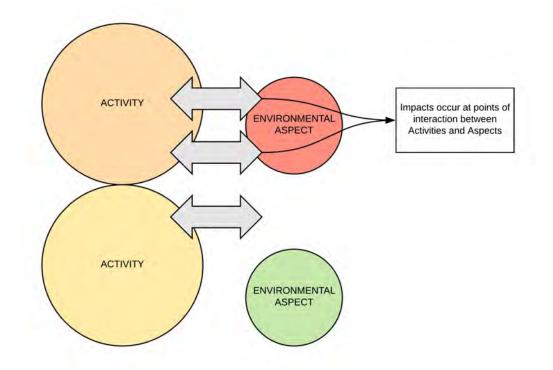
- Project phases and activities,
- Interactions between activities and the environmental aspect; and
- The interdependencies between environmental aspects.

Figure 3-1 presents a graphical summary of this concept and Figure 3-2 provides an example of the process.

Methodology Statement

Cultural Significance, Field Rating and Impact Assessment ZZZ9999





#### Figure 3-1: Graphical Representation of Impact Assessment Concept

| Project Activit   | y & Interaction   | Environme   | ntal Aspect   | Potential Environmental Impact  |   |  |  |  |  |  |
|---|---|---|---|---|---|--|--|--|--|--|
| Project Phase   | Activity  | Aspect  | Interdependencies   | lssue   | Potential Impact  |  |  |  |  |  |
| This relates to the<br>consideration of<br>the relevant<br>phase of the<br>project.<br>Example:<br>Construction | This refers to one<br>or more of the<br>activities that will<br>be undertaken<br>during the<br>corresponding<br>phase of the<br>project.<br><b>Example: Topsoil</b><br>clearing | This identifies<br>and considers the<br>various aspects<br>that will be<br>affected by the<br>project activity.<br><b>Example:</b><br>Heritage,<br>Biophysical, and<br>Social | This identifies<br>and considers the<br>interdepndencies<br>between the<br>various aspects<br>and how they<br>may be impacted<br>upon by the<br>relevant activity.<br><b>Example:</b><br><b>Removal of</b><br>topsoil will<br>impact on flora<br>which may have<br>heritage and<br>social<br>implications | The issues<br>considers the<br>activity in relation<br>to the identified<br>aspects and<br>interdepndencies.<br>Note: Activities<br>and Aspects can<br>have several<br>issues resulting in<br>various impacts.<br>Example:<br>Physical<br>alteration of the<br>land | Potential impacts<br>are a culmination<br>of the various<br>categories<br>evaluated as part<br>of the impact<br>assessment.<br><b>Example: Topsoil</b><br>clearing will<br>remove<br>medicinal plants<br>that will erode<br>indigenous<br>knowledge<br>systems and<br>cultural<br>significance. |  |  |  |  |  |

#### Figure 3-2: Example of how Potential Impacts are considered



#### 3.1 Categorising Impacts to Cultural Heritage

Impacts may manifest differently among geographical areas and diverse communities. For instance, impacts to cultural heritage resources can simultaneously affect the tangible cultural heritage resource and have social repercussions. The severity of the impact is compounded when the intensity of physical impacts and social repercussions differ significantly, e.g. removal of a grave surface dressings results in a minor physical impact but has a significant social impact. In addition, impacts to cultural heritage resources can influence the determined CS without a physical impact taking place. Given this reasoning, impacts as considered here are generally placed into three broad categories (adapted from Winter & Bauman 2005: 36):

- Direct or primary impacts affect the fabric or physical integrity of the cultural heritage resource, for example destruction of an archaeological site or historical building. Direct or primary impacts may be the most immediate and noticeable. Such impacts are usually ranked as the most intense, but can often be erroneously assessed as high-ranking. For example, the destruction of a low-density scatter of archaeological material culture may be assessed as a negatively high impact if CS is not considered;
- Indirect, induced or secondary impacts can occur later in time or at a different place from the causal activity, or because of a complex pathway. For example, restricted access to a cultural heritage resource resulting in the gradual erosion of its CS that may be dependent on ritual patterns of access. Although the physical fabric of the cultural heritage resource is not affected through any primary impact, its CS is affected, which can ultimately result in the loss of the resource itself; and
- Cumulative impacts result from in-combination effects on cultural heritage resources acting within a host of processes that are insignificant when seen in isolation, but which collectively have a significant effect. Cumulative effects can be:
  - Additive: the simple sum of all the effects, e.g. the total number of development activities that will occur within the study area;
  - **Synergistic**: effects interact to produce a total effect greater than the sum of the individual effects, e.g. the effect of each different activity on the archaeological landscape in the study area;
  - **Time crowding**: frequent, repetitive impacts on a cultural heritage resource at the same time, e.g. the effect of regular blasting activities on a nearby rock art site or protected historical building;
  - Neutralizing: where the effects may counteract each other to reduce the overall effect, e.g. the effect of changes in land use could reduce the overall impact on sites within the archaeological landscape of the study area; and/or



 Space crowding: high spatial density of impacts on a cultural heritage resource, e.g. density of new buildings resulting in suburbanisation of a historical rural landscape.

The fact that cultural heritage resources do not exist in isolation from the wider natural, social, cultural and heritage landscape demonstrates the relevance of the above distinctions: CS is therefore also linked to rarity / uniqueness, physical integrity and importance to diverse communities.

#### 3.2 Impact Assessment

The impact assessment process is designed to provide a numerical rating of the identified potential impacts. This methodology follows the established impact assessment formula:

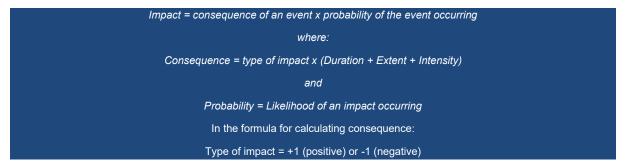


Table 3-1 presents a description of the duration, extent, intensity and probability ratings. The intensity rating definitions consider the determined CS of the identified cultural heritage resources. These criteria are used to determine the impact ratings as defined in Table 3-2 below. Table 3-3 represents the relationship between consequence, probability and significance.

The impact assessment process considers pre- and post-mitigation scenarios with the intention of managing and/or mitigating impacts in line with the EIA Mitigation Hierarchy, i.e. avoiding all impacts on cultural heritage resources. Where Project-related mitigation does not avoid or sufficiently minimise negative impacts on cultural heritage resources, mitigation of these resources may be required.

|       |                                 |   | Co                                 | DNSEQUENCE  |                                       |  | PROBABILITY RAT  | ING - A measure of the chance  |  |  |  |  |
|-------|---------------------------------|---|------------------------------------|---|---------------------------------------|--|--|--|--|--|--|--|
| Value | DURATION RATING -<br>the impact | A measure of the lifespan of  | EXTENT RATING A impact would occur | measure of how wide the   | INTENSITY RATING harm, injury or loss | - A measure of the degree of   | that consequences of that selected level of severity could occur during the exposure window. |  |  |  |  |  |
|       | Probability                     | Description   | Exposure                           | Description   | Intensity                             | Description  | Probability  | Description  |  |  |  |  |
| 7     | Permanent                       | Impact will permanently alter<br>or change the heritage<br>resource and/or value<br>(Complete loss of<br>information) | International                      | Impacts on heritage resources<br>will have international<br>repercussions, issues or<br>effects, i.e. in context of<br>international cultural<br>significance, legislation,<br>associations, etc. | Extremely high                        | Major change to Heritage<br>Resource with High-Very High<br>Value          | Certain/Definite   | Happens frequently.<br>The impact will occur<br>regardless of the<br>implementation of any<br>preventative or corrective<br>actions.     |  |  |  |  |
| 6     | Beyond Project Life             | Impact will reduce over time<br>after project life (Mainly<br>renewable resources and<br>indirect impacts)            | National                           | Impacts on heritage resources<br>will have national<br>repercussions, issues or<br>effects, i.e. in context of<br>national cultural significance,<br>legislation, associations, etc.              | Very high                             | Moderate change to Heritage<br>Resource with High-Very High<br>Value       | High probability   | Happens often.<br>It is most likely that the impact<br>will occur.   |  |  |  |  |
| 5     | Project Life                    | The impact will cease after project life.   | Region                             | Impacts on heritage resources<br>will have provincial<br>repercussions, issues or<br>effects, i.e. in context of<br>provincial cultural significance,<br>legislation, associations, etc.          | High                                  | Minor change to Heritage<br>Resource with High-Very High<br>Value          | Likely   | Could easily happen.<br>The impact may occur.  |  |  |  |  |
| 4     | Long Term                       | Impact will remain for >50% -<br>Project Life   | Municipal area                     | Impacts on heritage resources<br>will have regional<br>repercussions, issues or<br>effects, i.e. in context of the<br>regional study area.  | Moderately high                       | Major change to Heritage<br>Resource with Medium-<br>Medium High Value     | Probable   | Could happen.<br>Has occurred here or<br>elsewhere   |  |  |  |  |
| 3     | Medium Term                     | Impact will remain for >10% -<br>50% of Project Life  | Local                              | Impacts on heritage resources<br>will have local repercussions,<br>issues or effects, i.e. in context<br>of the local study area.   | Moderate                              | Moderate change to Heritage<br>Resource with Medium -<br>Medium High Value | Unlikely / Low<br>probability  | Has not happened yet, but<br>could happen once in a lifetime<br>of the project.<br>There is a possibility that the<br>impact will occur. |  |  |  |  |

#### Table 3-1: Description of Duration, Extent, Intensity and Probability Ratings Used in the Impact Assessment



Methodology Statement

#### Cultural Significance, Field Rating and Impact Assessment ZZZ9999

|       |                              |   | PROBABILITY RATING - A measure of the chance |   |   |  |  |  |  |  |  |  |
|-------|------------------------------|---|--|---|---|--|--|--|--|--|--|--|
| Value | DURATION RATING - the impact | A measure of the lifespan of  | EXTENT RATING A impact would occur           | measure of how wide the   | INTENSITY RATING<br>harm, injury or loss. | - A measure of the degree of   | that consequences of that selected level of severity could occur during the exposure window. |  |  |  |  |  |
|       | Probability                  | Description   | Exposure                                     | Description   | Intensity                                 | Description  | Probability  | Description  |  |  |  |  |
| 2     | Short Term                   | Impact will remain for <10%<br>of Project Life  | Limited                                      | Impacts on heritage resources<br>will have site specific<br>repercussions, issues or<br>effects, i.e. in context of the<br>site-specific study area.                | Low                                       | Minor change to Heritage<br>Resource with Medium -<br>Medium High Value  | Rare / Improbable  | Conceivable, but only in<br>extreme circumstances.<br>Have not happened during the<br>lifetime of the project, but has<br>happened elsewhere. The<br>possibility of the impact<br>materialising is very low as a<br>result of design, historic<br>experience or implementation<br>of adequate mitigation<br>measures |  |  |  |  |
| 1     | Transient                    | Impact may be<br>sporadic/limited duration and<br>can occur at any time. E.g.<br>Only during specific times of<br>operation, and not affecting<br>heritage value. | Very Limited                                 | Impacts on heritage resources<br>will be limited to the identified<br>resource and its immediate<br>surroundings, i.e. in context of<br>the specific heritage site. | Very low                                  | No change to Heritage<br>Resource with values medium<br>or higher, or Any change to<br>Heritage Resource with Low<br>Value | Highly Unlikely<br>/None   | Expected never to happen.<br>Impact will not occur.  |  |  |  |  |



#### Table 3-2: Impact Significance Scores, Descriptions and Ratings

| Score            | Description   | Rating                |
|------------------|---|-----------------------|
| 109 to 147       | A very beneficial impact which may be sufficient by itself to justify implementation of the project. The impact may result in permanent positive change.  | Major (positive)      |
| 73 to 108        | A beneficial impact which may help to justify the implementation of the project. These impacts would be considered by society as constituting a major and usually a long-term positive change to the heritage resources.  | Moderate (positive)   |
| 36 to 72         | An important positive impact. The impact is insufficient by itself to justify the implementation of the project. These impacts will usually result in positive medium to long-term effect on the heritage resources.  | Minor (positive)      |
| 3 to 35          | A small positive impact. The impact will result in medium to short term effects on the heritage resources.  | Negligible (positive) |
| -3 to -35        | An acceptable negative impact for which mitigation is desirable but not essential. The impact by itself is insufficient even in combination with other low impacts to prevent the development being approved. These impacts will result in negative medium to short term effects on the heritage resources.               | Negligible (negative) |
| -36 to -72       | An important negative impact which requires mitigation. The impact is insufficient by itself to prevent the implementation of the project but which in conjunction with other impacts may prevent its implementation. These impacts will usually result in negative medium to long-term effect on the heritage resources. | Minor (negative)      |
| -73 to -108      | A serious negative impact which may prevent the implementation of the project. These impacts would be considered by society as constituting a major and usually a long-term change to the heritage resources and result in severe effects.  | Moderate (negative)   |
| -109 to -<br>147 | A very serious negative impact which may be sufficient by itself to prevent implementation of the project. The impact may result in permanent change. Very often these impacts are immitigable and usually result in very severe effects.   | Major (negative)      |

|       |   |              |      |      |      |      |      |      |     |     |     |     | Re  | elatio | nship | betwe | en co | nsequ | uence | , prob | abilit | y and | signif | icanc | e ratir | ngs |    |    |    |    |    |    |     |     |     |     |     |     |     |
|-------|---|--------------|------|------|------|------|------|------|-----|-----|-----|-----|-----|--------|-------|-------|-------|-------|-------|--------|--------|-------|--------|-------|---------|-----|----|----|----|----|----|----|-----|-----|-----|-----|-----|-----|-----|
|       |   | Significance |      |      |      |      |      |      |     |     |     |     |     |        |       |       |       |       |       |        |        |       |        |       |         |     |    |    |    |    |    |    |     |     |     |     |     |     |     |
|       | 7 | -147         | -140 | -133 | -126 | -119 | -112 | -105 | -98 | -91 | -84 | -77 | -70 | -63    | -56   | -49   | -42   | -35   | -28   | -21    | 21     | 28    | 35     | 42    | 49      | 56  | 63 | 70 | 77 | 84 | 91 | 98 | 105 | 112 | 119 | 126 | 133 | 140 | 147 |
|       | 6 | -126         | -120 | -114 | -108 | -102 | -96  | -90  | -84 | -78 | -72 | -66 | -60 | -54    | -48   | -42   | -36   | -30   | -24   | -18    | 18     | 24    | 30     | 36    | 42      | 48  | 54 | 60 | 66 | 72 | 78 | 84 | 90  | 96  | 102 | 108 | 114 | 120 | 126 |
| lity  | 5 | -105         | -100 | -95  | -90  | -85  | -80  | -75  | -70 | -65 | -60 | -55 | -50 | -45    | -40   | -35   | -30   | -25   | -20   | -15    | 15     | 20    | 25     | 30    | 35      | 40  | 45 | 50 | 55 | 60 | 65 | 70 | 75  | 80  | 85  | 90  | 95  | 100 | 105 |
| obabi | 4 | -84          | -80  | -76  | -72  | -68  | -64  | -60  | -56 | -52 | -48 | -44 | -40 | -36    | -32   | -28   | -24   | -20   | -16   | -12    | 12     | 16    | 20     | 24    | 28      | 32  | 36 | 40 | 44 | 48 | 52 | 56 | 60  | 64  | 68  | 72  | 76  | 80  | 84  |
| Pro   | 3 | -63          | -60  | -57  | -54  | -51  | -48  | -45  | -42 | -39 | -36 | -33 | -30 | -27    | -24   | -21   | -18   | -15   | -12   | -9     | 9      | 12    | 15     | 18    | 21      | 24  | 27 | 30 | 33 | 36 | 39 | 42 | 45  | 48  | 51  | 54  | 57  | 60  | 63  |
|       | 2 | -42          | -40  | -38  | -36  | -34  | -32  | -30  | -28 | -26 | -24 | -22 | -20 | -18    | -16   | -14   | -12   | -10   | -8    | -6     | 6      | 8     | 10     | 12    | 14      | 16  | 18 | 20 | 22 | 24 | 26 | 28 | 30  | 32  | 34  | 36  | 38  | 40  | 42  |
|       | 1 | -21          | -20  | -19  | -18  | -17  | -16  | -15  | -14 | -13 | -12 | -11 | -10 | -9     | -8    | -7    | -6    | -5    | -4    | -3     | 3      | 4     | 5      | 6     | 7       | 8   | 9  | 10 | 11 | 12 | 13 | 14 | 15  | 16  | 17  | 18  | 19  | 20  | 21  |
|       | I | -21          | -20  | -19  | -18  | -17  | -16  | -15  | -14 | -13 | -12 | -11 | -10 | -9     | -8    | -7    | -6    | -5    | -4    | -3     | 3      | 4     | 5      | 6     | 7       | 8   | 9  | 10 | 11 | 12 | 13 | 14 | 15  | 16  | 17  | 18  | 19  | 20  | 21  |
|       |   |              |      |      |      |      |      |      |     |     |     |     |     |        |       |       |       |       | С     | onsec  | quenc  | е     |        |       |         |     |    |    |    |    |    |    |     |     |     |     |     |     |     |

#### Table 3-3 Relationship between Consequence, Probability and Significance





#### 4 Recommended Management and Mitigation Measures

The CS of an identified heritage resource informs the level of the identified potential impact to that resource which in turn informs the recommended management and mitigation requirements. Table 4-1 presents an overview of the minimum recommended mitigation requirements considering the CS of the heritage resource.

| Determined CS | Minimum Management / Mitigation Requirements <sup>4</sup>   |  |  |  |  |  |  |  |  |  |
|---------------|---|--|--|--|--|--|--|--|--|--|
| Negligible    | Sufficiently recorded through assessment, no mitigation required  |  |  |  |  |  |  |  |  |  |
| Low           | Resource must be recorded before destruction, may include detailed mapping or surface sampling                              |  |  |  |  |  |  |  |  |  |
| Medium        | Mitigation of the resource to include detailed recording and limited test excavations                                       |  |  |  |  |  |  |  |  |  |
|               | Project design must aim to minimise impacts;  |  |  |  |  |  |  |  |  |  |
| Medium-High   | Mitigation of resources to include extensive sampling through test excavations and analysis                                 |  |  |  |  |  |  |  |  |  |
|               | Project design must aim to avoid impacts;   |  |  |  |  |  |  |  |  |  |
| High          | Cultural heritage resource to be partially conserved, must be managed<br>by way of Conservation Management Plan             |  |  |  |  |  |  |  |  |  |
|               | Project design must be amended to avoid all impacts;  |  |  |  |  |  |  |  |  |  |
| Very High     | Cultural heritage resources to be conserved in entirety and conserved<br>and managed by way of Conservation Management Plan |  |  |  |  |  |  |  |  |  |

# Table 4-1: Minimum Recommended Management or Mitigation Requirements Considering CS

The desired outcome of an impact assessment is the avoidance of all negative impacts and enhancement of positive ones. While this is not always possible, the recommended management or mitigation measures must be reasonable and feasible taking into consideration the determined CS and nature of the Project.

Two categories of impact management options are considered: avoidance and mitigation.

Avoidance requires changes or amendments to Project design, planning and siting of infrastructure to avoid physical impacts on heritage resources. It is the preferred option, especially where cultural heritage resources with high – very-high CS will be impacted.

<sup>&</sup>lt;sup>4</sup> Based on minimum requirements encapsulated in guidelines developed by SAHRA



Mitigation of cultural heritage resources may be necessary where avoidance is not possible, thus resulting in partial or complete changes (including destruction) to a resource. Such resources need to be protected until they are fully recorded, documented and researched before any negative impact occurs. Options for mitigating a negative impact can include minimization, offsets, and compensation. Examples of mitigation measures specific to cultural heritage include:

- Intensive detailed recording of sites through various non-intrusive techniques to create a documentary record of the site – "preservation by record"; and
- Intrusive recording and sampling such as shovel test pits (STPs) and excavations, relocation (usually burial grounds and graves, but certain types of sites may be relocated), restoration and alteration. Any form of intrusive mitigation is normally a regulated permitted activity for which permits<sup>5</sup> need to be issued by the Heritage Resource Authorities (HRAs). Such mitigation may result in a reassessment of the value of a cultural heritage resource that could require conservation measures to be implemented. Alternatively, an application for a destruction permit may be made if the resource has been sufficiently sampled.

Where resources have negligible CS, the specialist may recommend that no further mitigation is required, and the site may be destroyed where authorised.

Community consultation is an integral activity to all above-mentioned avoidance and mitigation measures.

<sup>&</sup>lt;sup>5</sup> Permit application processes must comply with the relevant Section of the NHRA and applicable Chapter(s) of the NHRA Regulations, 2000 (Government Notice Regulation [GN R] 548) and must be issued by SAHRA or the Provincial Heritage Resources Authority (PHRA) as is applicable.



# Appendix D: Specialist CV



Miss Shannon Hardwick Heritage Resources Management Consultant Social and Heritage Services Digby Wells Environmental

#### 1 Education

| Date | Degree(s) or Diploma(s) obtained | Institution                     |
|------|----------------------------------|---------------------------------|
| 2013 | MSc (Archaeology)                | University of the Witwatersrand |
| 2010 | BSc (Honours) (Archaeology)      | University of the Witwatersrand |
| 2009 | BSc                              | University of the Witwatersrand |
| 2006 | Matric                           | Rand Park High School           |

#### 2 Language Skills

| Language  | Written   | Spoken    |
|-----------|-----------|-----------|
| English   | Excellent | Excellent |
| Afrikaans | Fair      | Basic     |

### 3 Employment

| Period          | Company                         | Title/position  |
|-----------------|---------------------------------|---|
| 2019 to Present | Digby Wells Environmental       | Heritage Resources Management<br>Consultant           |
| 2017 to 2019    | Digby Wells Environmental       | Assistant Heritage Resources<br>Management Consultant |
| 2017 to 2017    | Digby Wells Environmental       | Social and Heritage Services Intern                   |
| 2016 to 2017    | Tarsus Academy                  | Facilitator   |
| 2011 to 2016    | University of the Witwatersrand | Teaching Assistant                                    |
| 2011            | University of the Witwatersrand | Collections Assistant                                 |



#### 4 **Experience**

I joined the Digby Wells team in May 2017 as a Heritage Management Intern and has most recently been appointed as a Heritage Resources Management Consultant. I am an archaeologist and obtained a Master of Science (MSc) degree from the University of the Witwatersrand in 2013, specialising in historical archaeobotany in the Limpopo Province. I am a published co-author of one paper in *Journal of Ethnobiology*.

Since joining Digby Wells, I have gained generalist experience through the compilation of various heritage assessments, including Notification of Intent to Develop (NIDs), Heritage Scoping Reports (HSRs), Heritage Impact Assessment (HIA) reports, Heritage Basic Assessment Reports (HBARs) and permit applications to undertake permitted activities in terms of Sections 34 and 35 of the National Heritage Resources Act, 1999 (Act No. 25 of 1999) (NHRA). I have also obtained experience in compiling socio-economic documents, including a Community Health, Safety and Security Management Plan (CHSSMP) and social baselines and data analysis for Projects in South Africa, Malawi, Mali and Sierra Leone. My fieldwork experience includes heritage pre-disturbance surveys in South Africa, Malawi and the Democratic Republic of the Congo and social fieldwork in Malawi.

I am a registered member of the Association of Southern African Professional Archaeologists (ASAPA) and the International Council on Monuments and Sites (ICOMOS).

#### 5 **Project Experience**

My project experience is listed in the table below.

| Project Title  | Name of Client                   | Project<br>Location               | Date of | Project /<br>Experience<br>Description      |
|--|----------------------------------|-----------------------------------|---------|---|
| Environmental Authorisation<br>for the Dagsoom Coal Mining<br>Project near Ermelo,<br>Mpumalanga Province      | Dagsoom Coal<br>Mining (Pty) Ltd | Ermelo,<br>Mpumalanga<br>Province | Ongoing | Heritage Impact<br>Assessment               |
| Regional Tailings Storage<br>Facility Heritage Mitigations   | Ergo Mining (Pty)<br>Ltd         | Randfontein,<br>Gauteng           | Ongoing | Section 34 Permit<br>Application<br>Process |
| Weltervreden Mine<br>Environmental Authorisation,<br>Water Use Licence and Mining<br>Right Application Project | Mbuyelo Group<br>(Pty) Ltd       | Belfast,<br>Mpumalanga            | Ongoing | Heritage Impact<br>Assessment               |

#### **Project Experience**



| Project Title  | Name of Client  | Project<br>Location                                     | Date of<br>Completion | Project /<br>Experience<br>Description                 |
|--|---|---|-----------------------|--|
| Environmental Authorisation<br>for the proposed Lephalale<br>Pipeline Project, Limpopo<br>Province                                     | MDT Environmental<br>(Pty) Ltd  | Lephalale,<br>Limpopo<br>Province                       | 2019                  | Notification of<br>Intent to Develop                   |
| Heritage Resources<br>Management Process Update<br>for the Exxaro Matla Mine   | Exxaro Coal<br>Mpumalanga (Pty)<br>Ltd  | Kriel,<br>Mpumalanga<br>Province                        | 2019                  | Heritage Site<br>Management<br>Plan Update             |
| Environmental Authorisation<br>for the proposed Musina-<br>Makhado Special Economic<br>Zone Development Project,<br>Limpopo Province   | Limpopo Economic<br>Development<br>Agency   | Vhembe District<br>Municipality,<br>Limpopo<br>Province | Ongoing               | Heritage Impact<br>Assessment<br>Project<br>Management |
| Songwe Hills Rare Earth<br>Elements Project  | Mkango Resources<br>Limited   | Phalombe<br>District, Malawi                            | Ongoing               | Heritage Impact<br>Assessment                          |
| Elandsfontein Colliery Burial<br>Grounds and Graves Chance<br>Finds  | Anker Coal and<br>Mineral Holdings<br>SA (Pty) Ltd<br>Elandsfontein<br>Colliery (Pty) Ltd | Clewer,<br>Emalahleni,<br>Mpumalanga<br>Province        | December<br>2018      | Site Inspection<br>Project<br>Management               |
| Environmental Authorisation<br>Process to Decommission a<br>Conveyor Belt Servitude, Road<br>and Quarry at Twistdraai East<br>Colliery | Sasol Mining (Pty)<br>Ltd   | Secunda,<br>Mpumalanga<br>Province                      | Ongoing               | Notification of<br>Intent to Develop                   |
| Environmental and Social<br>Impact Assessment for the<br>Bougouni Lithium Project, Mali  | Future Minerals<br>S.A.R.L.   | Bougouni, Mali  | Ongoing               | Heritage Impact<br>Assessment                          |
| Environmental Authorisation<br>for the Nomalanga Estates<br>Expansion Project, KwaZulu-<br>Natal                                       | Nomalanga<br>Property Holdings<br>(Pty) Ltd   | Greytown.<br>KwaZulu-Natal                              | Ongoing               | Heritage Impact<br>Assessment                          |
| Environmental Authorisation<br>for the Temo Mine proposed<br>Rail, Road and Pipeline<br>Development, Limpopo<br>Province               | Temo Coal Mining<br>(Pty) Ltd   | Lephalale,<br>Limpopo<br>Province                       | Ongoing               | Heritage Impact<br>Assessment                          |



| Project Title   | Name of Client                         | Project<br>Location                                      | Date of<br>Completion | Project /<br>Experience<br>Description                   |
|---|--|--|-----------------------|--|
| Gorumbwa RAP Audit  | Randgold<br>Resources Limited          | Kibali Sector,<br>Democratic<br>Republic of the<br>Congo | December<br>2018      | Resettlement<br>Action Plan Audit                        |
| Sasol Sigma Defunct Colliery<br>Surface Mitigation Project:<br>Proposed Rover Diversion and<br>Flood Protection Berms   | Sasol Mining (Pty)<br>Ltd              | Sasolburg, Free<br>State Province                        | November<br>2018      | Notification of<br>Intent to Develop                     |
| Basic Assessment and<br>Regulation 31 Amendment /<br>Consolidation for Sigma<br>Colliery: Mooikraal and Sigma<br>Colliery: 3 Shaft                                | Sasol Mining (Pty)<br>Ltd              | Sasolburg, Free<br>State Province                        | Ongoing               | Notification of<br>Intent to Develop                     |
| Sasol Mining Sigma Colliery<br>Ash Backfilling Project,<br>Sasolburg, Free State<br>Province  | Sasol Mining (Pty)<br>Ltd              | Sasolburg, Free<br>State Province                        | July 2018             | Heritage Basic<br>Assessment<br>Report Update            |
| Constructed Landfill Site for<br>the Sierra Rutile Limited<br>Mining Operation, Southern<br>Province, Sierra Leone  | Sierra Rutile<br>Limited               | Southern<br>Province, Sierra<br>Leone                    | May 2019              | Social Impact<br>Assessment                              |
| Environmental Impact<br>Assessment for the Klipspruit<br>Colliery Water Treatment Plant<br>and associated pipeline,<br>Mpumalanga                                 | South32 SA Coal<br>Holdings (Pty) Ltd  | Ogies,<br>Mpumalanga<br>Province                         | Ongoing               | Notification of<br>Intent to Develop;<br>Social baseline |
| Proposed construction of a<br>Water Treatment Plant and<br>associated infrastructure for<br>the Treatment of Mine-Affected<br>Water at the Kilbarchan<br>Colliery | Eskom Holdings<br>SOC Limited          | Newcastle,<br>KwaZulu-Natal<br>Province                  | Ongoing               | Heritage Impact<br>Assessment                            |
| Belfast Implementation Project  | Exxaro Coal<br>Mpumalanga (Pty)<br>Ltd | Belfast,<br>Mpumalanga<br>Province                       | Ongoing               | Section 34 Permit<br>Application                         |



| Project Title  | Name of Client   | Project<br>Location                     | Date of<br>Completion | Project /<br>Experience<br>Description   |
|--|--|---|-----------------------|--|
| Newcastle Landfill Project   | GCS Water and<br>Environmental<br>Consultants                  | Newcastle,<br>KwaZulu-Natal             | March 2019            | Heritage Impact<br>Assessment  |
| NHRA Section 34 Permit<br>Application process for the<br>Davin and Queens Court<br>Buildings on Erf 173 and 174,<br>West Germiston, Gauteng<br>Province                                | IDC Architects   | Johannesburg,<br>Gauteng<br>Province    | May 2018              | Section 34 Permit<br>Application<br>Process  |
| Basic Assessment and<br>Environmental Management<br>Plan for the Proposed pipeline<br>from the Mbali Colliery to the<br>Tweefontein Water<br>Reclamation Plant,<br>Mpumalanga Province | HCI Coal (Pty) Ltd<br>Mbali Colliery                           | Ogies,<br>Mpumalanga<br>Province        | February<br>2018      | Heritage Basic<br>Assessment<br>Report   |
| The South African Radio<br>Astronomy Observatory<br>Square Kilometre Array<br>Heritage Impact Assessment<br>and Conservation<br>Management Plan Project                                | The South African<br>Radio Astronomy<br>Observatory<br>(SARAO) | Carnarvon,<br>Northern Cape<br>Province | July 2018             | Heritage Impact<br>Assessment;<br>Conservation<br>Management<br>Plan                   |
| Environmental Impact<br>Assessment for the proposed<br>Future Developments within<br>the Sun City Resort Complex   | Sun International<br>(Pty) Ltd                                 | Rustenburg,<br>North West<br>Province   | Ongoing               | Heritage Impact<br>Assessment<br>Conservation<br>Management<br>Plan<br>Social Baseline |
| Environmental Fatal Flaw<br>Analysis for the Mabula Filling<br>Station   | Mr van den Bergh   | Waterberg,<br>Limpopo<br>Province       | November<br>2017      | Fatal Flaw<br>Analysis   |
| Environmental Impact<br>Assessment for the Blyvoor<br>Gold Mining Project near<br>Carletonville, Gauteng<br>Province   | Blyvoor Gold<br>Capital (Pty) Ltd                              | Carletonville,<br>Gauteng               | Ongoing               | Notification of<br>Intent to Develop;<br>Social Baseline                               |



| Project Title   | Name of Client                         | Project<br>Location                      | Date of<br>Completion | Project /<br>Experience<br>Description                            |
|---|--|--|-----------------------|---|
| Heritage Resources<br>Management Process for the<br>Exxaro Matla Mine   | Exxaro Coal<br>Mpumalanga (Pty)<br>Ltd | Kriel,<br>Mpumalanga<br>Province         | October<br>2018       | Heritage Impact<br>Assessment                                     |
| Liwonde Additional Studies  | Mota-Engil Africa                      | Liwonde,<br>Malawi                       | June 2018             | Community<br>Health, Safety<br>and Security<br>Management<br>Plan |
| Environmental Impact<br>Assessment for the Millsite<br>TSF Complex  | Sibanye-Stillwater                     | Randfontein,<br>Gauteng                  | December<br>2017      | Heritage Impact<br>Assessment                                     |
| Heritage Resources<br>Management Process for the<br>Portion 296 of the farm<br>Zuurfontein 33 IR Proposed<br>Residential Establishment<br>Project | Shuma Africa<br>Projects (Pty) Ltd     | Ekurhuleni<br>(Johannesburg),<br>Gauteng | June 2017             | Notification of<br>Intent to Develop                              |
| NHRA Section 35<br>Archaeological Investigations,<br>Lanxess Chrome Mine, North-<br>West Province   | Lanxess Chrome<br>Mine (Pty) Ltd       | Rustenburg,<br>North West<br>Province    | August 2017           | Archaeological<br>Phase 2<br>Mitigation                           |
| Environmental and Social Input<br>for the Pre-Feasibility Study   | Birimium Gold                          | Bougouni, Mali                           | October<br>2018       | Pre-Feasibility<br>Study; Heritage<br>Impact<br>Assessment        |

# 6 Professional Registration

| Position | Professional Body   | Member Number |
|----------|---|---------------|
| Member   | Association of Southern African Professional Archaeologists (ASAPA) | 451           |
| Member   | International Council on Monuments and Sites (ICOMOS)               | 38048         |



#### 7 **Publications**

Esterhuysen, A.B. & Hardwick, S.K. 2017. Plant remains recovered from the 1854 siege of the Kekana Ndebele, Historic Cave, Makapan Valley, South Africa. *Journal of Ethnobiology* 37(1): 97-119.



Mr. Justin du Piesanie Divisional Manager Social and Heritage Services Digby Wells Environmental

#### 1 Education

| Date | Degree(s) or Diploma(s) obtained   | Institution                                  |
|------|--|--|
| 2015 | Continued Professional Development, Intermediate<br>Project Management Course  | PM.Ideas: A division of the<br>Mindset Group |
| 2013 | Continued Professional Development Programme,<br>Architectural and Urban Conservation: Researching<br>and Assessing Local Environments | University of Cape Town                      |
| 2008 | MSc  | University of the<br>Witwatersrand           |
| 2005 | BA (Honours) (Archaeology)   | University of the<br>Witwatersrand           |
| 2004 | BA   | University of the<br>Witwatersrand           |
| 2001 | Matric   | Norkem Park High School                      |

#### 2 Language Skills

| Language  | Written    | Spoken    |
|-----------|------------|-----------|
| English   | Excellent  | Excellent |
| Afrikaans | Proficient | Good      |



#### 3 Employment

| Period          | Company   | Title/position                                   |
|-----------------|---|--|
| 2018 to present | Digby Wells Environmental                                   | Divisional Manager: Social and Heritage Services |
| 2016-2018       | Digby Wells Environmental                                   | Unit Manager: Heritage<br>Resources Management   |
| 2011-2016       | Digby Wells Environmental                                   | Heritage Management<br>Consultant: Archaeologist |
| 2009-2011       | University of the Witwatersrand                             | Archaeology Collections<br>Manager               |
| 2009-2011       | Independent   | Archaeologist                                    |
| 2006-2007       | Maropeng & Sterkfontein Caves UNESCO<br>World Heritage Site | Tour guide                                       |

#### 4 **Experience**

I joined the company in August 2011 as an archaeologist. Subsequently, Digby Wells appointed me as the Heritage Unit Manager and Divisional Manager for Social and Heritage Services in 2016 and 2018 respectively. I obtained my Master of Science (MSc) degree in Archaeology from the University of the Witwatersrand in 2008, specialising in the Southern African Iron Age. I further attended courses in architectural and urban conservation through the University of Cape Town's Faculty of Engineering and the Built Environment Continuing Professional Development Programme in 2013. I am a professional member of the Association of Southern African Professional Archaeologists (ASAPA), and accredited by the association's Cultural Resources Management (CRM) section. I am also a member of the International Council on Monuments and Sites (ICOMOS), an advisory body to the UNESCO World Heritage Convention. I have over 10 years combined experience in HRM in South Africa, including heritage assessments, archaeological mitigation, grave relocation, and NHRA Section 34 application processes. I gained further generalist experience since my appointment at Digby Wells in Botswana, Burkina Faso, Cameroon, the Democratic Republic of Congo, Liberia, Malawi, Mali, Senegal and Tanzania on projects that have required compliance with IFC requirements such as Performance Standard 8: Cultural Heritage. Furthermore, I have acted as a technical expert reviewer of HRM projects undertaken in Cameroon and Senegal. As Divisional Manager for Social and Heritage Services at Digby Wells Environmental, I manage several large capital Projects and multidisciplinary teams placing me in the best position to identify and exploit points of integration between the HRM process and greater social landscape. This approach to HRM, as an integrated discipline, is grounded in



international HRM principles and standards that has allowed me to provide comprehensive, project-specific solutions that promote ethical heritage management and assist in achieving the strategic objectives of our clients, as well as maintain or enhance Cultural Significance of the relevant cultural heritage resources.

#### 5 **Project Experience**

| PROJECT   | LOCATION   |      | DATES | PROJECT TYPE  | CLIENT   |
|---|--|------|-------|---|--|
| LLWDP-II HRM<br>Process                                     | Lesotho  | 2020 | -     | Heritage Impact<br>Assessment   | Lesotho Lowlands Water<br>Development Project II |
| Ergo City Deep<br>Heritage Mitigations                      | Johannesburg,<br>Gauteng,<br>South Africa                    | 2020 | -     | Heritage Impact<br>Assessment, Rescue<br>Permit Application<br>and Monitoring | Ergo (Pty) Ltd                                   |
| Marshall Street<br>Barracks<br>Archaeological<br>Monitoring | Johannesburg,<br>Gauteng,<br>South Africa                    | 2020 | -     | Archaeological<br>Monitoring  | GVK-Siya Zama Construction                       |
| Exxaro Belfast Site<br>Inspection                           | Belfast,<br>Mpumalanga,<br>South Africa                      | 2020 | 2020  | Site Inspection   | Exxaro Coal Mpumalanga (Pty) Ltd                 |
| Matla Mine 1 GRP  | Kriel,<br>Mpumalanga,<br>South Africa                        | 2020 | -     | Grave Relocation  | Exxaro Coal Mpumalanga (Pty) Ltd                 |
| Mafube RAP and GRP  | Middelburg,<br>Mpumalanga,<br>South Africa                   | 2019 | -     | Grave Relocation  | Mafube Coal                                      |
| SARAO SKA Project:<br>Heritage Mitigations                  | Carnarvon,<br>Northern<br>Cape, South<br>Africa              | 2019 | -     | Heritage<br>Management and<br>Mitigation                                      | SARAO  |
| Kibali Kalimva & Ikamva<br>Pit ESIA                         | Orientale<br>Province,<br>Democratic<br>Republic of<br>Congo | 2019 | 2019  | Heritage Impact<br>Assessment   | Barrick Gold Corporation                         |
| Ergo City Deep HSMP   | Johannesburg,<br>Gauteng,<br>South Africa                    | 2019 | 2019  | Heritage Site<br>Management Plan  | Ergo (Pty) Ltd                                   |
| Ergo RTSF Section 34<br>Process                             | Westonaria,<br>Gauteng,<br>South Africa                      | 2019 | -     | Section 34<br>Destruction Permit<br>Applications                              | Ergo (Pty) Ltd                                   |

Please see the following table for relevant Project experience:



| PROJECT   | LOCATION  |      | DATES | PROJECT TYPE   | CLIENT                              |
|---|---|------|-------|--|-------------------------------------|
| Twyfelaar EIA                                   | Ermelo,<br>Mpumalanga,<br>South Africa                  | 2019 | 2019  | Heritage Impact<br>Assessment  | Dagsoom Coal Mining (Pty) Ltd       |
| Sasol River Diversion                           | Sasolburg,<br>Free State,<br>South Africa               | 2019 | 2019  | Heritage Impact<br>Assessment  | Sasol Mining                        |
| Sun City EIA and CMP                            | Pilanesberg,<br>North-West<br>Province,<br>South Africa | 2018 | 2019  | Heritage Impact<br>Assessment and<br>Conservation<br>Management Plan | Sun International                   |
| Exxaro Matla HRM                                | Kriel,<br>Mpumalanga,<br>South Africa                   | 2017 | 2019  | Heritage Impact<br>Assessment and<br>Conservation<br>Management Plan | Exxaro Coal Mpumalanga (Pty)<br>Ltd |
| Exxaro Belfast GRP                              | Belfast,<br>Mpumalanga,<br>South Africa                 | 2013 | 2019  | Grave Relocation   | Exxaro Coal Mpumalanga (Pty)<br>Ltd |
| Eskom Northern KZN<br>Strengthening             | KwaZulu-<br>Natal, South<br>Africa                      | 2016 | 2018  | Heritage Impact<br>Assessment  | ILISO Consulting                    |
| Thabametsi GRP                                  | Lephalale,<br>Limpopo<br>Province,<br>South Africa      | 2017 | 2018  | Grave Relocation   | Exxaro Resources Ltd                |
| SKA HIA and CMP                                 | Carnarvon,<br>Northern<br>Cape, South<br>Africa         | 2017 | 2018  | Heritage Impact<br>Assessment and<br>Conservation<br>Management Plan | SARAO                               |
| Grootegeluk Watching<br>Brief                   | Lephalale,<br>Limpopo<br>Province,<br>South Africa      | 2017 | 2017  | Watching Brief   | Exxaro Resources Ltd                |
| Matla HSMP                                      | Kriel,<br>Mpumalanga<br>Province,<br>South Africa       | 2017 | 2017  | Heritage Site<br>Management Plan                                     | Exxaro Coal Mpumalanga (Pty)<br>Ltd |
| Ledjadja Coal Borrow<br>Pits                    | Lephalale,<br>Limpopo<br>Province,<br>South Africa      | 2017 | 2017  | Heritage Basic<br>Assessment   | Ledjadja Coal (Pty) Ltd             |
| Exxaro Belfast<br>Implementation Project<br>PIA | Belfast,<br>Mpumalanga,<br>South Africa                 | 2017 | 2017  | Palaeontological<br>Impact Assessment                                | Exxaro Coal Mpumalanga (Pty)<br>Ltd |



| PROJECT   | LOCATION   |      | DATES | PROJECT TYPE   | CLIENT                               |
|---|--|------|-------|--|--------------------------------------|
| Lanxess Chrome Mine<br>Archaeological<br>Mitigation       | Rustenburg,<br>North West<br>Province,<br>South Africa       | 2017 | 2017  | Phase 2 Excavations  | Lanxess Chrome Mine (Pty) Ltd        |
| Tharisa Apollo EIA<br>Project                             | KwaZulu-<br>Natal, South<br>Africa                           | 2017 | 2017  | Heritage Impact<br>Assessment  | GCS (Pty) Ltd                        |
| Queen Street Section<br>34 Process                        | Germiston,<br>Johannesburg,<br>Gauteng,<br>South Africa      | 2017 | 2017  | Section 34<br>Destruction Permit<br>Applications                         | IDC Architects                       |
| Goulamina EIA Project                                     | Goulamina,<br>Sikasso<br>Region, Mali                        | 2017 | 2017  | Heritage Impact<br>Assessment  | Birimian Limited                     |
| Zuurfontein Residential<br>Establishment Project          | Ekurhuleni,<br>Gauteng,<br>South Africa                      | 2017 | 2017  | Notification of Intent to Develop  | Shuma Africa Projects                |
| Kibali Grave Relocation<br>Training and<br>Implementation | Orientale<br>Province,<br>Democratic<br>Republic of<br>Congo | 2017 | 2017  | Grave Relocation   | Randgold Resources Limited           |
| Massawa EIA   | Senegal  | 2016 | 2017  | Heritage Impact<br>Assessment and<br>Technical Reviewer                  | Randgold Resources Limited           |
| Beatrix EIA and EMP                                       | Welkom, Free<br>State, South<br>Africa                       | 2016 | 2017  | Heritage Impact<br>Assessment  | Sibanye Stillwater                   |
| Sun City Chair Lift                                       | Pilanesberg,<br>North-West<br>Province,<br>South Africa      | 2016 | 2017  | Notification of Intent<br>to Develop and<br>Heritage Basic<br>Assessment | Sun International                    |
| Hendrina Underground<br>Coal Mine EIA                     | Hendrina,<br>Mpumalanga,<br>South Africa                     | 2016 | 2017  | Heritage Impact<br>Assessment  | Umcebo Mining (Pty) Ltd              |
| Elandsfontein EMP<br>Update                               | Clewer,<br>Mpumalanga,<br>South Africa                       | 2016 | 2017  | Heritage Impact<br>Assessment  | Anker Coal                           |
| Groningen and<br>Inhambane PRA                            | Limpopo<br>Province,<br>South Africa                         | 2016 | 2016  | Heritage Basic<br>Assessment   | Rustenburg Platinum Mines<br>Limited |



| PROJECT   | LOCATION  |      | DATES | PROJECT TYPE  | CLIENT                          |
|---|---|------|-------|---|---------------------------------|
| Palmietkuilen MRA   | Springs,<br>Gauteng,<br>South Africa                    | 2016 | 2016  | Heritage Impact<br>Assessment   | Canyon Resources (Pty) Ltd      |
| Copper Sunset Sand<br>Mining S.102                              | Free State,<br>South Africa                             | 2016 | 2016  | Heritage Basic<br>Assessment  | Copper Sunset Sand (Pty) Ltd    |
| Grootvlei MRA   | Springs,<br>Gauteng,<br>South Africa                    | 2016 | 2016  | Notification of Intent to Develop                                     | Ergo (Pty) Ltd                  |
| Lambda EMP  | Mpumalanga,<br>South Africa                             | 2016 | 2016  | Palaeontological<br>Impact Assessment                                 | Eskom Holdings SOC Limited      |
| Kilbarchan Basic<br>Assessment and EMP                          | Newcastle,<br>KwaZulu-<br>Natal, South<br>Africa        | 2016 | 2016  | Heritage Basic<br>Assessment  | Eskom Holdings SOC Limited      |
| Grootegeluk<br>Amendment  | Lephalale,<br>Limpopo<br>Province,<br>South Africa      | 2016 | 2016  | Notification of Intent<br>to Develop                                  | Exxaro Coal Resources (Pty) Ltd |
| Garsfontein Township<br>Development                             | Pretoria,<br>Gauteng,<br>South Africa                   | 2016 | 2016  | Notification of Intent to Develop                                     | Leungo Construction Enterprises |
| Louis Botha Phase 2   | Johannesburg,<br>Gauteng,<br>South Africa               | 2016 | 2016  | Phase 2 Excavations   | Royal Haskoning DHV             |
| Sun City Heritage<br>Mapping                                    | Pilanesberg,<br>North-West<br>Province,<br>South Africa | 2016 | 2016  | Phase 2 Mapping   | Sun International               |
| Gino's Building Section<br>34 Destruction Permit<br>Application | Johannesburg,<br>Gauteng,<br>South Africa               | 2015 | 2016  | HeritageImpactAssessmentandSection34DestructionPermitApplication      | Bigen Africa Services (Pty) Ltd |
| EDC Block<br>Refurbishment Project                              | Johannesburg,<br>Gauteng,<br>South Africa               | 2015 | 2016  | Heritage Impact<br>Assessment and<br>Section 34 Permit<br>Application | Bigen Africa Services (Pty) Ltd |
| Namane IPP and<br>Transmission Line EIA                         | Steenbokpan,<br>Limpopo<br>Province,<br>South Africa    | 2015 | 2016  | Heritage Impact<br>Assessment   | Namane Resources (Pty) Ltd      |



| PROJECT  | LOCATION   |      | DATES | PROJECT TYPE                                  | CLIENT                               |
|--|--|------|-------|---|--------------------------------------|
| Temo Coal Road<br>Diversion and Rail Loop<br>EIA       | Steenbokpan,<br>Limpopo<br>Province,<br>South Africa         | 2015 | 2016  | Heritage Impa<br>Assessment                   | Namane Resources (Pty) Ltd           |
| Sibanye WRTRP  | Gauteng,<br>South Africa                                     | 2014 | 2016  | Heritage Impa<br>Assessment                   | <sup>ict</sup> Sibanye Stillwater    |
| NTEM Iron Ore Mine<br>and Pipeline Project             | Cameroon   | 2014 | 2016  | Technical Review                              | IMIC plc                             |
| NLGM Constructed<br>Wetlands Project                   | Liberia  | 2015 | 2015  | Heritage Impa<br>Assessment                   | ct<br>Aureus Mining                  |
| ERPM Section 34<br>Destruction Permits<br>Applications | Johannesburg,<br>Gauteng,<br>South Africa                    | 2015 | 2015  | Section 3<br>Destruction Pern<br>Applications | 34<br>nit Ergo (Pty) Ltd             |
| JMEP II EIA  | Botswana   | 2015 | 2015  | Heritage Impa<br>Assessment                   | ict<br>Jindal                        |
| Oakleaf ESIA Project                                   | Bronkhorstspr<br>uit, Gauteng,<br>South Africa               | 2014 | 2015  | Heritage Impa<br>Assessment                   | Oakleaf Investment Holdings          |
| Imvula Project   | Kriel,<br>Mpumalanga,<br>South Africa                        | 2014 | 2015  | Heritage Impa<br>Assessment                   | <sup>ict</sup> Ixia Coal             |
| VMIC Vanadium EIA<br>Project                           | Mokopane,<br>Limpopo,<br>South Africa                        | 2014 | 2015  | Heritage Impa<br>Assessment                   | <sup>ict</sup> VM Investment Company |
| Everest North Mining<br>Project                        | Steelpoort,<br>Mpumalanga,<br>South Africa                   | 2012 | 2015  | Heritage Impa<br>Assessment                   | nct<br>Aquarius Resources            |
| Nzoro 2 Hydro Power<br>Project                         | Orientale<br>Province,<br>Democratic<br>Republic of<br>Congo | 2014 | 2014  | Social consultation                           | Randgold Resources Limited           |
| Eastern Basin AMD<br>Project                           | Springs,<br>Gauteng,<br>South Africa                         | 2014 | 2014  | Heritage Impa<br>Assessment                   | <sup>ICT</sup> AECOM                 |
| Soweto Cluster<br>Reclamation Project                  | Soweto,<br>Gauteng,<br>South Africa                          | 2014 | 2014  | Heritage Impa<br>Assessment                   | <sup>ict</sup> Ergo (Pty) Ltd        |
| Klipspruit South Project                               | Ogies,<br>Mpumalanga,<br>South Africa                        | 2014 | 2014  | Heritage Impa<br>Assessment                   | <sup>ict</sup> BHP Billiton          |



| PROJECT   | LOCATION   |      | DATES | PROJECT TYPE                          | CLIENT                     |
|---|--|------|-------|---------------------------------------|----------------------------|
| Klipspruit Extension:<br>Weltevreden Project      | Ogies,<br>Mpumalanga,<br>South Africa                        | 2014 | 2014  | Heritage Impact<br>Assessment         | BHP Billiton               |
| Ergo Rondebult<br>Pipeline Basic<br>Assessment    | Johannesburg,<br>South Africa                                | 2014 | 2014  | Heritage Basic<br>Assessment          | Ergo (Pty) Ltd             |
| Kibali ESIA Update<br>Project                     | Orientale<br>Province,<br>Democratic<br>Republic of<br>Congo | 2014 | 2014  | Heritage Impact<br>Assessment         | Randgold Resources Limited |
| GoldOne EMP<br>Consolidation                      | Westonaria,<br>Gauteng,<br>South Africa                      | 2014 | 2014  | Gap analysis                          | Gold One International     |
| Yzermite PIA                                      | Wakkerstroom<br>, Mpumalanga,<br>South Africa                | 2014 | 2014  | Palaeontological<br>Impact Assessment | EcoPartners                |
| Sasol Mooikraal Basic<br>Assessment               | Sasolburg,<br>Free State,<br>South Africa                    | 2014 | 2014  | Heritage Basic<br>Assessment          | Sasol Mining               |
| Rea Vaya Phase II C<br>Project                    | Johannesburg,<br>Gauteng,<br>South Africa                    | 2014 | 2014  | Heritage Impact<br>Assessment         | ILISO Consulting           |
| New Liberty Gold<br>Project                       | Liberia  | 2013 | 2014  | Grave Relocation                      | Aureus Mining              |
| Putu Iron Ore Mine<br>Project                     | Petroken,<br>Liberia   | 2013 | 2014  | Heritage Impact<br>Assessment         | Atkins Limited             |
| Sasol Twistdraai Project                          | Secunda,<br>Mpumalanga,<br>South Africa                      | 2013 | 2014  | Notification of Intent to Develop     | ERM Southern Africa        |
| Kibali Gold Hydro-<br>Power Project               | Orientale<br>Province,<br>Democratic<br>Republic of<br>Congo | 2012 | 2014  | Heritage Impact<br>Assessment         | Randgold Resources Limited |
| SEGA Gold Mining<br>Project                       | Burkina Faso   | 2013 | 2013  | Technical Reviewer                    | Cluff Gold PLC             |
| Consbrey and Harwar<br>Collieries Project         | Breyton,<br>Mpumalanga,<br>South Africa                      | 2013 | 2013  | Heritage Impact<br>Assessment         | Msobo Coal                 |
| Falea Uranium Mine<br>Environmental<br>Assessment | Falea, Mali  | 2013 | 2013  | Heritage Scoping                      | Rockgate Capital           |



| PROJECT  | LOCATION   |      | DATES | PROJECT TYPE                        | CLIENT                        |
|--|--|------|-------|-------------------------------------|-------------------------------|
| Daleside Acetylene Gas<br>Production Facility                                    | Gauteng,<br>South Africa                                     | 2013 | 2013  | Heritage Impact<br>Assessment       | ERM Southern Africa           |
| SEGA Gold Mining<br>Project  | Burkina Faso   | 2012 | 2013  | Socio Economic and<br>Asset Survey  | Cluff Gold PLC                |
| Kibali Gold Project<br>Grave Relocation Plan                                     | Orientale<br>Province,<br>Democratic<br>Republic of<br>Congo | 2011 | 2013  | Grave Relocation                    | Randgold Resources Limited    |
| Everest North Mining<br>Project  | Steelpoort,<br>Mpumalanga,<br>South Africa                   | 2012 | 2012  | Heritage Impact<br>Assessment       | Aquarius Resources            |
| Environmental<br>Authorisation for the<br>Gold One Geluksdal<br>TSF and Pipeline | Gauteng,<br>South Africa                                     | 2012 | 2012  | Heritage Impact<br>Assessment       | Gold One International        |
| Platreef Burial Grounds<br>and Graves Survey                                     | Mokopane,<br>Limpopo<br>Province,<br>South Africa            | 2012 | 2012  | Burial Grounds and<br>Graves Survey | Platreef Resources            |
| Resgen Boikarabelo<br>Coal Mine  | Limpopo<br>Province,<br>South Africa                         | 2012 | 2012  | Phase 2 Excavations                 | Resources Generation          |
| Bokoni Platinum Road<br>Watching Brief   | Burgersfort,<br>Limpopo<br>Province,<br>South Africa         | 2012 | 2012  | Watching Brief                      | Bokoni Platinum Mine          |
| Transnet NMPP Line   | Kwa-Zulu<br>Natal, South<br>Africa                           | 2010 | 2010  | Heritage survey                     | Umlando Consultants           |
| Archaeological Impact<br>Assessment –<br>Witpoortjie Project                     | Johannesburg,<br>Gauteng,<br>South Africa                    | 2010 | 2010  | Archaeological<br>Impact Assessment | ARM                           |
| Der Brochen<br>Archaeological<br>Excavations                                     | Steelpoort,<br>Mpumalanga,<br>South Africa                   | 2010 | 2010  | Phase 2 Excavations                 | Heritage Contracts Unit       |
| De Brochen and<br>Booysendal<br>Archaeology Project                              | Steelpoort,<br>Mpumalanga,<br>South Africa                   | 2010 | 2010  | Site Recording:<br>Mapping          | Heritage Contracts Unit       |
| Eskom Thohoyandou<br>Electricity Master<br>Network                               | Limpopo<br>Province,<br>South Africa                         | 2010 | 2010  | Heritage Statement                  | Strategic Environmental Focus |



| PROJECT   | LOCATION   |      | DATES | PROJECT TYPE                  | CLIENT                          |
|---|--|------|-------|-------------------------------|---------------------------------|
| Batlhako Mine<br>Expansion                                      | North-West<br>Province,<br>South Africa                              | 2010 | 2010  | Phase 2 Mapping               | Heritage Contracts Unit         |
| Wenzelrust Excavations  | Shoshanguve,<br>Gauteng,<br>South Africa                             | 2009 | 2009  | Phase 2 Excavations           | Heritage Contracts Unit         |
| University of the<br>Witwatersrand Parys<br>LIA Shelter Project | Parys, Free<br>State, South<br>Africa                                | 2009 | 2009  | Phase 2 Mapping               | University of the Witwatersrand |
| Archaeological<br>Assessment of<br>Modderfontein AH<br>Holdings | Johannesburg,<br>Gauteng,<br>South Africa                            | 2008 | 2008  | Heritage Basic<br>Assessment  | ARM                             |
| Heritage Assessment of Rhino Mines                              | Thabazimbi,<br>Limpopo<br>Province,<br>South Africa                  | 2008 | 2008  | Heritage Impact<br>Assessment | Rhino Mines                     |
| Cronimet Project  | Thabazimbi,<br>Limpopo<br>Province,<br>South Africa                  | 2008 | 2008  | Archaeological<br>surveys     | Cronimet                        |
| Eskom Thohoyandou<br>SEA Project                                | Limpopo<br>Province,<br>South Africa                                 | 2008 | 2008  | Heritage Statement            | Eskom                           |
| Witbank Dam<br>Archaeological Impact<br>Assessment              | Witbank,<br>Mpumalanga,<br>South Africa                              | 2007 | 2007  | Archaeological<br>survey      | ARM                             |
| Sun City Archaeological<br>Site Mapping                         | Sun City,<br>Pilanesberg,<br>North West<br>Province,<br>South Africa | 2006 | 2006  | Site Recording:<br>Mapping    | Sun International               |
| Klipriviersberg<br>Archaeological Survey                        | Meyersdal,<br>Gauteng,<br>South Africa                               | 2005 | 2006  | Archaeological<br>surveys     | ARM                             |

# 6 **Professional Registration**

| Position | Professional Body   | Registration Number |
|----------|---|---------------------|
| Member   | Association for Southern African Professional Archaeologists (ASAPA); | 270                 |



| Position | Professional Body   | Registration Number |
|----------|---|---------------------|
|          | ASAPA Cultural Resources Management (CRM) section                 |                     |
| Member   | International Council on Monuments and Sites (ICOMOS)             | 14274               |
| Member   | Society for Africanist Archaeologists (SAfA)                      | N/A                 |
| Member   | International Association of Impact Assessors (IAIA) South Africa | 5494                |

#### 7 **Publications**

Huffman, T.N. & du Piesanie, J.J. 2011. Khami and the Venda in the Mapungubwe Landscape. Journal of African Archaeology 9(2): 189-206

du Piesanie, J.J., 2017. Book Review: African Cultural Heritage Conservation and Management. South African Archaeological Bulletin 72(205)