

PROPOSED WASTE ROCK DUMP PROJECT AT TSHIPI BORWA MINE, NEAR HOTAZEL, NORTHERN CAPE PROVINCE.

Phase 1 - Heritage Impact Assessment

Issue Date: 25 May 2018

Revision No.: 1.1

Project No.: 230HIA



- General declaration:
- I act as the independent heritage practitioner in this application
- I will perform the work relating to the application in an objective manner, even if this results in views and findings that are not favourable to the applicant
- I declare that there are no circumstances that may compromise my objectivity in performing such work;
- I have expertise in conducting heritage impact assessments, including knowledge of the Act,
 Regulations and any guidelines that have relevance to the proposed activity;
- I will comply with the Act, Regulations and all other applicable legislation;
- I will take into account, to the extent possible, the matters listed in section 38 of the NHRA when preparing the application and any report relating to the application;
- I have no, and will not engage in, conflicting interests in the undertaking of the activity;
- I undertake to disclose to the applicant and the competent authority all material information in
 my possession that reasonably has or may have the potential of influencing any decision to
 be taken with respect to the application by the competent authority; and the objectivity of any
 report, plan or document to be prepared by myself for submission to the competent authority;
- I will ensure that information containing all relevant facts in respect of the application is distributed or made available to interested and affected parties and the public and that participation by interested and affected parties is facilitated in such a manner that all interested and affected parties will be provided with a reasonable opportunity to participate and to provide comments on documents that are produced to support the application;
- I will provide the competent authority with access to all information at my disposal regarding the application, whether such information is favourable to the applicant or not
- All the particulars furnished by me in this form are true and correct;
- I will perform all other obligations as expected from a heritage practitioner in terms of the Act and the constitutions of my affiliated professional bodies; and
- I realise that a false declaration is an offence in terms of regulation 71 of the Regulations and is punishable in terms of section 24F of the NEMA.

Disclosure of Vested Interest

 I do not have and will not have any vested interest (either business, financial, personal or other) in the proposed activity proceeding other than remuneration for work performed in terms of the Regulations;

HERITAGE CONSULTANT: PGS Heritage (Pty) Ltd

CONTACT PERSON: Ilan Smyatsky - Archaeologist

Tel: +27 (0) 12 332 5305 Email:llan@pgsheritage.co.za

SIGNATURE:

ACKNOWLEDGEMENT OF RECEIPT

Report Title	TSHIPI BORWA MINE WASTE ROCK DUMP PROJECT, ON THE REMAINING EXTENT OF PORTION 8 & PORTIONS 16-18 OF THE FARM MAMATWAN 331 AND THE REMAINING EXTENT OF THE FARM MOAB 700, JOHN TAOLO GAETSEWE DISTRICT MUNICIPALITY, NORTHERN CAPE PROVINCE.							
Control	Name	Name Signature Designation						
Author	Ilan Smeyatsky	Brengthy)	Archaeologist/ PGS Heritage					
Reviewed	Linda Munro		Environmental Assessment Practitioner/ SLR Consulting					

CLIENT:	SLR Consulting

CONTACT PERSON:

Tel: +27 011 467 0945/+27 82 335 1871 E-mail: lmunro@slrconsulting.co.za

Linda Munro

Page iii

The heritage impact assessment report has been compiled taking into account the NEMA Appendix 6 requirements for specialist reports as indicated in the table below.

NEMA Regs (2014) - Appendix 6	Relevant section in report
	Page 2 of Report - Contact details and
Details of the specialist who prepared the report	company
The expertise of that person to compile a specialist	
report including a curriculum vita	Section 1.2 – refer to Appendix D
A declaration that the person is independent in a form	
as may be specified by the competent authority	Page ii of the report
An indication of the scope of, and the purpose for	Section 1.1
which, the report was prepared The date and season of the site investigation and the	Section 1.1
relevance of the season to the outcome of the	
assessment	Section 5.1
A description of the methodology adopted in preparing	
the report or carrying out the specialised process	Section 5.1 and Appendix B
The specific identified sensitivity of the site related to	·
the activity and its associated structures and	
infrastructure	Section 3 and 5.1
An identification of any areas to be avoided, including	
buffers	Section 5.1
A map superimposing the activity including the	
associated structures and infrastructure on the environmental sensitivities of the site including areas to	No sensitive areas identified refer to
be avoided, including buffers;	Figure 17
A description of any assumptions made and any	1 iguic 17
uncertainties or gaps in knowledge;	Section 1.3
A description of the findings and potential implications	
of such findings on the impact of the proposed activity,	
including identified alternatives, on the environment	Section 5.1
Any mitigation measures for inclusion in the EMPr	Section 6
Any conditions for inclusion in the environmental	
authorisation	Section 6
Any monitoring requirements for inclusion in the EMPr	
or environmental authorisation	Section 6
A reasoned opinion as to whether the proposed activity	Section 6
or portions thereof should be authorised and If the opinion is that the proposed activity or portions	
thereof should be authorised, any avoidance,	
management and mitigation measures that should be	
included in the EMPr, and where applicable, the	
closure plan	
,	Not applicable. A public consultation
A description of any consultation process that was	process was handled as part of the EIA
undertaken during the course of carrying out the study	and EMP process.
	Not applicable. To date not comments
A summary and copies if any comments that were	regarding heritage resources that require
received during any consultation process	input from a specialist have been raised.
Any other information requested by the competent	Not applicable
authority.	Not applicable.

Tshipi Borwa Mine Waste Rock Dump Extension

EXECUTIVE SUMMARY

PGS Heritage (Pty) Ltd was appointed by SLR Consulting (Africa) (Pty) Ltd to undertake a Heritage Impact Assessment (HIA) that forms part of the Environmental Impact Assessment (EIA) for the proposed new infrastructure for Tshipi Borwa Mine, on the remaining extent (RE) of portion 8 & portions 16-18 of the farm Mamatwan 331 and the remaining extent (RE) of the farm Moab 700, located approximately 20 km south-east of the town of Hotazel in the John Taolo Gaetsewe District Municipality in the Northern Cape. The project proposes the extension of two existing waste rock dumps (WRDs) as well as the construction of an 11 kV powerline and an overland conveyer system (**Figure 3**).

Heritage resources are unique and non-renewable and as such any impact on such resources must be seen as significant. This report focusses expressly on the new proposed infrastructure, other management measures as listed and required in other HIA's conducted in the area must still be implemented for other heritage features identified in the larger mining area.

- Archaeology

Previous studies conducted in the larger Hotazel area has shown that the archaeological record is temporally confined to the Middle and Later Stone Age, while the spatial distribution of such sites is concentrated around the riverine edges due to the harsh climate of the area. This was confirmed by the absence of heritage resources within the study area of the Tshipi Borwa Waste Rock Dump Extension footprints.

- Palaeontology

In Palaeontological terms the impact significance is rated as low. The proposed development is thus unlikely to pose a substantial threat to local fossil heritage. However, should fossil remains be discovered during any phase of construction, either on the surface or exposed by fresh excavations, the Environmental Control Officer (ECO) responsible for these developments should be alerted immediately. Such discoveries ought to be protected (preferably in situ) and the ECO should alert SAHRA (South African Heritage Research Agency) so that appropriate mitigation (e.g. recording, sampling or collection) can be taken by a professional palaeontologist.

- General

In the event that heritage resources are discovered during site clearance, construction activities must stop and a qualified archaeologist appointed to evaluate and make recommendations on mitigation measures.

The overall impact of the development on heritage	resources	is seen as	acceptably	low and
impacts can be mitigated to acceptable levels.				

TABLE OF CONTENT

- Arc	chaeology	V
- Pa	laeontology	V
- Ge	neral	V
1	INTRODUCTION	1
1.1	Scope of the Study	1
1.2	Specialist Qualifications	1
1.3	Assumptions and Limitations	1
1.4	Legislative Context	2
2	TECHNICAL DETAILS OF THE PROJECT	3
2.1	Locality	3
2.2	Technical Project Description	4
3	CURRENT STATUS QUO	5
3.1	Site Description	5
3.2	Archival findings	6
	3.2.1 South African Heritage Resources Information System (SAHRIS)	6
3.3	Archaeological background	8
3.4	Archival/historical maps	10
3.5	Aspects of the area's history as revealed by the archival/desktop study	11
3.6	Conclusions	17
4	PALAEONTOLOGY	19
5	IMPACT ASSESSMENT	20
6	CONCLUSIONS AND RECOMMENDATIONS	20
6.1	Archaeology	20
6.2	Palaeontology	21
6.3	General	21
7	REFERENCES	21

4 September 2018

List of Figures

Figure 1	I – Human and Cultural Time line in Africa (Morris, 2008)xii
Figure 2	? – Locality of study area
Figure 3	3 – Position of study area in relation to Tshipi Borwa mine
Figure 4	4 – View of developed nature of parts of the site5
Figure 5	5 – View of previously disturbed area at the site of the proposed East WRD5
Figure 6	6 – Secondary view of site of the proposed East WRD6
Figure 7	7 – View of partially developed nature of portion of the proposed 11Kv power line route
Figure 8	B – View of site location for the proposed West WRD6
Figure 9	9 – Edge of site location for the proposed West WRD6
Figure 1	10 – 1 st Edition 1973 Historical Topographic Map (2722BD)11
Figure	11 - "Tlharo of the Kalahari Desert" A sketch that appeared in Dr. Andrew Smith's
travel jo	urnal (Lye, 1975:171)12
Figure 1	12 – "Tlhaping women cultivating gardens and singing" One of the sketches appearing
in Dr. A	ndrew Smith's journal (Lye, 1975:171)13
Figure 1	13 - Map showing the original demarcation of the Lower Kuruman Native Reserve 16
Figure 1	14 - Photograph of Galeshewe (National Archives, TAB, 36277)17
Figure 1	15 – Track log recordings from site visit (14 May 2018)
Figure 1	6 – Palaeontological sensitivity of area on which the study area lays. Key found below
in Table	2
	List of Tables
Table 1	– List of abbreviations used in this reportxı
Table 2	- Key descriptions of SAHRIS palaeontological sensitivity map 19
Table 3	- Site significance classification standards as prescribed by SAHRA 27
	List of Appendices
Α	Legislative Requirements – Terminology and Assessment Criteria
В	Heritage Assessment Methodology
С	The Significance Rating Scales for the Proposed Prospecting Activities on
5	Heritage Resources
D	Project team CV's
_	riojoot toani O v o

TERMINOLOGY AND ABBREVIATIONS

Archaeological resources

This includes:

- material remains resulting from human activity which are in a state of disuse and are in or on land and which are older than 100 years including artefacts, human and hominid remains and artificial features and structures;
- rock art, being any form of painting, engraving or other graphic representation on a fixed rock surface or loose rock or stone, which was executed by human agency and which is older than 100 years, including any area within 10m of such representation:
- wrecks, being any vessel or aircraft, or any part thereof, which was wrecked in South Africa, whether on land, in the internal waters, the territorial waters or in the maritime culture zone of the republic as defined in the Maritimes Zones Act, and any cargo, debris or artefacts found or associated therewith, which is older than 60 years or which SAHRA considers to be worthy of conservation;
- features, structures and artefacts associated with military history which are older than 75 years and the site on which they are found.

Cultural significance

This means aesthetic, architectural, historical, scientific, social, spiritual, linguistic or technological value or significance

Development

This means any physical intervention, excavation, or action, other than those caused by natural forces, which may in the opinion of the heritage authority in any way result in a change to the nature, appearance or physical nature of a place or influence its stability and future well-being, including:

- construction, alteration, demolition, removal or change in use of a place or a structure at a place;
- carrying out any works on or over or under a place;
- subdivision or consolidation of land comprising a place, including the structures or airspace of a place;
- constructing or putting up for display signs or boards;
- any change to the natural or existing condition or topography of land; and
- any removal or destruction of trees, or removal of vegetation or topsoil

Early Stone Age

The archaeology of the Stone Age between 700 000 and 2 500 000 years ago.

4 September 2018

Fossil

Mineralised bones of animals, shellfish, plants and marine animals. A trace fossil is the track or footprint of a fossil animal that is preserved in stone or consolidated sediment.

Heritage

That which is inherited and forms part of the National Estate (historical places, objects, fossils as defined by the National Heritage Resources Act 25 of 1999).

Heritage resources

This means any place or object of cultural significance and can include (but not limited to) as stated under Section 3 of the NHRA.

- places, buildings, structures and equipment of cultural significance;
- places to which oral traditions are attached or which are associated with living heritage;
- historical settlements and townscapes;
- landscapes and natural features of cultural significance;
- geological sites of scientific or cultural importance;
- archaeological and palaeontological sites;
- graves and burial grounds, and
- sites of significance relating to the history of slavery in South Africa;

Holocene

The most recent geological time period which commenced 10 000 years ago (Figure 1).

Late Stone Age

The archaeology of the last 30 000 years associated with fully modern people (Figure 1).

Late Iron Age (Early Farming Communities)

The archaeology of the last 1000 years up to the 1800's, associated with iron-working and farming activities such as herding and agriculture (**Figure 1**).

Middle Stone Age

The archaeology of the Stone Age between 30 000-300 000 years ago, associated with early modern humans (**Figure 1**).

Palaeontology

Any fossilised remains or fossil trace of animals or plants which lived in the geological past, other than fossil fuels or fossiliferous rock intended for industrial use, and any site which contains such fossilised remains or trace.

Table 1 – List of abbreviations used in this report

Abbreviations	Description			
AIA	Archaeological Impact Assessment			
ASAPA	Association of South African Professional Archaeologists			
CRM	Cultural Resource Management			
DEA	Department of Environmental Affairs			
DWS	Department of Water and Sanitation			
ECO	Environmental Control Officer			
EAP	Environmental Assessment Practitioner			
EIA	Environmental Impact Assessment			
ESA	Early Stone Age			
GPS	Global Positioning System			
HIA	Heritage Impact Assessment			
I&AP	Interested & Affected Party			
LSA	Late Stone Age			
LIA	Late Iron Age			
MSA	Middle Stone Age			
MIA	Middle Iron Age			
NEMA	National Environmental Management Act			
NHRA	National Heritage Resources Act			
PHRA	Provincial Heritage Resources Authority			
PSSA	Palaeontological Society of South Africa			
SADC	Southern African Development Community			
SAHRA	South African Heritage Resources Agency			

4 September 2018

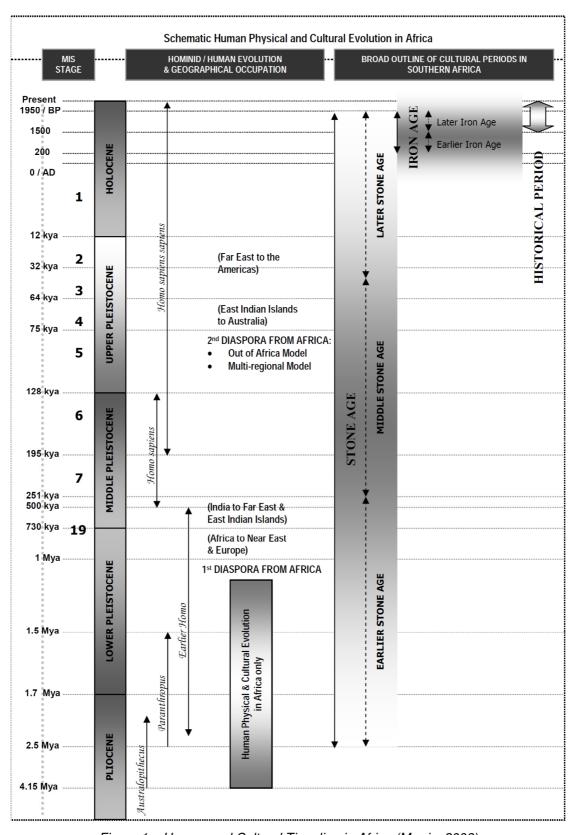


Figure 1 – Human and Cultural Time line in Africa (Morris, 2008)

1 INTRODUCTION

PGS Heritage (Pty) Ltd (PGS) was appointed by SLR Consulting (Africa) (Pty) Ltd (SLR) to undertake a Heritage Impact Assessment (HIA) that forms part of the Environmental Impact Assessment (EIA) for the proposed new infrastructure for Tshipi Borwa Mine, on the remaining extent (RE) of portion 8 & portions 16-18 of the farm Mamatwan 331 and the remaining extent (RE) of the farm Moab 700, located approximately 20 km south-east of the town of Hotazel in the John Taolo Gaetsewe District Municipality in the Northern Cape. The project proposes the extension of two pre-existing waste rock dumps (WRDs) as well as the construction of an 11 kV powerline and an overland conveyer system (**Figure 3**).

1.1 Scope of the Study

The aim of the study is to identify possible heritage sites and finds that may occur in the proposed infrastructure areas. The HIA aims to inform the EIA to assist the developer in managing the discovered heritage resources in a responsible manner, in order to protect, preserve, and develop them within the framework provided by the National Heritage Resources Act of 1999 (Act 25 of 1999) (NHRA).

1.2 Specialist Qualifications

This HIA Report was compiled by PGS.

The staff at PGS has a combined experience of nearly 40 years in the heritage consulting industry. PGS and its staff have extensive experience in managing HIA processes. PGS will only undertake heritage assessment work where they have the relevant expertise and experience to undertake that work competently.

Mr. Ilan Smeyatsky, graduated with his Master's degree (MSc) in Archaeology and is registered as a Professional Archaeologist with the Association of Southern African Professional Archaeologists (ASAPA).

Wouter Fourie, the Project Coordinator, is registered with the Association of Southern African Professional Archaeologists (ASAPA) as a Professional Archaeologist and is accredited as a Principal Investigator; he is further an Accredited Professional Heritage Practitioner with the Association of Professional Heritage Practitioners (APHP).

1.3 Assumptions and Limitations

Not detracting in any way from the comprehensiveness of the fieldwork undertaken, it is necessary to realise that the heritage resources located during the fieldwork do not necessarily represent all the possible heritage resources present within the area. Various factors account for this, including the subterranean nature of some archaeological sites and the current dense

vegetation cover. As such, should any heritage features and/or objects not included in the present inventory be located or observed, a heritage specialist must immediately be contacted.

Such observed or located heritage features and/or objects may not be disturbed or removed in any way until such time that the heritage specialist has been able to make an assessment as to the significance of the site (or material) in question. This applies to graves and cemeteries as well. In the event that any graves or burial places are located during the development, the procedures and requirements pertaining to graves and burials will apply as set out below.

1.4 Legislative Context

The identification, evaluation and assessment of any cultural heritage site, artefact or find in the South African context is required and governed by the following legislation:

- National Environmental Management Act (NEMA), Act 107 of 1998
- National Heritage Resources Act (NHRA), Act 25 of 1999
- Mineral and Petroleum Resources Development Act (MPRDA), Act 28 of 2002

The following sections in each Act refer directly to the identification, evaluation and assessment of cultural heritage resources.

- National Environmental Management Act (NEMA) Act 107 of 1998
 - Basic Environmental Assessment (BEA) Section (23)(2)(d)
 - Environmental Scoping Report (ESR) Section (29)(1)(d)
 - Environmental Impact Assessment (EIA) Section (32)(2)(d)
 - Environmental Management Plan (EMP) Section (34)(b)
- National Heritage Resources Act (NHRA) Act 25 of 1999
 - o Protection of Heritage Resources Sections 34 to 36; and
 - o Heritage Resources Management Section 38
- Mineral and Petroleum Resources Development Act (MPRDA) Act 28 of 2002
 - Section 39(3)

The NHRA stipulates that cultural heritage resources may not be disturbed without authorization from the relevant heritage authority. Section 34(1) of the NHRA states that, "no person may alter or demolish any structure or part of a structure which is older than 60 years without a permit issued by the relevant provincial heritage resources authority..." The NHRA is utilized as the basis for the identification, evaluation and management of heritage resources and in the case of CRM those resources specifically impacted on by development as stipulated in Section 38 of NHRA. This study falls under s38(8) and requires comment from the relevant heritage resources authority.

Tshipi Borwa Mine Waste Rock Dump Extension 4 September 2018

Page 2

2 TECHNICAL DETAILS OF THE PROJECT

2.1 Locality

The project area is located within the John Taolo Gaetsewe District Municipality in the Northern Cape. The proposed Tshipi Borwa Waste Rock Dump Extension sites are situated approximately 20km south-east of Hotazel, approximately 40km north of Kathu and approximately 45km west of Kuruman (**Figure 2**). The project proposes the extension of two pre-existing waste rock dumps (WRDs) as well as the construction of an 11 kV powerline and an overland conveyer system (**Figure 3**).

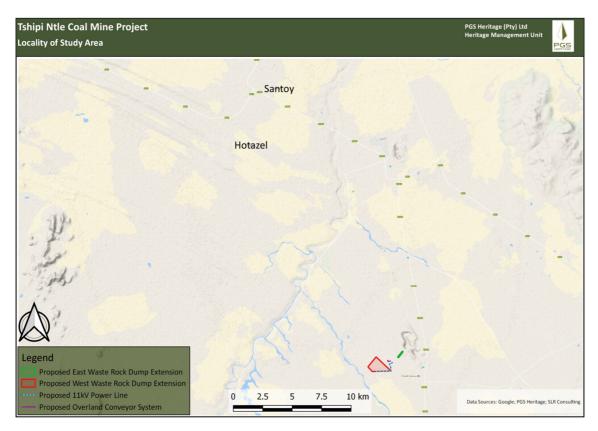


Figure 2 - Locality of study area



Figure 3 – Position of study area in relation to Tshipi Borwa mine

Note: Tshipi will extend the East WRD up to the mine property boundary, although the figure above shows the full void between the Tshipi East WRD and the Mamatwan WRD.

2.2 Technical Project Description

The following brief project description for the project has been supplied by SLR:

Tshipi Borwa Mine is an existing opencast manganese mine that has been in operation since 2012. The key infrastructure includes an open pit, haul roads, run-of mine ore tip, a primary crusher, a secondary crushing and screening plant, various stockpiles for crushed and product ore, a train load-out facility, a private siding, offices, workshops, warehouses and ancillary buildings, an access control facility, various access roads, diesel generator house, electrical reticulation, clean and dirty water storage dams, water reticulation pipelines and drains, topsoil stockpiles and waste rock dumps.

Tshipi is proposing to:

- Extend its East WRD in a south-easterly direction to join with the Mamatwan WRD and essentially fill the narrow void between these two WRDs;
- Extend its West WRD in a south-westerly direction onto Portion 8 of the farm Mamatwan 331, in order to provide additional storage capacity for waste rock;
- Access the Eskom grid-power by constructing an 11 kV overhead powerline and substation along the boundary of Portion 8 onto the existing mining right area and connect this new line into the main distribution centre; and

Page 4

4 September 2018

 Construct an overland conveyor system from the existing crushing and screening plant to the existing manganese product stockpiles.

For the purposes of this report, the project area is defined as the approved Tshipi mining right area and the proposed West WRD extension area (Portion 8 of Mamatwan 331).

3 CURRENT STATUS QUO

3.1 Site Description

The proposed sites occur at the following locations within the Tshipi Borwa Mine complex:

- West WRD 27°23.517' S; 22°57.362' E
- East WRD 27 °22.978' S; 22 °58.548 E
- 11kv Powerline 27°23.429' S; 22°57.870' E to 27°23.838' S; 22°57.246' E
- Overland Conveyor 27°23.312' S; 22°57.875' E to 27°23.346' S; 22°58.009' E

The mine is situated approximately 20km south-east of Hotazel, along the R380. It is situated in a rural area under the John Taolo Gaetsewe District Municipality.

The portions of the study area where the proposed East WRD, parts of the 11kv powerline and the overland conveyer occur, have already been developed or are heavily disturbed due to mining activities (**Figure 5**, **Figure 6 & Figure 7**), while the location for the proposed West WRD does not seem to have been significantly disturbed (**Figure 8 & Figure 9**). The site for the West WRD predominantly consists of semi-desert/Karoo type vegetation with a few pockets of denser trees portions that made access slightly difficult in those particular areas (**Figure 8**). Overall, the site was accessible by foot and site detection visibility was good.



Figure 4 – View of developed nature of parts of the site



Figure 5 – View of previously disturbed area at the site of the proposed East WRD



Figure 6 – Secondary view of site of the proposed East WRD



Figure 7 – View of partially developed nature of portion of the proposed 11Kv power line route



Figure 8 – View of site location for the proposed West WRD



Figure 9 – Edge of site location for the proposed West WRD

3.2 Archival findings

The archival research focused on available information sources that were used to compile a background history of the study area and surrounds. This data then informed the possible heritage resources to be expected during field surveying.

3.2.1 South African Heritage Resources Information System (SAHRIS)

A scan of SAHRIS has revealed the following studies conducted in and around the study area of this report:

- BECKER, E. 2013. Phase 1 Heritage Impact Assessment Hotazel to Kimberley and De Aar to Port of Ngqura. Hatch. – The report covered a very large area, however only uncovering a few historic structures and stone walling sites. Nothing within the vicinity of the study area itself.
- KRUGER, N. 2015. Archaeological Impact Assessment (AIA) for the Proposed East 132
 Kv Double Circuit Power Line Connection for the East Solar Park to the Eskom Hotazel
 or UMTU Substances Development, Joe Morolong Local Municipality, John Taolo

- Gaetsewe District Municipality, Northern Cape Province. *Exigo3 Sustainability*. A low-density, Middle Stone Age site was uncovered.
- PELSER, A. 2012. A report on a Heritage Impact Assessment (AIA) for the proposed photo-voltaic solar power generation plant on the Farm Adams 328 near Hotazel in the Northern Cape. Archaetnos CC. Historical structural remains and a single, Middle Stone Age tool was uncovered.
- VAN RYNEVELD, K. 2012. The Black Rock Powerline Project, Black Rock near Hotazel in the Northern Cape, South Africa. – Absence of any findings.
- PISTORIUS, J.C.C. 2008. A Phase I Heritage Impact Assessment (HIA) Study for a Proposed New Power Line for the United Manganese of Kalahari (UMK) Mine near Hotazel in the Northern Cape Province of South Africa. – Absence of any findings.
- FOURIE, W. & VAN DER WALT, J. 2005. Hotazel Manganese Mines: Wessels Mine on Section of the Farms Wessels 227, Dibiaghomo 226 and Dikgathlong 268 Mamatwan Mine on Section of the Farms Goold 329 and Mamatwan 331, Heritage Assessment. Matakoma Heritage Consultants (Pty) Ltd. – Absence of any findings.
- DREYER, C. 2014. First Phase Archaeological & Heritage Assessment of the Proposed Vaal-Gamagara Water Pipeline project, Northern Cape: Hotazel Alternative Water Pipeline. – Absence of any findings.
- FOURIE, W. 2013. Lehating Heritage Impact Assessment Proposed Lehating Mining
 (Pty) Ltd underground manganese mine on Portions 1 of the Farm Lehating 714 and
 Portion 2 of the farm Wessels 227, approximately 20km northwest of Hotazel, Northern
 Cape Province. PGS Heritage and Grave Relocation Consultants. An isolated
 occurrence of Later Stone Age implements.
- VAN SCHALKWYK, J. 2016. Cultural Heritage Impact Assessment Report for the Development of the Proposed Lehating 132Kv Power Line and Substation, North West of Hotazel, Northern Cape Province. – Several stone tool sites, historical structures and burial sites were uncovered.
- FOURIE, W. 2015. Mokala Re-alignment of the R380 and a Portion of the Ga-mogara
 River on a Portion of the Farm Kipling 271, Near Hotazel in the Northern Cape, PGS
 heritage and Grave Relocation Consultants. Three archaeological sites associated
 with the MSA were identified in the area.
- ROSSOUW, L. 2015. Phase 1 HIA of two proposed new power lines at Witloop and Vlermuislaagte, Hotazel, NC. Palaeo Field Services. – Some scattered Stone Age implements were uncovered.
- DE JONG, R. 2010. HIA Proposed Land Use Change to Provide for the Extension of the Town of Hotazel Phase III. Cultmatrix CC. – Nothing of notable heritage value was uncovered.

Tshipi Borwa Mine Waste Rock Dump Extension 4 September 2018

3.3 Archaeological background

Most archaeological material in the Northern Cape is found near water sources such as rivers, pans and springs, as well as on hills and in rock shelters. Sites usually comprise of open sites where the majority of evidence of human occupation is scatters of stone tools (Parsons 2003).

3.3.1 Early Stone Age (400 000 – 3.3 million years Before Present/BP)

An important archaeological site in the region is the Wonderwerk Cave, located approximately 100 km away. The Early Stone Age (ESA) levels at Wonderwerk Cave date to approximately 780 000 years old and are characterised by Acheulean stone tools such as prepared cores, bifacial cleavers and refined hand axes. A few pieces of haematite were also found in the uppermost MSA layers. Bedding material recovered indicates that the site was used as a home base by the end of the ESA. A few small irregular flakes and cores may belong to the older Oldowan era, but the dating of this material is uncertain (Beaumont & Vogel 2006).

3.3.2 Middle Stone Age (30 000 – 300 000 BP)

Middle Stone Age (MSA) artefacts belonging to the Fauresmith industry are also found in the region. The Fauresmith is characterised by prepared cores, long, narrow flake blades, convergent points and small, broad hand axes (Mitchell 2002). Also at Wonderwerk, layers with Fauresmith tools were dated to $276\ 00\ -\ 510\ 000\ BP$. Associated with the MSA materials were several incised stone slabs, most with curved parallel lines. Pieces of haematite were also found. The cave was abandoned between 70 000 and 12 500 BP due to significantly drier conditions. During this time, much of the region was abandoned and settlement only occurred at a few sites near permanent water sources (Beaumont & Vogel 2006).

3.3.3 Later Stone Age (30 000 BP – recent times)

The earlier LSA industry of the region forms part of the Oakhurst industry (some have labelled this local variant the Kuruman), characterised by rare retouched artefacts, most of which are large scrapers that are oblong with retouch on the side. The predominant raw materials are banded ironstone and dolomite. Very few adzes and blades are found, while backed artefacts and bone tools are absent. Ostrich eggshell beads and fragments are found (Humphreys & Thackeray 1983). At Wonderwerk, Oakhurst assemblages were dated to 8000 – 10 500 BP (Beaumont & Vogel 2006).

This was followed by the Wilton industry, characterised by the use of various raw materials including banded ironstone, chert, chalcedony, jasper and quartz. The main retouched tools are elongated scrapers with retouch on the end and backed artefacts such as segments and blades. Other retouched tools include adzes, unifacial points, borers and notched artefacts. At other sites, bifacial points and bifacial tanged and barbed arrowheads are found. At Wonderwerk, a few bone points have been found. Ostrich eggshell beads, pendants and decorated fragments, as well as stone rings were found (Humphreys & Thackeray 1983). Wilton layers at Wonderwerk have been dated to 2000 – 8000 BP. Associated with the LSA materials were 20 fine-line incised engraved

Tshipi Borwa Mine Waste Rock Dump Extension

stone slabs, most with schematic motifs. One example of a mammal depiction has been found. Pieces of haematite and specularite were also found in these layers (Beaumont & Vogel 2006).

Pottery made its appearance in the region by approximately 1400 BP and at Wonderwerk, Ceramic Later Stone Age layers have been dated to 900 - 2000 BP (Humphreys & Thackeray 1983; Beaumont & Vogel 2006). Two discrete, contemporary stone tool industries are associated with pottery remains in the Northern Cape: Swartkop and Doornfontein (Beaumont et al. 1995). Swartkop is a Wilton industry characterised by circular blades, a high proportion of backed blades, coarse undecorated pottery sherds that commonly contain grass temper, and a few iron items. It seems scrapers were favoured over blades on the Ghaap plateau (Humphreys & Thackeray 1983). These sites are usually found near water sources, such as pans and springs, or on the sides of low hills. Stone circles and ovals are sometimes also found and may represent the bases of dwellings. A late phase of this industry can be linked with the /Xam San who lived in the Karoo. Doornfontein is characterised by the predominance of coarse irregular flakes, frequent use of quartz as a raw material, and very little retouch. Many ceramics are found, which are amphoralike in shape with grit temper and decoration on the necks and rims. Later sites contain some large ostrich eggshell beads, iron objects, and coarser sherds with grass temper. These sites are found along the Orange River and nearby permanent water sources. This tradition is probably associated with Khoekhoen groups (Beaumont et al. 1995).

Two prehistoric specularite mines have been excavated near Postmasburg–Doornfontein (Beaumont & Boshier 1974) and Blinklipkop (Thackeray *et al.* 1983). These sites show that specularite mining started before 1200 BP. This substance was prized as a cosmetic by huntergatherers, Khoekhoen pastoralists and Iron Age peoples, making it an important trade item. At Blinkklipkop, there is evidence of either trade with or occupation by Iron Age peoples by the seventeenth century. Historical sources indicate that Tlhaping Sotho-Tswana peoples occupied the mine in 1801 (Thackeray *et al.* 1983).

3.3.4 Rock Art

Rock engravings are principally found in the interior of South Africa and are plentiful in the Northern Cape. Engravings are found on rocky outcrops, river beds and boulders. They are made by pecking away the surface of the rock with another rock, incising it with a sharp stone or scraping it off with another stone. Unfortunately, there are no scientific methods for securely dating engravings and research into this is still at an experimental stage.

Most engravings were made by the San and were associated with their religious beliefs and rituals. San shamans went into trance to perform certain tasks such as controlling game, protecting the group and rainmaking. Certain animals were believed to hold supernatural power and thus many of the engraved animals can be seen as both sources and symbols of supernatural power. The places where engravings were made were also sources of supernatural

Tshipi Borwa Mine Waste Rock Dump Extension

power, especially in rainmaking rituals. Certain geometrics such as zigzags and dots are likely to have been associated with forms called entoptics seen whilst in trance (Dowson 1992).

Some engravings—particularly those featuring nonentoptic geometrics and aprons—were probably made by Khoekhoen people. Similar motifs are found in finger painted Khoekhoen rock art sites in certain regions of the Northern Cape, especially in the Vaal-Harts region to the east. Khoekhoen rock art is typified by finger paintings and roughly pecked engravings of geometrics that are located near water sources (Smith & Ouzman 2004). The rock paintings found in the Kuruman hills (Morris 1988) are probably of Khoekhoen authorship. Korana rock art—mostly painted—has also been identified in the Vaal-Harts region but may stretch into the Daniëlskuil region (Ouzman 2005). These depictions are characterised by finger painted and rough brush painted horses, human figures, geometrics, aprons, guns and finger dots. They are painted in shelters that are either hidden or not easily accessible. The complex issues of ethnicity and authorship of rock art (especially engravings) are still being researched.

3.4 Archival/historical maps

Historical topographic maps were available for utilisation in the study:

 Topographical map 3326DB – First edition 1973 (Figure 10). The aerial photography on which the map was based dates to 1972 and its survey work was undertaken in 1973. It was drawn in 1974 by the Trigonometrical Survey Office.

The map was utilised to identify structures that could possibly be older than 60 years and thus protected under Section 34 and 35 of the NHRA. No structures are depicted in the study area.

Tshipi Borwa Mine Waste Rock Dump Extension

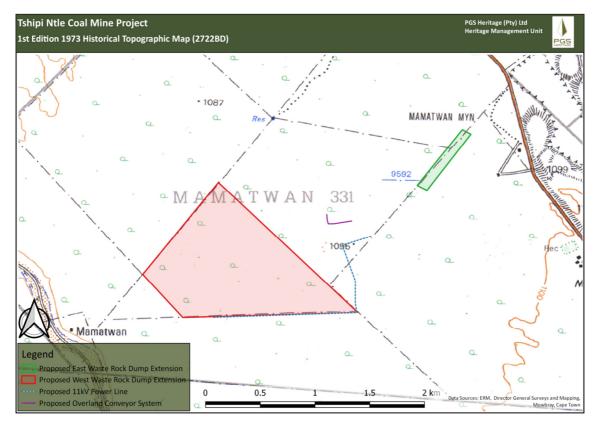


Figure 10 – 1st Edition 1973 Historical Topographic Map (2722BD)

3.5 Aspects of the area's history as revealed by the archival/desktop study

3.5.1 Settlement during the Later Stone Age

A number of Stone Age sites are known for the area surrounding Kuruman as well as along the Kuruman River (Humphreys & Thackeray, 1983; Beaumont & Morris, 1990; Parsons, 2003). Some of these sites contain rock engravings as well, such as Nchwaneng and Tsineng (Beaumont & Morris, 1990; Morris, 1988, 2002, 2003).

As the wider landscape became increasingly inhabited, the San were forced to move further west and northwest to remain in the vicinity of wild game (Snyman, 1992).

3.5.2 Early Black Settlement during the Late Iron Age and Historic Period

The Tlharo seems to have been the first Tswana group to enter the Kuruman area. They originated from the Hurutshe group further to the north-east, and after splitting from this group during the end of the 17th century, moved in a southern direction down the Molopo River. Their early settlements included Khuis, Madibeng, Heuningvlei, Langeberg and Tsineng (Snyman, 1992). As mentioned earlier, the town of Tsineng (Tsenin) is located in the general vicinity of the present study area.



Figure 11 - "Tlharo of the Kalahari Desert" A sketch that appeared in Dr. Andrew Smith's travel journal (Lye, 1975:171).

The second important Tswana group from the wider area is the Tlhaping. They originated from the Rolong group and during the mid-1700s moved southward along the Harts and Vaal Rivers to the vicinity of Campbell, from where they travelled westwards into the area falling between Tsantsabane and Majeng on the edge of the Kalahari Desert. The Tlhaping established a capital on a perennial river known as Nokaneng. Their ruler during this time was King Maswe. Although the exact locality of Nokaneng is not known, one possibility is that the present non-perennial river Ga-Mogara used to be the Nokaneng River. This possibility was supported by the missionary John Campbell, who in 1820 referred to the Ga-Mogara River as the Nokaneng (Campbell, 1922: Vol II:125; Snyman, 1992). Interestingly, Robert Moffat indicated Nokaneng to have been situated to the east of the Langeberg, but see also map accompanying Campbell (1922:Vol. II). This said, it is important to note that Breutz (1992) stresses the point that the actual capital Nokaneng was in fact located in the direct vicinity of Postmasburg.

During the reign of Molehabangwe, who had succeeded his father Maswe in 1775, a confederation was formed which consisted of a stratified society comprised of the Tlhaping, Rolong, Tlharo, Kgalagadi and San groups. While the Tlhaping was seen as the ruler class, the Kgalagadi and San were viewed as vassals (Snyman, 1992).

The Tlhaping conducted extensive trading activities with the Korana to the south and the Tswana to the north. During 1770 some of the Korana groups crossed the Orange River and came to the land of the Tlhaping. Although the initial contact was peaceful, conflict soon erupted. The betterarmed Korana managed to force the Tlhaping out of the area in approximately 1790. This move was further augmented by the fact that the Nokaneng River had dried up. Campbell (1922: Vol.

II:125) on his visit in 1820 also remarked that both the Nokaneng and Kuruman Rivers then had dried up, but that deep wells dug into the river beds supplied water. The Thaping first moved to Kathu and then to Ga-Mopedi on the Kuruman River. The Thaping eventually established themselves at Dithakong on the Moshaweng River (Snyman, 1992).

3.5.3 European Explorers and Visitors

Two of the more well-known early European explorers to these areas were Dr. Hinrich Lichtenstein in 1805 and Dr. Andrew Smith during 1835.



Figure 12 – "Tlhaping women cultivating gardens and singing" One of the sketches appearing in Dr. Andrew Smith's journal (Lye, 1975:171).

3.5.4 The Journey of Lichtenstein (1805)

After crossing the Orange River in the vicinity of present-day Prieska, Lichtenstein's party visited present-day Danielskuil, and by June 1805 they were at Blinkklip (Postmasburg), a well-known source for obtaining specular haematite. Archaeological investigations at Blinkklipkop (also known as Nauga) established a date of AD 800 for the utilization of this particular rich source (Thackeray, et al 1983; Beaumont & Morris, 1990). From here they travelled further north and reached the Kuruman River where they met Tswana-speaking people. They followed the river downstream for three days, after which they followed a tributary to reach Lattakoe. From here they turned south and reached the Orange River on 11 July 1805.

While on their way to the Kuruman River (and to the south thereof), Lichtenstein and his fellow travellers visited a small settlement consisting of "...about thirty flat spherical huts." Although the people who stayed here were herdsmen who looked after the cattle of richer people living on the Kuruman River, they indicated that San (Bushmen) were also present in the area.

Lichtenstein's party subsequently travelled further north to visit the capital of King Mulihawang located on a plain in the vicinity of the Kuruman River. He described the town as consisting of six

Tshipi Borwa Mine Waste Rock Dump Extension 4 September 2018 hundred houses with 5 000 inhabitants. The individual dwellings were described as follows: "The houses were all of a circular form, with the roof running up to a point; the roof rests on a circle of poles, which are united together below by thin walls of loam; above, for a little way below the roof, they are left open to admit light and air." (Lichtenstein, 1930:373). Lichtenstein also indicated that hedges were used as cattle enclosures.

3.5.5 Andrew Smith's journey (1835)

Dr. Andrew Smith's expedition into the interior of Southern Africa can be seen as one of the highlights of the era of exploration and travel into these regions of Africa. After some travelling, which included a visit to Mosjesj, Smith's party crossed over the Vaal River and after reaching this river's confluence with the Harts, followed it to Boetsap and subsequently reached Kuruman (Bergh, 1999).

Smith met Robert Moffat at Kuruman, and during this time made a journey all along the Kuruman River to Tsineng from where he travelled south to the Langeberg. Returning to Tsineng, Smith travelled north to Heuningvlei before returning back to Kuruman (Bergh, 1999).

For the aims of the present study, it is especially Smith's journey from Tsineng to the Langeberg and back which is most interesting. The route followed by Smith seems to have been the Ga-Mogara River, and as such his route crossed over portions of the present study area.

In the vicinity of Tsineng Smith found a number of springs which the local people called Malichana. He observed a small group of Tswanas (Bituanas) as well as a Griqua family staying near the springs, and indicated that the Tswana group conducted agricultural activities in gardens laid out near the springs.

From Tsineng Smith's party travelled all along the bank of the Kuruman River, presumably to the confluence of the Ga-Mogara River. On this stretch of the journey Smith observed "…a number of almost naked natives in the distance carrying ostrich shells and something resembling leather sacks upon their shoulders…" (Lye, 1975:181). These people were on their way to a water hole, which had been excavated some seven meters deep. Anyone wishing to obtain water had to climb down the hole making use of footholds along the sides.

3.5.6 British Protectorate

On 23 March 1885 Britain declared a Protectorate over Bechuanaland and the Kalahari. On 30 September 1885 the Protectorate was divided into two parts. The area north of the Molopo River remained the Bechuanaland Protectorate and up to 1895 was administered from Vryburg, after which the capital was moved to Mafeking. The area south of the Molopo became the Crown Colony of British Bechuanaland with its capital at Vryburg (Tlou & Campbell, 1997). This area included the present study area as well as Kuruman.

In accordance to Act 31 of 1895 the area south of the Molopo River, namely British Bechuanaland, was included in the Cape Colony. This took place during November 1895 (Smit, 1966).

3.5.7 Situation at the beginning of the 19th century

When Reverend Robert Moffat first arrived in the Kuruman area in 1819 he found the Tlhaping settled at Maropin in the Kuruman Valley under their ruler Mothibi. They subsequently moved upstream to the vicinity of present-day Kuruman. During the same time Moffat found the BaTlharo established at Tsening.

In a document written by the Superintendent of Natives on 3 November 1921, it is indicated that before the farms to the west of the Lower Kuruman Native Reserve were surveyed and ceded to different white farmers, the black people of the area "...had the run of the whole country to the Moshewing River on the one side and the Gamagara River on the other..." and grazed their livestock and conducted agricultural activities over these vast tracts of land. In an associated petition document drawn up by the Thlaro people of Bathlaros, they indicated that their agricultural lands and cattle posts used to stretch in a westward direction all the way to the "Dibeng" River, which appears to be the present-day Ga-Mogara River (NTS, 7752, 22/335).

3.5.8 Lower Kuruman Native Reserve

On 4 May 1895 the Lower Kuruman Native Reserves well as a number of other so-called native reserves were established by virtue of Bechuanaland Proclamation No. 220 of 1895. These reserves were demarcated as part of a commission which investigated land claims and land settlement in British Bechuanaland. A subsequent report titled "Report of the Commissioners appointed to determine land claims and to the effect of a land settlement in British Bechuanaland" and published in 1896, contained all the findings of the commission (Breutz, 1963).

At the time of its establishment, the Lower Kuruman Native Reserve had a population of 5425, and being 225 square miles in extent, had a population density of 26.5 acres per individual. With time, the population density increased. Livestock numbers also increased drastically. As a result of these pressures the size of the reserve was subsequently extended.

During negotiations and discussions on such an expansion of the reserve, it was indicated that a number of black people were residing outside the boundaries of the reserve. In a police report dated 22 January 1908 a list is provided of all the people, white and black, residing "...on the banks of the Kuruman River north of the surveyed farms in the Sishen Valley." This document provides an indication of human habitation in the direct vicinity of the study area during the early 1900s. One interesting observation to be made from the document is that some of the persons who acted as borehole watchmen were black. For example, Hans Gaboerkwe had been living at Dibiachomo since 1899 and was tasked with keeping the well open (NTS, 7752, 22/335).

Tshipi Borwa Mine Waste Rock Dump Extension

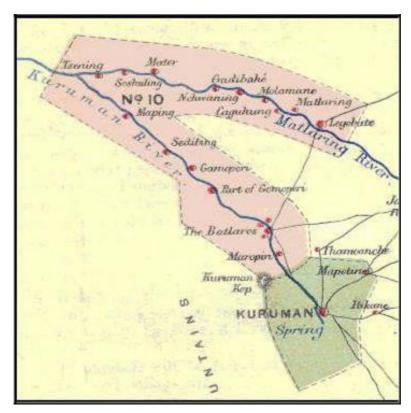


Figure 13 - Map showing the original demarcation of the Lower Kuruman Native Reserve

3.5.9 The Langeberg Rebellion

During 1897 conflict broke out between the authorities and a Thlaping leader from Taung, Galeshewe. The conflict arose after some of Galeshewe's cattle that were infected by Rinderpest had to be destroyed. After killing an officer, Galishewe fled to the Thlaro leader, Toto, of the Langeberg. Subsequently, a full-scale rebellion broke out that was eventually suppressed (Breutz, 1963).




Figure 14 - Photograph of Galeshewe (National Archives, TAB, 36277).

Although most of the activities associated with the rebellion took place away from the study area and surrounding region, it is evident from the historical records documenting the rebellion that some activities did take place in the vicinity. On 13 June 1897, for example, a battle took place between Inspector Berrangé's Cape Police and a large force under Galishewe at Tsineng (Dalgerty, 1898).

Another incident which took place in the area was the killing of J.P. and Edward Drotskie in the vicinity of Boeredraai (Snyman, 1992). It can be expected that the movement of military units must have taken place a number of times in the area as well. From the British records, for example, it is known that military patrols traversed the area between Kuruman and Tsineng, as well as along the Ga-Mogara River. Furthermore, on 20 June 1897 a large force of "rebel reinforcements" were observed between Upper and Lower Dikgathlong on their way to the Langeberg.

3.6 Conclusions

Due to the nature of cultural remains, with the majority of artefacts occurring below the surface, a controlled-exclusive surface survey was conducted on foot over a period of one day by an archaeologist and a field technician from PGS. The fieldwork was conducted on the 14th May 2018. The track logs (in orange) for the survey are indicated on the map below (**Figure 15**).



Figure 15 – Track log recordings from site visit (14 May 2018)

During the fieldwork component, the proposed Tshipi Borwa Waste Rock Dump Extension project was assessed. No heritage resources were found.

As of 21 May 2018, the proposed layout had been amended to include an overland conveyer system to the proposed development, being represented by the area overlain with the yellow line (**Figure 15**). Even though this particular area was not surveyed as a result, this structure will be built over land that has already been developed and therefore possess no risk to heritage resources.

Other HIAs from this particular area, including our own have not uncovered any heritage remains. It should be noted however that even though the likelihood of the occurrence of any heritage remains in the proximate surrounds is minimal, any development that may take place on these un-surveyed portions should be done with extreme caution. Should any heritage remains be uncovered during the development process, construction must halt immediately and a professional archaeologist must be contacted with immediate effect.

4 PALAEONTOLOGY



Figure 16 – Palaeontological sensitivity of area on which the study area lays. Key found below in Table 2

Table 2 - Key descriptions of SAHRIS palaeontological sensitivity map

Colour	Sensitivity	Required Action
RED	VERY HIGH	field assessment and protocol for finds is required
ORANGE/YELLOW	HIGH	desktop study is required and based on the outcome of the desktop study, a field assessment is likely
GREEN	MODERATE	desktop study is required
BLUE	LOW	no palaeontological studies are required however a protocol for finds is required
GREY	INSIGNIFICANT/ZERO	no palaeontological studies are required
WHITE/CLEAR	UNKNOWN	these areas will require a minimum of a desktop study. As more information comes to light, SAHRA will continue to populate the map.

According to the palaeontological sensitivity map accessed via the SAHRIS service, it is clear that the study area falls within a 'MODERATE' rated sensitivity zone and therefore a Palaeontological Desktop Study would have been required (**Figure 16**). However, previous palaeontological impact reports from the area have shown that the site is completely underlain by the Late Caenozoic Kalahari Formation (Cretaceous to Tertiary). No literature record could be found of fossils from the Kalahari Formation close to Hotazel. Palaeontological evidence is restricted to a

few pseudo-bone structures that are preserved in the limestone (Kudumane EIA 2010). No proof of any fossil material was collected from the rest of the Kalahari Formation (Banzai Environmental 2017).

Thus, in Palaeontological terms the impact significance is rated as low. The proposed development is thus unlikely to pose a substantial threat to local fossil heritage. However, should fossil remains be discovered during any phase of construction, either on the surface or exposed by fresh excavations, the ECO responsible for these developments should be alerted immediately. Such discoveries ought to be protected (preferably *in situ*) and the ECO should alert SAHRA (South African Heritage Research Agency) so that appropriate mitigation (*e.g.* recording, sampling or collection) can be taken by a professional paleontologist (Banzai Environmental 2017).

5 IMPACT ASSESSMENT

The impact assessment rating is based on the rating scale as contained in Appendix B and C.

The study has identified that the proposed project activities will have no impact on heritage resources. The baseline impacts are considered to be low for heritage resources, and additional project impacts (if no mitigation measures are implement) will increase the significance of the existing baseline impacts, the cumulative unmitigated impact will probably be of a Low negative significance. The impact is going to happen and will be of short term in nature. The impact risk class is thus Very Low.

6 CONCLUSIONS AND RECOMMENDATIONS

Heritage resources are unique and non-renewable and as such any impact on such resources must be seen as significant. This report focusses expressly on the new proposed infrastructure, other management measures as listed and required in other HIA's conducted in the area must still be implemented for other heritage features identified in the larger mining area.

6.1 Archaeology

Previous studies conducted in the larger Hotazel area has shown that the archaeological record is temporally confined to the Middle and Later Stone Age, while spatially distribution of such sites is concentrated around the riverine edges due to the harsh climate of the area. This was confirmed by the absence of heritage resources within the study area of the Tshipi Borwa Waste Rock Dump Extension footprints.

Tshipi Borwa Mine Waste Rock Dump Extension

6.2 Palaeontology

In Palaeontological terms the impact significance is rated as low. The proposed development is thus unlikely to pose a substantial threat to local fossil heritage. However, should fossil remains be discovered during any phase of construction, either on the surface or exposed by fresh excavations, the ECO responsible for these developments should be alerted immediately. Such discoveries ought to be protected (preferably in situ) and the ECO should alert SAHRA (South African Heritage Research Agency) so that appropriate mitigation (e.g. recording, sampling or collection) can be taken by a professional palaeontologist.

6.3 General

In the event that heritage resources are discovered during site clearance, construction activities must stop and a qualified archaeologist appointed to evaluate and make recommendations on mitigation measures.

The overall impact of the development on heritage resources is seen as acceptably low and impacts can be mitigated to acceptable levels.

7 REFERENCES

- ARBOUSSET, T. & DAUMAS, F. 1968. *Narrative of an exploratory tour to the Cape of Good Hope.* Facsimile reprint. Cape Town: Struik.
- BANZAI ENVIRONMENTAL. 2017. Palaeontological Desktop Assessment for the Proposed Changes to Operations at the UMK Mine near Hotazel, in the John Toala Gaetsewe District Municipality in the Northern Cape Province.
- BEAUMONT, P. & MORRIS, D. 1990. Guide to archaeological sites in the northern Cape.
- BECKER, E. 2013. Phase 1 heritage Impact Assessment Hotazel to Kimberley and De Aar to Port of Nggura. *Hatch*.
- BERGH, J.S., 1999: *Geskiedenisatlas van Suid-Afrika: Die vier noordelike provinsies.* J.L. van Schaik Uitgewers, Pretoria.
- BREUTZ, P.L., 1963: *The Tribes of the Districts of Kuruman and Postmasburg*. Department of Bantu Administration and Development, Pretoria.
- BROOKS, A.S. 1984. San land-use patterns, past and present: implications for southern African prehistory. In Hall, M., Avery, G., Avery, D.M., Wilson, M.L. & Humphreys, A.J.B. (eds) *Frontiers: Southern African Archaeology Today.* Oxford: BAR International Series 207, pp 40-52.
- BURCHELL, W.1967 [1822-24]. *Travels in the interior of southern Africa*. Vol 2. Cape Town: Struik.
- CAMPBELL, J. 1822. *Travels in South Africa.* Volume I and II. London: Francis Westley. Facsimile reprint 2004. Elibron Classics Series.

- DALGERTY, E.H., 1898: Bechuanaland Rebellion 1897. W.A. Richards & Sons, Cape Town.
- DE JONG, R. 2010. HIA Proposed Land Use Change to Provide for the Extension of the Town of Hotazel Phase III. *Cultmatrix CC*.
- DREYER, C. 2014. First Phase Archaeological & Heritage Assessment of the Proposed Vaal-Gamagara Water Pipeline project, Northern Cape: Hotazel Alternative Water Pipeline.
- FOURIE, W. & VAN DER WALT, J. 2005. Hotazel Manganese Mines: Wessels Mine on Section of the Farms Wessels 227, Dibiaghomo 226 and Dikgathlong 268 Mamatwan Mine on Section of the Farms Goold 329 and Mamatwan 331, Heritage Assessment. *Matakoma Heritage Consultants (Pty) Ltd.*
- FOURIE, W. 2013. Lehating Heritage Impact Assessment Proposed Lehating Mining (Pty) Ltd underground manganese mine on Portions 1 of the Farm Lehating 714 and Portion 2 of the farm Wessels 227, approximately 20km northwest of Hotazel, Northern Cape Province. PGS Heritage and Grave Relocation Consultants.
- FOURIE, W. 2015. Mokala Re-alignment of the R380 and a Portion of the Ga-mogara River on a Portion of the Farm kipling 271, Near Hotazel in the Northern Cape, *PGS heritage and Grave Relocation Consultants*.
- GROENEWALD, G., 2014. Palaeontological Impact Assessment for a Manganese mine. Kudumane Manganese Resources (Pty) Ltd.
- HUMPHREYS, A.J.B. & THACKERAY, A.I. 1983. *Ghaap and Gariep: Later Stone Age studies in the northern Cape*. South African Archaeological Society Monograph Series 2. Cape Town.
- KIBERD, PHILLIP. 2001. Bundu Farm. A Middle and Later Stone Age Pan Site, Northern Cape, South Africa. Preliminary results of fieldwork 1998- 2000. *Nyame Akuma*, No 55, June 2001
- Kimberley: McGregor Museum.
- KLEIN, R.G. 1984. Southern African Prehistory and Paleoenvironments. A.A. Balkema.
- KRUGER, N. 2015. Archaeological Impact Assessment (AIA) for the Proposed East 132 Kv Double Circuit Power Line Connection for the East Solar Park to the Eskom Hotazel or UMTU Substances Development, Joe Morolong Local Municipality, John Taolo Gaetsewe District Municipality, Northern Cape Province. *Exigo3 Sustainability*.
- LICHTENSTEIN, H., 1815: Travels in Southern Africa. British and Foreign Public Library, London.
- LYE, W.F., 1975: Andrew Smith's Journal of his expedition into the interior of South Africa / 1834-36. A.A. Balkema, Cape Town.
- MACRAE, C. 1999. Life etched in stone. Fossils of South Africa. 305 pp. The Geological Society of South Africa, Johannesburg.
- MATAKOMA HERITAGE CONSULTANTS. 2006. Kalahari Manganese Mines, Heritage Assessment, on Umtu 281, Olive Pan 282, Gama 283
- MORRIS, D. 1988. Engraved in place and time: a review of variability in the rock art of the Northern Cape and Karoo. *South African Archaeological Bulletin* 43:109-121.

Tshipi Borwa Mine Waste Rock Dump Extension

- MORRIS, D. 2002. Driekopseiland and 'the rain's magic power': history and landscape in a new interpretation of a Northern Cape rock engraving site. Unpublished Masters dissertation, University of the Western Cape, Cape Town.
- MORRIS, D. 2003. Rock art as source and resource: research and responsibility towards education, heritage and tourism. South African Historical Journal 49:193-206.
- MORRIS, D. 2008. Archaeological and Heritage Phase 1, Impact Assessment for proposed upgrading of Sishen Mine Diesel Depot Storage Capacity at Kathu, Northern Cape. Kimberley: McGregor Museum.
- PARSONS, I. 2003. Lithic expressions of Later Stone Age lifeways in the Northern Cape. South African Archaeological Bulletin 58:33-37.
- PELSER, A. 2012. A report on a Heritage Impact Assessment (AIA) for the proposed photo-voltaic solar power generation plant on the Farm Adams 328 near Hotazel in the Northern Cape. *Archaetnos CC*.
- PISTORIUS, J.C.C. 2008. A Phase I Heritage Impact Assessment (HIA) Study for a Proposed New Power Line for the United Manganese of Kalahari (UMK) Mine near Hotazel in the Northern Cape Province of South Africa.
- ROSSOUW, L. 2015. Phase 1 HIA of two proposed new power lines at Witloop and Vlermuislaagte, Hotazel, NC. *Palaeo Field Services*.
- SAMANGAN, 1977: Kalahari Wealth: The story of manganese. Purnell & Sons Pty. Ltd., Cape Town.
- SMIT, A.P., 1966: *Wateroog in die Dorsland: Ned. Geref. Kerk Kuruman 1916-1966*. Kerkraad van die Gemeente Kuruman, Kuruman.
- SNYMAN, P.H.R., 1992: Kuruman 1800-1990, PhD Thesis, University of South Africa.
- TANKARD, A.J., JACKSON, M.P.A., ERIKSSON, K.A., HOBDAY, D.K., HUNTER, D.R. &MINTER, W.E.L. 1982. Crustal evolution of southern Africa 3.8 billion years of earth history, xv+ 523pp. Springer Verlag, New York.
- THACKERAY, A.I., THACKERAY, J.F. & BEAUMONT, P.B. 1983. Excavations at the Blinkklipkop specularite mine near Postmasburg, northern Cape. *South African Archaeological Bulletin* 38:17-25.
- TLOU, T. AND A. CAMPBELL, 1997: History of Botswana. Macmillan, Gaborone.
- Unpublished MSc Thesis, UOFS.
- VAN DER MERWE, P.J., 1949: Pioniers van die Dorsland, Nasionale Pers, Kaapstad.
- VAN DER MERWE, S. J. 1997. Basin Analysis of the Kalahari Manganese Basin.
- VAN RYNEVELD, K. 2012. The Black Rock Powerline Project, Black Rock near Hotazel in the Northern Cape, South Africa.
- VAN SCHALKWYK, J. 2016. Cultural Heritage Impact Assessment Report for the Development of the Proposed Lehating 132Kv Power Line and Substation, North West of Hotazel, Northern Cape Province.

Archival Records

MNW, 916, MM444/28 MNW, 986, MM1661/29 MNW, 377, MM1604/17 NTS, 7752, 22/335

Appendix A

Legislative Requirements – Terminology and Assessment Criteria

The identification, evaluation and assessment of any cultural heritage site, artefact or find in the South African context is required and governed by the following legislation -

- i. NEMA;
- ii. National Heritage Resources Act (NHRA) Act 25 of 1999; and
- iii. Minerals and Petroleum Resources Development Act (MPRDA) Act 28 of 2002.

The following sections in each Act refer directly to the identification, evaluation and assessment of cultural heritage resources.

- i. GNR 982 of 2014 (Government Gazette 38282) promulgated under the NEMA:
 - a) Basic Assessment Report (BAR) Regulations 19 and 23
 - b) Environmental Scoping Report (ESR) Regulation 21
 - c) Environmental Impacts Report (EIR) Regulation 23
 - d) EMPr Regulations 19 and 23
- ii. NHRA:
 - a) Protection of Heritage Resources Sections 34 to 36; and
 - b) Heritage Resources Management Section 38
- iii. MPRDA Regulations of 2014:
 - a) Environmental reports to be compiled for application of mining right Regulation 48.

The NHRA stipulates that cultural heritage resources may not be disturbed without authorization from the relevant heritage authority. Section 34 (1) of the NHRA states that, "no person may alter or demolish any structure or part of a structure which is older than 60 years without a permit issued by the relevant provincial heritage resources authority...". The NEMA (Act No 107 of 1998) states that an integrated EMP should, (23 -2 (b)) "...identify, predict and evaluate the actual and potential impact on the environment, socio-economic conditions and cultural heritage". In accordance with legislative requirements and EIA rating criteria, the regulations of the South African Heritage Resources Agency (SAHRA) and the Association of Southern African Professional Archaeologists (ASAPA) have also been incorporated to ensure that a comprehensive legally compatible HIA report is compiled.

Appendix B

Heritage Assessment Methodology

The applicable maps, tables and figures are included, as stipulated in the NHRA (Act No 25 of 1999) and NEMA (Act No 107 of 1998). The HIA process consisted of three steps;

Step I – Literature Review - The background information to the field survey relies greatly on the Heritage Background Research.

Step II – Physical Survey - A physical survey was conducted predominantly by foot within the proposed areas by two qualified archaeologists, which aimed at locating and documenting sites falling within and adjacent to the proposed development footprint.

Step III – The final step involved the recording and documentation of relevant archaeological resources, the assessment of resources in terms of the HIA criteria and report writing, as well as mapping and constructive recommendations.

The significance of identified heritage sites are based on four main criteria -

- Site integrity (i.e. primary vs. secondary context),
- Amount of deposit, range of features (e.g., stonewalling, stone tools and enclosures),
- Density of scatter (dispersed scatter)
 - o Low <10/50m2
 - o Medium 10-50/50m2
 - o High >50/50m2
- · Uniqueness; and
- · Potential to answer present research questions.

Management actions and recommended mitigation, which will result in a reduction in the impact on the sites, will be expressed as follows -

- A No further action necessary;
- B Mapping of the site and controlled sampling required;
- C No-go or relocate development activity position;
- D Preserve site, or extensive data collection and mapping of the site; and
- E Preserve site.

Impacts on these sites by the development will be evaluated as follows -

Site Significance

Site significance classification standards prescribed by the SAHRA (2006) and approved by the ASAPA for the Southern African Development Community (SADC) region, were used for the purpose of this report (**Table 3**).

Table 3 - Site significance classification standards as prescribed by SAHRA.

FIELD RATING	GRADE	SIGNIFICANCE	RECOMMENDED MITIGATION		
National Significance (NS)	Grade 1		Conservation; National Site nomination		
Provincial Significance (PS)	Grade 2		Conservation; Provincial Site nomination		
Local Significance (LS)	Grade 3A	High Significance	Conservation; Mitigation not advised		
Local Significance (LS)	Grade 3B	High Significance	Mitigation (Part of site should be retained)		
Generally Protected A (GP.A)		High / Medium Significance	Mitigation before destruction		
Generally Protected B (GP.B)		Medium Significance	Recording before destruction		
Generally Protected C (GP.A)		Low Significance	Destruction		

Appendix C

The Significance Rating Scales for the Proposed Prospecting Activities on Heritage Resources

The impact significance rating process serves two purposes: firstly, it helps to highlight the critical impacts requiring consideration in the management and approval process; secondly, it shows the primary impact characteristics, as defined above, used to evaluate impact significance.

The impact significance rating system is presented in **the table below** and involves three parts:

Part A: Define impact consequence using the three primary impact characteristics of magnitude, spatial scale/ population and duration;

Part B: Use the matrix to determine a rating for impact consequence based on the definitions identified in Part A; and

Part C: Use the matrix to determine the impact significance rating, which is a function of the impact consequence rating (from **Part B**) and the probability of occurrence.

PART A: DEFINING CONSEQUENCE IN TERMS OF MAGNITUDE, DURATION AND SPATIAL SCALE Use these definitions to define the consequence in Part B					
Impact characteristics	Definition	Criteria			
	Major -	Substantial deterioration or harm to receptors; receiving environment has an inherent value to stakeholders; receptors of impact are of conservation importance; or identified threshold often exceeded			
	Moderate -	Moderate/measurable deterioration or harm to receptors; receiving environment moderately sensitive; or identified threshold occasionally exceeded			
MAGNITUDE	Minor -	Minor deterioration (nuisance or minor deterioration) or harm to receptors; change to receiving environment not measurable; or identified threshold never exceeded			
	Minor +	Minor improvement; change not measurable; or threshold never exceeded			
	Moderate +	Moderate improvement; within or better than the threshold; or no observed reaction			
	Major +	Substantial improvement; within or better than the threshold; or favourable publicity			
	Site or local	Site specific or confined to the immediate project area			
SPATIAL SCALE OR POPULATION	Regional	May be defined in various ways, e.g. cadastral, catchment, topographic			
	National/ International	Nationally or beyond			
	Short term	Up to 18 months.			
DURATION	Medium term	18 months to 5 years			
	Long term	Longer than 5 years			

PART B: DETERMINING CONSEQUENCE RATING Rate consequence based on definition of magnitude, spatial extent and duration							
SPATIAL SCALE/ POPULATION							
		Site Local	or	Regional	National/ internationa		
MAGNITUDE							
		Long term	Medium	1	Medium	High	
Minor	DURATION	Medium te	rm Low		Low	Medium	
		Short term	Low		Low	Medium	
		Long term	Medium	1	High	High	
Moderate	DURATION	Medium te	rm Medium	1	Medium	High	
		Short term	Low		Medium	Medium	
		Long term	High		High	High	
Major	DURATION	Medium te	rm Medium	1	Medium	High	
		Short term		1	Medium	High	
PART C: DETERMINING SIGNIFICANCE RATING Rate significance based on consequence and probability							
			CONSEQUENCE				
					Medium	High	
Definite			Medium	1	Medium	High	
PROBABILITY (d	exposure	Possible	Low		Medium	High	
to impacts)		Unlikely	Low		Low	Medium	

Appendix D

Project team CV's

WOUTER FOURIE

Professional Heritage Specialist and Professional Archaeologist and Director PGS Heritage

Summary of Experience

Specialised expertise in Archaeological Mitigation and excavations, Cultural Resource Management and Heritage Impact Assessment Management, Archaeology, Anthropology, Applicable survey methods, Fieldwork and project management, Geographic Information Systems, including inter alia -

Involvement in various grave relocation projects (some of which relocated up to 1000 graves) and grave "rescue" excavations in the various provinces of South Africa

Involvement with various Heritage Impact Assessments, within South Africa, including -

- Archaeological Walkdowns for various projects
- Phase 2 Heritage Impact Assessments and EMPs for various projects
- Heritage Impact Assessments for various projects
 - Iron Age Mitigation Work for various projects, including archaeological excavations and monitoring
 - Involvement with various Heritage Impact Assessments, outside South Africa, including -
- Archaeological Studies in Democratic Republic of Congo
- Heritage Impact Assessments in Mozambique, Botswana and DRC
- Grave Relocation project in DRC

Key Qualifications

BA [Hons] (Cum laude) - Archaeology and Geography - 1997

BA - Archaeology, Geography and Anthropology - 1996

Professional Archaeologist - Association of Southern African Professional Archaeologists (ASAPA) - Professional Member

Accredited Professional Heritage Specialist - Association of Professional Heritage Practitioners (APHP)

CRM Accreditation (ASAPA) -

- Principal Investigator Grave Relocations
- Field Director Iron Age
- Field Supervisor Colonial Period and Stone Age
- Accredited with Amafa KZN

Key Work Experience

2003- current - Director - Professional Grave Solutions (Pty) Ltd

2007 - 2008 - Project Manager - Matakoma-ARM, Heritage Contracts Unit, University of the Witwatersrand

2005-2007 - Director - Matakoma Heritage Consultants (Pty) Ltd

2000-2004 - CEO- Matakoma Consultants

1998-2000 - Environmental Coordinator - Randfontein Estates Limited. Randfontein, Gauteng

1997-1998 - Environmental Officer - Department of Minerals and Energy. Johannesburg, Gauteng

Worked on various heritage projects in the SADC region including, Botswana, Mozambique and the Democratic Republic of the Congo

Tshipi Borwa Mine Waste Rock Dump Extension

ILAN SMEYATSKY

Professional Archaeologist

Personal Details

– **Name:** Ilan

Surname: SmeyatskyIdentity Number: 9109275072080

Date of Birth: 27-09-1991Citizenship: South African

Gender: Male
 Marital Status: Single
 Languages Spoken: English

Education History

2010-2013: BSc Bachelors Degree

University of the Witwatersrand, Johannesburg, South Africa

- Archaeology
- Psychology
- Statistics
- Research Design and Analysis
- 67% Pass (2:1 Qualification)

2014: BSc (Hons) in Archaeology

AWARDS:

- Received the 2014 Center of Excellence in Palaeoscience award Bursary to the value of ZAR 30000 ≈ \$2500
- Received the Post-Graduate Merit Award in 2015 for academic merit for my Honours academic results - Bursary to the value of ZAR 25000 ≈ \$1800

University of the Witwatersrand, Johannesburg, South Africa

- Archaeology
- Excavation techniques
- Theory
- 69% Pass (2:1 Qualification)
- **Distinction** received for thesis entitled: "Stylistic variation in Later Stone Age tanged arrowheads: a pilot study using geometric morphometrics"

2015-2017: MSc by Research (Archaeology)

University of the Witwatersrand, Johannesburg, South Africa

- Archaeology
- Statistical analysis
- GIS (Geographic Information Systems)
- Thesis entitled: "Discerning and explaining shape variations in Later Stone Age tanged arrowheads, South Africa"

Aug 2016 -

Jan 2017: Semester of Archaeology Masters

AWARD: Received the 2016 AESOP+ full Masters scholarship to study at Uppsala University, Uppsala, Sweden – **Scholarship to the value of ZAR 160,000** ≈ \$11,000 Uppsala University, Uppsala, Sweden

- Archaeological theory
- GIS (Geographic Information Systems)
- Invitational research

Employment History

Part time employment as a student:

- 2009-2013: Part-Time Electrician Apprentice: Assisting in home electrical repair jobs.
- 2014-2015: Lab Research Assistant: Analysing and classifying lithic artefacts, Data capturing, Mentoring trainee research assistants.

Experience in the field of archaeology:

- 2013-2015: Fieldwork/Excavator Responsibilities: Feature detection, excavation, sieving, sorting, analysis, soil sampling, field documentation, 'dumpy' operation, Total Station operation, DGPS operation, rock art tracing and photography, engraving tracing and photography.
 - South African excavations:
 - Early Stone Age excavation at Maropeng World Heritage Site in Gauteng
 (1 Week August 2015)
 - Pig cadaver exhumation as part of forensic experiment near Pretoria, Gauteng (1 Week – December 2014) - Praised for having the determination of returning for each subsequent excavation day as it was performed on a purely volunteer basis and the work conditions were particularly strenuous - Dr. Coen Nienaber

Tshipi Borwa Mine Waste Rock Dump Extension

- Iron Age excavation at Komati Gorge, Mpumalanga (1 Week August 2014) - Praised for being exceptionally "methodical and proficient" with my excavation techniques – Dr. Alex Schoeman
- Rock art fieldwork at Komati Gorge, Mpumalanga (1 Week August 2014)
- Underwater archaeology site mapping Komati Gorge, Mpumalanga (1 Week – August 2014)
- Early Stone Age excavation at Maropeng World Heritage Site in Gauteng
 (2 Weeks September 2013) Personally uncovered some of the only stone tools (~1.8 million years old) found during that digging season.
- 2016: Excavation Supervisor Responsibilities: Supervision of two junior excavators, site detection, decision of excavation grid placement, excavation, sieving, sorting, soil sampling, field documentation.
 - Historical (farm site) excavation at Graaff-Reinet, Eastern Cape, South Africa (2 Weeks)
 - Completed dig 1 week ahead of schedule aided by my efficient direction, drive and support to the excavators under my supervision.
- **2017 PRESENT:** Intern Archaeologist PGS Heritage: Heritage Impact assessments, background research, report writing, permit applications, collections management, stakeholder engagement and grave relocation.