

## DETAILS OF THE SPECIALIST, DECLARATION OF INTEREST AND UNDERTAKING UNDER OATH

	(For official use only)	
File Reference Number:		
NEAS Reference Number:	DEA/EIA/	
Date Received:		

Application for authorisation in terms of the National Environmental Management Act, Act No. 107 of 1998, as amended and the Environmental Impact Assessment (EIA) Regulations, 2014, as amended (the Regulations)

## PROJECT TITLE

Development of the Bokpoort II PV Solar Power Facilities on the farm Bokpoort, Groblerhoop region, Northern Cape Province

## Kindly note the following:

- 1. This form must always be used for applications that must be subjected to Basic Assessment or Scoping & Environmental Impact Reporting where this Department is the Competent Authority.
- This form is current as of 01 September 2018. It is the responsibility of the Applicant / Environmental Assessment
  Practitioner (EAP) to ascertain whether subsequent versions of the form have been published or produced by the
  Competent Authority. The latest available Departmental templates are available at
  https://www.environment.gov.za/documents/forms.
- 3. A copy of this form containing original signatures must be appended to all Draft and Final Reports submitted to the department for consideration.
- 4. All documentation delivered to the physical address contained in this form must be delivered during the official Departmental Officer Hours which is visible on the Departmental gate.
- All EIA related documents (includes application forms, reports or any EIA related submissions) that are faxed; emailed; delivered to Security or placed in the Departmental Tender Box will not be accepted, only hardcopy submissions are accepted.

### Departmental Details

### Postal address:

Department of Environmental Affairs

Attention: Chief Director: Integrated Environmental Authorisations

Private Bag X447

Pretoria 0001

## Physical address:

Department of Environmental Affairs

Attention: Chief Director: Integrated Environmental Authorisations

Environment House 473 Steve Biko Road

Arcadia

Queries must be directed to the Directorate: Coordination, Strategic Planning and Support at:

Email: EIAAdmin@environment.gov.za

## SPECIALIST INFORMATION

Specialist Company Name:	Heritage Consultant				
B-BBEE	Contribution level (indicate 1	4	Perce	ntage	
	to 8 or non-compliant)		Procu	rement nition	
Specialist name:	J A van Schalkwyk				
Specialist Qualifications:	D Litt et Phil				
Professional	Association of Southern Africa	n Profess	sional Archae	eologists, No. 164	
affiliation/registration:					
Physical address:	62 Coetzer Avenue, Monumer				
Postal address:	62 Coetzer Avenue, Monumer	nt Park, P	retoria		
Postal code:	0181		Cell:	076 790 6777	
Telephone:	012 347 7270		Fax:		
E-mail:	jvschalkwyk@mweb.co.za				

## 2. DECLARATION BY THE SPECIALIST

I, J A van Schalkwyk, declare that -

- I act as the independent specialist in this application;
- I will perform the work relating to the application in an objective manner, even if this results in views and findings that are not favourable to the applicant;
- I declare that there are no circumstances that may compromise my objectivity in performing such work;
- I have expertise in conducting the specialist report relevant to this application, including knowledge of the Act,
   Regulations and any guidelines that have relevance to the proposed activity;
- I will comply with the Act, Regulations and all other applicable legislation;
- . I have no, and will not engage in, conflicting interests in the undertaking of the activity;
- I undertake to disclose to the applicant and the competent authority all material information in my possession that
  reasonably has or may have the potential of influencing any decision to be taken with respect to the application by
  the competent authority; and the objectivity of any report, plan or document to be prepared by myself for
  submission to the competent authority;

submission to the competent authority;		
• all the particulars furnished by me in this form ar	re true and correct; and	
<ul> <li>I realise that a false declaration is an offence in the Act.</li> </ul>	terms of regulation 48 and is punishable in terms of section 24	IF of
Signature of the Specialist		
orginature of the openianst 1		
n/a		
Name of Company:		
19 February 2020		
Date	11	
	0.4	

# 3. UNDERTAKING UNDER OATH/ AFFIRMATION

Date

I, J A van Schalkwyk, swear under oath / affirm this application is true and correct.	that all the information submitted or to be subm	itted for the purposes of
Signature of the Specialist		
n/a		
Name of Company		
	SUID-AFRIKAANSE POLISIEDIENS	
19 February 2020	SAPS LYTTELTON	
Date TAPPARALST	2020 -02- 19 COMMUNITY SERVICES CENTRE	
Signature of the Commissioner of Oaths	SÖUTH AFRICAN POLICE SERVICE	
10		

## **Phase 1 Cultural Heritage Impact Assessment:**

THE PROPOSED BOKPOORT II PV SOLAR POWER FACILITIES ON THE FARM BOKPOORT 390 NEAR GROBLERSHOOP, !KHEIS LOCAL MUNICIPALITY, NORTHERN CAPE PROVINCE

## Prepared for:

Royal HaskoningDHV: Mr M Roods

• Address: P O Box 867, Gallo Manor, 2052, Gauteng, Tel: 087 352 1528; E-mail: Malcolm.Roods@rhdhv.com

## Prepared by:

J A van Schalkwyk (D Litt et Phil),

- Heritage Consultant: ASAPA Registration No.: 164 Principal Investigator: Iron Age, Colonial Period, Industrial Heritage.
- Postal Address: 62 Coetzer Avenue, Monument Park, 0181; Tel: 076 790 6777; E-mail: jvschalkwyk@mweb.co.za

**Report No:** 2020/JvS/001

Status: Final
Date: January 2020
Revision No: Date: -















### **Copy Right:**

This report is intended solely for the use of the individual or entity to whom it is addressed or to whom it was meant to be addressed. It is provided solely for the purposes set out in it and may not, in whole or in part, be used for any other purpose or by a third party, without the author's prior written consent.

### Specialist competency:

Johan A van Schalkwyk, D Litt et Phil, heritage consultant, has been working in the field of heritage management for more than 40 years. Originally based at the National Museum of Cultural History, Pretoria, he has actively done research in the fields of anthropology, archaeology, museology, tourism and impact assessment. This work was done in Limpopo Province, Gauteng, Mpumalanga, North West Province, Eastern Cape Province, Northern Cape Province, Botswana, Zimbabwe, Malawi, Lesotho and Swaziland. Based on this work, he has curated various exhibitions at different museums and has published more than 70 papers, most in scientifically accredited journals. During this period, he has done more than 2000 impact assessments (archaeological, anthropological, historical and social) for various government departments and developers. Projects include environmental management frameworks, roads, pipeline-, and power line developments, dams, mining, water purification works, historical landscapes, refuse dumps and urban developments.

J A van Schalkwyk Heritage Consultant January 2020















#### **SPECIALIST DECLARATION**

I, J A van Schalkwyk, as the appointed independent specialist, in terms of the 2014 EIA Regulations (as amended), hereby declare that I:

- I act as the independent specialist in this application;
- I perform the work relating to the application in an objective manner, even if this results in views and findings that are not favourable to the applicant;
- regard the information contained in this report as it relates to my specialist input/study to be true and correct, and do not have and will not have any financial interest in the undertaking of the activity, other than remuneration for work performed in terms of the NEMA, the Environmental Impact Assessment Regulations, 2014 (as amended) and any specific environmental management Δct.
- I declare that there are no circumstances that may compromise my objectivity in performing such work:
- I have expertise in conducting the specialist report relevant to this application, including knowledge
  of the Act, Regulations and any guidelines that have relevance to the proposed activity;
- I will comply with the Act, Regulations and all other applicable legislation;
- I have no, and will not engage in, conflicting interests in the undertaking of the activity;
- I have no vested interest in the proposed activity proceeding;
- I undertake to disclose to the applicant and the competent authority all material information in my
  possession that reasonably has or may have the potential of influencing any decision to be taken
  with respect to the application by the competent authority; and the objectivity of any report, plan
  or document to be prepared by myself for submission to the competent authority;
- I have ensured that information containing all relevant facts in respect of the specialist input/study was distributed or made available to interested and affected parties and the public and that participation by interested and affected parties was facilitated in such a manner that all interested and affected parties were provided with a reasonable opportunity to participate and to provide comments on the specialist input/study;
- I have ensured that the comments of all interested and affected parties on the specialist input/study were considered, recorded and submitted to the competent authority in respect of the application;
- all the particulars furnished by me in this specialist input/study are true and correct; and
- I realise that a false declaration is an offence in terms of regulation 48 and is punishable in terms of section 24F of the Act.

Signature of the specialist

Deha Veryle

J A van Schalkwyk January 2020

### **EXECUTIVE SUMMARY**

### **Phase 1 Cultural Heritage Impact Assessment:**

THE PROPOSED BOKPOORT II PV SOLAR POWER FACILITIES ON THE FARM BOKPOORT 390 NEAR GROBLERSHOOP, !KHEIS LOCAL MUNICIPALITY, NORTHERN CAPE PROVINCE

ACWA Power obtained 3 Environmental Authorisations in 2016 for 2 x 75MW PV facilities as well as a 150MW CSP facility. An EIA study was undertaken for the 75MW CSP plant in Bokpoort, Northern Cape and approved by Department of Environmental Affairs (DEA). In accordance with Section 38 of the National Heritage Resources Act, No. 25 of 1999, a heritage study (Dreyer 2015) was completed and submitted to SAHRA and was subsequently accepted by that authority.

However, ACWA Power Energy Africa (Pty) Ltd (formerly known as ACWA Power Africa Holdings) now proposes to, instead of the 150MW CSP facility, construct 8 x 200 MW PV plants in its place on the same footprint, which was assessed in 2016. Two PV Plants (Xhosa and Ndebele) have already been authorised but are undergoing another Basic Assessment (BA) study for the battery storage energy system (BESS) as well as the capacity increase from 75 to 200MW.

Royal HaskoningDHV (Pty) Ltd was contracted as independent environmental consultant to undertake the EIA process for the proposed construction of the 8 x 200 MW PV plants and the increased capacity and inclusion of BESS in the already authorised 2 PV projects.

In accordance with Section 38 of the NHRA, an independent heritage consultant was appointed by *Royal HaskoningDHV (Pty) Ltd* to conduct a cultural heritage assessment to determine if the construction of the PV plants and associated infrastructure would have an impact on any sites, features or objects of cultural heritage significance.

As the total area was previously surveyed by Dreyer (2015), the purpose of the current survey
was purely to verify his findings, as well as to assess the possible cumulative impact of the
development as this was not done previously.

This report describes the methodology used, the limitations encountered, the heritage features that were identified and the recommendations and mitigation measures proposed relevant to this. It should be noted that the implementation of the mitigation measures is subject to SAHRA/PHRA's approval.

The cultural landscape qualities of the region are made up of a pre-colonial element consisting of Stone Age and a much later colonial (farmer) component, which eventually gave rise to an urban component which manifest in a number of small towns and an intensive farming industry.

### **Identified sites**

Stone Age lithics dating to the MSA are found only as low-density surface scatters, which is confirmed by similar findings in the larger region by other researchers (Dreyer 2014, 2015; Morris 2014, 2018; van der Walt 2015; van Schalkwyk 2019). The density of artefacts is less than 1/50m<sup>2</sup>.

• The low density of the lithic scatters is, on archaeological grounds, viewed to be of low significance and require no further action.

### Impact assessment and proposed mitigation measures

Impact analysis of cultural heritage resources under threat of the proposed development, is based on the present understanding of the development:

 As no sites, features or objects of cultural significance are known to exist in the development area, there would be no impact as a result of the proposed development.

Heritage sites	Significance of impact	Mitigation measures			
	Bokpoort II Solar Power Plant: Construction Phase				
Without mitigation	n/a	n/a			
With mitigation	n/a	n/a			
Bokpoort II Solar Power Plant: Operation Phase					
Without mitigation	n/a	n/a			
With mitigation	n/a	n/a			

## Cumulative impact assessment

The cultural heritage profile of the larger region is very limited and consists of isolated findspots of Stone Age (MSA) tools, farmsteads and burial sites. Consequently, the cumulative impact of the proposed development is viewed to be **low** 

Site type	NHRA category	Field rating	Impact rating: Before/After mitigation
Archaeological sites/material	Section 35	Generally protected: Low significance –	Low (16)
		Grade IV-C	Low (16)
Burial sites and graves	Section 36	Generally protected: Low significance –	Low (16)
		Grade IV-A	Low (16)

### Legal requirements

The legal requirements related to heritage specifically are specified in Section 3 of this report. For this proposed project, the assessment has determined that no sites, features or objects of heritage significance occur in the study area. If heritage features are identified during construction, as stated in the management recommendation, these finds would have to be assessed by a specialist, after which a decision will be made regarding the application for relevant permits.

## Reasoned opinion as to whether the proposed activity should be authorised:

• From a heritage point of view, it is recommended that the proposed development be allowed to continue on acceptance of the proposed mitigation measures and the conditions proposed below.

# Conditions for inclusion in the environmental authorisation:

- The Palaeontological Sensitivity Map (SAHRIS) indicate that the study area has a moderate sensitivity of fossil remains to be found and therefore a desktop palaeontological required.
- Should archaeological sites or graves be exposed in other areas during construction work, it must immediately be reported to a heritage practitioner so that an investigation and evaluation of the finds can be made.

J A van Schalkwyk Heritage Consultant January 2020

# **TECHNICAL SUMMARY**

Project description	
Description	Development of 10 X 200MW Solar PV facilities
Project name	Bokpoort II Solar Power Plant (each individually identified as Afrikaans;
	Ndebele; Pedi; Sotho; Swati; Tsonga; Tswana; Venda; Xhosa; Zulu)

Applicant
ACWA Power Green Energy Africa (Pty) Ltd

Environmental assessors	
Mr M Roods	
Royal HaskoningDHV (Pty) Ltd	

Property details						
Province	Northe	rn Cape				
Magisterial district	Gordor	nia				
Local municipality	!Kheis					
Topo-cadastral map	2821DE	3, 2822CA				
Farm name	Bokpoo	ort				
Closest town	Groblershoop					
Coordinates	Corner points (approximate)					
	No Latitude Longitude No Latitude Longitude					
	1 -28.73309 22.00469 2 -28.71962 22.00451					
	3 -28.71952 21.98857 4 -28.71189 21.98206					
	5 -28.67546 22.02122 6 -28.69420 22.03567					

Development criteria in terms of Section 38(1) of the NHR Act	Yes/No
Construction of road, wall, power line, pipeline, canal or other linear form of development	Yes
or barrier exceeding 300m in length	
Construction of bridge or similar structure exceeding 50m in length	No
Development exceeding 5000 sq m	Yes
Development involving three or more existing erven or subdivisions	No
Development involving three or more erven or divisions that have been consolidated	No
within past five years	
Rezoning of site exceeding 10 000 sq m	No
Any other development category, public open space, squares, parks, recreation grounds	No

Land use	
Previous land use	Farming
Current land use	Farming

# TABLE OF CONTENTS

	Page
SPECIALIST DECLARATION	1
EXECUTIVE SUMMARY	II
TECHNICAL SUMMARY	۰۱
COMPLIANCE WITH APPENDIX 6 OF THE 2014 EIA REGULATIONS (AS AMENDED)	l)
1. INTRODUCTION	1
2. LEGISLATIVE FRAMEWORK	2
3. HERITAGE RESOURCES	3
4. PROJECT DESCRIPTION	
5. STUDY APPROACH AND METHODOLOGY	<del>6</del>
6. DESCRIPTION OF THE AFFECTED ENVIRONMENT	<u>9</u>
7. SURVEY RESULTS	
8. IMPACT ASSESSMENT RATINGS AND MITIGATION MEASURES	18
9. MANAGEMENT MEASURES	
10. CONCLUSIONS AND RECOMMENDATIONS	21
11. REFERENCES	24
12. ADDENDUM	26
1. Indemnity and terms of use of this report	26
2. Assessing the significance of heritage resources and potential impacts	27
3. Mitigation measures	
4. Curriculum vitae	32
LIST OF FIGURES	
	Page
Figure 1. Location of the study area in regional context	5
Figure 2. Layout of the project	
Figure 3. Location of known heritage sites and features in relation to the study area	8
Figure 4. Map indicating the track log of the field survey	g
Figure 5. The topography of the larger region	10
Figure 6. Views over the study area	10
Figure 7. The Palaeontological sensitivity of the study areas	11
Figure 8. Copy of the original Deed of Transfer for the farm Bokpoort	13
Figure 9. The study areas on the 1914 version of the 1:250 000 topographic map 'Upington'	14
Figure 10. The study area on the 1964 version of the official aerial photograph	15
Figure 11. The study area on the 1982 version of the 1:50 000 topographic maps	
Figure 12. The study area on the 2019 aerial photograph	
Figure 13. Location of heritage sites in the study area	
Figure 14. Some of the identified tools and flakes	
Figure 15. Map indicating the location of alternative energy generation facilities in the larger r	
LIST OF TABLES	
Table 4. Dec Facelbilla Assessment	Page
Table 1: Pre-Feasibility Assessment	
Table 2: Calculation of the impact on the identified heritage features	
Table 3: Existing and planned alternative energy generation facilities in the larger region	
Table 4: Cumulative impact assessment summary	
Table 5A: Construction Phase: Environmental Management Programme for the project	
Table 5B: Operation Phase: Environmental Management Programme for the project	21

#### **GLOSSARY OF TERMS AND ABBREVIATIONS**

## **TERMS**

**Bioturbation:** The burrowing by small mammals, insects and termites that disturb archaeological deposits.

**Cumulative impacts:** "Cumulative Impact", in relation to an activity, means the past, current and reasonably foreseeable future impact of an activity, considered together with the impact of activities associated with that activity, that in itself may not be significant, but may become significant when added to existing and reasonably foreseeable impacts eventuating from similar or diverse activities.

**Debitage:** Stone chips discarded during the manufacture of stone tools.

**Factory site:** A specialised archaeological site where a specific set of technological activities has taken place – usually used to describe a place where stone tools were made.

Historic Period: Since the arrival of the white settlers - c. AD 1830 - in this part of the country.

Holocene: The most recent time period, which commenced c. 10 000 years ago.

**Iron Age** (also referred to as **Early Farming Communities**): Period covering the last 1800 years, when new people brought a new way of life to southern Africa. They established settled villages, cultivated domestic crops such as sorghum, millet and beans, and they herded cattle as well as sheep and goats. As they produced their own iron tools, archaeologists call this the Iron Age.

Early Iron Age AD 200 - AD 900 Middle Iron Age AD 900 - AD 1300 Later Iron Age AD 1300 - AD 1830

Midden: The accumulated debris resulting from human occupation of a site.

**Mitigation**, means to anticipate and prevent negative impacts and risks, then to minimise them, rehabilitate or repair impacts to the extent feasible.

National Estate: The collective heritage assets of the Nation.

**Pleistocene:** Geological time period of 3 000 000 to 20 000 years ago.

**Stone Age:** The first and longest part of human history is the Stone Age, which began with the appearance of early humans between 3-2 million years ago. Stone Age people were hunters, gatherers and scavengers who did not live in permanently settled communities. Their stone tools preserve well and are found in most places in South Africa and elsewhere.

Early Stone Age 2 500 000 - 250 000 Before Present

Middle Stone Age 250 000 - 40-25 000 BP Later Stone Age 40-25 000 - until c. AD 200

**Tradition:** As used in archaeology, it is a seriated sequence of artefact assemblages, particularly ceramics.

## **ACRONYMS and ABBREVIATIONS**

AD Anno Domini (the year 0)

ASAPA Association of Southern African Professional Archaeologists

BC Before the Birth of Christ (the year 0)
BCE Before the Common Era (the year 0)

BP Before Present (calculated from 1950 when radio-carbon dating was established)

CE Common Era (the year 0)

CRM Cultural Resources Management
EAP Environmental Assessment Practitioner

EIA Early Iron Age ESA Early Stone Age

HIA Heritage Impact Assessment
I & AP's Interested and Affected Parties

ICOMOS International Council on Monuments and Sites

LIA Late Iron Age
LSA Later Stone Age
MIA Middle Iron Age
MSA Middle Stone Age

NASA National Archives of South Africa

NHRA National Heritage Resources Act

PHRA Provincial Heritage Resources Agency

SAHRA South African Heritage Resources Agency

SAHRIS South African Heritage Resources Information System

# COMPLIANCE WITH APPENDIX 6 OF THE 2014 EIA REGULATIONS (AS AMENDED)

cquire	ements of Appendix 6 – GN R982	Addressed in the Specialist Report
. (1) A s	pecialist report prepared in terms of these Regulations must contain-	
( ) a)	details of-	
. ,	i. the specialist who prepared the report; and	Front page
	ii. the expertise of that specialist to compile a specialist report including a	Page i
	curriculum vitae;	Addendum Section (
b)	a declaration that the specialist is independent in a form as may be specified by	Page ii
,	the competent authority;	
c)	an indication of the scope of, and the purpose for which, the report was	Section 1
•	prepared;	
(cA	) an indication of the quality and age of base data used for the specialist report;	Section 4
	) a description of existing impacts on the site, cumulative impacts of the proposed	Section 7.3
	relopment and levels of acceptable change;	
d)	the duration, date and season of the site investigation and the relevance of the	Section 4.2.2
ω,	season to the outcome of the assessment;	3660011 112.12
e)	a description of the methodology adopted in preparing the report or carrying	Section 4
c,	out the specialised process inclusive of equipment and modelling used;	Section 4
f)	details of an assessment of the specific identified sensitivity of the site related to	Addendum Section
'',	the proposed activity or activities and its associated structures and	Figure 13
	infrastructure, inclusive of a site plan identifying site alternatives;	rigule 13
۵)	an identification of any areas to be avoided, including buffers;	Section 8
g) h)	a map superimposing the activity including the associated structures and	Figure 13
n)	infrastructure on the environmental sensitivities of the site including areas to be	Addendum Section
		Addendum Section
• • • • • • • • • • • • • • • • • • • •	avoided, including buffers;	Cartina 2
i)	a description of any assumptions made and any uncertainties or gaps in knowledge;	Section 2
j)	a description of the findings and potential implications of such findings on the	Section 7
•	impact of the proposed activity or activities;	
k)	any mitigation measures for inclusion in the EMPr;	Section 9 & 10
	any conditions for inclusion in the environmental authorisation;	Section 10
m)	any monitoring requirements for inclusion in the EMPr or environmental	Section 9
,	authorisation;	
n)	a reasoned opinion-	
,	i. whether the proposed activity, activities or portions thereof should be	Section 10
	authorised;	
	(iA) regarding the acceptability of the proposed activity or activities; and	
	ii. if the opinion is that the proposed activity, activities or portions thereof	Section 8, 9, 10
	should be authorised, any avoidance, management and mitigation	
	measures that should be included in the EMPr, and where applicable, the	
	closure plan;	
0)	a description of any consultation process that was undertaken during the course	Formed part of t
•	of preparing the specialist report;	original assessment
p)	a summary and copies of any comments received during any consultation	Formed part of t
1-7	process and where applicable all responses thereto; and	original assessment
q)	any other information requested by the competent authority.	Formed part of t
-1/	,	original assessment
	re a government notice by the Minister provides for any protocol or minimum	-
Z) WNP		
	tion requirement to be applied to a specialist report, the requirements as	

#### **Phase 1 Cultural Heritage Impact Assessment:**

THE PROPOSED BOKPOORT II PV SOLAR POWER FACILITIES ON THE FARM BOKPOORT 390 NEAR GROBLERSHOOP, !KHEIS LOCAL MUNICIPALITY, NORTHERN CAPE PROVINCE

## 1. INTRODUCTION

#### 1.1 Background

ACWA Power obtained 3 Environmental Authorisations in 2016 for 2 x 75MW PV facilities as well as a 150MW CSP facility. An EIA study was undertaken for the 75MW CSP plant in Bokpoort, Northern Cape and approved by Department of Environmental Affairs (DEA). In accordance with Section 38 of the National Heritage Resources Act, No. 25 of 1999, a heritage study (Dreyer 2015) was completed and submitted to SAHRA and was subsequently accepted by that authority.

However, ACWA Power Energy Africa (Pty) Ltd (formerly ACWA Power Africa Holdings) now proposes to, instead of the 150MW CSP facility, construct 8 x 200 MW PV plants in its place on the same footprint, which was assessed in 2016. Two PV Plants (Xhosa and Ndebele) have already been authorised but are undergoing another Basic Assessment (BA) study for the battery storage energy system (BESS) as well as the capacity increase from 75 to 200MW.

Royal HaskoningDHV (Pty) Ltd was contracted as independent environmental consultant to undertake the EIA process for the proposed construction of the 8 x 200 MW PV plants, and the increased capacity and inclusion of BESS in the already authorised 2 PV projects.

South Africa's heritage resources, also described as the 'national estate', comprise a wide range of sites, features, objects and beliefs. However, according to Section 27(18) of the National Heritage Resources Act (NHRA), No. 25 of 1999, no person may destroy, damage, deface, excavate, alter, remove from its original position, subdivide or change the planning status of any heritage site without a permit issued by the heritage resources authority responsible for the protection of such site.

In accordance with Section 38 of the NHRA, an independent heritage consultant was appointed by *Royal HaskoningDHV (Pty) Ltd* to conduct a cultural heritage assessment to determine if the construction of the 10, 200 MW PV plants and associated infrastructure would have an impact on any sites, features or objects of cultural heritage significance.

As the total area was previously surveyed by Dreyer (2015), the purpose of the current survey
was purely to verify his findings, as well as to assess the possible cumulative impact of the
development as this was not done previously.

This report forms part of the Environmental Impact Assessment (EIA) as required by the EIA Regulations in terms of the National Environmental Management Act, 1998 (Act No. 107 of 1998) as amended and is intended for submission to the South African Heritage Resources Agency (SAHRA).

## 1.2 Terms and references

The aim of a full HIA investigation is to provide an informed heritage-related opinion about the proposed development by an appropriate heritage specialist. The objectives are to identify heritage resources (involving site inspections, existing heritage data and additional heritage specialists if necessary); assess their significances; assess alternatives in order to promote heritage conservation issues; and to assess the acceptability of the proposed development from a heritage perspective.

The result of this investigation is a heritage impact assessment report indicating the presence/ absence of heritage resources and how to manage them in the context of the proposed development. Depending on SAHRA's acceptance of this report, the developer will receive permission to proceed with the proposed development, on condition of successful implementation of proposed mitigation measures.

### 1.2.1 Scope of work

The aim of this study is to determine if any sites, features or objects of cultural heritage significance occur within the boundaries of the area where the 8 x 200 MW PV plants and the increased capacity and inclusion of BESS in the already authorised 2 PV projects is to take place. This included:

- Conducting a desk-top investigation of the area;
- A visit to the proposed development site.

The objectives were to:

- Identify possible archaeological, cultural and historic sites within the proposed development areas;
- Identify any potential 'fatal flaws' related to the proposed development;
- Evaluate the potential impacts of construction, operation and maintenance of the proposed development on archaeological, cultural and historical resources;
- Recommend mitigation measures to ameliorate any negative impacts on areas of archaeological, cultural or historical importance;
- Provide guideline measures to manage any impacts that might occur during the construction phase as well as the implementation phase.

### 1.2.2 Assumptions and Limitations

The investigation has been influenced by the following factors:

- It is assumed that the description of the proposed project, provided by the client, is accurate.
- The unpredictability of buried archaeological remains.
- No subsurface investigation (i.e. excavations or sampling) were undertaken, since a permit from SAHRA is required for such activities.
- It is assumed that the public consultation process undertaken as part of the Environmental Impact Assessment (EIA) is sufficient and that it does not have to be repeated as part of the heritage impact assessment.

#### 2. LEGISLATIVE FRAMEWORK

## 2.1 Background

Heritage Impact Assessments are governed by national legislation and standards and International Best Practise. These include:

- South African Legislation
  - National Heritage Resources Act, 1999 (Act No. 25 of 1999) (NHRA);
  - o Mineral and Petroleum Resources Development Act, 2002 (Act No. 22 of 2002) (MPRDA);
  - National Environmental Management Act 1998 (Act No. 107 of 1998) (NEMA); and
  - o National Water Act, 1998 (Act No. 36 of 1998) (NWA).
- Standards and Regulations
  - o South African Heritage Resources Agency (SAHRA) Minimum Standards;
  - Association of Southern African Professional Archaeologists (ASAPA) Constitution and Code of Ethics;
  - o Anthropological Association of Southern Africa Constitution and Code of Ethics.
- International Best Practise and Guidelines
  - o ICOMOS Standards (Guidance on Heritage Impact Assessments for Cultural World Heritage Properties); and
  - The UNESCO Convention concerning the Protection of the World Cultural and Natural Heritage (1972).

### 2.2 Heritage Impact Assessment Studies

South Africa's unique and non-renewable archaeological and palaeontological heritage sites are 'generally' protected in terms of the National Heritage Resources Act (Act No 25 of 1999, Section 35) and may not be disturbed at all without a permit from the relevant heritage resources authority.

The National Heritage Resources Act (Act No. 25 of 1999, Section 38) provides guidelines for Cultural Resources Management and prospective developments:

"38 (1) Subject to the provisions of subsections (7), (8) and (9), any person who intends to undertake a development categorised as:

- (a) the construction of a road, wall, powerline, pipeline, canal or other similar form of linear development or barrier exceeding 300m in length;
- (b) the construction of a bridge or similar structure exceeding 50m in length;
- (c) any development or other activity which will change the character of a site:
  - (i) exceeding 5 000 m<sub>2</sub> in extent; or
  - (ii) involving three or more existing erven or subdivisions thereof; or
  - (iii) involving three or more erven or divisions thereof which have been consolidated within the past five years; or
  - (iv) the costs of which will exceed a sum set in terms of regulations by SAHRA or a provincial heritage resources authority;
- (d) the re-zoning of a site exceeding 10 000 m<sup>2</sup> in extent; or
- (e) any other category of development provided for in regulations by SAHRA or a provincial heritage resources authority, must at the very earliest stages of initiating such a development, notify the responsible heritage resources authority and furnish it with details regarding the location, nature and extent of the proposed development."

### And:

- "38 (3) The responsible heritage resources authority must specify the information to be provided in a report required in terms of subsection (2)(a): Provided that the following must be included:
  - (a) The identification and mapping of all heritage resources in the area affected;
  - (b) an assessment of the significance of such resources in terms of the heritage assessment criteria set out in section 6(2) or prescribed under section 7;
  - (c) an assessment of the impact of the development on such heritage resources;
  - (d) an evaluation of the impact of the development on heritage resources relative to the sustainable social and economic benefits to be derived from the development;
  - (e) the results of consultation with communities affected by the proposed development and other interested parties regarding the impact of the development on heritage resources;
  - (f) if heritage resources will be adversely affected by the proposed development, the consideration of alternatives; and
  - (g) plans for mitigation of any adverse effects during and after the completion of the proposed development."

#### 3. HERITAGE RESOURCES

#### 3.1 The National Estate

The National Heritage Resources Act (No. 25 of 1999) defines the heritage resources of South Africa which are of cultural significance or other special value for the present community and for future generations that must be considered part of the national estate to include:

- places, buildings, structures and equipment of cultural significance;
- places to which oral traditions are attached or which are associated with living heritage;
- historical settlements and townscapes;

- landscapes and natural features of cultural significance;
- geological sites of scientific or cultural importance;
- archaeological and palaeontological sites;
- graves and burial grounds, including-
  - ancestral graves;
  - o royal graves and graves of traditional leaders;
  - graves of victims of conflict;
  - o graves of individuals designated by the Minister by notice in the Gazette;
  - o historical graves and cemeteries; and
  - other human remains which are not covered in terms of the Human Tissue Act, 1983 (Act No. 65 of 1983);
- sites of significance relating to the history of slavery in South Africa;
- movable objects, including-
  - objects recovered from the soil or waters of South Africa, including archaeological and palaeontological objects and material, meteorites and rare geological specimens;
  - o objects to which oral traditions are attached or which are associated with living heritage;
  - ethnographic art and objects;
  - military objects;
  - o objects of decorative or fine art;
  - o objects of scientific or technological interest; and
  - books, records, documents, photographic positives and negatives, graphic, film or video material or sound recordings, excluding those that are public records as defined in section 1(xiv) of the National Archives of South Africa Act, 1996 (Act No. 43 of 1996).

#### 3.2 Cultural significance

In the NHRA, Section 2 (vi), it is stated that "cultural significance" means aesthetic, architectural, historical, scientific, social, spiritual, linguistic or technological value or significance. This is determined in relation to a site or feature's uniqueness, condition of preservation and research potential.

According to Section 3(3) of the NHRA, a place or object is to be considered part of the national estate if it has cultural significance or other special value because of

- its importance in the community, or pattern of South Africa's history;
- its possession of uncommon, rare or endangered aspects of South Africa's natural or cultural heritage;
- its potential to yield information that will contribute to an understanding of South Africa's natural or cultural heritage;
- its importance in demonstrating the principal characteristics of a particular class of South Africa's natural or cultural places or objects;
- its importance in exhibiting particular aesthetic characteristics valued by a community or cultural group;
- its importance in demonstrating a high degree of creative or technical achievement at a particular period;
- its strong or special association with a particular community or cultural group for social, cultural or spiritual reasons;
- its strong or special association with the life or work of a person, group or organisation of importance in the history of South Africa; and
- sites of significance relating to the history of slavery in South Africa.

A matrix (see Section 2 of Addendum) was developed whereby the above criteria were applied for the determination of the significance of each identified site. This allowed some form of control over the application of similar values for similar identified sites.

### 4. PROJECT DESCRIPTION

#### 4.1 Site location

The proposed development is located on the north-eastern portion of the Remaining Extent of the Farm Bokpoort 390, which is 20 km north-north-west of the town of Groblershoop within the !Kheis Local municipality in the ZF Mgcawu District Municipality, Northern Cape Province (Fig. 1). For more information, see the Technical Summary on p. V above.

The site is within one of South Africa's eight renewable energy development zones and has therefore been identified as one of the most suitable areas in the country for renewable energy development, in terms of a number of environmental impact, economic and infrastructural factors.

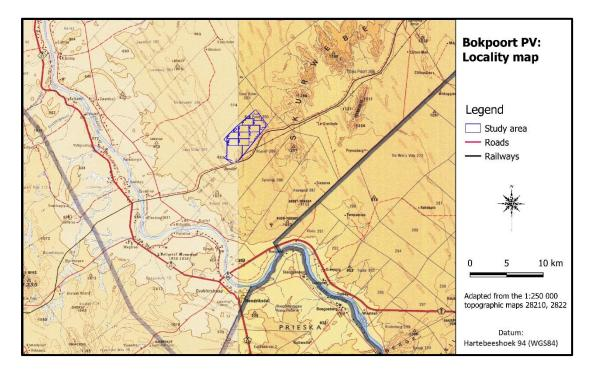


Figure 1. Location of the study area in regional context

### 4.2 Development proposal

The proposed development is 8 Photovoltaic (PV) Solar Developments of up to 200 Megawatt (MW) each, that will consist of the following infrastructure (Fig. 2):

- Solar PV modules that will be able to deliver up to 200 MW to the Eskom National Grid;
- Inverters that convert direct current (DC) generated by the PV modules into alternating current (AC) to be exported to the electrical grid;
- A transformer that raises the system AC low voltage (LV) to medium voltage (MV). The transformer
  converts the voltage of the electricity generated by the PV panels to the correct voltage for delivery
  to Eskom;
- Transformer substation; and
- Instrumentation and Control consisting of hardware and software for remote plant monitoring and operation of the facility.

#### Associated infrastructure includes:

- Mounting structures for the solar panels;
- Cabling between the structures, to be lain underground where practical;
- A new 132 kV overhead power line which will connect the facility to the national grid via Eskom's existing Garona Substation;
- The powerline will be approximately 5 km in length and will be located within a servitude spanning 15.5m on both sides. The powerline towers will be 35 m high;
- Internal access roads (4 6 m wide roads will be constructed but existing roads will be used as far as possible) and fencing.
- Shared infrastructure consisting of buildings, including a workshop area for maintenance, storage (i.e. fuel tanks, etc.), laydown area, parking, warehouse, and offices (previously approved).

Battery energy storage system (applicable to the two authorised PV plants as well):

- Battery Power at Point of Connection: 150MW;
- Area Required: 16ha;
- The BESS will store approximately 4500m³ of hazardous substance.

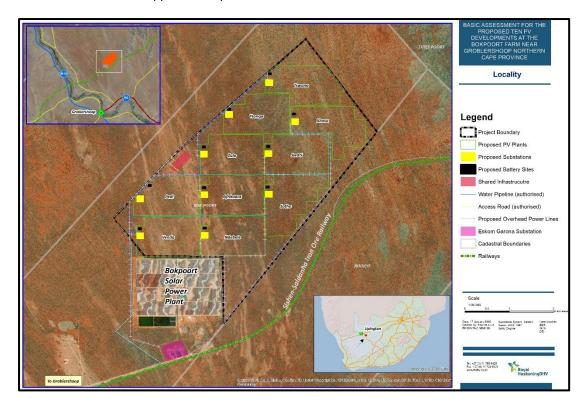


Figure 2. Layout of the project

## 5. STUDY APPROACH AND METHODOLOGY

# 5.1 Extent of the Study

This survey and impact assessment cover all facets of cultural heritage located in the study area as presented in Section 4 above and illustrated in Figure 2.

### 5.2 Methodology

# 5.2.1 Pre-feasibility assessment

#### 5.2.1.1 Survey of the literature

A survey of the relevant literature was conducted with the aim of reviewing the previous research done and determining the potential of the area. In this regard, various anthropological, archaeological and historical sources were consulted – see list of references in Section 11.

Information on events, sites and features in the larger region were obtained from these sources.

#### 5.2.1.2 Survey of heritage impact assessments (HIAs)

A survey of HIAs done for projects in the region by various heritage consultants was conducted with the aim of determining the heritage potential of the area – see list of references in Section 11.

• Information on sites and features in the larger region were obtained from these sources.

#### 5.2.1.3 Data bases

The Heritage Atlas Database, various SAHRA databases, the Environmental Potential Atlas, the Chief Surveyor General and the National Archives of South Africa were consulted.

 Database surveys produced a number of sites located in the larger region of the proposed development.

## 5.2.1.4 Other sources

Aerial photographs and topocadastral and other maps were also studied - see the list of references below.

• Information of a very general nature were obtained from these sources

The results of the above investigation are presented in Figure 3 below – see list of references in Section 11 – and can be summarised as follows:

- Stone tools, mostly dating to the Middle Stone Age (MSA), occur sporadically across the larger region and is mostly located on hills, outcrops and along drainage channels;
- Historic structures, inclusive of buildings and bridges, occur in a sporadic manner across the larger landscape as well as in urban centres;
- Formal and informal burial sites occur in a number of places in towns and across the countryside.

Based on the above assessment, the probability of cultural heritage sites, features and objects occurring in the study area is deemed to be **very low**.

Table 1: Pre-Feasibility Assessment

Category	Period	Probability	Reference
Natural			
Landscapes		None	
Early hominin	Pliocene – Lower Pleistocene		
	Early hominin	None	
Stone Age	Lower Pleistocene – Holocene		
	Early Stone Age	None	
	Middle Stone Age	Low	Dreyer (2014, 2015); Morris (2012, 2014); van der Walt (2015a, 2015b); van Ryneveld (2007); van Schalkwyk (2011, 2019)
	Later Stone Age	Low	

	Rock Art	None	
Iron age	Holocene		
	Early Iron Age	None	
	Middle Iron Age	None	
	Late Iron Age	None	
Colonial period	Holocene		
	Contact period/Early historic	Possible	Dreyer (2014)
	Recent history	Possible	Van der Walt (2015a); van Schalkwyk (2019)
	Industrial heritage	None	

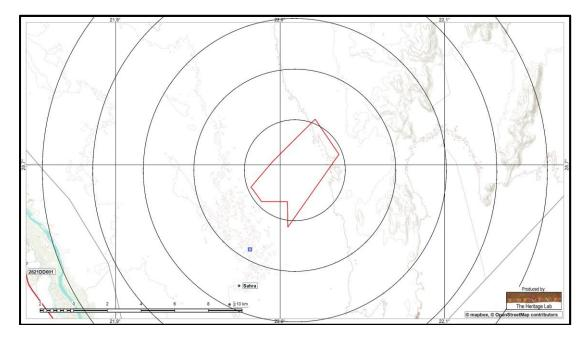


Figure 3. Location of known heritage sites and features in relation to the study area (Circles spaced at a distance of 2km: heritage sites = coded green dots)

## 5.2.2 Field survey

The field survey was done according to generally accepted archaeological practices, and was aimed at locating all possible sites, objects and structures. The area that had to be investigated was identified by the *Royal HaskoningDHV (Pty) Ltd* by means of maps and .kml files indicating the development area. This was loaded onto an ASUS digital device and used in Google Earth during the field survey to access the areas.

The site was visited on 4 December 2019 and was investigated by using internal tracks to access the sites and then walking a number of transects across it — see Fig. 4 below. During the site visit, archaeological visibility was good due to the prolonged period of drought in the region which prevented the vegetation cover from re-growing (see Fig. 5 below).

• As the total area was previously surveyed by Dreyer (2015), the purpose of this survey was just to confirm his findings. Therefore, only a cursory survey was done, stopping at places that seemed promising, especially to confirm the presence of stone tools.

#### 5.2.3 Documentation

All sites, objects and structures that are identified are documented according to the general minimum standards accepted by the archaeological profession. Coordinates of individual localities are determined by means of the *Global Positioning System* (GPS) and plotted on a map. This information is

added to the description in order to facilitate the identification of each locality. Map datum used: Hartebeeshoek 94 (WGS84).

The track log and identified sites were recorded by means of a Garmin Oregon 550 handheld GPS device. Photographic recording was done by means of a Canon EOS 550D digital camera.

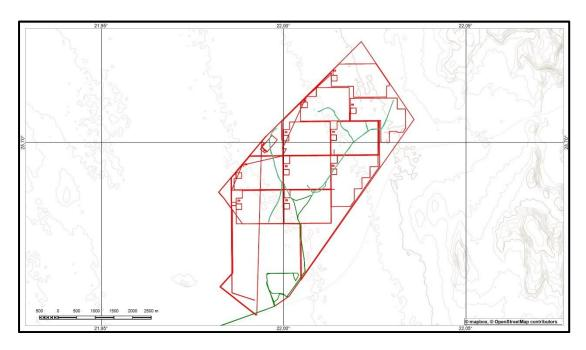


Figure 4. Map indicating the track log of the field survey.

## 6. DESCRIPTION OF THE AFFECTED ENVIRONMENT

#### **6.1 Natural Environment**

The geology of the study area is made up of superficial deposits comprising gravels, clays, sandstone, silcrete, calcrete and aeolian sand. The topography is described as plains and no rivers, outcrops or hills occur in the study area or its immediate vicinity (Fig. 5).

The original vegetation in the study area is classified as Kalahari Karroid Shrubland, part of the Nama-Karoo Biome, which is part of the Bushmanland Bioregion (Muncina & Rutherford 2006) (Fig. 6).

According to Dreyer (2015) the site is characterised by a repeated pattern of alternating red sand dunes, calcrete scatters and quartzite outcrops. The nature of the site varied from Aeolian (Kalahari) dune veld, visible spreads of calcrete and scatters of quartzite sills.

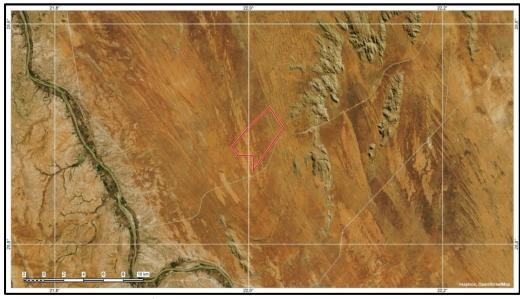


Figure 5. The topography of the larger region




Figure 6. Views over the study area

The Palaeontological Sensitivity Map (SAHRIS) indicate that the study area (Fig. 7) has a moderate sensitivity of fossil remains to be found and therefore a desktop palaeontological study is required.

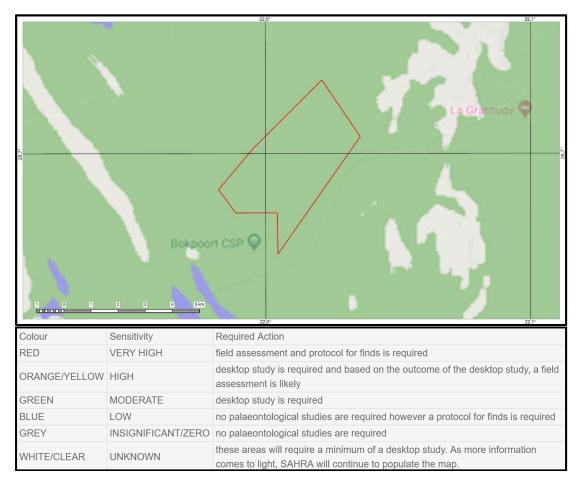


Figure 7. The Palaeontological sensitivity of the study areas

## 6.2 Cultural Landscape

The aim of this section is to present an overview of the history of the larger region in order to eventually determine the significance of heritage sites identified in the study area, within the context of their historic, aesthetic, scientific and social value, rarity and representativity.

The cultural landscape qualities of the region are made up of a pre-colonial element consisting of Stone Age and a much later colonial (farmer) component, which eventually gave rise to an urban component which manifest in a number of small towns and an intensive farming industry.

### 6.2.1 Stone Age

Surveys in the area has revealed that the archaeological record in the larger region is temporarily confined to the Early and Middle Stone Age, with a smaller occurrence dating to the Later Stone Age. It is spatially concentrated around the rims of pans, the banks of stream and rivers (Morris 2005), but also in the vicinity of raw material resources.

Recently Parsons (2007, 2008) demonstrated that the so-called Swartkop and Doornfontein industries possibly relate to different socio-economies – those of hunter-gatherers and stock keepers. Based on an analysis of material recovered from five sites in the Northern Cape Province, all dating to the last two millennia, she compares variability between assemblages attributed to the Swartkop and Doornfontein industries and identify areas of overlap and difference.

### 6.2.2 Iron Age

Early Iron Age occupation did not take place in the region and seems as if the earliest Bantu-language speakers to have settled in the larger region were those of Tswana-speaking origin (Tlhaping and Tlharo) that settled mostly to the north and a bit to the west of Kuruman. However, they continued spreading westward and by the late 18<sup>th</sup> century some groups occupied the Langeberg region. With the annexation of the Tswana areas by the British in 1885, the area became known as British Betchuana Land. A number of reserves were set up for these people to stay in. In 1895 the Tswana-speakers rose up in resistance to the British authority as represented by the government of the Cape Colony. They were quickly subjected, and their land was taken away, divided up into farms and given out to white farmers to settle on (Snyman 1986).

In his study on the spread of the Iron Age into the Northern Cape, Humphreys (1976) used not only archaeological evidence, literary sources and eyewitness accounts, but also environmental factors such as rainfall data and vegetation cover. From this he concluded that it was not an environment conducive for keeping large herds of cattle, which was the mainstay of Iron Age communities' economy. He even indicates that the occupation of these people contracted from 1700 south of Postmasburg to just south of Kuruman by 1800, indicating a huge change in environmental factors.

Although some researchers would want to identify isolated, undecorated pieces of pottery found in the vicinity of Douglas as of Late Iron Age origin, this is doubtful as they also do not consider the possibility of it being of Khoi origin. Or, alternatively, of very recent origin, i.e. brought into the region by people working as labourers on the various diamond diggings in the larger region.

#### 6.2.3 Historic period

It was only during the last part of the 19<sup>th</sup> century, early part of the 20<sup>th</sup> century when population numbers in the region increased. This was the result of intensive irrigation farming that developed along the Orange River.

The town of Upington, originally known as Olijvenhoutsdrift, was founded in 1871 as part of a mission station by the German missionary Rev Schröder. The town was renamed in 1884 after Sir Thomas Upington, who was the Prime Minister of the Cape Colony and who visited the town in 1884.

An irrigation canal was started by Rev Schröder in 1883. It was completed in 1885. By 1884 there were already 77 irrigation farms. Nowadays, it is disputed that Schröder was the original builder of the canal, and it is claimed that he only carried on with an idea that was started by a local inhabitant by the name of Abraham September.

Groblershoop developed as a result of development of the Boegoeberg Dam and water channels in 1929, which gave rise to grapes and wine production. During the Rebellion of 1914, a number of skirmishes were fought in the region.

### 6.3 Site specific review

Although landscapes with cultural significance are not explicitly described in the NHRA, they are protected under the broad definition of the National Estate (Section 3): Section 3(2)(c) and (d) list "historical settlements and townscapes" and "landscapes and natural features of cultural significance" as part of the National Estate.

The examination of historical maps and aerial photographs help us to reconstruct how the cultural landscape has changed over time as is show how humans have used the land.

As this used to be a very isolated region, little information exists about it. It was only recently when a number of development projects were initiated in the region, that the heritage potential of the region was investigated. Most of these studies focussed on the Stone Age presence in the region, which, by all accounts seems to be very limited (Dreyer 2014, 2015; Morris 2014, 2018; van der Walt 2015; van Schalkwyk 2019) as it presents a very low profile in the landscape.

From the Deed of Transfer no. 1294 (Fig. 8), it can be seen that the farm was first surveyed in December 1892 and then granted to F.W.C Loxton on 14 November 1894.

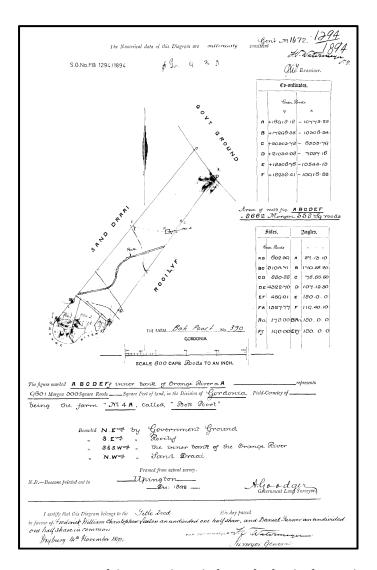


Figure 8. Copy of the original Deed of Transfer for the farm Bokpoort (Chief Surveyor-General: 10026W01)

One of the older maps of the region (Fig. 9), dating to 1914, shows an area with little development in the interior where the isolated sheep post of vehicle tracks is indicated. Closer to the river and number of presumably farm names are indicated in the vicinity of the Orange River.

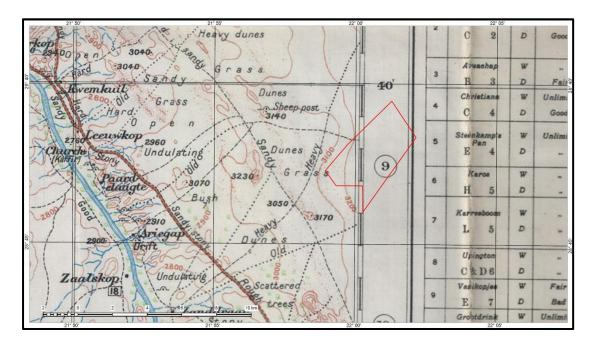


Figure 9. The study areas on the 1914 version of the 1:250 000 topographic map 'Upington'

The official aerial photograph dating to 1964 (Fig. 10) still shows, apart from fence boundaries, a landscape empty of any development. It was only by the middle of the 1970s when the Sishen-Saldanha railway line was opened (1976) and the associated powerlines were constructed, that any development can be seen. This presented on the 1981 version of the 1:50 000 topographic map (11).

However, this lack of development, i.e. built environment, seems to continue as can be seen on the various Google Image aerial photographs (Fig. 12) and it is only with the recent development of the Bokpoort Concentrated Solar Thermal that some built features were added to the region.



Figure 10. The study area on the 1964 version of the official aerial photograph (Photograph: 524\_003\_00863)

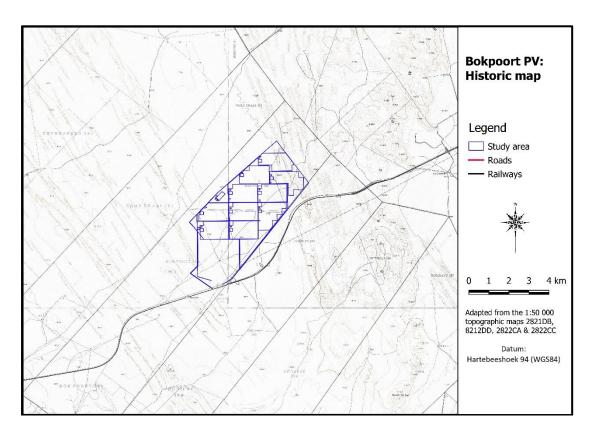


Figure 11. The study area on the 1982 version of the 1:50 000 topographic maps



Figure 12. The study area on the 2019 aerial photograph (Image: Google Earth)

### 7. SURVEY RESULTS

During the physical survey, the following sites, features and objects of cultural significance were identified in the study area (Fig. 13).

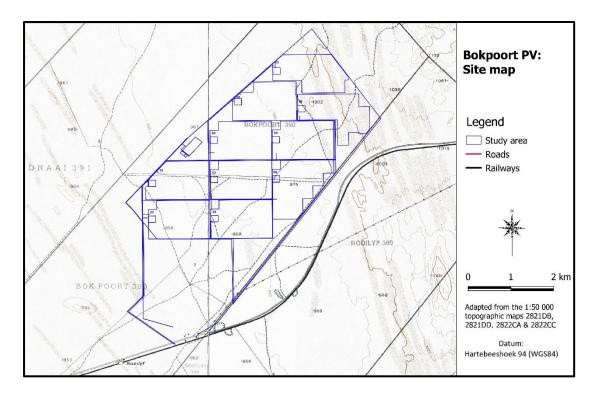


Figure 13. Location of heritage sites in the study area (Please note that as nothing was found, nothing is indicated on the map)

## 7.1 Stone Age

Stone Age lithics dating to the MSA are found only as low-density surface scatters, which is confirmed by similar findings in the larger region by other researchers (Dreyer 2014, 2015; Morris 2014, 2018; van der Walt 2015; van Schalkwyk 2019). They are commonly found on the pebble plains where source material is readily available. The density of artefacts is less than  $1/50\text{m}^2$ . The tools are mostly made from banded iron stone (jaspelite), although some quartzite and hardened shale flakes were also noted. Cores, flakes and tools are found. The tools are very rough and informal and only a few that can be described as typical, i.e. blades and scrapers, were identified.

• The low density of the lithic scatters is, on archaeological grounds, viewed to be of low significance and require no further action.



Figure 14. Some of the identified tools and flakes

## 7.2 Iron Age

 No sites, features or objects of cultural significance dating to the Iron Age were identified in the study area.

### 7.3 Historic period

• Apart from current farming related features such as water troughs, no sites, features or objects of cultural significance dating to the historic period were identified in the study area.

### 8. IMPACT ASSESSMENT RATINGS AND MITIGATION MEASURES

## 8.1 Impact assessment

Heritage impacts are categorised as:

- Direct or physical impacts, implying alteration or destruction of heritage features within the project boundaries;
- Indirect impacts, e.g. restriction of access or visual intrusion concerning the broader environment;
- Cumulative impacts that are combinations of the above.

Impact analysis of cultural heritage resources under threat of the proposed development, is based on the present understanding of the development and is summarised in Table 1 below:

Table 2: Calculation of the impact on the identified heritage features

Heritage sites	Significance of impact	Mitigation measures		
Bokpoort II Solar Power Plant: Construction Phase				
Without mitigation	n/a	n/a		
With mitigation	n/a	n/a		
	Bokpoort II Solar Power Pla	nt: Operation Phase		
Without mitigation n/a		n/a		
With mitigation	n/a	n/a		

## 8.2 Mitigation measures

Mitigation: means to anticipate and prevent negative impacts and risks, then to minimise them, rehabilitate or repair impacts to the extent feasible.

 For the current study, as no sites, features or objects of cultural significance were identified, no mitigation measures are proposed.

#### 8.3 Cumulative assessment

The cumulative impact of the proposed Bokpoort project is assessed by adding impacts from this proposed development to existing and other proposed developments with similar impacts within a 60 km radius. The existing and proposed developments that were taken into consideration for cumulative impacts include a total of six other plants and are listed in Table 3. From the map 'South African Generation Projects' (Fig. 13) below, it can be seen that the Bokpoort project is located in an area where little such development has taken place, with the implication that the cumulative impact would be very low.

Table 3: Existing and planned alternative energy generation facilities in the larger region

Name	Nearest town	Technology	Capacity	Status
Bokpoort	Groblershoop	Concentrated Solar Thermal 50MW Fully operation		Fully operational
Eskom	Upington	Concentrated Solar Thermal	100MW	Awaiting construction
Grootdrink	Upington	Solar PV	?	Proposed
Karoshoek	Upington	Concentrated Solar Thermal	100MW	Awaiting construction
Tewa Isitha	Upington	Solar PV	?	Proposed
Upington	Upington	Solar PV	8.9MW	Fully operational

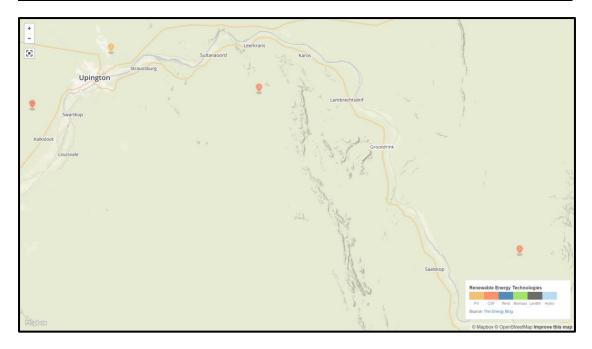


Figure 15. Map indicating the location of alternative energy generation facilities in the larger region (https://www.energy.org.za/map-south-african-generation-projects - accessed 27/01/2020)

The cultural heritage profile of the larger region is very limited. Most frequently found are stone artefacts, mostly dating to the Middle Stone Age. Sites containing such material are usually located along the margins of water features (pans, drainage lines), small hills and rocky outcrops. Such surface scatters or 'background scatter' is usually viewed to be of limited significance (Orton 2016). In addition to the Stone Age profile, there is also the colonial element. This manifests largely as individual farmsteads, in all its complexity, burial sites and infrastructure features such as roads, railways and power lines, which occurs only in limited numbers. This again has the implication that the cumulative impact would be very low.

Table 4: Cumulative impact assessment summary

Nature: Loss of or damage to sites, features or objects of cultural significance on the development site						
Withou		Without mitigation	Without mitigation			
Extent			Local area (1)		Local area (1)	
Duration			Permanent (5)		Permanent (5)	
Intensity			Minor (2)		Minor (2)	
Probability			Improbable (2)		Improbable (2)	
Significance			Low (16)		Low (16)	
Status (positive or negative)	)		Negative		Neutral	
Reversibility			Non-reversible		Non-reversible	
Irreplaceable loss of resource	Irreplaceable loss of resources?			High		
Can impacts be mitigated	Can impacts be mitigated					
Mitigation: Avoidance of sit	e/excavation i	f requi	red			
Cumulative impact: Limited	loss of similar	featur	es in the larger landscape			
Site type	NHRA	Field	d rating	Impact rating:		
	category			Before	e/After mitigation	
Archaeological sites/material	Section 35		erally protected: Low		Low (16)	
		sign	ificance – Grade IV-C		Low (16)	
Burial sites and graves	Section 36	Gen	erally protected: Medium	Low (16)		
		sign	significance – Grade IV-A Low (16)		Low (16)	
Built environment Section 34 Gen		erally protected: Low	Low (16)			
		sign	ificance – Grade IV-C		Low (16)	

#### 9. MANAGEMENT MEASURES

Heritage sites are fixed features in the environment, occurring within specific spatial confines. Any impact upon them is permanent and non-reversible. Those resources that cannot be avoided and that are directly impacted by the proposed development can be excavated/recorded and a management plan can be developed for future action. Those sites that are not impacted on can be written into the management plan, whence they can be avoided or cared for in the future.

Sources of risk were considered with regards to development activities defined in Section 2(viii) of the NHRA that may be triggered and are summarised in Table 3A and 3B below. These issues formed the basis of the impact assessment described. The potential risks are discussed according to the various phases of the project below.

### 9.1 Objectives

- Protection of archaeological, historical and any other site or land considered being of cultural value within the project boundary against vandalism, destruction and theft.
- The preservation and appropriate management of new discoveries in accordance with the NHRA, should these be discovered during construction activities.

The following shall apply:

- Known sites should be clearly marked in order that they can be avoided during construction activities.
- The contractors and workers should be notified that archaeological sites might be exposed during the construction activities.
- Should any heritage artefacts be exposed during excavation, work on the area where the artefacts were discovered, shall cease immediately and the Environmental Control Officer shall be notified as soon as possible;
- All discoveries shall be reported immediately to a heritage practitioner so that an investigation and evaluation of the finds can be made. Acting upon advice from these specialists, the Environmental Control Officer will advise the necessary actions to be taken;

- Under no circumstances shall any artefacts be removed, destroyed or interfered with by anyone on the site; and
- Contractors and workers shall be advised of the penalties associated with the unlawful removal of cultural, historical, archaeological or palaeontological artefacts, as set out in the National Heritage Resources Act (Act No. 25 of 1999), Section 51. (1).

#### 9.2 Control

In order to achieve this, the following should be in place:

- A person or entity, e.g. the Environmental Control Officer, should be tasked to take responsibility for the heritage sites and should be held accountable for any damage.
- Known sites should be located and isolated, e.g. by fencing them off. All construction workers should be informed that these are no-go areas, unless accompanied by the individual or persons representing the Environmental Control Officer as identified above.
- In areas where the vegetation is threatening the heritage sites, e.g. growing trees pushing walls over, it should be removed, but only after permission for the methods proposed has been granted by SAHRA. A heritage official should be part of the team executing these measures.

Table 5A: Construction Phase: Environmental Management Programme for the project

Action required	Protection of heritage sites, features and objects				
Potential Impact	The identified risk is damage or changes to resources that are generally protected in terms of Sections 27, 28, 31, 32, 34, 35, 36 and 37 of the NHRA that may occur in the				
Risk if impact is not	proposed project area.  Loss or damage to sites, features or objects of cultural heritage significance				
mitigated	2000 of dufflage to often, reducted of objects of cultural fictings significance				
Activity / issue	Mitigation: Action/control	Responsibility	sibility Timeframe		
1. Removal of	See discussion in Section 9.1	Environmental	During construction		
Vegetation	above	Control Officer	only		
2. Construction of					
required infrastructure,					
e.g. access roads, water					
pipelines					
Monitoring	See discussion in Section 9.2 above	/e			

Table 5B: Operation Phase: Environmental Management Programme for the project

Action required	Protection of heritage sites, features and objects			
Potential Impact	It is unlikely that the negative impacts identified for pre-mitigation will occur if the			
	recommendations are followed.			
Risk if impact is not	Loss or damage to sites, features or objects of cultural heritage significance			
mitigated				
Activity / issue	Mitigation: Action/control Responsibility Timeframe			
1. Removal of	See discussion in Section 9.1	Environmental	During	construction
Vegetation	above	Control Officer	only	
2. Construction of				
required infrastructure,				
e.g. access roads, water				
pipelines				
Monitoring	See discussion in Section 9.2 above	/e		

### 10. CONCLUSIONS AND RECOMMENDATIONS

This report describes the methodology used, the limitations encountered, the heritage features that were identified and the recommendations and mitigation measures proposed relevant to this. It should be noted that the implementation of the mitigation measures is subject to SAHRA/PHRA's comments.

The cultural landscape qualities of the region are made up of a pre-colonial element consisting of Stone Age and a much later colonial (farmer) component, which eventually gave rise to an urban component which manifest in a number of small towns and an intensive farming industry.

## **Identified sites**

Stone Age lithics dating to the MSA are found only as low-density surface scatters, which is confirmed by similar findings in the larger region by other researchers (Dreyer 2014, 2015; Morris 2014, 2018; van der Walt 2015; van Schalkwyk 2019). The density of artefacts is less than 1/50m<sup>2</sup>.

• The low density of the lithic scatters is, on archaeological grounds, viewed to be of low significance and require no further action.

### Impact assessment and proposed mitigation measures

Impact analysis of cultural heritage resources under threat of the proposed development, is based on the present understanding of the development:

 As no sites, features or objects of cultural significance are known to exist in the development area, there would be no impact as a result of the proposed development.

Heritage sites	Significance of impact	Mitigation measures			
Bokpoort II Solar Power Plant: Construction Phase					
Without mitigation	n/a	n/a			
With mitigation	n/a	n/a			
	Bokpoort II Solar Power Plant: Operation Phase				
Without mitigation n/a		n/a			
With mitigation	n/a	n/a			

### Cumulative impact assessment

The cultural heritage profile of the larger region is very limited and consists of isolated findspots of Stone Age (MSA) tools, farmsteads and burial sites. Consequently, the cumulative impact of the proposed development is viewed to be **low** 

Site type	NHRA category	Field rating	Impact rating: Before/After mitigation
Archaeological sites/material	Section 35	Generally protected: Low significance – Grade IV-C	Low (16) Low (16)
Burial sites and graves	Section 36	Generally protected: Low significance – Grade IV-A	Low (16) Low (16)

## Legal requirements

The legal requirements related to heritage specifically are specified in Section 3 of this report. For this proposed project, the assessment has determined that no sites, features or objects of heritage significance occur in the study area. If heritage features are identified during construction, as stated in the management recommendation, these finds would have to be assessed by a specialist, after which a decision will be made regarding the application for relevant permits.

## Reasoned opinion as to whether the proposed activity should be authorised:

• From a heritage point of view, it is recommended that the proposed development be allowed to continue on acceptance of the proposed mitigation measures and the conditions proposed below.

## Conditions for inclusion in the environmental authorisation:

- The Palaeontological Sensitivity Map (SAHRIS) indicate that the study area has a moderate sensitivity of fossil remains to be found and therefore a desktop palaeontological required.
- Should archaeological sites or graves be exposed in other areas during construction work, it must immediately be reported to a heritage practitioner so that an investigation and evaluation of the finds can be made.

#### 11. REFERENCES

#### 11.1 Data bases

Chief Surveyor General
Environmental Potential Atlas, Department of Environmental Affairs and Tourism.
Heritage Atlas Database, Pretoria
National Archives of South Africa
SAHRA Archaeology and Palaeontology Report Mapping Project (2009)
SAHRIS Database

#### 11.2 Literature

De Jong, R.C. 2010. Draft heritage impact assessment report: proposed land use change to provide for irrigated agricultural activities on the remainder of Holding 189, Kakamas North Settlement, Kai! Garib municipality, Northern Cape Province. Unpublished report 2010/37. Pretoria.

Dreyer, J. 2007. First phase archaeological and cultural heritage assessment of the proposed Garona – Mercury Transmission Power Line, Northern Cape, North-West Province & Free State. Bloemfontein: Unpublished report.

Dreyer, C. 2014. First phase archaeological and heritage investigation of the proposed PV energy developments at the farm Sanddraai 391 near Groblershoop, Northern Cape Province. Bloemfontein: Unpublished report.

Dreyer, C. 2015. First phase archaeological and heritage impact assessment of the proposed Bokpoort II 300MW combined 2 x 75 PV and 150 MW CSP Tower Solar development on the remainder of the farm Bokpoort 390, Groblershoop, Northern Cape Province. Bloemfontein: Unpublished report.

Humphreys, A.J.B. 1976. Note on the southern limits of Iron Age settlement in the Northern Cape. *South African Archaeological Bulletin* 31(121/122):54-57

Lange, M.E. 2006. Women reading the Gariep River, Upington: structured inclusion. Unpublished MA thesis. Durban: University of KwaZulu-Natal.

Morris, A.G. 1995. The Einiqua: an analysis of the Kakamas skeletons. In Smith, A.B. (ed) 1995, Einiqualand: studies of the Orange River frontier. Cape Town: University of Cape Town Press.

Morris, D. 2012. Archaeological Impact Assessment, Phase 1: 15km water pipeline across farms Sanddraai 391 and Bokpoort 390 near Groblershoop, Northern Cape. Kimberley: Unpublished report.

Morris, D. 2014a. Archaeological Impact Assessment – ACWA Power Solafrica Bokpoort CSP Power Plant (Pty) Ltd: Amended Alignment: Bokpoort water pipeline, Groblershoop, Northern Cape. Kimberley: Unpublished report.

Morris, D. 2014b. *Proposed Kheis Solar Park Phases 1-3 on Portions 7 and 9 of the Farm Namakwari 656 and east of Grootdrink in Northern Cape*: Heritage Impact Assessment. Kimberley: Unpublished report.

Morris, D. & Beaumont, P. 1991. !Nawabdanas: Archaeological sites at Renosterkop Kakamas District, Northern Cape. *South African Archaeological Bulletin* 46: 115-124.

Muncina, L. & Rutherford, M.C. 2006. *The Vegetation Map of South Africa, Lesotho and Swaziland*. Pretoria: SANBI.

Norman, N. & Whitfield, G. 2006. Geological Journeys. Cape Town: Struik Publishers.

Orton, J. 2016. Prehistoric cultural landscapes in South Africa: a typology and discussion. *South African Archaeological Bulletin* 71:119-129.

Parsons, I. 2007. Hunter-gathers or herders? Reconsidering the Swartkop and Doornfontein Industries, Northern Cape Province, South Africa. *Before Farming* 4.

Parsons, I. 2008. Five Later Stone Age artefact assemblages from the interior Northern Cape province. *South African Archaeological Bulletin* 63(187):51-60.

Raper, P.E. 2004. South African place names. Johannesburg: Jonathan Ball Publishers.

Richardson, D. 2001. Historic sites of South Africa. Cape Town: Struik Publishers.

Rudner, I. 1953. Decorated ostrich egg-shell and stone implements from the Upington area. *South African Archaeological Bulletin* 8(31):82-84.

Rudner, J. & Rudner, I. 1968. Rock-art in the Thirstland areas. *South African Archaeological Bulletin* 23:75-89.

Van der Walt, J. 2015a. Archaeological impact assessment for the proposed Grootsrink Solar PV facility east of Upington, Northern Cape Province. Unpublished report.

Van der Walt, J. 2015b. Archaeological impact assessment for the proposed Tewa Isitha Solar 2 PV facility east of Upington, Northern Cape Province. Unpublished report.

Van Ryneveld, K. 2007. *Phase 1 Archaeological Impact Assessment: Portion of the farm Bokputs 118, Groblershoop District, Northern Cape, South Africa*. Danhof: Unpublished report.

Van Schalkwyk, J.A. 2011. Heritage impact assessment for the proposed expansion of the Sternham Township, Groblershoop area, Gordonia magisterial district, Northern Cape Province. Pretoria: Unpublished report 2011/JvS/097.

Van Schalkwyk, J.A. 2012. *Documentation of four bridges on the N10 national road between Upington and Groblershoop, Northern Cape Province*. Pretoria: Unpublished report 2012/JvS/018.

Van Schalkwyk, J.A. 2015. Documentation of a number of bridge and culvert structures on the N10 national road between Upington and Groblershoop, Northern Cape Province. Pretoria: Unpublished report 2015/JvS/032.

Van Schalkwyk, J.A. 2019. *Phase 1 Cultural Heritage Impact Assessment: prospecting right application with bulk sampling on various portions of the farms Zonderhuis 402, Onder Plaats 401 and Namakwari 656, Siyanda District Municipality, Northern Cape Province*. Pretoria: Unpublished report 2019/JvS/102.

Wilson, M.G.C. & Anhaeusser, C.R. 1998. *The Mineral Resources of South Africa*. Sixth Edition. Handbook 16. Pretoria: Council for Geosciences.

### 11.3 Archival sources, maps and aerial photographs

1: 50 000 Topographic maps Google Earth

Aerial Photographs: Chief Surveyor-General

#### 12. ADDENDUM

#### 1. Indemnity and terms of use of this report

The findings, results, conclusions and recommendations given in this report are based on the author's best scientific and professional knowledge as well as available information. The report is based on survey and assessment techniques which are limited by time and budgetary constraints relevant to the type and level of investigation undertaken and the author reserve the right to modify aspects of the report including the recommendations if and when new information may become available from ongoing research or further work in this field, or pertaining to this investigation.

Although all possible care is taken to identify all sites of cultural importance during the investigation of study areas, it is always possible that hidden or sub-surface sites could be overlooked during the study. The author of this report will not be held liable for such oversights or for costs incurred as a result of such oversights.

Although the author exercises due care and diligence in rendering services and preparing documents, he accepts no liability and the client, by receiving this document, indemnifies the author against all actions, claims, demands, losses, liabilities, costs, damages and expenses arising from or in connection with services rendered, directly or indirectly by the author and by the use of the information contained in this document.

This report must not be altered or added to without the prior written consent of the author. This also refers to electronic copies of this report which are supplied for the purposes of inclusion as part of other reports, including main reports. Similarly, any recommendations, statements or conclusions drawn from or based on this report must make reference to this report. If these form part of a main report relating to this investigation or report, this report must be included in its entirety as an appendix or separate section to the main report.

### 2. Assessing the significance of heritage resources and potential impacts

A system for site grading was established by the NHRA and further developed by the South African Heritage Resources Agency (SAHRA 2007) and has been approved by ASAPA for use in southern Africa and was utilised during this assessment.

## 2.1 Significance of the identified heritage resources

According to the NHRA, Section 2(vi) the **significance** of a heritage sites and artefacts is determined by it aesthetic, architectural, historical, scientific, social, spiritual, linguistic or technical value in relation to the uniqueness, condition of preservation and research potential. It must be kept in mind that the various aspects are not mutually exclusive, and that the evaluation of any site is done with reference to any number of these.

## Matrix used for assessing the significance of each identified site/feature

1. SITE EVALUATION				
1.1 Historic value				
Is it important in the community, or pattern of history				
Does it have strong or special association with the life or work of a person,	group or o	rganisation		
of importance in history				
Does it have significance relating to the history of slavery				
1.2 Aesthetic value				
It is important in exhibiting particular aesthetic characteristics valued by a	community	or cultural		
group				
1.3 Scientific value				
Does it have potential to yield information that will contribute to an unde cultural heritage	rstanding of	f natural or		
Is it important in demonstrating a high degree of creative or technical achie	evement at	a particular		
period				
1.4 Social value				
Does it have strong or special association with a particular community or co	ultural group	o for social,		
cultural or spiritual reasons				
1.5 Rarity				
Does it possess uncommon, rare or endangered aspects of natural or cultur	al heritage			
1.6 Representivity				
Is it important in demonstrating the principal characteristics of a particular	ılar class of	natural or		
cultural places or objects				
Importance in demonstrating the principal characteristics of a ran	-	dscapes or		
environments, the attributes of which identify it as being characteristic of it				
Importance in demonstrating the principal characteristics of human activitie				
philosophy, custom, process, land-use, function, design or technique) in the	he environn	nent of the		
nation, province, region or locality.	111-1-	D.A. altimos	1	
2. Sphere of Significance	High	Medium	Low	
International				
National				
Provincial				
Regional				
Local Consider community				
Specific community				
3. Field Register Rating  National / Grade 1. High significance. No alteration whatsoever without negrit from CALIDA.				
1. National/Grade 1: High significance - No alteration whatsoever without permit from SAHRA				
2. Provincial/Grade 2: High significance - No alteration whatsoever without permit from				
provincial heritage authority.	nt nrococ: :-	at advisad		
3. Local/Grade 3A: High significance - Mitigation as part of development	iii process n	or advised.		

4.	Local/Grade 3B: High significance - Could be mitigated and (part) retained as heritage register site	
5.	Generally protected 4A: High/medium significance - Should be mitigated before destruction	
6.	Generally protected 4B: Medium significance - Should be recorded before destruction	
7.	Generally protected 4C: Low significance - Requires no further recording before destruction	

### 2.2 Significance of the anticipated impact on heritage resources

All impacts identified during the HIA stage of the study will be classified in terms of their significance. Issues would be assessed in terms of the following criteria:

#### Nature of the impact

A description of what causes the effect, what will be affected and how it will be affected.

#### **Extent**

The physical **extent**, wherein it is indicated whether:

- 1 The impact will be limited to the site;
- 2 The impact will be limited to the local area;
- 3 The impact will be limited to the region;
- 4 The impact will be national; or
- 5 The impact will be international.

#### Duration

Here it should be indicated whether the lifespan of the impact will be:

- 1 Of a very short duration (0–1 years);
- 2 Of a short duration (2-5 years);
- 3 Medium-term (5–15 years);
- 4 Long term (where the impact will persist possibly beyond the operational life of the activity); or
- 5 Permanent (where the impact will persist indefinitely).

#### Magnitude (Intensity)

The magnitude of impact, quantified on a scale from 0-10, where a score is assigned:

- 0 Small and will have no effect;
- 2 Minor and will not result in an impact;
- 4 Low and will cause a slight impact;
- 6 Moderate and will result in processes continuing but in a modified way;
- 8 High, (processes are altered to the extent that they temporarily cease); or
- 10 Very high and results in complete destruction of patterns and permanent cessation of processes.

#### **Probability**

This describes the likelihood of the impact actually occurring and is estimated on a scale where:

- 1 Very improbable (probably will not happen);
- 2 Improbable (some possibility, but low likelihood);
- 3 Probable (distinct possibility);
- 4 Highly probable (most likely); or
- 5 Definite (impact will occur regardless of any prevention measures).

#### Significance

The significance is determined through a synthesis of the characteristics described above (refer to the formula below) and can be assessed as low, medium or high:

 $S = (E+D+M) \times P$ ; where

S = Significance weighting

E = Extent

D = Duration

M = Magnitude

P = Probability

Significance of impact					
Points	Significant Weighting	Discussion			
< 30 points	Low	Where this impact would not have a direct influence on the decision to develop in the area.			
31-60 points	Medium	Where the impact could influence the decision to develop in the area unless it is effectively mitigated.			
> 60 points	High	Where the impact must have an influence on the decision process to develop in the area.			

#### Confidence

This should relate to the level of confidence that the specialist has in establishing the nature and degree of impacts. It relates to the level and reliability of information, the nature and degree of consultation with I&AP's and the dynamic of the broader socio-political context.

- High, where the information is comprehensive and accurate, where there has been a high degree of consultation and the socio-political context is relatively stable.
- Medium, where the information is sufficient but is based mainly on secondary sources, where there
  has been a limited targeted consultation and socio-political context is fluid.
- Low, where the information is poor, a high degree of contestation is evident and there is a state of socio-political flux.

### **Status**

• The status, which is described as either positive, negative or neutral.

### Reversibility

The degree to which the impact can be reversed.

### Mitigation

• The degree to which the impact can be mitigated.

Nature:				
	Without mitigation	With mitigation		
Construction Phase				
Probability				
Duration				
Extent				
Magnitude				
Significance				
Status (positive or negative)				
Operation Phase				
Probability				
Duration				
Extent				
Magnitude				
Significance				
Status (positive or negative)				
Reversibility				
Irreplaceable loss of resources?				
Can impacts be mitigated				

### 3. Mitigation measures

 Mitigation: means to anticipate and prevent negative impacts and risks, then to minimise them, rehabilitate or repair impacts to the extent feasible.

Impacts can be managed through one or a combination of the following mitigation measures:

- Avoidance
- Investigation (archaeological)
- Rehabilitation
- Interpretation
- Memorialisation
- Enhancement (positive impacts)

For the current study, the following mitigation measures are proposed, to be implemented only if any of the identified sites or features are to be impacted on by the proposed development activities:

- (1) Avoidance/Preserve: This is viewed to be the primary form of mitigation and applies where any type of development occurs within a formally protected or significant or sensitive heritage context and is likely to have a high negative impact. This measure often includes the change / alteration of development planning and therefore impact zones in order not to impact on resources. The site should be retained *in situ* and a buffer zone should be created around it, either temporary (by means of danger tape) or permanently (wire fence or built wall). Depending on the type of site, the buffer zone can vary from
  - o 10 metres for a single grave, or a built structure, to
  - o 50 metres where the boundaries are less obvious, e.g. a Late Iron Age site.
- (2) Archaeological investigation/Relocation of graves: This option can be implemented with
  additional design and construction inputs. This is appropriate where development occurs in a
  context of heritage significance and where the impact is such that it can be mitigated. Mitigation
  is to excavate the site by archaeological techniques, document the site (map and photograph) and
  analyse the recovered material to acceptable standards. This can only be done by a suitably
  qualified archaeologist.
  - o This option should be implemented when it is impossible to avoid impacting on an identified site or feature.
  - This also applies for graves older than 60 years that are to be relocated. For graves younger than 60 years a permit from SAHRA is not required. However, all other legal requirements must be adhered to.
    - Impacts can be beneficial e.g. mitigation contribute to knowledge
- (3) Rehabilitation: When features, e.g. buildings or other structures are to be re-used. Rehabilitation is considered in heritage management terms as an intervention typically involving the adding of a new heritage layer to enable a new sustainable use.
  - The heritage resource is degraded or in the process of degradation and would benefit from rehabilitation.
  - Where rehabilitation implies appropriate conservation interventions, i.e. adaptive reuse, repair and maintenance, consolidation and minimal loss of historical fabric.
    - Conservation measures would be to record the buildings/structures as they are (at a particular point in time). The records and recordings would then become the 'artefacts' to be preserved and managed as heritage features or (movable) objects.
    - This approach automatically also leads to the enhancement of the sites or features that are re-used.

- (4) Mitigation is also possible with additional design and construction inputs. Although linked to the previous measure (rehabilitation) a secondary though 'indirect' conservation measure would be to use the existing architectural 'vocabulary' of the structure as guideline for any new designs.
  - The following principle should be considered: heritage informs design.
    - This approach automatically also leads to the enhancement of the sites or features that are re-used.
- (5) No further action required: This is applicable only where sites or features have been rated to be of such low significance that it does not warrant further documentation, as it is viewed to be fully documented after inclusion in this report.
  - Site monitoring during development, by an ECO or the heritage specialist are often added to this recommendation in order to ensure that no undetected heritage/remains are destroyed.

## 4. Curriculum vitae

### Johan Abraham van Schalkwyk

#### **Personal particulars**

Date of birth: 14 April 1952
Identity number: 520414 5099 08 4
Marital status: Married; one daughter

Nationality: South African

#### **Current address: home**

62 Coetzer Ave, Monument Park, Pretoria, 0181

Mobile: 076 790 6777; E-mail: jvschalkwyk@mweb.co.za

### Qualifications

1995	DLitt et Phil (Anthropology), University of South Africa
1985	MA (Anthropology), University of Pretoria
1981	BA (Hons), Anthropology, University of Pretoria
1979	Post Graduate Diploma in Museology, University of Pretoria
1978	BA (Hons), Archaeology, University of Pretoria
1976	BA, University of Pretoria

## Non-academic qualifications

12th HSRC-School in Research Methodology - July 1990 Dept. of Education and Training Management Course - June 1992 Social Assessment Professional Development Course - 1994 Integrated Environmental Management Course, UCT - 1994

## **Professional experience**

**Private Practice** 

2017 - current: Professional Heritage Consultant

#### National Museum of Cultural History

- 1992 2017: Senior researcher: Head of Department of Research. Manage an average of seven researchers in this department and supervise them in their research projects. Did various projects relating to Anthropology and Archaeology in Limpopo Province, Mpumalanga, North West Province and Gauteng. Headed the Museum's Section for Heritage Impact Assessments.
- 1978 1991: Curator of the Anthropological Department of the Museum. Carried out extensive fieldwork in both anthropology and archaeology

#### Department of Archaeology, University of Pretoria

1976 - 1977: Assistant researcher responsible for excavations at various sites in Limpopo Province and Mpumalanga.

#### Awards and grants

- 1. Hanisch Book Prize for the best final year Archaeology student, University of Pretoria 1976.
- 2. Special merit award, National Cultural History Museum 1986.
- 3. Special merit award, National Cultural History Museum 1991.
- 4. Grant by the Department of Arts, Culture, Science and Technology, to visit the various African countries to study museums, sites and cultural programmes 1993.
- 5. Grant by the USA National Parks Service, to visit the United States of America to study museums, sites, tourism development, cultural programmes and impact assessment programmes 1998.
- 6. Grant by the USA embassy, Pretoria, under the Bi-national Commission Exchange Support Fund, to visit cultural institutions in the USA and to attend a conference in Charleston 2000.
- 7. Grant by the National Research Foundation to develop a model for community-based tourism 2001.

8. Grant by the National Research Foundation to develop a model for community-based tourism - 2013. In association with RARI, Wits University.

#### **Publications**

Published more than 70 papers, mostly in scientifically accredited journals, but also as chapters in books.

### **Conference Contributions**

Regularly presented papers at conferences, locally as well as internationally, on various research topics, ranging in scope from archaeology, anthropological, historical, cultural historical and tourism development.

### **Heritage Impact Assessments**

Since 1992, I have done more than 2000 Phase 1 and Phase 2 impact assessments (archaeological, anthropological, historical and social) for various government departments and developers. Projects include environmental management frameworks, roads, pipeline-, and power line developments, dams, mining, water purification works, historical landscapes, refuse dumps and urban developments.