

PROPOSED 400 KV POWERLINE CONNECTION FOR THE MARALLA WEST & MARALLA EAST WIND ENERGY FACILITIES NEAR SUTHERLAND, SUTHERLAND MAGISTERIAL DISTRICT, NORTHERN CAPE: PALAEONTOLOGICAL HERITAGE BASIC ASSESSMENT

John E. Almond PhD (Cantab.)

Natura Viva cc, PO Box 12410 Mill Street,
Cape Town 8010, RSA
naturaviva@universe.co.za

January 2017

EXECUTIVE SUMMARY

It is planned to connect the Biotherm Energy's proposed Maralla West and Maralla East Wind Energy Facilities (WEFs), situated in the Klein-Roggeveld region of the Great Karoo some 30-40 km to the southeast of Sutherland, Northern Cape, to the national electricity grid. The link will occur *via* the existing Eskom Komsberg Main Transmission Substation, situated *c*. 25 km to the southwest of the Maralla WEF project areas on Farm Standvastigheid 210, Northern Cape Province. It will involve the construction of an Eskom on-site substation (two sites under consideration) as well as a 400 kV powerline (two corridor options *per* substation under consideration).

The Middle Permian sedimentary Karoo bedrocks in the Klein-Roggeveld study region (Abrahamskraal Formation, Lower Beaufort Group) have yielded scientifically-important fossils of petrified wood, tetrapod (terrestrial vertebrate) and lungfish burrows and trackways *plus* very rare skeletal remains of the *Tapinocephalus* Assemblage Zone, but well-preserved fossils are very sparsely distributed. The Abrahamskraal Formation bedrocks are extensively covered by Late Caenozoic superficial sediments (*e.g.* scree, gravelly soils) that are usually unfossiliferous.

A large portion of the study area for the present WEF electrical infrastructure project has already been palaeontologically surveyed, *viz.* the Maralla West WEF, Maralla East WEF, Komsberg West WEF, Soetwater WEF and Karusa WEF project areas. There are no known fossil sites within either of the alternative Maralla WEF on-site substation sites and 400 kV powerline corridors falling within these surveyed areas. However, palaeontological field data for the Farms Kentucky 206 and Wolvenkop 207 (Great Karoo WEF project area) is outstanding, so the considerable portions of powerline corridor traversing these two land parcels cannot reasonably be assessed at present. Confidence levels for this desktop impact assessment are consequently rated as medium to low.

It is concluded that, as far as the WEF areas that have been surveyed in the field are concerned, the overall palaeontological sensitivity of the 400 kV powerline and on-site substation study areas for the Maralla West and Maralla East WEF developments is low. This might well apply equally to the extensive central portions of the powerline corridors traversing the Great Karoo WEF that are also underlain by Abrahamskraal Formation bedrocks. However, in the absence of any palaeontological field data for this substantial central area, a uniform low palaeontological sensitivity should not be taken for granted, given the highly sporadic and largely unpredictable occurrence of scientifically important fossil sites in the Abrahamskraal Formation outcrop area. As a precautionary measure, it is therefore recommended that a specialist palaeontological field assessment of powerline sectors that cross Farms Kentucky 206 and Wolwenkop 207 be undertaken prior to construction.

Pending new palaeontological field data from Kentucky 206 and Wolvenkop 207, the impact significance of the construction phase of the proposed on-site substation and powerline for the Maralla WEF is assessed as LOW (negative) in terms of palaeontological heritage resources. This is



a consequence of (1) the paucity of irreplaceable, unique or rare fossil remains within the study area as well as (2) the extensive superficial sediment cover overlying most potentially-fossiliferous bedrocks here. This assessment applies equally to the two substation sites and various associated powerline corridors under consideration here. Significant further impacts during the operational and de-commissioning phases of the electrical infrastructure are not anticipated. There are therefore no preferences on palaeontological heritage grounds for any particular layout among the various substation and powerline options under consideration. The no-go alternative (*i.e.* no development) will have a low (neutral) impact on palaeontological heritage.

Cumulative impacts on palaeontological heritage resources that are anticipated as a result of the numerous alternative energy developments currently proposed or authorised for the Klein-Roggeveldberge region, including the Maralla West and Maralla East WEFs and their electrical infrastructure, are predicted to be low (negative), provided that the proposed monitoring and mitigation recommendations made for these various projects are followed through (Almond 2016i). Without mitigation, cumulative impacts resulting from the large number of alternative projects in the Klein-Roggeveld region are anticipated to be of medium significance.

There are no fatal flaws in the Maralla WEF grid connection infrastructure development proposals as far as fossil heritage is concerned. *Provided that* the recommendations for palaeontological monitoring and mitigation (See Section 6 of this report) are followed through, including a field survey of powerline corridor sectors on Kentucky 206 and Wolvenkop 207 and any further specialist recommendations arising therefrom, there are no objections on palaeontological heritage grounds to authorisation of the proposed on-site substation and 400 kV powerline. In the case of land parcels that have already been surveyed for fossil remains to date further specialist palaeontological mitigation is not recommended for this project, pending the potential discovery of substantial new fossil remains during construction.

The following general recommendations concerning conservation and management of palaeontological heritage resources apply. The Environmental Control Officer (ECO) responsible for the Maralla WEF grid connection developments should be made aware of the potential occurrence of scientifically-important fossil remains within the development footprint. During the construction phase all major clearance operations (e.g. for new access roads, pylon footings) and deeper (> 1 m) excavations should be monitored for fossil remains on an on-going basis by the ECO. Should substantial fossil remains - such as vertebrate bones and teeth, or petrified logs of fossil wood - be encountered at surface or exposed during construction, the ECO should safeguard these, preferably in situ. They should then alert the relevant provincial heritage management authority as soon as possible - i.e. SAHRA (Contact details: Dr Ragna Redelstorff, SAHRA, P.O. Box 4637, Cape Town 8000. Tel: 021 202 8651. Email: rredelstorff@sahra.org.za). This is to ensure that appropriate action (i.e. recording, sampling or collection of fossils, recording of relevant geological data) can be taken by a professional palaeontologist at the developer's expense.

These mitigation recommendations should be incorporated into the Environmental Management Programme (EMPr) for the Esizayo WEF on-site substation and powerline projects. Please note that:

- All South African fossil heritage is protected by law (South African Heritage Resources Act, 1999) and fossils cannot be collected, damaged or disturbed without a permit from SAHRA or the relevant Provincial Heritage Resources Agency;
- The palaeontologist concerned with potential mitigation work will need a valid fossil collection permit from SAHRA and any material collected would have to be curated in an approved depository (e.g. museum or university collection);
- All palaeontological specialist work should conform to international best practice for palaeontological fieldwork and the study (e.g. data recording fossil collection and curation, final report) should adhere as far as possible to the minimum standards for Phase 2 palaeontological studies developed by SAHRA (2013).

Footer 2 / 29



1. INTRODUCTION

1.1. Scope of Work

The brief for the present Basic Assessment report is to provide an authoritative, reasoned assessment of potential impacts on palaeontological heritage resources posed by the construction of an on-site substation and associated 400 kV powerline connection between the proposed Maralla West and Maralla East Wind Energy Facilities (WEFs) near Sutherland, Northern and Western Cape, and the national grid *via* the existing Komsberg Main Transmission Substation on Farm Standvastigheid 210 near Sutherland, Northern Cape Province (Figures 1 & 2). The assessment is largely based on a desktop review of several recent palaeontological field surveys within and adjoining the study region, most notably those for the Komsberg Substation (Almond 2015b), Karusa WEF (Almond 2015c), Soetwater WEF (Almond 2015d), Komsberg West WEF (Almond 2015f) as well as the Maralla West WEF (Almond (2016h) and Maralla East WEF (Almond 2016i).

Recommendations for any necessary palaeontological mitigation or management measures before or during the construction phase of the powerline are also made.

1.2. Objectives of the report

The Maralla WEF on-site substation and powerline study areas are located in a region that is underlain by potentially fossiliferous sedimentary rocks of Late Palaeozoic and younger, Late Tertiary or Quaternary, age (See Section 3 of this report). The construction phase of the proposed substation, powerline and associated access roads will entail extensive surface clearance as well as excavations into the superficial sediment cover and underlying bedrock. The development may adversely affect legally-protected fossil heritage within the study area by destroying, disturbing or permanently sealing-in fossils preserved at or beneath the surface of the ground that are then no longer available for scientific research or other public good. The planning, operational and de-commissioning phases of the substation and powerline are unlikely to involve further adverse impacts on local palaeontological heritage.

Combined desktop and field-based palaeontological heritage assessments of the Maralla West WEF and Maralla East WEF project areas (Almond 2016h, 2016i) have already been submitted as part of the EIA Phase for the WEF development that is being co-ordinated on behalf of Biotherm Energy (Pty) Ltd (Biotherm) by WSP | Parsons Brinckerhoff, Environment & Energy, Africa (Contact details: Ms Ashlea Strong. WSP | Parsons Brinckerhoff, Environment & Energy, Africa. WSP House, Bryanston Place, 199 Bryanston Drive, Bryanston, 2191, South Africa. Tel: +27 11 361 1392. Mob: +27 82 786 7819. Fax: +27 11 361 1381. E-mail: Ashlea.Strong@WSPGroup.co.za). Comparable palaeontological assessments for the adjoining Karusa WEF, Soetwater WEF, Komsberg East WEF and the expanded Eskom Komsberg Substation have also been submitted by the author (See References).

1.3. Legislative Framework

The present palaeontological heritage assessment report contributes to the consolidated heritage Basic Assessment for the proposed substation and 400 kV powerline and falls under the South African Heritage Resources Act (Act No. 25 of 1999). It will also inform the Environmental Management Programme (EMP) for these alternative energy projects.

Footer 3 / 29



The various categories of heritage resources recognised as part of the National Estate in Section 3 of the National Heritage Resources Act include, among others:

- geological sites of scientific or cultural importance;
- palaeontological sites; and
- palaeontological objects and material, meteorites and rare geological specimens.

According to Section 35 of the National Heritage Resources Act, dealing with archaeology, palaeontology and meteorites:

- (1) The protection of archaeological and palaeontological sites and material and meteorites is the responsibility of a provincial heritage resources authority.
- (2) All archaeological objects, palaeontological material and meteorites are the property of the State.
- (3) Any person who discovers archaeological or palaeontological objects or material or a meteorite in the course of development or agricultural activity must immediately report the find to the responsible heritage resources authority, or to the nearest local authority offices or museum, which must immediately notify such heritage resources authority.
- (4) No person may, without a permit issued by the responsible heritage resources authority—
 - (a) destroy, damage, excavate, alter, deface or otherwise disturb any archaeological or palaeontological site or any meteorite;
 - (b) destroy, damage, excavate, remove from its original position, collect or own any archaeological or palaeontological material or object or any meteorite;
 - (c) trade in, sell for private gain, export or attempt to export from the Republic any category of archaeological or palaeontological material or object, or any meteorite; or
 - (d) bring onto or use at an archaeological or palaeontological site any excavation equipment or any equipment which assist in the detection or recovery of metals or archaeological and palaeontological material or objects, or use such equipment for the recovery of meteorites.
- (5) When the responsible heritage resources authority has reasonable cause to believe that any activity or development which will destroy, damage or alter any archaeological or palaeontological site is under way, and where no application for a permit has been submitted and no heritage resources management procedure in terms of section 38 has been followed, it may—
 - serve on the owner or occupier of the site or on the person undertaking such development an order for the development to cease immediately for such period as is specified in the order;
 - (b) carry out an investigation for the purpose of obtaining information on whether or not an archaeological or palaeontological site exists and whether mitigation is necessary;
 - (c) if mitigation is deemed by the heritage resources authority to be necessary, assist the person on whom the order has been served under paragraph (a) to apply for a permit as required in subsection (4); and
 - (d) recover the costs of such investigation from the owner or occupier of the land on which it is believed an archaeological or palaeontological site is located or from the person proposing to undertake the development if no application for a permit is received within two weeks of the order being served.

Footer 4/29



Minimum standards for the palaeontological component of heritage impact assessment reports (PIAs) have been published by Heritage Western Cape, HWC (2016) and the South African Heritage Resources Agency, SAHRA (2013).

1.4. Study approach and methodology

In preparing a palaeontological desktop study the potentially fossiliferous rock units (groups, formations etc.) represented within the study area are determined from geological maps and satellite images. The known fossil heritage within each rock unit is inventoried from the published scientific literature, previous palaeontological impact studies in the same region, and the author's field experience (Consultation with professional colleagues as well as examination of institutional fossil collections may play a role here, or later following field assessment during the compilation of the final report). This data is then used to assess the palaeontological sensitivity of each rock unit to development (provisional tabulations of palaeontological sensitivity of all formations in the Western, Eastern and Northern Cape have already been compiled; e.g. Almond & Pether 2008a, 2008b and SAHRIS website). The likely impacts of the proposed development on local fossil heritage are then determined on the basis of (1) the palaeontological sensitivity of the rock units concerned and (2) the nature and scale of the development itself, most significantly the extent of fresh bedrock excavation envisaged. When rock units of moderate to high palaeontological sensitivity are present within the development footprint, a Phase 1 field-based assessment study by a professional palaeontologist is usually warranted to identify any palaeontological hotspots and make specific recommendations for any mitigation or monitoring required before or during the construction phase of the development.

On the basis of the desktop and Phase 1 field assessment studies, the likely impact of the proposed development on local fossil heritage and any need for specialist mitigation are then determined. Adverse palaeontological impacts normally occur during the construction rather than the planning, operational or de-commissioning phases. Phase 2 mitigation by a professional palaeontologist normally involving the recording and sampling of fossil material and associated geological information (e.g. sedimentological data) may be required (a) in the pre-construction phase where important fossils are already exposed at or near the land surface and / or (b) during the construction phase when fresh fossiliferous bedrock has been exposed by excavations. To carry out mitigation, the palaeontologist involved will need to apply for a palaeontological collection permit from the relevant heritage management authorities, i.e. SAHRA for the Northern Cape (Contact details: Dr Ragna Redelstorff. Heritage Officer Archaeology, Palaeontology & Meteorites Unit, SAHRA. 111 Harrington Street, Cape Town, 8001. Tel: +27 (0)21 202 8651. Fax: +27 (0)21 202 4509 E-mail:rredelstorff@sahra.org.za) and Heritage Western Cape for the Western Cape (Contact details: Heritage Western Cape. Protea Assurance Building, Green Market Square, Cape Town 8000. Private Bag X9067, Cape Town 8001. Tel: 086-142 142. Fax: 021-483 9842. Email: hwc@pgwc.gov.za). It should be emphasized that, providing appropriate mitigation is carried out, the majority of developments involving bedrock excavation can make a positive contribution to our understanding of local palaeontological heritage.

In summary, the approach to a Phase 1 palaeontological heritage study is as follows. Fossil bearing rock units occurring within the broader study area are determined from geological maps and relevant geological sheet explanations as well as satellite images. Known fossil heritage in each rock unit is inventoried from scientific literature, previous palaeontological assessments of the broader study region, and the author's field experience and palaeontological database. Based on this data as well as field examination of representative exposures of all major sedimentary rock units present, the impact significance of the proposed development is assessed in this case using the methodology selected by WSP | Parsons Brinckerhoff, Environment & Energy, Africa. Recommendations for any further palaeontological studies or mitigation considered necessary are specified.

Footer 5 / 29



The present desktop PIA study was undertaken in line with the HWC (2016) and SAHRA (2013) Minimum Standards for the palaeontological component of heritage impact assessment. It was largely based on the following sources of information:

- 1. A brief project outline, maps and kmz files provided by WSP | Parsons Brinckerhoff, Environment & Energy, Africa;
- 2. Relevant geological maps and sheet explanations (*e.g.* Theron 1983, Theron *et al.* 1991, Cole & Vorster 1999) as well as Google earth© satellite imagery;
- 3. Several palaeontological heritage assessment reports by the present author for proposed developments in the Klein-Roggeveldberge region between Sutherland and Matjiesfontein. They include palaeontological assessments for the Komsberg Substation (Almond 2015b), Karusa WEF (Almond 2015c), Soetwater WEF (Almond 2015d), Komsberg West WEF (Almond 2015f) as well as the Maralla West WEF (Almond (2016h) and Maralla East WEF (Almond 2016i).
- 4. The author's previous experience with the formations concerned and their palaeontological heritage (*cf* Almond & Pether 2008a-b and references listed above).

Fossil localities that were recorded during previous field-based palaeontological surveys in the vicinity of the proposed 400 kV powerline corridor during fieldwork are shown in relation to the powerline corridors and substation sites under consideration on the satellite images provided in Figures 1 and 2 (*N.B.* No survey has been conducted for the Great Karoo WEF project area). Please note that these maps do *not* show all fossils that are present at surface within the study area. Additional, unrecorded fossil occurrences (the majority) are to be expected in the subsurface, where they may be impacted during the construction phase of the development. Areas on the map that do not contain known fossil sites are therefore not necessarily fossil-free or palaeontologically insensitive.

1.5. Assumptions

Since most fossils are buried beneath the surface, their nature and distribution cannot be directly assessed during field surveys of the development footprint. Palaeontological assessments therefore rely on extrapolating palaeontological sensitivities within the footprint from desktop data and field surveys of well-exposed sedimentary rocks, mostly from sites *outside*, and often well away from, the footprint itself. This approach assumes that the rock exposures seen are representative - in palaeontological terms - of the rock units (formations, members *etc*) that will be impacted by the proposed development.

1.6. Limitations of this study

The accuracy and reliability of palaeontological specialist studies as components of heritage impact assessments are generally limited by the following constraints:

- Inadequate database for fossil heritage for much of the RSA, given the large size of the country and the small number of professional palaeontologists carrying out fieldwork here. Most development study areas have never been surveyed by a palaeontologist.
- Variable accuracy of geological maps which underpin these desktop studies. For large areas of terrain these maps are largely based on aerial photographs alone, without ground-truthing. The maps generally depict only significant ("mappable") bedrock units

Footer 6 / 29



as well as major areas of superficial "drift" deposits (alluvium, colluvium) but for most regions give little or no idea of the level of bedrock outcrop, depth of superficial cover (soil *etc*), degree of bedrock weathering or levels of small-scale tectonic deformation, such as cleavage. All of these factors may have a major influence on the impact significance of a given development on fossil heritage and can only be reliably assessed in the field.

- 3. Inadequate sheet explanations for geological maps, with little or no attention paid to palaeontological issues in many cases, including poor locality information.
- 4. The extensive relevant palaeontological "grey literature" in the form of unpublished university theses, impact studies and other reports (e.g. of commercial mining companies) that is not readily available for desktop studies.
- Absence of a comprehensive computerized database of fossil collections in major RSA institutions which can be consulted for impact studies. A Karoo fossil vertebrate database is now accessible for impact study work.

In the case of palaeontological desktop studies without supporting Phase 1 field assessments these limitations may variously lead to either:

- a) underestimation of the palaeontological significance of a given study area due to ignorance of significant recorded or unrecorded fossils preserved there, or
- b) overestimation of the palaeontological sensitivity of a study area, for example when originally rich fossil assemblages inferred from geological maps have in fact been destroyed by tectonism or weathering, or are buried beneath a thick mantle of unfossiliferous "drift" (soil, alluvium etc).

Since most areas of the RSA have not been studied palaeontologically, a palaeontological desktop study usually entails *inferring* the presence of buried fossil heritage within the study area from relevant fossil data collected from similar or the same rock units elsewhere, sometimes at localities far away. Where substantial exposures of bedrocks or potentially fossiliferous superficial sediments are present in the study area, the reliability of a palaeontological impact assessment may be significantly enhanced through field assessment by a professional palaeontologist.

In the case of the Maralla West WEF and Maralla East WEF substation and powerline study area near Sutherland in the Western Cape, preservation of potentially fossiliferous bedrocks is favoured by the semi-arid climate and sparse vegetation. However, bedrock exposure is highly constrained by extensive superficial deposits, especially in areas of low relief, as well as pervasive Karoo *bossieveld* vegetation (Central Mountain Shale Renosterveld, Koedoesberg – Moordenaars Karoo, Tanqua Wash Riviere). Much of the study area is is hilly or mountainous with few access roads, especially in rugged upland areas (*cf* Figures 4 & 5).

While previous PIA reports allow desktop assessment of powerline corridors within the previously surveyed Karusa WEF, Soetwater WEF, Komsberg West WEF, Maralla West WEF and Maralla East WEF project areas, a serious limitation for the present desktop review is the absence of any palaeontological field data from the Great Karoo WEF project area (purple area in Figs 1 & 2) which is traversed by long sectors of the powerline corridors under consideration. Confidence levels for this desktop impact assessment are consequently rated as medium to low.

Footer 7 / 29



1.7. Declaration of independence

I, John E. Almond, declare that I am an independent consultant and have no business, financial, personal or other interest in the proposed development project, application or appeal in respect of which I was appointed other than fair remuneration for work performed in connection with the activity, application or appeal. There are no circumstances that compromise the objectivity of my performing such work.

The E. Almord

Dr John E. Almond (Palaeontologist, *Natura Viva* cc)

2. DESCRIPTION OF THE PROJECT

The company BioTherm Energy (Pty) Ltd (BioTherm) is proposing to develop two wind energy facilities (WEFs), each with a total generation capacity of up to 140 MW, to be known as the Maralla West and Maralla East WEFd, on adjacent sites located some 30-40 km to the southwest of Sutherland, Western and Northern Cape. Separate desktop and field-based palaeontological heritage assessments for the Maralla West and Maralla East WEFs have been submitted previously by Almond (2016h, 2016i) as part of the EIAs for these projects. It is planned to connect the two WEFs to the national electricity grid *via* the existing Eskom Komsberg Main Transmission Substation situated to the southwest of the WEF project areas on Farm Standvastigheid 210, Northern Cape Province (*cf* Almond 2015b). The present report provides a brief Basic Assessment of anticipated palaeontological heritage impacts of electrical infrastructure relating to the connection of the Maralla West and Maralla East WEFs to the national grid, *viz*, the Eskom on-site substation and associated 400 kV powerline.

The following main infrastructural components will be involved:

- An Eskom on-site substation. The two site options under consideration are shown in Figs. 2 and 3: a western Option 1 in green (preferred) and an eastern Option 2 in orange (alternative).
- A double-circuit 400 kV powerline between the chosen Eskom on-site substation and the Komsberg Main Transmission Substation (See Figures 1 and 2 for optional western and eastern powerline routes, each with a 500-m wide corridor assessed here).
- An operations and maintenance (OM) building at each Eskom on-site substation;
- Roads and cables.

Land parcels in the Northern Cape that are traversed by the proposed 400 kV powerline, depending on the final route chosen, include: Remainder and Portions 1-4 of Farm 203 (Orange Fountein); Remainder and Portion 2 of Farm 204 (Schalkwykskraal), Portion 1 of Farm 205 (De Plaat), Remainder of Farm 206 (Kentucky), Portions 1-3 of Farm 207 (Wolvenkop), Remainder and Portions 1-3 of Farm 209 (Rheebokke Fontein) as well as the Remainder and Portion 2 of Farm 210 (Standvastigheid).

Footer 8 / 29



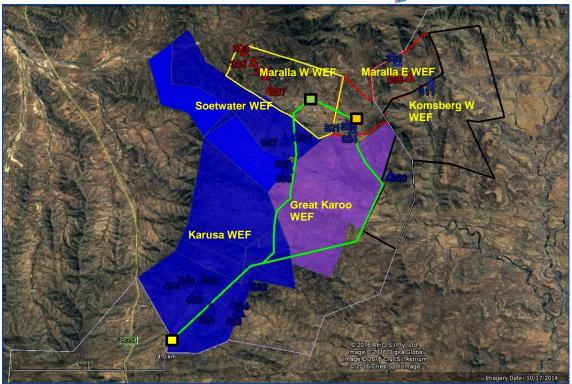


Figure 1. Google earth© satellite image of the Maralla West and Maralla East WEF project areas (yellow and red polygons) near Sutherland, Western & Northern Cape. Two site options for the Maralla on-site Eskom substation (green – preferred; orange – alternative) and two route options (green lines) for the 400 kV powerline corridor connecting the preferred Eskom on-site substation with the existing Komsberg Main Transmission Substation (yellow) are under consideration. Numbered fossil sites in red and blue are from field-based PIAs for several WEF projects in the region. None of these sites lies within the development footprint, and therefore they do not require mitigation. Note that there has not been a palaeontological field assessment of the Great Karoo WEF (purple area).

Footer 9 / 29



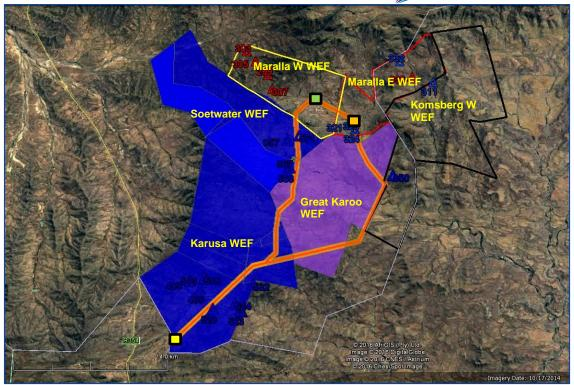


Figure 2. Google earth© satellite image of the Maralla West and Maralla East WEF project areas (yellow and red polygons) near Sutherland, Western & Northern Cape. Two site options for the Maralla on-site Eskom substation (green – preferred; orange – alternative) and two route options (orange lines) for the 400 kV powerline corridor connecting the alternative Eskom onsite substation with the existing Komsberg Main Transmission Substation (yellow) are under consideration. Numbered fossil sites in red and blue are from field-based PIAs for several WEF projects in the region. None of these sites lies within the development footprint, and therefore they do not require mitigation. Note that there has not been a palaeontological field assessment of the Great Karoo WEF (purple area).

Footer 10 / 29



3. DESCRIPTION OF THE AFFECTED ENVIRONMENT

The Maralla West and Maralla East WEF powerline and substation project area is situated in semiarid, hilly to mountainous terrain of the Klein-Roggeveldberge region in the south-western part of the Great Karoo. It lies on the eastern side of the unpaved road between the R354 and the Komsberg Pass and falls entirely within the Northern Cape (Figures 1 & 2). The area is traversed by several WNW-ESE trending uplands (e.g. Smoushoogte, Haashoogte) and is drained by several SE-flowing tributaries of the Buffelsrivier such as the Komsbergrivier and Meintjiesplaasrivier as well as a number of smaller, unnamed drainage courses. The level of bedrock exposure in the study region is highly constrained by extensive superficial deposits, especially in areas of low relief, as well as pervasive Karoo bossieveld vegetation (Central Mountain Shale Renosterveld, Koedoesberg – Moordenaars Karoo, Tanqua Wash Riviere). Representative views of the geology and topography in the present study area are given in Figures 4 to 9.

3.1. Geological context

The geology of the Maralla WEF powerline study area is outlined on the 1: 250 000 geology sheet 3220 Sutherland (Council for Geoscience, Pretoria; Theron 1983, Cole & Vorster 1999) (Figure 3) and illustrated in Figures 4 to 9 below. Geologically it lies on the gently-folded northern margin of the Permo-Triassic Cape Fold Belt (CFB) and is dominated by bedrocks of the Abrahamskraal Formation (Lower Beaufort Group, Karoo Supergroup) within the Main Karoo Basin (Johnson *et al.* 2006). Gentle folding along west-east trending fold axes of Lower Beaufort Group bedrocks is apparent within the study area. In general bedding dips are not high, however (5 to 12 degrees on geological map), and levels of tectonic deformation are usually low with little cleavage development. Several WNW-ESE or W-E trending faults cutting the Lower Beaufort Group succession can be picked out on satellite images by bush clumps and sharp bedding discontinuities but many of these are not shown on the geological map. These narrow lines may be locally associated with narrow dolerite dykes.

Only two mappable bedrock units or formations are represented within the study area. These are:

- Fluvial and lacustrine mudrocks and sandstones of the **Abrahamskraal Formation** (**Lower Beaufort Group / Adelaide Subgroup**) of Middle Permian age. These beds crop out over the great majority of the powerline study area (Pa, pale green in Figure 3). However, exposure levels of these older sedimentary bedrocks are generally very low and mainly confined to stream gullies, steeper hillslopes as well as occasional borrow pits (Figs. 4, 5 & 7).
- Narrow dykes of the Karoo Dolerite Suite of Early Jurassic age that are intruded into the Lower Beaufort Group beds along WNW-ESE trending fracture zones (Fig 8). They are only mapped in the south-western portion of the powerline study area (Jd, red lines in Figure 3) but are probably more widely occurring (cf Almond 2016f).

Levels of bedrock exposure in the Klein-Roggeveldberge region are generally very low due to the pervasive mantle of **Late Caenozoic superficial deposits** such as alluvium, colluvium (scree, hillwash), surface gravels, pedocretes (e.g. calcrete) and soils, as well as karroid bossiveld vegetation (Figs. 9). Most of these deposits are of Quaternary to Holocene age. They have not been mapped at 1: 250 000 scale within the Maralla WEF substation and powerline project area. The majority of powerline pylon foundations are likely to be excavated into relatively unfossiliferous superficial sediments rather than the underlying Beaufort Group bedrocks.

Illustrated descriptions of Lower Beaufort Group and Karoo Dolerite Suite bedrocks as well as various superficial sediments within the Maralla WEF and powerline study area – with the notable exception of the central Great Karoo WEF project area - have been given in the PIA reports listed in Section 1.4.



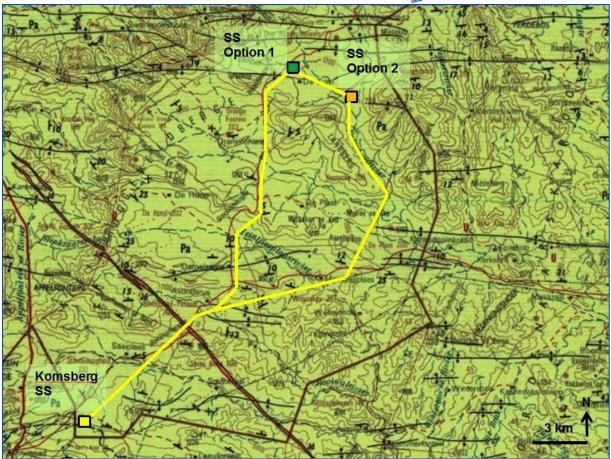


Figure 3. Extracts from the 1: 250 000 scale geology sheet 3220 Sutherland showing the location of the Maralla 400 kV powerline and on-site substation project area between Matjiesfontein and Sutherland, Northern Cape (yellow polygon) (Abstracted from geological maps published by Council for Geoscience, Pretoria). Optional sites for the Maralla Eskom onsite substation are shown in green (preferred) and orange (alternative). The two 400 kV powerline corridors to the existing Komsberg Main Transmission Substation (yellow) under consideration for each on-site substation are shown by the yellow lines.

The main mappable rock units (fm = formation) represented within the study area are:

LOWER BEAUFORT GROUP Abrahamskraal Fm (Pa, pale green)

KAROO DOLERITE SUITE Karoo dolerite (Jd, red lines)

Various Late Caenozoic superficial deposits that are not mapped at 1: 250 000 scale include alluvium, colluvium (scree deposits, hillwash), downwasted surface gravels, pedocretes (calcretes) and soils.

Footer 12 / 29





Figure 4. Hilly terrain in the Lower Beaufort Group outcrop area near the eastern site option for the on-site substation with the valley of the Komsbergrivier in the middle ground, Schalkwyskraal 204 (Maralla East WEF study area).




Figure 5. Hillslope exposures of lenticular channel sandstones and maroon overbank mudrocks of the Lower Beaufort Group (Abrahamskraal Formation) on the western face of Ruiter se Kop, Orangiefontein 203 (Soetwater WEF project area).

Footer 13 / 29






Figure 6. Thick-bedded, coarse-grained channel sandstone with typical boulder corestone weathering, Abrahamskraal Formation, Ruiter se Kop, Orangiefontein 203 (Soetwater WEF project area).




Figure 7. Hillslope and stream gulley exposures of Abrahamskraal Formation overbank mudrocks at Bakenshoogte, Standvastigheid 210 (Karusa WEF project area).

Footer 14 / 29





Figure 8. NW-SE striking dolerite dyke (c. 2.5 m thick) intruding, and slightly displacing, Abrahamskraal Formation country rocks, stream cutting on Rhebokke Fontein 209 (Karusa WEF project area).



Figure 9. Good stream bank sections through thick sandy alluvium with gravel-filled channel deposits overlying Abrahamskraal Formation bedrocks, eastern portion of Standvastigheid 210 (Karusa WEF project area).

Footer 15 / 29



4. PALAEONTOLOGICAL HERITAGE

The Great Karoo is world-famous for its rich record of terrestrial vertebrates and other fossils from the Permian, Triassic and Early Jurassic Periods in Gondwana (Rubidge 1995, MacRae 1999, Rubidge 2005, McCarthy & Rubidge 2005, Smith *et al.* 2012). The fossil record of the Klein-Roggeveld region is very poorly known by Karoo standards but our knowledge has been improved in recent years through several palaeontological impact assessments in the area (See References).

Some of the principal fossil sites recorded during the recent field studies for various WEF projects in the vicinity of the Maralla 400 kV powerline corridors under consideration are indicated on the satellite image of the project area in Figures 1 and 2. The fossil database has been abstracted from the relevant PIA reports by the author (See References) where the fossil material is illustrated and briefly described, while detailed locality data is tabulated in the report Appendices. Please note that these are *not* distribution maps of *all* fossil occurrences within the project area – most of which are not exposed at the surface – but only a representative sample of the better-preserved fossils encountered during the field assessment. Further, unrecorded fossil occurrences are to be expected elsewhere at the ground surface or in the subsurface (the majority), where they may be impacted during the construction phase of the powerline. Areas on the map that do not contain known fossil sites are therefore not necessarily fossil-free or palaeontologically-insensitive. The great majority of the fossils observed are of widely-occurring forms and are not considered to be of exceptional scientific or conservation value.

The Abrahamskraal Formation beds represented within the present powerline and substation study area broadly young towards the northeast and are provisionally assigned to the Leuuvlei and Koornplaats Members of Middle Permian age. These successions are characterised by vertebrate and other fossils of the Tapinocephalus Assemblage Zone (Loock et al. 2009, Day & Rubidge 2014) (Fig. 10). Sparse fossil remains recorded from the Lower Beaufort Group (Abrahamskraal Formation) in the vicinity of the Maralla WEF 400 kV powerline corridors are dominated by low-diversity trace fossil assemblages (invertebrate burrows, casts of reedy plant stems) and plant compressions, casts and moulds that are probably attributable to horsetail ferns. There are also a few recorded occurrences of petrified wood (mainly poorly-preserved) found as float blocks or associated with channel sandstone basal breccio-conglomerates, particularly within the Koornplaats Member. Vertebrate fossils are rare, comprising several equivocal tetrapod and lungfish burrow casts as well as a few fragmentary remains of unidentified tetrapod bones. None of the identified sites lies directly within the footprint of the on-site substation sites or the 400 kV powerline corridors under consideration and no specialist palaeontological mitigation is required in their case. No fossil remains are recorded from the pervasive Late Caenozoic superficial sediments mantling the Karoo Supergroup bedrocks in the broader study region, while the minor dolerite intrusions are unfossiliferous.

It is concluded that, as far as the WEF areas that have been surveyed in the field are concerned - *viz*. Maralla West, Maralla East, Komsberg West, Soetwater and Karusa WEF project areas - the overall palaeontological sensitivity of the 400 kV powerline and on-site substation study areas for the Maralla West and Maralla East WEF developments is low. This might well apply equally to the extensive central portions of the powerline corridors traversing the Great Karoo WEF (Farms Kentucky 206 and Wolwenkop 207). However, in the absence of any relevant field data for these farms, a uniform low palaeontological sensitivity should not be taken for granted, given the highly sporadic and largely unpredictable occurrence of scientifically important fossil sites in the Abrahamskraal Formation outcrop area. As a precautionary measure, it is therefore recommended that a specialist palaeontological field assessment of powerline sectors crossing Farms Kentucky 206 and Wolwenkop 207 be undertaken prior to construction.

Footer 16 / 29



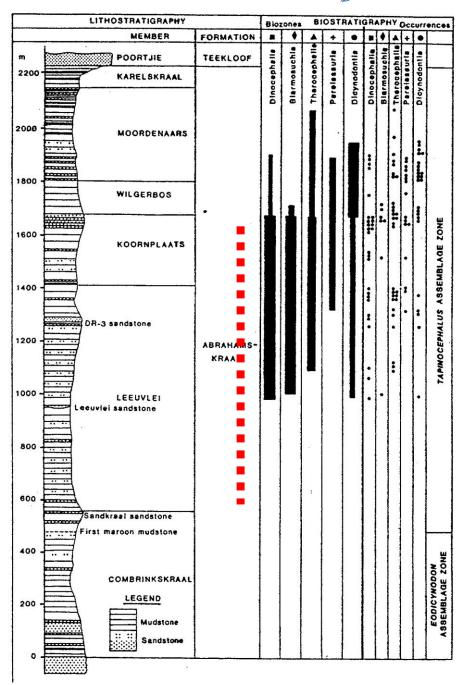


Figure 10. Chart showing the subdivision of the Abrahamskraal Formation in the western Karoo region with stratigraphic distribution of the major fossil vertebrate groups (Loock *et al.* 1994). The powerline and on-site substation study area for the Maralla East and Maralla West WEFs is underlain by Middle Permian sediments within the Leeuvlei and Koornplaats Members (red dotted bar) that are characterized by fossils of the *Tapinocephalus* Assemblage Zone.

Footer 17 / 29



5. ASSESSMENT OF IMPACTS

Given the very uniform underlying geology (and hence expected palaeontological resources), this Basic Assessment applies equally to all the on-site substation sites and 400 kV powerline corridors under consideration.

All South African fossil heritage is protected by law (South African Heritage Resources Act, 1999) and fossils may not be collected, damaged or disturbed without a permit from the relevant Provincial Heritage Resources Agency (in this case SAHRA) (See Section 1.3). The construction phase of the proposed on-site substation and 400 kV powerline will entail extensive surface clearance (notably for access roads, pylon footings) as well as excavations into the superficial sediment cover and possibly also into the underlying bedrock, albeit to a limited extent (e.g. for pylon footings). The development may adversely affect potential fossil heritage within the study area by destroying, damaging, disturbing or permanently sealing-in fossils preserved at or beneath the surface of the ground that are then no longer available for scientific research or other public good. The operational and decommissioning phases of the substation and powerline are very unlikely to involve further adverse impacts on local palaeontological heritage and are therefore not separately assessed here.

5.1. Impact assessment for the construction phase

This assessment (See Table 1) refers to impacts on fossil heritage preserved at or beneath the ground surface within the footprint of the Maralla WEF on-site substation and associated 400 kV powerline during the construction phase, mainly due to surface clearance and excavation activities. It is noted that surface clearance for lengthy access roads associated with new powerlines is likely to have greater impact on fossil heritage than the intermittent, shallow excavations for pylon footings. Such impacts on fossil heritage are *limited to the site* (development footprint) and are generally *direct*, negative and of permanent effect (non-reversible). While fossils of some sort (including microfossils, invertebrate trace fossils and plant debris) are of widespread occurrence within the project area, unique or scientifically-important fossils are very scarce indeed here, even where bedrock exposure levels are locally high. It is concluded that, pending new field data from the Great Karoo WEF project area, impacts on scientifically important palaeontological heritage resources are improbable and of minor magnitude since (1) significant fossil sites are unlikely to be affected and (2) in many cases these impacts can be mitigated. The overall impact significance during the construction phase of the substation and powerline infrastructure without mitigation is rated as LOW in terms of palaeontological heritage resources. Should the proposed mitigation measures outlined in Section 6 below be fully implemented, the impact significance would remain low. However, residual negative impacts such as the inevitable loss of fossil heritage would be partially offset by an improved understanding of Karoo fossil heritage which is considered a positive impact.

There are no objections on palaeontological heritage grounds to authorisation of the proposed Maralla WEF on-site substation and associated 400 kV powerline developments. Given the overall low impact significance of the broader project area, and the paucity of high-sensitivity fossil sites recorded here, there are no suggested modifications on palaeontological heritage grounds to the proposed siting of the Eskom on-site substation and associated 400 kV powerline. Likewise, there is no preference on palaeontological grounds for one or other of the two sites under consideration for the on-site Eskom substation, or for the western or eastern powerline corridors associated with each substation site.

Confidence levels for this assessment are rated as medium to low. A number of palaeontological field studies have recently been carried out within the broader Klein-Roggeveld study region, including the Maralla West WEF and Maralla West WEF study areas (See References). However, the lack of pertinent palaeontological field data from the Great Karoo WEF project area traversed by substantial sectors of the powerline corridors under consideration (Figs. 1 & 2) adds a considerable degree of uncertainty to this analysis.

Footer 18 / 29



The impact assessment for the **No-Go Option** considers future impacts on local fossil heritage that are likely to occur in the absence of WEF powerline and on-site substation development, using the present status of fossil heritage in the area as a baseline. Destruction of near-surface or surface fossil material by natural bedrock weathering and erosion will be partially counterbalanced by on-going exposure of fresh fossil material by erosion. Improvements in our understanding of palaeontology of the area (a possible positive impact) will depend on whether or not field-based academic or impact studies are carried out here, which is inherently unpredictable (There is an on-going research project on the palaeontology of the SW Karoo by Wits University).

Potential Impact		Extent (E)	Duration (D)	Magnitude (M)	Probability (P)		gnificance E+D+M)*P)	Status (+ve or -ve)	Confidence
	Nature of impact:	Disturbance, damage or destruction of fossils (direct, negative impacts) preserved at or beneath the ground development footprint during the construction phase, mainly due to surface clearance or excavation							
	Without Mitigation	1	5	2	2	16	Low	-	Low to Medium
	degree to which impact can be reversed:		Irreversible						
	degree of impact on irreplaceable resources:	Minor							
	Mitigation Measures	Kentucky 206 footprint is ap • Monitoring material (e.g. • Safeguardin ECO, followed fossil finds by sedimentolog	and Wolwenk oproved. of all surface of bones, teeth, g of chance for d by reporting a qualified pa	op 207. Report learance and s fossil wood) o ssil finds (prefi of finds to SAH alaeontologist, c).Curation of fo	to be submitted ubstantial excaption an on-going learnably in situl (IRA. Recording together with	d to SAHRA for vations (>1 m pasis during th during the con- and judicious pertinent cont vithin an appro-	erline corridor sector or comment before fir deep) by the ECO for e construction phase struction phase by the sampling of significar textual data (stratigra oved repository (musi	fossil e responsible nt chance phy,	
	With Mitigation	1	5	2	2	16	Low	-	Medium

Table 1: Assessment of anticipated impacts on palaeontological heritage resources for the proposed Esizayo WEF Eskom on-site substation and associated 400 kV powerline (construction phase). This assessment applies equally to both substation sites as well as the alternative western and eastern powerline corridors under consideration.

5.2. Assessment of cumulative impacts (construction phase)

Cumulative impacts inferred for the various alternative energy developments in the Klein-Roggeveld region between Matjiesfontein and Sutherland have been previously assessed by Almond (2016i) on the basis of desktop and field-based palaeontological impact assessment reports for these projects, the great majority of which were submitted by the present author (See references provided below and SAHRIS website). The projects concerned lie within a radius of some 50-70 km of the Maralla WEF project area. Relevant published palaeontological literature for the region has also been taken into account (e.g. Loock et al. 1994). This assessment applies only to the construction phases of the WEF powerline and on-site substation developments, since significant additional impacts on palaeontological heritage during the operational and de-commissioning phases are not anticipated.

In all the strictly *relevant* field-based palaeontological studies in the Klein-Roggeveld region the palaeontological sensitivity of the project area and the palaeontological heritage impact significance for the developments concerned has been rated as low. In all cases it was concluded by the author that, despite the undoubted occurrence of scientifically-important fossil remains (notably fossil vertebrates, vertebrate trackways and burrows, petrified wood), the overall impact significance of the proposed developments was low because the probability of significant impacts on scientifically important, unique or rare fossils was slight. While fossils do indeed occur within some of the formations present, they tend to be sparse – especially as far as fossil vertebrates are concerned -

Footer 19 / 29



while the great majority represent common forms that occur widely within the outcrop areas of the rock units concerned.

Cumulative impacts for the Maralla WEF Eskom on-site substation and associated 400 kV powerline in the context of comparable alternative energy projects proposed or authorised in the Klein-Roggeveld region are assessed in Table 2. It is concluded that the cumulative impact significance of the proposed new developments and other regional projects is *low* (*negative*), *provided* that the proposed monitoring and mitigation recommendations made for all these various projects are followed through. Unavoidable residual negative impacts may be partially offset by the improved understanding of Karoo palaeontology resulting from appropriate professional mitigation. This is regarded as a *positive* impact for Karoo palaeontological heritage. However, *without* mitigation the magnitude of cumulative (negative, direct) impacts of such a large number of WEFs affecting the same (albeit sparsely) fossiliferous rock successions would be significantly higher and probable. The cumulative impact significance without mitigation is accordingly assessed as *medium*.

Potential Impact		Extent (E)	Duration (D)	Magnitude (M)	Probability (P)		nificance E+D+M)*P)	Status (+ve or -ve)	Confidence	
	Nature of impact:		Disturbance, damage or destruction of fossils (direct, negative impacts) preserved at or beneath the ground su development footprint during the construction phase, mainly due to surface clearance or excavation as							
	Without Mitigation	3	5	4	3	36	Medium		Medium	
	degree to which impact can be reversed:		Irreversible							
	degree of impact on irreplaceable resources:		Low							
	Mitigation Measures	Monitoring of all surface clearance and substantial excavations (>1 m deep) by the ECO for fossil material (e.g. bones, teeth, fossil wood) on an on-going basis during the construction phase. Safeguarding of chance fossil finds (preferably in situ) during the construction phase by the responsible ECO, followed by reporting of finds to SAHRA. Recording and judicious sampling of significant chance fossil finds by a qualified palaeontologist, together with pertinent contextual data (stratigraphy, sedimentology, taphonomy). Curation of fossil material within an approved repository (museum / university fossil collection) by a qualified palaeontologist.								
	With Mitigation	3	5	2	2	20	Low) * !	Medium	

Table 2: Assessment of anticipated cumulative impacts on palaeontological heritage resources for the proposed Maralla WEF Eskom on-site substation and associated 400 kV powerline in the context of numerous other alternative developments in the region (construction phase).

6. MITIGATION AND MANAGEMENT MEASURES

In the absence of any palaeontological field data for the Farms Kentucky 206 and Wolwenkop 207, it is recommended that a specialist palaeontological field assessment of powerline sectors crossing these land parcels be undertaken prior to construction. A PIA report should be submitted to SAHRA for comment before the powerline footprint is finalised and approved.

Given the scarcity of scientifically-important, unique fossil heritage recorded within the on-site substation and remainder of the powerline study area, no further specialist palaeontological studies or mitigation are recommended for these portions of the development, pending the potential discovery of significant new fossils before or during the construction phase.

The following general palaeontological mitigation measures apply to the construction phase (See Table 3):

Footer 20 / 29



- Monitoring of all surface clearance and substantial excavations (>1 m deep) by the ECO for fossil material (e.g. bones, teeth, fossil wood) on an on-going basis during the construction phase.
- Safeguarding of chance fossil finds (preferably *in situ*) during the construction phase by the responsible ECO, followed by reporting of finds to SAHRA.
- Recording and judicious sampling of significant chance fossil finds by a qualified palaeontologist, together with pertinent contextual data (stratigraphy, sedimentology, taphonomy) (Phase 2 mitigation).
- Curation of fossil material within an approved repository (museum / university fossil collection) and submission of a Phase 2 palaeontological heritage report to SAHRA by a qualified palaeontologist.

Mitigation of significant chance fossil finds reported by the ECO would involve the recording, sampling and / or collection of fossil material and associated geological data by a professional palaeontologist during the construction phase of the development. The palaeontologist concerned with potential mitigation work (Phase 2) would need a valid fossil collection permit from SAHRA and any material collected would have to be curated in an approved depository (e.g. museum or university collection). All palaeontological fieldwork and reporting should meet the minimum standards outlined by SAHRA (2013).

Significant further impacts on palaeontological heritage resources are not anticipated during the planning, operational, decommissioning and rehabilitation phases of the substation and powerline so no further mitigation or management measures in this respect are proposed here.

These monitoring and mitigation requirements should be incorporated into the Environmental Management Programme (EMPr) for the proposed electrical infrastructure and also included as conditions for authorisation of the development projects.

Footer 21 / 29



Table 3 (following pages): Recommended mitigation and management measures concerning palaeontological heritage for the Maralla WEF on-site Eskom Substation and 400 kV powerline.

Footer 22 / 29



ACTIVITY	MITIGATION AND MANAGEMENT MEASURE	RESPONSIBLE PERSON	APPLICABLE DEVELOPMENT PHASE	INCLUDE AS CONDITION OF AUTHORISATION	MONITORING REQUIREMENTS
Design of powerline footprint	Pre-construction specialist palaeontological survey of unstudied powerline corridor sectors on Farms Kentucky 206 and Wolwenkop 207. Report to be submitted to SAHRA for comment before final powerline footprint is approved.	& Specialist Palaeontologist	Planning	Yes	Submission of palaeontological field report to SAHRA for comment before powerline footprint is finalised.
Surface clearance & substantial excavations (> 1 m deep)	Monitoring of all surface clearance and substantial excavations (>1 m deep) for fossil material (e.g. bones, teeth, fossil wood)	ECO	Construction	Yes	Inspect cleared ground and excavations for fossil remains. On-going, throughout construction phase
Surface clearance & substantial excavations (> 1 m deep)	Safeguarding of chance fossil finds (preferably <i>in situ</i>), followed by reporting of finds to SAHRA.	ECO	Construction	Yes	Define and secure fossil site with security tape. Report finds at earliest opportunity to SAHRA
Surface clearance & substantial excavations (> 1 m deep)	Recording and judicious sampling of significant chance fossil finds by a qualified palaeontologist, together with pertinent contextual data (stratigraphy, sedimentology, taphonomy).	Professional palaeontologist	Construction	Yes	Following consultation over chance fossil finds with SAHRA and professional palaeontologist



ACTIVITY	MITIGATION AND MANAGEMENT MEASURE	RESPONSIBLE PERSON	APPLICABLE DEVELOPMENT PHASE	INCLUDE AS CONDITION OF AUTHORISATION	MONITORING REQUIREMENTS
Surface clearance & substantial excavations (> 1 m deep)	Curation of fossil material within an approved repository (museum / university fossil collection). Submission of Phase 2 palaeontological heritage report to HWC / SAHRA.	Professional palaeontologist	Construction	Yes	Following Phase 2 palaeontological mitigation

Footer 24 / 29



7. CONCLUSIONS

The Middle Permian sedimentary Karoo bedrocks in the Klein-Roggeveld study region (Abrahamskraal Formation, Lower Beaufort Group) have yielded scientifically-important fossils of petrified wood, tetrapod (terrestrial vertebrate) and lungfish burrows and trackways *plus* very rare skeletal remains of the *Tapinocephalus* Assemblage Zone, but well-preserved fossils are very sparsely distributed. The Abrahamskraal Formation bedrocks are extensively covered by Late Caenozoic superficial sediments (*e.g.* scree, gravelly soils) that are usually unfossiliferous.

A large portion of the study area for the present WEF electrical infrastructure project has already been palaeontologically surveyed, *viz.* the Maralla West WEF, Maralla East WEF, Komsberg West WEF, Soetwater WEF and Karusa WEF project areas. There are no known fossil sites within either of the alternative Maralla WEF on-site substation sites and 400 kV powerline corridors falling within these surveyed areas. However, palaeontological field data for the Farms Kentucky 206 and Wolvenkop 207 (Great Karoo WEF project area) is outstanding, so the considerable portions of powerline corridor traversing these two land parcels cannot reasonably be assessed at present. Confidence levels for this desktop impact assessment are consequently rated as medium to low.

It is concluded that, as far as the WEF areas that have been surveyed in the field are concerned, the overall palaeontological sensitivity of the 400 kV powerline and on-site substation study areas for the Maralla West and Maralla East WEF developments is low. This might well apply equally to the extensive central portions of the powerline corridors traversing the Great Karoo WEF that are also underlain by Abrahamskraal Formation bedrocks. However, in the absence of any palaeontological field data for this substantial central area, a uniform low palaeontological sensitivity should not be taken for granted, given the highly sporadic and largely unpredictable occurrence of scientifically important fossil sites in the Abrahamskraal Formation outcrop area. As a precautionary measure, it is therefore recommended that a specialist palaeontological field assessment of powerline sectors that cross Farms Kentucky 206 and Wolwenkop 207 be undertaken prior to construction.

Pending new palaeontological field data from Kentucky 206 and Wolvenkop 207, the impact significance of the construction phase of the proposed on-site substation and powerline for the Maralla WEF is assessed as LOW (negative) in terms of palaeontological heritage resources. This is a consequence of (1) the paucity of irreplaceable, unique or rare fossil remains within the study area as well as (2) the extensive superficial sediment cover overlying most potentially-fossiliferous bedrocks here. This assessment applies equally to the two substation sites and various associated powerline corridors under consideration here. Significant further impacts during the operational and de-commissioning phases of the electrical infrastructure are not anticipated. There are therefore no preferences on palaeontological heritage grounds for any particular layout among the various substation and powerline options under consideration. The no-go alternative (*i.e.* no development) will have a low (neutral) impact on palaeontological heritage.

Cumulative impacts on palaeontological heritage resources that are anticipated as a result of the numerous alternative energy developments currently proposed or authorised for the Klein-Roggeveldberge region, including the Maralla West and Maralla East WEFs and their electrical infrastructure, are predicted to be low (negative), provided that the proposed monitoring and mitigation recommendations made for these various projects are followed through (Almond 2016i). Without mitigation, cumulative impacts resulting from the large number of alternative projects in the Klein-Roggeveld region are anticipated to be of medium significance.

There are no fatal flaws in the Maralla WEF grid connection infrastructure development proposals as far as fossil heritage is concerned. *Provided that* the recommendations for palaeontological monitoring and mitigation (See Section 6 of this report) are followed through, including a field survey of powerline corridor sectors on Kentucky 206 and Wolvenkop 207 and any further specialist recommendations arising therefrom, there are no objections on palaeontological heritage grounds to authorisation of the proposed on-site substation and 400 kV powerline. In the case of land parcels that have already been surveyed for fossil remains to date further specialist palaeontological



mitigation is not recommended for this project, pending the potential discovery of substantial new fossil remains during construction.

The following general recommendations concerning conservation and management of palaeontological heritage resources apply. The Environmental Control Officer (ECO) responsible for the Maralla WEF grid connection developments should be made aware of the potential occurrence of scientifically-important fossil remains within the development footprint. During the construction phase all major clearance operations (e.g. for new access roads, pylon footings) and deeper (> 1 m) excavations should be monitored for fossil remains on an on-going basis by the ECO. Should substantial fossil remains - such as vertebrate bones and teeth, or petrified logs of fossil wood - be encountered at surface or exposed during construction, the ECO should safeguard these, preferably in situ. They should then alert the relevant provincial heritage management authority as soon as possible - i.e. SAHRA (Contact details: Dr Ragna Redelstorff, SAHRA, P.O. Box 4637, Cape Town 8000. Tel: 021 202 8651. Email: rredelstorff@sahra.org.za). This is to ensure that appropriate action (i.e. recording, sampling or collection of fossils, recording of relevant geological data) can be taken by a professional palaeontologist at the developer's expense.

8. ACKNOWLEDGEMENTS

Ms Ashlea Strong of WSP | Parsons Brinckerhoff, Environment & Energy, Africa, Bryanston is thanked for commissioning this study, for providing the necessary background information, and for editorial input. I am, as always, especially grateful to Madelon Tusenius, Hedi Stummer and Erwin Stummer for companionship, for logistical assistance in the field, and – most of all - for finding fossils.

9. REFERENCES

ALMOND, J.E. 2005. Palaeontological scoping report: Proposed golf estate, Sutherland, Northern Cape, 10 pp. Natura Viva cc, Cape Town.

ALMOND, J.E. 2008a. Fossil record of the Loeriesfontein sheet area. Unpublished report for the Council for Geoscience, Pretoria, 32pp.

ALMOND, J.E. 2008b. Palaeozoic fossil record of the Clanwilliam sheet area. Unpublished report for the Council for Geoscience, Pretoria, 49pp.

ALMOND, J.E. 2010a. Eskom Gamma-Omega 765kV transmission line: Phase 2 palaeontological impact assessment. Sector 1, Tanqua Karoo to Omega Substation (Western and Northern Cape Provinces), 95 pp + appendix. Natura Viva cc, Cape Town.

ALMOND, J.E. 2010b. Palaeontological impact assessment: desktop study – Proposed Suurplaat wind energy facility near Sutherland, Western Cape, 33 pp. Natura Viva cc, Cape Town.

ALMOND, J.E. 2010c. Proposed Mainstream wind farm to the southeast of Sutherland, Northern Cape and Western Cape Provinces. Palaeontological impact assessment: pre-scoping desktop study, 19 pp. Natura Viva cc, Cape Town.

ALMOND, J.E. 2010d. Proposed Mainstream wind farm at Konstabel near Touwsrivier, Laingsburg Magisterial District, Western Cape. Palaeontological impact assessment: pre-scoping desktop study, 19 pp. Natura Viva cc, Cape Town.

Footer 26 / 29



ALMOND, J.E. 2011. Proposed photovoltaic solar energy facility on the farm Jakhals Valley (RE/99) near Sutherland, Karoo Hoogland Municipality, Northern Cape Province. Palaeontological specialist study: combined desktop and field assessment, 34 pp. Natura Viva cc, Cape Town.

ALMOND, J.E. 2013. Proposed Spitskop Wind Energy Facility, Somerset East and Albany Magisterial Districts, Eastern Cape Province. Palaeontological specialist study: combined desktop & field-based assessment, 81 pp. Natura Viva cc, Cape Town.

ALMOND, J.E. 2014. Proposed Karreebosch Wind Farm (Roggeveld Phase 2) near Sutherland, Northern Cape Province. Palaeontological heritage assessment: combined desktop & field-based study, 63 pp. Natura Viva cc, Cape Town.

ALMOND, J.E. 2015a. Proposed Perdekraal East Wind & Solar Renewable Energy Facility near Touwsrivier, Ceres Magisterial District, Western Cape Province. Palaeontological impact assessment: field study, 68 pp. Natura Viva cc, Cape Town.

ALMOND, J.E. 2015b. Proposed expansion of the existing Komsberg Main Transmission Substation on Farm Standvastigheid 210 near Sutherland, Northern Cape Province. Paleontological heritage assessment: combined desktop & field-based study (basic assessment), 39 pp. Natura Viva cc, Cape Town.

ALMOND, J.E. 2015c. Authorised Karusa Wind Farm near Sutherland, Namaqua District Municipality, Northern Cape Province. Palaeontological heritage assessment: combined desktop & field-based study, 57 pp. Natura Viva cc, Cape Town.

ALMOND, J.E. 2015d. Authorised Soetwater Wind Farm near Sutherland, Namaqua District Municipality, Northern Cape Province. Palaeontological heritage assessment: combined desktop & field-based study, 57 pp. Natura Viva cc, Cape Town.

ALMOND, J.E. 2015e. Komsberg East Wind Energy Facility near Sutherland, Laingsburg District, Western Cape. Palaeontological scoping assessment: combined desktop and field-based study, 51 pp. Natura Viva cc, Cape Town.

ALMOND, J.E. 2015f. Komsberg West Wind Energy Facility near Sutherland, Laingsburg and Sutherland Districst, Western and Northern Cape. Palaeontological scoping assessment: combined desktop and field-based study, 55 pp. Natura Viva cc, Cape Town.

ALMOND, J.E. 2015g. Proposed Gunstfontein Wind Energy Facility near Sutherland, Karoo Hoogland Local Municipality, Northern Cape Province. Palaeontological heritage assessment: combined desktop & field-based study, 62 pp. Natura Viva cc, Cape Town.

ALMOND, J.E. 2016a. Square Kilometre Array (SKA) core and Phase 1 development area, Great Karoo, Northern Cape - palaeontological heritage, 38 pp. Natura Viva cc, Cape Town.

ALMOND, J.E. 2016b. Proposed Rietkloof Wind Energy Facility near Laingsburg, Laingsburg District, Western Cape Province. Palaeontological heritage assessment: combined desktop & field-based study, 82 pp. Natura Viva cc, Cape Town.

ALMOND, J.E. 2016c. Proposed Brandvalley Wind Energy Facility near Laingsburg, Western and Northern Cape Provinces. Palaeontological heritage assessment: combined desktop & field-based study, 69 pp. Natura Viva cc, Cape Town.

ALMOND, J.E. 2016d. Esizayo Wind Energy Facility near Laingsburg, Western Cape: palaeontological heritage. Scoping report, 7 pp. Natura Viva cc, Cape Town.

ALMOND, J.E. 2016e. Maralla Wind Energy Facility near Sutherland, Northern Cape and Western Cape: palaeontological heritage. Scoping report, 8 pp. Natura Viva cc, Cape Town.

Footer 27 / 29



ALMOND, J.E. 2016f. Esizayo Wind Energy Facility near Laingsburg, Central Karoo District Municipality, Western Cape: palaeontological heritage assessment, 63 pp. Natura Viva cc, Cape Town.

ALMOND, J.E. 2016g. Proposed 400 kV powerline connection for the Esizayo Wind Energy Facility near Laingsburg, Central Karoo District Municipality, Western Cape: palaeontological heritage basic assessment, 28 pp. Natura Viva cc, Cape Town.

ALMOND, J.E. 2016h. Maralla West Wind Energy Facility near Sutherland, Sutherland Magisterial District, Northern Cape: palaeontological heritage assessment, 51 pp. Natura Viva cc, Cape Town.

ALMOND, J.E. 2016i. Maralla East Wind Energy Facility near Sutherland, Sutherland & Laingsburg Magisterial Districts, Northern & Western Cape: palaeontological heritage assessment, 64 pp. Natura Viva cc, Cape Town.

ALMOND, J.E. & PETHER, J. 2008a. Palaeontological heritage of the Western Cape. Interim SAHRA technical report, 20 pp. Natura Viva cc., Cape Town.

ALMOND, J.E. & PETHER, J. 2008b. Palaeontological heritage of the Northern Cape. Interim SAHRA technical report, 124 pp. Natura Viva cc., Cape Town.

COLE, D.I. & VORSTER, C.J. 1999. The metallogeny of the Sutherland area, 41 pp. Council for Geoscience, Pretoria.

DAY, M.O. & RUBIDGE, B.S. 2014. A brief lithostratigraphic review of the Abrahamskraal and Koonap formations of the Beaufort group, South Africa: towards a basin-wide stratigraphic scheme for the Middle Permian Karoo. Journal of African Earth Sciences 100, 227-242.

HERITAGE WESTERN CAPE (2016). Guide for minimum standards for archaeology and palaeontology reports submitted to Heritage Western Cape, 5pp. Approved: HWC Council June 2016.

JOHNSON, M.R., VAN VUUREN, C.J., VISSER, J.N.J., COLE, D.I., WICKENS, H. DE V., CHRISTIE, A.D.M., ROBERTS, D.L. & BRANDL, G. 2006. Sedimentary rocks of the Karoo Supergroup. In: Johnson. M.R., Anhaeusser, C.R. & Thomas, R.J. (eds.) The geology of South Africa, pp. 461-499. Geological Society of South Africa, Johannesburg & the Council for Geoscience, Pretoria.

KITCHING, J.W. 1977. The distribution of the Karroo vertebrate fauna, with special reference to certain genera and the bearing of this distribution on the zoning of the Beaufort beds. Memoirs of the Bernard Price Institute for Palaeontological Research, University of the Witwatersrand, No. 1, 133 pp (incl. 15 pls).

LOOCK, J.C., BRYNARD, H.J., HEARD, R.G., KITCHING, J.W. & RUBIDGE, B.S. 1994. The stratigraphy of the Lower Beaufort Group in an area north of Laingsburg, South Africa. Journal of African Earth Sciences 18: 185-195.

MACRAE, C. 1999. Life etched in stone. Fossils of South Africa, 305 pp. The Geological Society of South Africa, Johannesburg.

McCARTHY, T. & RUBIDGE, B. 2005. The story of Earth and life: a southern African perspective on a 4.6-billion-year journey. 334pp. Struik, Cape Town.

Footer 28 / 29



MILLER, D. 2011. Roggeveld Wind Farm: palaeontology study, 7 pp. Appendix to Archaeological, Heritage and Paleontological Specialist Report prepared by ACO Associates, St James.

RUBIDGE, B.S. (Ed.) 1995. Biostratigraphy of the Beaufort Group (Karoo Supergroup). South African Committee for Biostratigraphy, Biostratigraphic Series No. 1., 46 pp. Council for Geoscience, Pretoria.

RUBIDGE, B.S. 1995. Biostratigraphy of the *Eodicynodon* Assemblage Zone. Pp. 3 to 7 *in* Biostratigraphy of the Beaufort Group (Karoo Supergroup). South African Committee for Biostratigraphy, Biostratigraphic Series No. 1., 46 pp. Council for Geoscience, Pretoria.

RUBIDGE, B.S. 2005. Re-uniting lost continents – fossil reptiles from the ancient Karoo and their wanderlust. 27th Du Toit Memorial Lecture. South African Journal of Geology 108, 135-172.

SAHRA 2013. Minimum standards: palaeontological component of heritage impact assessment reports, 15 pp. South African Heritage Resources Agency, Cape Town.

SMITH, R., RUBIDGE, B. & VAN DER WALT, M. 2012. Therapsid biodiversity patterns and paleoenvironments of the Karoo Basin, South Africa. Chapter 2 pp. 30-62 in Chinsamy-Turan, A. (Ed.) Forerunners of mammals. Radiation, histology, biology. xv + 330 pp. Indiana University Press, Bloomington & Indianapolis.

THERON, J.N. 1983. Die geologie van die gebied Sutherland. Explanation of 1: 250 000 geological Sheet 3220, 29 pp. Council for Geoscience, Pretoria.

THERON, J.N., WICKENS, H. DE V. & GRESSE, P.G. 1991. Die geologie van de gebied Ladismith. Explanation of Sheet 3320. 99 pp. Geological Survey / Council for Geoscience, Pretoria.

VAN DER WALT, M., DAY, M., RUBIDGE, B., COOPER, A.K. & NETTERBERG, I. 2010. A new GIS-based biozone map of the Beaufort Group (Karoo Supergroup), South Africa. Palaeontologia Africana 45, 1-5.

Footer 29 / 29