# Phase 1 Heritage Impact Assessment of proposed installation of a new 19 ha irrigation pivot on the farm Reliance no. 347 near Griekwastad, Northern Cape

Province.

Report prepared by Palaeo Field Services PO Box 38806, Langenhovenpark 9330 20 February 2018

### Summary

A Phase 1 Heritage Impact Assessment was carried out for the proposed installation of new 19 ha irrigation pivot and associated infrastructure on the farm Reliance no. 347, located about 11 km northwest of Griekwastad in the Northern Cape Province. The terrain as a whole is capped by a thick mantle of aeolian sand that appears to be superficially sterile in terms of Stone Age cultural remains. There are no indications of prehistoric structures or rock art within the footprint area. There is also no aboveground evidence of informal graves or historically significant structures older than 60 years within the confines of the footprint. The study area is located within a historically as well as prehistorically significant landscape. However, the field assessment indicates that the proposed pivot development will primarily affect geologically recent soils in the form of well-developed wind-blown sand. The base of the aeolian Kalahari Group sands, which cover vast areas in the region, have previously produced localized densities of Early and Middle Stone Age artifacts, but given that pivot farming largely effect the uppermost soil layer, impact on potentially intact Stone Age archaeological remains within the footprint is considered unlikely. Given the nature of the proposed development (installation of aboveground pivots), the terrain is not considered archaeologically vulnerable and is assigned a site rating of Generally Protected C.

# **Table of Contents**

Summary	2
Introduction	4
Description of the Affected Area	4
Background	4
Field Assessment	5
Impact Statement and Recommendation	6
References	6
Tables & Figures	8

# Introduction

A Phase 1 Heritage Impact Assessment was carried out for the proposed installation of new 19 ha irrigation pivot and associated infrastructure on the farm Reliance no. 347, located about 11 km northwest of Griekwastad in the Northern Cape Province. (**Fig. 1 & 2**). The extent of the proposed development (over 5000  $m^2$ ) falls within the requirements for a Heritage Impact Assessment (HIA) as required by Section 38 (Heritage Resources Management) of the South African National Heritage Resources Act (Act No. 25 of 1999). The site visit and subsequent assessment took place in November 2013. The task involved identification of possible archaeological and paleontological sites or occurrences in the proposed zone, an assessment of their significance, possible impact by the proposed development and recommendations for mitigation where relevant.

#### Methodology

The heritage significance of the affected area was evaluated through a desktop study and carried out on the basis of existing field data, database information, published literature and maps. This was followed up with a field assessment by means of a pedestrian survey and investigation of all exposed sections within the footprint. A Garmin Etrex Vista GPS hand model (set to the WGS 84 map datum) and a digital camera were used for recording purposes.

Site significance classification standards prescribed by SAHRA (2005) were used to indicate overall significance and mitigation procedures where relevant (**Table 1**).

# **Description of the Affected Area**

Maps: 1:50 000 topographical map 2823 CA Pretoriusvlei and 2823 CC Griekwastad Wes.

Site Centroid Coordinates: 28°44'57.58"S 23°12'31.58"E

The site covers 19 ha of flat, open terrain of the farm Reliance no 347 situated about 11 km northwest Griekwastad in Griqualand West (**Fig. 3 & 4**).

# Background

#### Palaeontology

The Transvaal Supergroup consists of two major units in Griqualand West, namely the Ghaap and Postmasburg Groups. These 2.67 Ga to 2.07 Ga old successions developed on a continental platform and consists of a series of carbonates, iron formations and siliclastic rocks as well as a minor volcanic component (Beukes 1978). According to the 1 : 250 000 scale geological map 2822 Postmasburg and more recent delineations (Harding 2004), the study area falls within an outcrop area of Ghaap Group strata made up of banded ironstone, amphibolites (metamorphic rock) and flat-pebble conglomerate (*Vak*, Asbestos Hills Subgroup) and considered to be of moderate palaeontological significance (**Fig. 5**). Superficial deposits are made up of surface limestones that are capped by well-developed, reddish-brown wind-blown sands.

#### Archaeology

Archaeological records and historical eyewitness accounts show evidence of Bushman hunter-gatherer and Khoi herder occupation in the region prior to European settlement (Sampson 1972; Elphick 1977) while early travelers frequently encountered Koranna, Griqua and Bushmen groups in the region (Burchell 1824; Skead 2009) (**Fig. 6 & 7**). At Dikbosch between Kimberley and Griekwastad, a rock shelter located in travertine deposits of the Ghaap Plateau, has yielded LSA artefacts associated with faunal remains. Iron Age occupation is absent from the region as the most southerly distribution of Iron Age settlement in the northern Cape was limited to north of the Orange River by the end of 18<sup>th</sup> century (Maggs 1974; Humphreys 1976). Historical evidence suggest that the most southerly distribution of Late Iron Age Tswana settlements in the region during the 18<sup>th</sup> century AD ranged between the Langeberge and what is known today as Witsand (Humphreys 1976). The farm Nokanna, situated about 35 km north of Witsand, equates with the former BaTlaping capital of Nokaneng (Maingard 1933).

The town of Griekwastad was formerly the Klaarwater station of the London Missionary Society, founded in 1802. It was renamed Griquatown in 1813 by the Reverend John Campbell (1766-1840), missionary of the London Missionary Society.

# **Field Assessment**

The field assessment indicates that the study is capped by a thick mantle of (Kalahari Group) aeolian sand of >1.5 m in depth, that appears to be superficially sterile in terms of Stone Age cultural remains (**Fig. 8**). There are no indications of prehistoric structures or rock art within the footprint area. There is also no aboveground evidence

of informal graves or historically significant structures older than 60 years within the confines of the footprint.

## **Impact Statement and Recommendation**

The study area is located within a historically as well as prehistorically significant landscape. However, the field assessment indicates that the proposed pivot development will primarily affect geologically recent soils in the form of well-developed wind-blown sand. The base of aeolian Kalahari Group sands, which cover vast areas in the region, have previously produced localized densities of Early and Middle Stone Age artifacts, but given the apparently sterile condition of the test pits and the fact that pivot farming largely effect the uppermost soil layer, impact on potentially intact Stone Age archaeological remains within the footprint is considered very low. Given the nature of the proposed development (installation of aboveground pivots), the terrain is not considered archaeologically vulnerable and is assigned a site rating of Generally Protected C (**Table 1**).

## References

Beukes N.J. 1978 Die Karbonaatgesteentes ae Ysterformasies van die Ghaap Groep van die Transvaal Supergroep in Noord-Kaapland. Unpublished PhD – thesis. Rand Afrikaans University, Johannesburg, pp 580.

Burchell, W.J. 1824. *Travels in the interior of southern Africa*, Vol 2. London. Longman, Hurst, Ries, Orme, Brown & Green. 688pp.

Elphick, R., 1977. *Kraal and Castle: Khoikhoi and the founding of White South Africa*. London. Yale University Press.

Harding 2004. Origin of the Zeekoebaart and Nauga East high-grade iron ore deposits, Northern Cape Province, South Africa. Unpublished MSc – thesis. Rand Afrikaans University, Johannesburg, pp 126.

Humphreys, A.J.B. 1976. Note on the Southern Limits of Iron Age Settlement in the Northern Cape. South African Archaeological Bulletin 31 (121/122): 54-57.

Humphreys, A.J.B. 1982. Cultural Material from Burials on the Farm St. Clair, Douglas Area, Northern Cape. *South African Archaeological Bulletin*, 37 (136) 68-70. Maggs, T. M. O'C. 1974. Early Farming communities on the southern highveld: a survey of Iron Age settlement. Unpublished Ph.D. thesis, University of Cape Town. Maingard, L.F. 1933. The Brikwa and the ethnic origins of the BaTlaping. *South African Journal of Science* 30, 597 – 602.

Sampson C.G. 1972. The Stone Age Industries of the Orange River Scheme and South Africa. Memoir of National Museum, Bloemfontein. 6: 1 - 283.

Skead, C.J. 2009. Historical plant incidence in southern Africa. A collection of early travel records in southern Africa. *Strelitzia* 24, 394 pp. Pretoria. SANBI.

Van Riet Lowe, C. 1941. Prehistoric art in South Africa. Archaeological Series 5. Bureau of Archaeology. Government Printer. Pretoria. 38pp.

#### DECLARATION OF INDEPENDENCE

I, Lloyd Rossouw, declare that I act as an independent specialist consultant. I do not have or will not have any financial interest in the undertaking of the activity other than remuneration for work as stipulated in the terms of reference. I have no interest in secondary or downstream developments as a result of the authorization of this project.

Sonh)

20 / 02 / 2018

# **Tables & Figures**

Field Rating	Grade	Significance	Mitigation
National	Grade 1	-	Conservation;
Significance (NS)			national site
			nomination
Provincial	Grade 2	-	Conservation;
Significance (PS)			provincial site
			nomination
Local Significance	Grade 3A	High significance	Conservation;
(LS)			mitigation not
			advised
Local Significance	Grade 3B	High significance	Mitigation (part of
(LS)			site should be
			retained)
Generally Protected	-	High/medium	Mitigation before
A (GP.A)		significance	destruction
Generally Protected	-	Medium	Recording before
B (GP.B)		significance	destruction
Generally Protected	-	Low significance	Destruction
C (GP.C)			

**Table 1.** Field rating categories as prescribed by SAHRA.

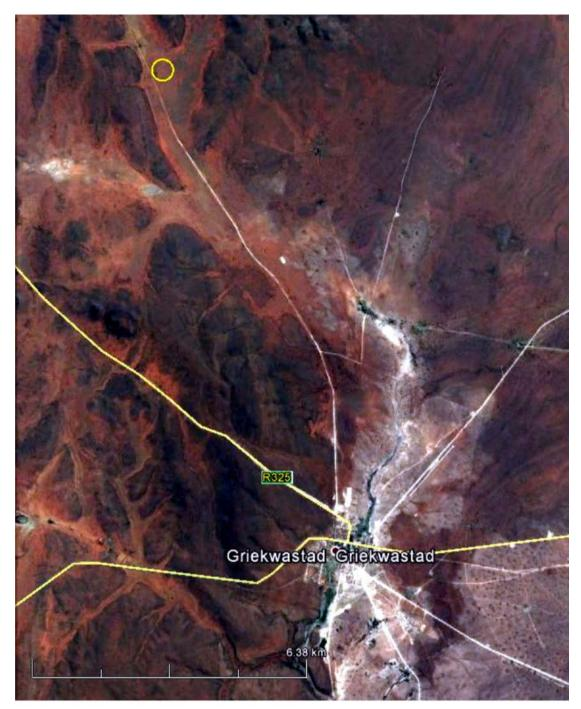


Figure 1. Aerial view of study area on farm La Provence 51 in relation to the position of Griekwastad (portions of 1:50 000 scale topographic maps 2823 CA Pretoriusvlei and 2823 & CC Griekwastad Wes).

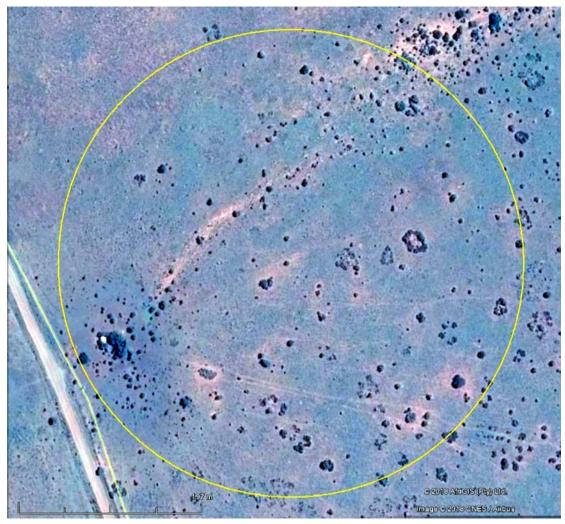


Figure 2. Aerial view of the study area.


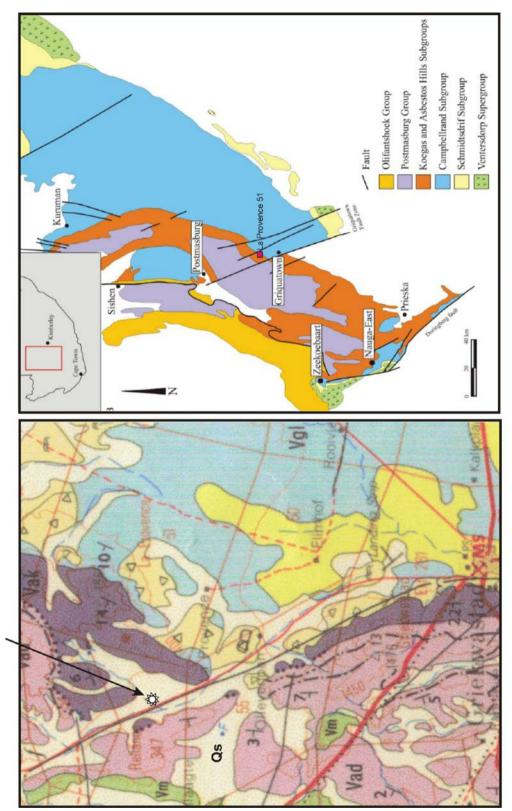



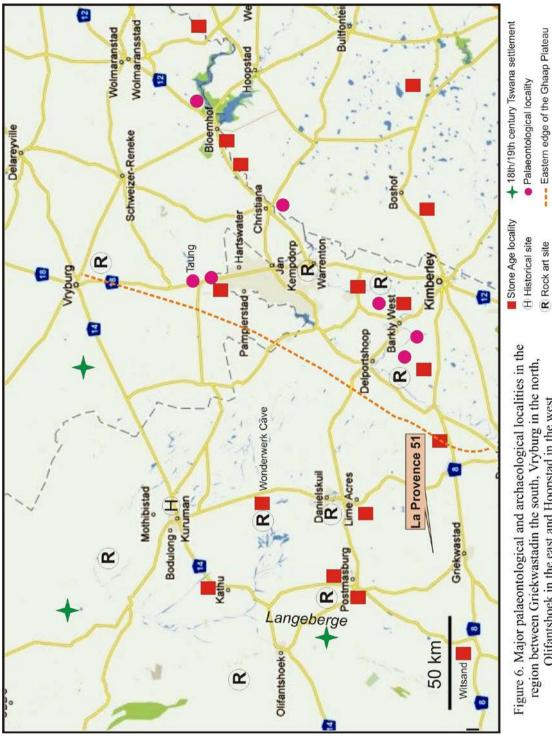
Figure 3. General view of the terrain, looking east. Scale 1 = 10 cm.



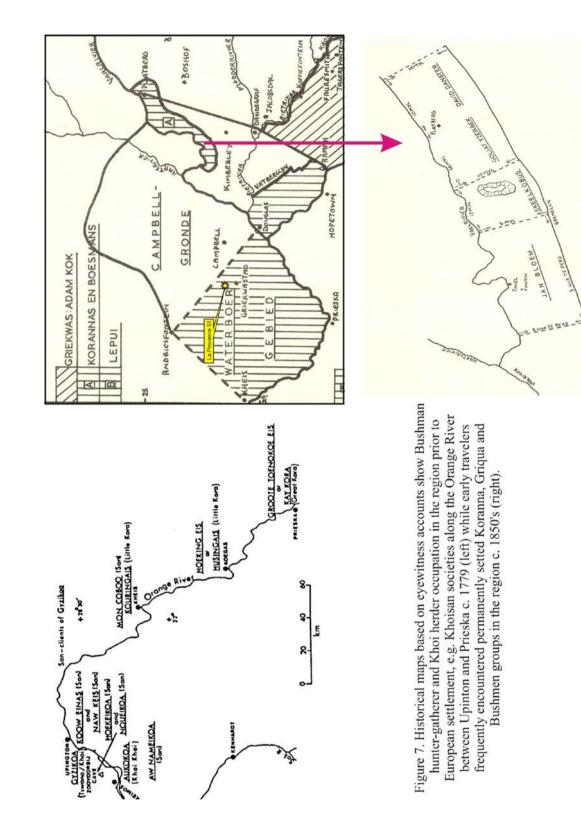
Figure 4. The site is located on low relief terrain that is capped by wind-blown Quaternary sand.







region between Griekwastadin the south, Vryburg in the north, Olifantshoek in the east and Hoopstad in the west.






Figure 8. The site is capped by a thick mantle of culturally sterile red-brown windblown sand. Scale 1 = 10 cm.