Phase 1 Heritage Impact Assessment Report:

Proposed Greytown Bulk Water Supply Scheme Phase 2, uMvoti Local Municipality, uMzinyathi District, KwaZulu-Natal, South Africa

> KZN DAEA REF NO: DC24/0027/2013 NEAS REF: KZN/EIA/0001343/2013

> > Prepared for

Triplo4 Sustainable Solutions (Pty) Ltd Telephone Kushela Naidoo 031 301 4886; 082 355 4526 Fax 086 5144 976 kushela@triplo4.com

Prepared by



ETHEMBENI CULTURAL HERITAGE

Elizabeth Wahl and Len van Schalkwyk Box 20057 Ashburton 3213 Pietermaritzburg Telephone Len 082 655 9077 / Elizabeth 082 529 3656 Facsimile 086 672 8557 thembeni@iafrica.com

25 February 2014

# **MANAGEMENT SUMMARY**

eThembeni Cultural Heritage was appointed by Triplo4 Sustainable Solutions to undertake a Phase 1 Heritage Impact Assessment of a proposed water supply project, as required by the National Environmental Management Act 107 of 1998 as amended, in compliance with Section 38 of the National Heritage Resources Act 25 of 1999 as amended.

Virtually all of the preferred pipeline route option is located within the servitude of the R622 road between Craigieburn Dam and Greytown. The landscape has been largely transformed by commercial agriculture.

#### HERITAGE RESOURCE DESCRIPTIONS AND SIGNIFICANCE

#### Archaeological sites

#### — Moor Park archaeological site

A large example of a Moor Park archaeological site is located close to the start of the proposed project at Craigieburn Dam. The southernmost extent of the site lies within 150m of the preferred pipeline route. Moor Park archaeological sites have high heritage significance overall.

#### — Stone wall property boundary

A section of dry stone walling that has been truncated by agricultural activities and inundation by the Craigieburn Dam is located within 40 metres of the preferred pipeline alignment at its western extent. Its heritage significance is low overall.

#### ASSESSMENT OF DEVELOPMENT IMPACT

The assessment of the potential impact of the proposed project on identified heritage resources is based on the assumption that heritage resources will be damaged or destroyed if left unmanaged (unmanaged, worst-case scenario), and impacts on discrete sites can be managed successfully (managed, best-case scenario).

#### **Archaeological sites**

#### Moor Park archaeological site

Mitigation measures	Nature	Extent	Duration	Intensity	Irreplaceable resource loss	Consequence	Probability	Significance of impact
Unmanaged	Negative	Low	High	High	High	High	Medium	High
Managed	Neutral	Low	High	Low	Low	Low	Medium-High	Low

#### — Stone wall property boundary

Mitigation measures	Nature	Extent	Duration	Intensity	Irreplaceable resource loss	Consequence	Probability	Significance of impact
Unmanaged	Negative	Low	High	High	Low-Medium	Medium	Medium-High	Medium-High
Managed	Neutral	Low	High	Low	Low	Low	Medium-High	Low

#### **RECOMMENDED MITIGATION**

#### Archaeological sites

#### — Moor Park archaeological site and Stone wall property boundary

Once the preferred pipeline alignment at the start of the proposed project has been surveyed and demarcated *in situ*, and before the start of any construction activities, a heritage practitioner should define a physical barrier between the site and all project activities.

#### **RECOMMENDED MONITORING**

#### — Moor Park archaeological site and Stone wall property boundary

A heritage practitioner should monitor construction activities within 250 metres of these archaeological sites on a bi-monthly basis from the start of construction.

#### CONCLUSION

We recommend that the development proceed with the proposed heritage mitigation and have submitted this report to Amafa aKwaZulu-Natali in fulfilment of the requirements of the National Heritage Resources Act. The client may contact Ms Bernadet Pawandiwa at Amafa's Pietermaritzburg office in due course to enquire about the Council's decision.

If permission is granted for the development to proceed, the client is reminded that the Act requires that a developer cease all work immediately and adhere to the protocol described in Section 9 of this report should any heritage resources, as defined in the Act, be discovered during the course of development activities.

# CONTENTS

MANAGEMENT SUMMARY	2
1 INTRODUCTION	5
2 TERMS OF REFERENCE	5
3 PROJECT DESCRIPTION	6
4 PROJECT LOCATION AND ENVIRONMENTAL DESCRIPTION	6
5 HERITAGE RESOURCES AND SIGNIFICANCE	8
ARCHAEOLOGICAL SITES	10
6 ASSESSMENT OF DEVELOPMENT IMPACT	15
ARCHAEOLOGICAL SITES	15
7 RECOMMENDED MITIGATION MEASURES	15
ARCHAEOLOGICAL SITES	15
8 RECOMMENDED MONITORING	16
ARCHAEOLOGICAL SITES	16
9 PROTOCOL FOR THE IDENTIFICATION, PROTECTION AND RECOVERY OF HERITAGE RESOURCES DURING CONSTRUCTION AND OPERATION	16
10 CONCLUSION	17
11 BIBLIOGRAPHY	18
APPENDIX A STATUTORY REQUIREMENTS	19
APPENDIX B ARCHAEOLOGICAL AND HISTORICAL CONTEXT OF THE STUDY AREA	24
APPENDIX C METHODOLOGY	27
APPENDIX D SPECIALIST COMPETENCY AND DECLARATION OF INDEPENDENCE	32

#### LIST OF FIGURES

FIGURE 1	EXTRACT FROM RELEVANT 1:50 000 MAP SHEET, INDICATING START OF PROPOSED DEVELOPMENT	7
FIGURE 2	EXTRACT FROM RELEVANT 1:50 000 MAP SHEET, INDICATING END OF PROPOSED DEVELOPMENT	7
FIGURE 3	The preferred pipeline route will run parallel to the R622, with over 90% of the	
ALIGNMENT	RAVERSING SUGAR CANE AND COMMERCIAL FORESTRY PLANTATIONS	8
FIGURE 4	THE ENTIRE STUDY AREA IS ONE OF EXTENSIVE COMMERCIAL AGRICULTURE AND AGROFORESTRY	9
FIGURE 5	THE ACCESS CORRIDOR TO THE BULK WATER FACILITY ON THE OUTSKIRTS OF GREYTOWN	9
FIGURE 6	LOCATION OF ARCHAEOLOGICAL SITE RELATIVE TO PROPOSED PROJECT (SOURCE: GOOGLE EARTH).	10
FIGURE 7	VIEW OF MOOR PARK ARCHAEOLOGICAL SITE	11
FIGURE 8	VIEW OF MOOR PARK ARCHAEOLOGICAL SITE RELATIVE TO START OF PROPOSED PROJECT.	12
FIGURE 9	VIEW OF A SECTION OF STONE WALL PROPERTY BOUNDARY ARCHAEOLOGICAL SITE	13
FIGURE 10	LOCATION OF STONE WALL BOUNDARY ARCHAEOLOGICAL SITE RELATIVE TO PROPOSED PROJECT	
(SOURCE: G	OOGLE EARTH)	14

## LIST OF TABLES

TABLE 1	SUMMARY OF PROJECT LOCATION DETAILS.	. 6
TABLE 2	HERITAGE RESOURCES TYPES ASSESSED.	. 8
TABLE 3	HERITAGE SIGNIFICANCE OF MOOR PARK ARCHAEOLOGICAL SITE.	12
TABLE 4	HERITAGE SIGNIFICANCE OF STONE WALL BOUNDARY ARCHAEOLOGICAL SITE	14
TABLE 5	POTENTIAL DEVELOPMENT IMPACT ON MOOR PARK ARCHAEOLOGICAL SITE.	15
TABLE 6	POTENTIAL DEVELOPMENT IMPACT ON STONE WALL BOUNDARY ARCHAEOLOGICAL SITE	15

# **1** INTRODUCTION

eThembeni Cultural Heritage was appointed by Triplo4 Sustainable Solutions to undertake a Phase 1 Heritage Impact Assessment of a proposed water supply project, as required by the National Environmental Management Act 107 of 1998 as amended (NEMA), in compliance with Section 38 of the National Heritage Resources Act 25 of 1999 (NHRA) (refer to Appendix A).

South Africa's heritage resources are both rich and widely diverse, encompassing sites from all periods of human history. Resources may be tangible, such as buildings and archaeological artefacts, or intangible, such as landscapes and living heritage. Their significance is based upon their aesthetic, architectural, historical, scientific, social, spiritual, linguistic, economic or technological values; their representivity of a particular time period; their rarity; and their sphere of influence.

The integrity and significance of heritage resources can be jeopardized by natural (e.g. erosion) and human (e.g. development) activities. In the case of human activities, a range of legislation exists to ensure the timeous identification and effective management of heritage resources for present and future generations.

This report represents compliance with a full Phase 1 HIA (excluding a specialist palaeontological study) for the proposed development, for submission to Amafa aKwaZulu-Natali for review and comment.

# 2 TERMS OF REFERENCE

A Phase 1 HIA must address the following key aspects:

- the identification and mapping of all heritage resources in the area affected;
- an assessment of the significance of such resources in terms of heritage assessment criteria set out in regulations;
- an assessment of the impact of the development on heritage resources;
- an evaluation of the impact of the development on heritage resources relative to the sustainable social and economic benefits to be derived from the development;
- the results of consultation with communities affected by the proposed development and other interested parties regarding the impact of the development on heritage resources;
- if heritage resources will be adversely affected by the proposed development, the consideration of alternatives; and
- plans for mitigation of any adverse effects during and after completion of the proposed development.

In addition, the HIA should comply with the requirements of NEMA, including providing the assumptions and limitations associated with the study; the details, qualifications and expertise of the person who prepared the report; and a statement of independence.

# **3 PROJECT DESCRIPTION<sup>1</sup>**

UMzinyathi District Municipality is the Water Services Authority and Water Service Provider for the uMvoti Local Municipality. The Municipality is currently implementing the Greytown Bulk Water Scheme and has identified the Craigie Burn Dam as a new source of raw water for Greytown and its neighbouring areas. Raw water will be supplied to the Greytown Water Treatment Works after which treated water will be distributed to Greytown and to various storage supply reservoirs within the local municipality.

Under Phase 2 the work relevant for this application is intended to be executed under two separate Contracts as follows:

**Contract T2013-XX**: Construction of the Craigie Burn Pump Station at the vicinity of the Craigie Burn Dam wall with associated mechanical and electrical equipment, including a new power supply.

**Contract T2013-YY**: A bulk raw water pipeline system between Craigie Burn Dam and the Greytown Water Treatment Works that includes a pump station, rising main not exceeding 500mm diameter, approximately 6.3 km long to a new storage reservoir, a gravity pipeline not exceeding 450mm diameter approximately 28.8 km long from the storage reservoir to the Greytown Water Treatment Works. The bulk pipeline includes 2N° 0.25 MI Reservoirs (Gaywood & Woolstone) on route.

# 4 PROJECT LOCATION AND ENVIRONMENTAL DESCRIPTION

Local Municipality	uMvoti (KZN)			
District Municipality	uMzinyathi (DC)			
Surveyor General 1:50 000 map sheet	2930AB Mount Alida			
Surveyor General 1.50 000 map sheet	2930BA Greytown			
	The SAHRIS submission for this project includes a			
Property descriptions	list of properties and their owners relevant to this			
	linear project.			
	Preferred option			
	Start 29° 09' 45"S 30° 17' 13"E			
Co-ordinates	End 29° 04' 15"S 30° 34' 34"E			
Co-ordinates	Alternative option			
	Start 29° 09' 37"S 30° 17' 12"E			
	End 29° 04' 19"S 30° 34' 22"E			

 TABLE 1
 SUMMARY OF PROJECT LOCATION DETAILS.


Figures 1 and 2 comprise extracts of the 1:50 000 map sheets at the start and end of the proposed project. The SAHRIS submission for this project includes a .kml document of the proposed route alternatives and the Background Information Document, which includes further maps.

<sup>&</sup>lt;sup>1</sup> Information obtained from the client.



2930AB Mount Alida

FIGURE 1 EXTRACT FROM RELEVANT 1:50 000 MAP SHEET, INDICATING START OF PROPOSED DEVELOPMENT.



2930BA Greytown

FIGURE 2 EXTRACT FROM RELEVANT 1:50 000 MAP SHEET, INDICATING END OF PROPOSED DEVELOPMENT.

# 5 HERITAGE RESOURCES AND SIGNIFICANCE

No development activities associated with the proposed project had begun at the time of our visit. Table 2 summarises the heritage resource types assessed, and our observations.

TABLE 2	HERITAGE RESOURCES TYPES ASSESSED.
	TENTAGE RESOURCES TIFES ASSESSED.

Heritage resource type	Observation
Places, buildings, structures and equipment	None were identified within the proposed development area.
Places associated with oral traditions or living heritage	None were identified within the proposed development area.
Landscapes	None were identified within the proposed development area.
Natural features	None were identified within the proposed development area.
Traditional burial places	None were identified within the proposed development area.
Ecofacts	None were identified within the proposed development area.
Geological sites of scientific or cultural importance	None were identified within the proposed development area.
Archaeological sites	See below
Historical settlements and townscapes	None were identified within the proposed development area.
Public monuments and memorials	None were identified within the proposed development area.
Battlefields	None were identified within the proposed development area.

Virtually all of the preferred pipeline route option is located within the servitude of the R622 road between Craigie Burn Dam and Greytown. The landscape has been largely transformed by commercial agriculture, including sugar cane plantations and agroforestry (Figures 3-5).




FIGURE 3 THE PREFERRED PIPELINE ROUTE WILL RUN PARALLEL TO THE R622, WITH OVER 90% OF THE ALIGNMENT TRAVERSING SUGAR CANE AND COMMERCIAL FORESTRY PLANTATIONS.



FIGURE 4 THE ENTIRE STUDY AREA IS ONE OF EXTENSIVE COMMERCIAL AGRICULTURE AND AGROFORESTRY.




FIGURE 5 THE ACCESS CORRIDOR TO THE BULK WATER FACILITY ON THE OUTSKIRTS OF GREYTOWN.

#### **ARCHAEOLOGICAL SITES**

#### — Moor Park archaeological site

A large example of a Moor Park archaeological site is located at 29° 09' 38"S 30° 17' 34"E, close to the start of the proposed project at Craigie Burn Dam (Figures 6-8). The southernmost extent of the site lies within 150m of the preferred pipeline route alternative.

FIGURE 6 LOCATION OF ARCHAEOLOGICAL SITE RELATIVE TO PROPOSED PROJECT (SOURCE: GOOGLE EARTH).

Dr Oliver Davies of the then Natal Museum in Pietermaritzburg first excavated and named the Moor Park group of archaeological sites in Davies (1974: 289). His paper describes archaeological excavations in 1972 at a walled hilltop-site near Estcourt, which

'consists of a walled citadel covered with terraces, and extending northward from it along a ridge a large outer area with a circuit wall which was not completed along the steepest side. Some of the terraces were open courts and others house-sites. The houses have been reconstructed as of primitive rectangular type. Much plain pottery, terracotta figurines of cows, grindstones and a little iron were found. Three radiocarbon-dates are of the eleventh to thirteenth centuries A.D. The site seems to be one of the first settlements of a group of Early Iron Age people (probably Bantu-speaking but not identifiable with any modern Bantu tribe) who came over the Drakensberg into upper Natal. Apparently the citadel hill was first occupied; but the surrounding walls and much of the terracing were built at a rather later stage, without necessarily any break in occupation. The site was abandoned without destruction'.

In their examination of farming communities of the second millennium (the last 1000 years) Mitchell & Whitelaw (2005: 226-227) draw attention to ongoing research in KwaZulu-Natal, which has focused on the second phase of the Blackburn archaeological sequence:

'Known as Moor Park, this began in the fourteenth century and its makers were the first farmers to colonize the higher altitude grasslands of South Africa's interior. In doing so they opened up possibilities for greater economic specialization and interdependence, not least because of the impossibility of smelting iron where suitable fuel was lacking. The same lack of timber also encouraged the adoption of stone as a building material, and in both these respects parallels can be drawn with sites excavated over thirty years ago by Tim Maggs in the Free State. These parallels may, indeed, reflect real historical connections between Nguni and the Free State Sotho. Tree-ring data indicate that rainfall in KwaZulu-Natal fell dramatically between 1320 and 1340 following the onset of the Little Ice Age, remaining lower for the rest of the fourteenth century than for the next 600 years. This must have threatened the resource base of farming communities and the resultant stress was probably at least partly responsible for forcing Moor Park communities in the grasslands to construct settlements on defendable hilltops. Aridity and outbreaks of violence may also have encouraged some people to cross the Drakensberg'.



FIGURE 7 VIEW OF MOOR PARK ARCHAEOLOGICAL SITE.




FIGURE 8 VIEW OF MOOR PARK ARCHAEOLOGICAL SITE RELATIVE TO START OF PROPOSED PROJECT.

Due to their current research significance and relative rarity, Moor Park archaeological sites have high heritage significance overall, as indicated in Table 2.

Malua	Scope of significance									
Value	specific community	local	regional	provincial	national	international				
scientific	high	high	high	high	high	medium-high				
historical	high	high	high	high	high	medium-high				
aesthetic	medium	medium	low-medium	low	low	low				
social	medium	medium	low-medium	low	low	low				

 TABLE 3
 HERITAGE SIGNIFICANCE OF MOOR PARK ARCHAEOLOGICAL SITE.

#### — Stone wall property boundary

A section of dry stone walling that has been truncated by agricultural activities and inundation by the Craigie Burn Dam is located between 29° 09' 44"S 30° 17' 21"E (western extent) and 29° 09' 53"S 30° 17' 33"E (eastern extent). The preferred pipeline alignment is located within 40 metres of this stone wall at its western extent (Figures 9 and 10).



FIGURE 9 VIEW OF A SECTION OF STONE WALL PROPERTY BOUNDARY ARCHAEOLOGICAL SITE.



FIGURE 10 LOCATION OF STONE WALL BOUNDARY ARCHAEOLOGICAL SITE RELATIVE TO PROPOSED PROJECT (SOURCE: GOOGLE EARTH).

Dry stone walls such as this were commonly used to demarcate property boundaries during the 19<sup>th</sup> century in places where sufficient raw material and affordable labour were available. Over time such walling has been subject to decay due to lack of maintenance and natural forces, as well as deliberate re-use for construction purposes. Although we are not certain of the age of this particular stone walling, for management purposes we consider that it is older than 100 years, and therefore an archaeological site in terms of the NHRA and the KwaZulu-Natal Heritage Act (see Appendix A). Its heritage significance is low overall, as summarised in Table 4.

Value	Scope of significance								
	specific community	local	regional	provincial	national	international			
scientific	low-medium	low-medium	low	low	low	low			
historical	low-medium	low-medium	low	low	low	low			
aesthetic	low-medium	low-medium	low	low	low	low			
social	low-medium	low-medium	low	low	low	low			

# 6 ASSESSMENT OF DEVELOPMENT IMPACT

The following assessment of the potential impact of the proposed project on identified heritage resources is based on two assumptions:

- Heritage resources will be damaged or destroyed if left unmanaged (unmanaged, worst-case scenario), and
- Impacts on discrete sites can be managed successfully (managed, best-case scenario).

Although heritage resources such as structures may appear obvious and visible from aerial images and photographs, it is often difficult to discern their presence *in situ*. Accordingly, considerable inadvertent damage may be caused to such sites during construction and routine maintenance activities. Conversely, simple, cost-effective management measures implemented before the start of construction can avoid all impacts on such sites.

#### **ARCHAEOLOGICAL SITES**

#### — Moor Park archaeological site

 TABLE 5
 POTENTIAL DEVELOPMENT IMPACT ON MOOR PARK ARCHAEOLOGICAL SITE.

Mitigation measures	Nature	Extent	Duration	Intensity	Irreplaceable resource loss	Consequence	Probability	Significance of impact
Unmanaged	Negative	Low	High	High	High	High	Medium	High
Managed	Neutral	Low	High	Low	Low	Low	Medium-High	Low

#### — Stone wall property boundary

 TABLE 6
 POTENTIAL DEVELOPMENT IMPACT ON STONE WALL BOUNDARY ARCHAEOLOGICAL SITE.

Mitigation measures	Nature	Extent	Duration	Intensity	Irreplaceable resource loss	Consequence	Probability	Significance of impact
Unmanaged	Negative	Low	High	High	Low-Medium	Medium	Medium-High	Medium-High
Managed	Neutral	Low	High	Low	Low	Low	Medium-High	Low

# 7 RECOMMENDED MITIGATION MEASURES

#### **ARCHAEOLOGICAL SITES**

#### — Moor Park archaeological site and Stone wall property boundary

Once the preferred pipeline alignment at the start of the proposed project has been surveyed and demarcated *in situ*, and before the start of any construction activities, a heritage practitioner should define a physical barrier between the site and all project activities.

# 8 **RECOMMENDED MONITORING**

#### ARCHAEOLOGICAL SITES

#### — Moor Park archaeological site and Stone wall property boundary

A heritage practitioner should monitor construction activities within 250 metres of these archaeological sites on a bi-monthly basis from the start of construction.

# 9 PROTOCOL FOR THE IDENTIFICATION, PROTECTION AND RECOVERY OF HERITAGE RESOURCES DURING CONSTRUCTION AND OPERATION

It is possible that sub-surface heritage resources could be encountered during the construction phase of this project. The Environmental Control Officer and all other persons responsible for site management and excavation should be aware that indicators of sub-surface sites could include:

- Ash deposits (unnaturally grey appearance of soil compared to the surrounding substrate);
- Bone concentrations, either animal or human;
- Ceramic fragments, including potsherds;
- Stone concentrations that appear to be formally arranged (may indicate the presence of an underlying burial, or represent building/structural remains); and
- Fossilised remains of fauna and flora, including trees.

In the event that such indicator(s) of heritage resources are identified, the following actions should be taken immediately:

- All construction within a radius of at least 20m of the indicator should cease. This distance should be increased at the discretion of supervisory staff if heavy machinery or explosives could cause further disturbance to the suspected heritage resource.
- This area must be marked using clearly visible means, such as barrier tape, and all personnel should be informed that it is a no-go area.
- A guard should be appointed to enforce this no-go area if there is any possibility that it could be violated, whether intentionally or inadvertently, by construction staff or members of the public.
- No measures should be taken to cover up the suspected heritage resource with soil, or to collect any
  remains such as bone or stone.
- If a heritage practitioner has been appointed to monitor the project, s/he should be contacted and a site inspection arranged as soon as possible.
- If no heritage practitioner has been appointed to monitor the project, the head of archaeology at Amafa's Pietermaritzburg office should be contacted; telephone 033 3946 543).
- The South African Police Services should be notified by an Amafa staff member or an independent heritage practitioner if human remains are identified. No SAPS official may disturb or exhume such remains, whether of recent origin or not.
- All parties concerned should respect the potentially sensitive and confidential nature of the heritage resources, particularly human remains, and refrain from making public statements until a mutually agreed time.
- Any extension of the project beyond its current footprint involving vegetation and/or earth clearance should be subject to prior assessment by a qualified heritage practitioner, taking into account all information gathered during this initial HIA.

# **10 CONCLUSION**

We recommend that the development proceed with the proposed heritage mitigation and have submitted this report to Amafa in fulfilment of the requirements of the NHRA. According to Section 38(4) of the Act the report shall be considered timeously by the Council which shall, after consultation with the person proposing the development, decide–

- whether or not the development may proceed;
- any limitations or conditions are to be applied to the development;
- what general protections in terms of the NHRA apply, and what formal protections may be applied to such heritage resources;
- whether compensatory action shall be required in respect of any heritage resources damaged or destroyed as a result of the development; and
- whether the appointment of specialists is required as a condition of approval of the proposal.

The client may contact Ms Bernadet Pawandiwa at Amafa's Pietermaritzburg office (telephone 033 3946 543) in due course to enquire about the Council's decision.

If permission is granted for development to proceed, the client is reminded that the NHRA requires that a developer cease all work immediately and adhere to the protocol described in Section 9 of this report should any heritage resources, as defined in the Act, be discovered during the course of development activities.

# **11 BIBLIOGRAPHY**

- Aldenderfer, M. S. and Hale-Pierce, C.A. 1984. *The Small-Scale Archaeological Survey Revisited*. American Archaeology 4(1):4-5.
- Boxer, C.R. 1959/2001. The Tragic History of the Sea. Minneapolis/London: University of Minnesota Press.
- Davies, O. 1974. Excavations at the walled Early Iron-Age site in Moor Park near Estcourt, Natal. *Ann. Natal Mus.* 22(1): 289-323.
- Deacon, J. 1984. *Later Stone Age people and their descendants in southern Africa*. In Klein, R.G. (ed). Southern Africa prehistory and paleoenvironments. Rotterdam: A.A. Balkema.
- Deacon, J. 1996. *Archaeology for Planners, Developers and Local Authorities*. National Monuments Council. Publication no. PO21E.
- Deacon, J. 1997. *Report: Workshop on Standards for the Assessment of Significance and Research Priorities for Contract Archaeology.* In: Newsletter No. 49, Sept. 1998. South African Association of Archaeology.
- HWC 2007. A short guide to grading Version 5. Unpublished document authorised by the Heritage Western Cape Chief Executive Officer and Accounting Authority.
- King, T.F. 1978. *The Archaeological Survey: Its Methods and Uses*. Interagency Archaeological Services, Department of the Interior, Washington, D.C.
- Mitchell, P.J. 1997. Holocene Later Stone Age Hunter-Gatherers South of the Limpopo River, Ca. 10,000–2000 B.P. *Journal of World Prehistory* 11 (4): 359-424.
- Mitchell, P. 2002. The archaeology of southern Africa. Cambridge: Cambridge University Press.
- Mitchell, P. & Whitelaw, G. 2005. The Archaeology of Southernmost Africa from c. 2000 BP to the Early 1800s: A Review of Recent Research. *The Journal of African History* 46(2): 209-241.
- Rightmire, G.P. & Deacon, H.J. 1991. Comparative studies of Late Pleistocene human remains from Klasies River Mouth, South Africa. *Journal of Human Evolution* 20: 131-156.
- Schiffer, M. B., Sullivan A.P., and Klinger T.C. 1978. *The Design of Archaeological Surveys.* World Archaeology 10:1-28.
- Singer, R. & Wymer, J. 1982. *The Middle Stone Age at Klasies River Mouth in South Africa*. Chicago: University of Chicago Press.
- Whitelaw, G. 1991. Precolonial iron production around Durban and in southern Natal. *Natal Museum Journal of Humanities* 3: 29-39.
- Whitelaw, G. 1997. What Da Gama missed on his way to Sofala. Natalia 27: 30-41.
- Whitelaw, G. 2009. An Iron Age fishing tale. Southern African Humanities 21: 195-212.
- Zubrow, E.B.A. 1984. *Small-Scale Surveys: A Problem for Quality Control*. American Archeology 4(1):16-27.

# APPENDIX A STATUTORY REQUIREMENTS

#### General

The Constitution of the Republic of South Africa Act 108 of 1996 is the source of all legislation. Within the Constitution the Bill of Rights is fundamental, with the principle that the environment should be protected for present and future generations by preventing pollution, promoting conservation and practising ecologically sustainable development. With regard to spatial planning and related legislation at national and provincial levels the following legislation may be relevant:

- Physical Planning Act 125 of 1991
- Municipal Structures Act 117 of 1998
- Municipal Systems Act 32 of 2000
- Development Facilitation Act 67 of 1995 (DFA)
- KwaZulu-Natal Planning and Development Act 6 of 2008.

The identification, evaluation and management of heritage resources in South Africa is required and governed by the following legislation:

- National Environmental Management Act 107 of 1998 (NEMA)
- KwaZulu-Natal Heritage Act 4 of 2008 (KZNHA)
- National Heritage Resources Act 25 of 1999 (NHRA)
- Minerals and Petroleum Resources Development Act 28 of 2002 (MPRDA)

#### KwaZulu-Natal Heritage Act 4 of 2008 (KZNHA)

This Act is implemented by Amafa aKwaZulu-Natali/Heritage KwaZulu-Natal, the provincial heritage resources authority charged to provide for the conservation, protection and administration of both the physical and the living or intangible heritage resources of the province; along with a statutory Council to administer heritage conservation in the Province.

#### National Heritage Resources Act 25 of 1999 (NHRA)

The NHRA established the South African Heritage Resources Agency (SAHRA) together with its Council to fulfill the following functions:

- co-ordinate and promote the management of heritage resources at national level;
- set norms and maintain essential national standards for the management of heritage resources in the Republic and to protect heritage resources of national significance;
- control the export of nationally significant heritage objects and the import into the Republic of cultural property illegally exported from foreign countries;
- enable the provinces to establish heritage authorities which must adopt powers to protect and manage certain categories of heritage resources; and
- provide for the protection and management of conservation-worthy places and areas by local authorities.

#### Heritage Impact Assessments

Section 38(1) of the NHRA may require a Heritage Impact Assessment in case of:

- the construction of a road, wall, power line, pipeline, canal or other similar form of linear development or barrier exceeding 300m in length;
- the construction of a bridge or similar structure exceeding 50m in length;
- any development or other activity which will change the character of a site—

(i) exceeding 5 000m<sup>2</sup> in extent; or

(ii) involving three or more existing erven or subdivisions thereof; or

(iii) involving three or more erven or divisions thereof which have been consolidated within the past five years; or

(iv) the costs of which will exceed a sum set in terms of regulations by SAHRA or a provincial heritage resources authority;

- the re-zoning of a site exceeding 10 000m<sup>2</sup> in extent; or
- any other category of development provided for in regulations by SAHRA or a provincial heritage resources authority.

Reports in fulfilment of NHRA Section 38(3) must include the following information:

- the identification and mapping of all heritage resources in the area affected;
- an assessment of the significance of such resources in terms of the heritage assessment criteria set out in regulations;
- an assessment of the impact of the development on such heritage resources;
- an evaluation of the impact of the development on heritage resources relative to the sustainable social and economic benefits to be derived from the development;
- the results of consultation with communities affected by the proposed development and other interested parties regarding the impact of the development on heritage resources;
- if heritage resources will be adversely affected by the proposed development, the consideration of alternatives; and
- plans for mitigation of any adverse effects during and after completion of the proposed development.

It is incumbent upon the developer or Environmental Practitioner to approach the South African Heritage Resources Agency (SAHRA) or Amafa to ascertain whether an HIA is required for a project; what categories of heritage resource must be assessed; and request a detailed motivation for such a study in terms of both the nature of the development and the nature of the environment. In this regard we draw your attention to Section 38(2) of the NHRA which states specifically that 'The responsible heritage resources authority must ... if there is reason to believe that heritage resources will be affected by such development, notify the person who intends to undertake the development to submit an impact assessment report'. In other words, the heritage authority must be able to justify a request for an Archaeological, Palaeontological or Heritage Impact Assessment. The Environmental Practitioner may also submit information to the heritage authority in substantiation of exemption from a specific assessment due to existing environmental disturbance, for example.

## Definitions of heritage resources

The Act defines a heritage resource as any place or object of cultural significance i.e. of aesthetic, architectural, historical, scientific, social, spiritual, linguistic or technological value or significance. This includes, but is not limited to, the following wide range of places and objects:

- living heritage as defined in the National Heritage Council Act 11 of 1999 (cultural tradition; oral history; performance; ritual; popular memory; skills and techniques; indigenous knowledge systems; and the holistic approach to nature, society and social relationships);
- ecofacts (non-artefactual organic or environmental remains that may reveal aspects of past human activity; definition used in KwaZulu-Natal Heritage Act 2008);
- places, buildings, structures and equipment;
- places to which oral traditions are attached or which are associated with living heritage;
- historical settlements and townscapes;
- landscapes and natural features;

- geological sites of scientific or cultural importance;
- archaeological and palaeontological sites;
- graves and burial grounds;
- public monuments and memorials;
- sites of significance relating to the history of slavery in South Africa;
- movable objects, but excluding any object made by a living person; and
- battlefields.

Furthermore, a place or object is to be considered part of the national estate if it has cultural significance or other special value because of—

- its importance in the community, or pattern of South Africa's history;
- its possession of uncommon, rare or endangered aspects of South Africa's natural or cultural heritage;
- its potential to yield information that will contribute to an understanding of South Africa's natural or cultural heritage;
- its importance in demonstrating the principal characteristics of a particular class of South Africa's natural or cultural places or objects;
- its importance in exhibiting particular aesthetic characteristics valued by a community or cultural group;
- its importance in demonstrating a high degree of creative or technical achievement at a particular period;
- its strong or special association with a particular community or cultural group for social, cultural or spiritual reasons; and
- its strong or special association with the life or work of a person, group or organisation of importance in the history of South Africa.

#### Archaeological means -

- material remains resulting from human activity which are in a state of disuse and are in or on land and are older than 100 years, including artefacts, human and hominid remains and artificial features and structures;
- rock art, being any form of painting, engraving or other graphic representation on a fixed rock surface or loose rock or stone, which was executed by human agency and is older than 100 years including any area within 10m of such representation;
- wrecks, being any vessel or aircraft, or any part thereof, which was wrecked in South Africa, whether on land, in the internal waters, the territorial waters or in the culture zone of the Republic, as defined respectively in sections 3, 4 and 6 of the Maritime Zones Act 15 of 1994, and any cargo, debris or artefacts found or associated therewith, which is older than 60 years or which SAHRA considers to be worthy of conservation;
- features, structures and artefacts associated with military history which are older than 75 years and the sites on which they are found.

**Palaeontological** means any fossilised remains or fossil trace of animals or plants which lived in the geological past, other than fossil fuels or fossiliferous rock intended for industrial use, and any site which contains such fossilised remains or trace.

A **place** is defined as:

- a site, area or region;
- a building or other structure which may include equipment, furniture, fittings and articles associated with or connected with such building or other structure;
- a group of buildings or other structures which may include equipment, furniture, fittings and articles associated with or connected with such group of buildings or other structures;
- an open space, including a public square, street or park; and
- in relation to the management of a place, includes the immediate surroundings of a place.

### Public monuments and memorials means all monuments and memorials:

- erected on land belonging to any branch of central, provincial or local government, or on land belonging to any organisation funded by or established in terms of the legislation of such a branch of government; or
- which were paid for by public subscription, government funds, or a public-spirited or military organisation, and are on land belonging to any private individual.

**Structures** means any building, works, device or other facility made by people and which is fixed to land, and includes any fixtures, fittings and equipment associated therewith.

## Management of Graves and Burial Grounds

## — Definitions

## Grave

The NHRA defines a grave as a place of interment and includes the contents, headstone or other marker of such a place, and any other structure on or associated with such a place.

The KwaZulu-Natal Cemeteries and Crematoria Act 12 of 1996 defines a grave as an excavation in which human remains have been intentionally placed for the purposes of burial, but excludes any such excavation where all human remains have been removed.

## **Burial ground**

The term 'burial ground' does not appear to have a legal definition. In common usage the term is used for management purposes to describe two or more graves that are grouped closely enough to be managed as a single entity.

#### Cemetery

The KwaZulu-Natal Cemeteries and Crematoria Act 1996 defines a cemetery as any place

- (a) where human remains are buried in an orderly, systematic and pre-planned manner in identifiable burial plots;
- (b) which is intended to be permanently set aside for and used only for the purposes of the burial of human remains.

#### - Protection of graves and cemeteries

No person may damage, alter, exhume, or remove from its original position any grave, as defined above, without permission from the relevant authority, as detailed in the following table.

Grave type	Relevant legislation	Administrative authority – disinterment	Administrative authority – reburial
Graves located within a formal cemetery administered by a local authority	KwaZulu-Natal Cemeteries and Crematoria Act 12 of 1996	National and / or Provincial Departments of Health	If relocated to formal cemetery – relevant local authority.
Graves younger than 100 years located outside a formal cemetery administered by a local authority and the graves of victims of conflict	KwaZulu-Natal Heritage Act 4 of 2008 KwaZulu-Natal Cemeteries and Crematoria Amendment Act 2 of 2005	Amafa aKwaZulu-Natali, the provincial heritage resources authority	If relocated to private or communal property – Amafa. If relocated to formal cemetery – Amafa and relevant local authority.

#### — Procedures required for permission to disinter and rebury graves

The procedure for consultation regarding burial grounds and graves (Section 36 of the NHRA) is applicable to all graves located outside a formal cemetery administrated by a local authority. The following extract from this legislation is applicable to this policy document:

SAHRA or Amafa may not issue a permit for any alteration to or disinterment or reburial of a grave unless it is satisfied that the applicant has, in accordance with regulations made by the responsible heritage resources authority—

(a) made a concerted effort to contact and consult communities and individuals who by tradition have an interest in such grave or burial ground; and

(b) reached agreements with such communities and individuals regarding the future of such grave or burial ground.

Any person who in the course of development or any other activity discovers the location of a grave, the existence of which was previously unknown, must immediately cease such activity and report the discovery to the responsible heritage resources authority which must, in co-operation with the South African Police Services and in accordance with regulations of the responsible heritage resources authority—

(a) carry out an investigation for the purpose of obtaining information on whether or not such grave is protected in terms of this Act or is of significance to any community; and

(*b*) if such grave is protected or is of significance, assist any person who or community which is a direct descendant to make arrangements for the exhumation and re-interment of the contents of such grave or, in the absence of such person or community, make any such arrangements as it deems fit.

## The Vermillion Accord on Human Remains<sup>2</sup>

## Adopted in 1989 at WAC Inter-Congress, South Dakota, USA

1. Respect for the mortal remains of the dead shall be accorded to all, irrespective of origin, race, religion, nationality, custom and tradition.

2. Respect for the wishes of the dead concerning disposition shall be accorded whenever possible, reasonable and lawful, when they are known or can be reasonably inferred.

3. Respect for the wishes of the local community and of relatives or guardians of the dead shall be accorded whenever possible, reasonable and lawful.

4. Respect for the scientific research value of skeletal, mummified and other human remains (including fossil hominids) shall be accorded when such value is demonstrated to exist.

5. Agreement on the disposition of fossil, skeletal, mummified and other remains shall be reached by negotiation on the basis of mutual respect for the legitimate concerns of communities for the proper disposition of their ancestors, as well as the legitimate concerns of science and education.

6. The express recognition that the concerns of various ethnic groups, as well as those of science are legitimate and to be respected, will permit acceptable agreements to be reached and honoured.

<sup>&</sup>lt;sup>2</sup> http://www.worldarchaeologicalcongress.org/

# APPENDIX B ARCHAEOLOGICAL AND HISTORICAL CONTEXT OF THE STUDY AREA

In archaeological terms South Africa's prehistory has been divided into a series of phases based on broad patterns of technology. The primary distinction is between a reliance on chipped and flaked stone implements (the Stone Age), the ability to work iron (the Iron Age) and the Colonial Period, characterised by the advent of writing and in southern Africa primarily associated with the first European travellers (Mitchell 2002). Spanning a large proportion of human history, the Stone Age in Southern Africa is further divided into the Early Stone Age, or Paleolithic Period (about 2 500 000–150 000 years ago), the Middle Stone Age, or Mesolithic Period (about 500 000–30 000 years ago), and the Late Stone Age, or Neolithic Period (about 30 000–2 000 years ago). The simple stone tools found with australopithecine fossil bones fall into the earliest part of the Early Stone Age.

# The Stone Age<sup>3</sup>

## o Early Stone Age

Most Early Stone Age sites in South Africa can probably be connected with the hominin species known as *Homo erectus*. Simply modified stones, hand axes, scraping tools, and other bifacial artifacts had a wide variety of purposes, including butchering animal carcasses, scraping hides, and digging for plant foods. Most South African archaeological sites from this period are the remains of open camps, often by the sides of rivers and lakes, although some are rock shelters, such as Montagu Cave in the Cape region.

## o Middle Stone Age

The long episode of cultural and physical evolution gave way to a period of more rapid change about 120 000 years ago. Hand axes and large bifacial stone tools were replaced by stone flakes and blades that were fashioned into scrapers, spear points, and parts for hafted, composite implements. This technological stage, now known as the Middle Stone Age, is represented by numerous sites in South Africa.

Open camps and rock overhangs were used for shelter. Day-to-day debris has survived to provide some evidence of early ways of life, although plant foods have rarely been preserved. Middle Stone Age bands hunted medium-sized and large prey, including antelope and zebra, although they tended to avoid the largest and most dangerous animals, such as the elephant and the rhinoceros. They also ate seabirds and marine mammals that could be found along the shore and sometimes collected tortoises and ostrich eggs in large quantities.

The Middle Stone Age is perhaps most significant as the time period during which the first modern humans, *Homo sapiens sapiens*, emerged between 120 000 and 30 000 years ago. The Klasies River cave complex, located on the southern Cape coast contains the oldest remains of anatomically modern humans in the world, dating to around 110 000 years ago (Singer & Wymer 1982; Rightmire & Deacon 1991). Humans were anatomically modern by 110 000 years ago but only developed into culturally modern behaving humans between 80 000 and 70 000 years ago, during cultural phases known as the Still Bay and Howieson's Poort time periods or stone tool traditions.

<sup>&</sup>lt;sup>3</sup> http://www.britannica.com; article authored by Colin J. Bundy, Julian R. D. Cobbing, Martin Hall and Leonard Monteath Thompson.

## • The Late Stone Age

Basic toolmaking techniques began to undergo additional change about 40 000 years ago. Small finely worked stone implements known as microliths became more common, while the heavier scrapers and points of the Middle Stone Age appeared less frequently. Archaeologists refer to this technological stage as the Later Stone Age or LSA, which can be divided into four broad temporal units directly associated with climatic, technological and subsistence changes (Deacon 1984):

- 1. Late Pleistocene microlithic assemblages (40-12 000 years ago);
- 2. Terminal Pleistocene / early Holocene non-microlithic (macrolithic) assemblages (12-8 000 years ago);
- 3. Holocene microlithic assemblages (8 000 years ago to the Colonial Period); and

4. Holocene assemblages with pottery (2 000 years ago to the Historic Period) closely associated with the arrival of pastoralist communities into South Africa (Mitchell 1997; 2002).

Animals were trapped and hunted with spears and arrows on which were mounted well-crafted stone blades. Bands moved with the seasons as they followed game into higher lands in the spring and early summer months, when plant foods could also be found. When available, rock overhangs became shelters; otherwise, windbreaks were built. Shellfish, crayfish, seals, and seabirds were also important sources of food, as were fish caught on lines, with spears, in traps, and possibly with nets.

Elements of material culture characteristic of the LSA that reflect cultural modernity have been summarised as follows (Deacon 1984):

- Symbolic and representational art (paintings and engravings);
- Items of personal adornment such as decorated ostrich eggshell, decorated bone tools and beads, pendants and amulets of ostrich eggshell, marine and freshwater shells;
- Specialized hunting and fishing equipment in the form of bows and arrows, fish hooks and sinkers;
- A greater variety of specialized tools including bone needles and awls and bone skin-working tools;
- Specialized food gathering tools and containers such as bored stone digging stick weights, carrying bags
  of leather and netting, ostrich eggshell water containers, tortoiseshell bowls and scoops and later pottery
  and stone bowls;
- Formal burial of the dead in graves, sometimes covered with painted stones or grindstones and accompanied by grave goods;
- The miniaturization of selected stone tools linked to the practice of hafting for composite tools production; and
- A characteristic range of specialized tools designed for making some of the items listed above.

## Iron Age<sup>4</sup>

Archaeological evidence shows that Bantu-speaking agriculturists first settled in southern Africa around AD 300. Bantu-speakers originated in the vicinity of modem Cameroon from where they began to move eastwards and southwards, some time after 400 BC, skirting around the equatorial forest. An extremely rapid spread throughout much of sub-equatorial Africa followed: dating shows that the earliest communities in Tanzania and South Africa are separated in time by only 200 years, despite the 3 000 km distance between the two regions. It seems likely that the speed of the spread was a consequence of agriculturists deliberately seeking iron ore sources and particular combinations of soil and climate suitable for the cultivation of their crops.

The earliest agricultural sites in KwaZulu-Natal date to between AD 400 and 550. All are situated close to sources of iron ore, and within 15 km of the coast. Current evidence suggests it may have been too dry

<sup>&</sup>lt;sup>4</sup> Whitelaw (1997). See also Whitelaw (1991, 2009).

eThembeni Cultural Heritage for Triplo4 Sustainable Solutions

further inland at this time for successful cultivation. From 650 onwards, however, climatic conditions improved and agriculturists expanded into the valleys of KwaZulu-Natal, where they settled close to rivers in savanna or bushveld environments. There is a considerable body of information available about these early agriculturists.

Seed remains show that they cultivated finger millet, bulrush millet, sorghum and probably the African melon. It seems likely that they also planted African groundnuts and cowpeas, though direct evidence for these plants is lacking from the earlier periods. Faunal remains indicate that they kept sheep, cattle, goats, chickens and dogs, with cattle and sheep providing most of the meat. Men hunted, perhaps with dogs, but hunted animals made only a limited contribution to the diet in the region.

Metal production was a key activity since it provided the tools of cultivation and hunting. The evidence indicates that people who worked metal lived in almost every village, even those that were considerable distances from ore sources.

Large-scale excavations in recent years have provided data indicating that first-millennium agriculturist society was patrilineal and that men used cattle as bridewealth in exchange for wives. On a political level, society was organised into chiefdoms that, in our region, may have had up to three hierarchical levels. The villages of chiefs tended to be larger than others, with several livestock enclosures, and some were occupied continuously for lengthy periods. Social forces of the time resulted in the concentration of unusual items on these sites. These include artefacts that originated from great distances, ivory items (which as early as AD 700 appear to have been a symbol of chieftainship), and initiation paraphernalia.

This particular way of life came to an end around AD 1000, for reasons that we do not yet fully understand. There was a radical change in the decorative style of agriculturist ceramics at this time, while the preferred village locations of the last four centuries were abandoned in favour of sites along the coastal littoral. In general, sites dating to between 1050 and 1250 are smaller than most earlier agriculturist settlements. It is tempting to see in this change the origin of the Nguni settlement pattern. Indeed, some archaeologists have suggested that the changes were a result of the movement into the region of people who were directly ancestral to the Nguni-speakers of today. Others prefer to see the change as the product of social and cultural restructuring within resident agriculturist communities.

Whatever the case, it seems likely that this new pattern of settlement was in some way influenced by a changing climate, for there is evidence of increasing aridity from about AD 900. A new pattern of economic inter-dependence evolved that is substantially different from that of earlier centuries, and is one that continued into the colonial period nearly 500 years later.

# **APPENDIX C METHODOLOGY**

#### Site survey

eThembeni staff members inspected the proposed activity area on 14 February 2014 and completed a controlled-exclusive surface survey, where 'sufficient information exists on an area to make solid and defensible assumptions and judgements about where [heritage resource] sites may and may not be' and 'an inspection of the surface of the ground, wherever this surface is visible, is made, with no substantial attempt to clear brush, turf, deadfall, leaves or other material that may cover the surface and with no attempt to look beneath the surface beyond the inspection of rodent burrows, cut banks and other exposures that are observed by accident' (King 1978; see bibliography for other references informing methodological approach).

The site survey comprised a visual survey of the proposed activity area. Geographic coordinates were obtained using a handheld Garmin global positioning unit (WGS 84).

#### Database and literature review

No archaeological site data was available for the project area from the SAHRIS database. A concise account of the archaeology of the broader study area was compiled from sources including those listed in the bibliography.

#### Heritage Impact Assessment reports relevant to the study area

The following HIAs have been undertaken within 5 km of the study area:

#### Assessment of heritage resource value and significance

Heritage resources are significant only to the extent that they have public value, as demonstrated by the following guidelines for determining site significance developed by Heritage Western Cape (HWC 2007) and utilised during this assessment.

#### Grade I Sites (National Heritage Sites)

Regulation 43 Government Gazette no 6820. 8 No. 24893 30 May 2003, Notice No. 694 states that: Grade I heritage resources are heritage resources with qualities so exceptional that they are of special national significance should be applied to any heritage resource which is

- a) Of outstanding significance in terms of one or more of the criteria set out in section 3(3) of the NHRA;
- b) Authentic in terms of design, materials, workmanship or setting; and is of such universal value and symbolic importance that it can promote human understanding and contribute to nation building, and its loss would significantly diminish the national heritage.
- 1. Is the site of outstanding national significance?
- 2. Is the site the best possible representative of a national issue, event or group or person of national historical importance?
- 3. Does it fall within the proposed themes that are to be represented by National Heritage Sites?
- 4. Does the site contribute to nation building and reconciliation?
- 5. Does the site illustrate an issue or theme, or the side of an issue already represented by an existing National Heritage Site or would the issue be better represented by another site?
- 6. Is the site authentic and intact?
- 7. Should the declaration be part of a serial declaration?
- 8. Is it appropriate that this site be managed at a national level?
- 9. What are the implications of not managing the site at national level?

### Grade II Sites (Provincial Heritage Sites)

Regulation 43 Government Gazette no 6820. 8 No. 24893 30 May 2003, Notice No. 694 states that: Grade II heritage resources are those with special qualities which make them significant in the context of a province or region and should be applied to any heritage resource which -

- a) is of great significance in terms of one or more of the criteria set out in section 3(3) of the NHRA; and
- (b) enriches the understanding of cultural, historical, social and scientific development in the province or region in which it is situated, but that does not fulfil the criteria for Grade 1 status.

Grade II sites may include, but are not limited to -

- (a) places, buildings, structures and immovable equipment of cultural significance;
- (b) places to which oral traditions are attached or which are associated with living heritage;
- (c) historical settlements and townscapes;
- (d) landscapes and natural features of cultural significance;
- (e) geological sites of scientific or cultural importance;
- (f) archaeological and palaeontological sites; and
- (g) graves and burial grounds.

The cultural significance or other special value that Grade II sites may have, could include, but are not limited to –

- (a) its importance in the community or pattern of the history of the province;
- (b) the uncommon, rare or endangered aspects that it possess reflecting the province's natural or cultural heritage
- (c) the potential that the site may yield information that will contribute to an understanding of the province's natural or cultural heritage;
- (d) its importance in demonstrating the principal characteristics of a particular class of the province's natural or cultural places or objects;
- (e) its importance in exhibiting particular aesthetic characteristics valued by a community or cultural group in the province;
- (f) its importance in demonstrating a high degree of creative or technical achievement at a particular period in the development or history of the province;
- (g) its strong or special association with a particular community or cultural group for social, cultural or spiritual reasons; and
- (h) its strong or special association with the life or work of a person, group or organization of importance in the history of the province.

## Grade III (Local Heritage Resources)

Regulation 43 Government Gazette no 6820. 8 No. 24893 30 May 2003, Notice No. 694 states that: Grade III heritage status should be applied to any heritage resource which

- (a) fulfils one or more of the criteria set out in section 3(3) of the NHRA; or
- (b) in the case of a site contributes to the environmental quality or cultural significance of a larger area which fulfils one of the above criteria, but that does not fulfill the criteria for Grade 2 status.

## Grade IIIA

This grading is applied to buildings and sites that have sufficient intrinsic significance to be regarded as local heritage resources; and are significant enough to warrant *any* alteration being regulated. The significances of these buildings and/or sites should include at least some of the following characteristics:

- Highly significant association with a
  - o historic person
  - $\circ$  social grouping
  - o historic events
  - o historical activities or roles
  - public memory

- Historical and/or visual-spatial landmark within a place
- High architectural quality, well-constructed and of fine materials
- Historical fabric is mostly intact (this fabric may be layered historically and/or past damage should be easily reversible)
- Fabric dates to the early origins of a place
- Fabric clearly illustrates an historical period in the evolution of a place
- Fabric clearly illustrates the key uses and roles of a place over time
- Contributes significantly to the environmental quality of a Grade I or Grade II heritage resource or a conservation/heritage area

Such buildings and sites may be representative, being excellent examples of their kind, or may be rare: as such they should receive maximum protection at local level.

#### Grade IIIB

This grading is applied to buildings and/or sites of a marginally lesser significance than grade IIIA; and such marginally lesser significance argues against the regulation of internal alterations. Such buildings and sites may have similar significances to those of a grade IIIA building or site, but to a lesser degree. Like grade IIIA buildings and sites, such buildings and sites may be representative, being excellent examples of their kind, or may be rare, but less so than grade IIIA examples: as such they should receive less stringent protection than grade IIIA buildings and sites at local level and internal alterations should not be regulated (in this context).

#### Grade IIIC

This grading is applied to buildings and/or sites whose significance is, in large part, a significance that contributes to the character or significance of the environs. These buildings and sites should, as a consequence, only be protected and regulated *if the significance of the environs is sufficient to warrant protective measures*. In other words, these buildings and/or sites will only be protected if they are within declared conservation or heritage areas.

#### Assessment of development impacts

A heritage resource impact may be defined broadly as the net change, either beneficial or adverse, between the integrity of a heritage site with and without the proposed development. Beneficial impacts occur wherever a proposed development actively protects, preserves or enhances a heritage resource, by minimising natural site erosion or facilitating non-destructive public use, for example. More commonly, development impacts are of an adverse nature and can include:

- destruction or alteration of all or part of a heritage site;
- isolation of a site from its natural setting; and / or
- introduction of physical, chemical or visual elements that are out of character with the heritage resource and its setting.

Beneficial and adverse impacts can be direct or indirect, as well as cumulative, as implied by the aforementioned examples. Although indirect impacts may be more difficult to foresee, assess and quantify, they must form part of the assessment process. The following assessment criteria have been used to assess the impacts of the proposed development on identified heritage resources:

Criteria	Rating Scales	Notes		
	Positive	An evaluation of the type of effect the construction, operation and		
Nature	Negative	management of the proposed development would have on the		
	Neutral	heritage resource.		
	Low	Site-specific, affects only the development footprint.		
Extent	Medium	Local (limited to the site and its immediate surroundings, including the surrounding towns and settlements within a 10 km radius);		
	High	Regional (beyond a 10 km radius) to national.		
	Low	0-4 years (i.e. duration of construction phase).		
Duration	Medium	5-10 years.		
	High	More than 10 years to permanent.		
	Low	Where the impact affects the heritage resource in such a way that its significance and value are minimally affected.		
Intensity	Medium	Where the heritage resource is altered and its significance and value are measurably reduced.		
	High	Where the heritage resource is altered or destroyed to the extent that its significance and value cease to exist.		
	Low	No irreplaceable resources will be impacted.		
Potential for impact on	Medium	Resources that will be impacted can be replaced, with effort.		
irreplaceable resources	High	There is no potential for replacing a particular vulnerable resource that will be impacted.		
		A combination of any of the following:		
	Low	- Intensity, duration, extent and impact on irreplaceable resources		
		are all rated low.		
Consequence a combination of extent,		<ul> <li>Intensity is low and up to two of the other criteria are rated medium.</li> <li>Intensity is medium and all three other criteria are rated low.</li> </ul>		
duration, intensity and the potential for impact on	Medium	Intensity is medium and at least two of the other criteria are rated medium.		
irreplaceable resources).		Intensity and impact on irreplaceable resources are rated high, with		
	High	any combination of extent and duration.		
	riigii	Intensity is rated high, with all of the other criteria being rated		
		medium or higher.		
	Low	It is highly unlikely or less than 50 % likely that an impact will occur.		
Probability (the likelihood	Medium	It is between 50 and 70 % certain that the impact will occur.		
of the impact occurring)	High	It is more than 75 % certain that the impact will occur or it is definite		
		that the impact will occur.		
		Low consequence and low probability.		
	Low	Low consequence and medium probability.		
Significance		Low consequence and high probability.		
(all impacts including		Medium consequence and low probability.		
potential cumulative	Medium	Medium consequence and medium probability.		
impacts)		Medium consequence and high probability. High consequence and low probability.		
		High consequence and medium probability.		
	High	High consequence and high probability.		
	1			

## Assumptions and limitations of this HIA

- The description of the proposed project, provided by the client, is accurate.
- The public consultation process undertaken as part of the Environmental Impact Assessment is sufficient and adequate and does not require repetition as part of the HIA.
- Soil surface visibility varied from good to non-existent. Heritage resources might be present below the surface or in areas of dense vegetation and we remind the client that the NHRA requires that a developer cease all work immediately and observe the protocol in Section 9 of this report should any heritage resources, as defined in the Act, be discovered during the course of development activities.
- No subsurface investigation (including excavations or sampling) were undertaken, since a permit from Amafa is required to disturb a heritage resource.
- eThembeni is not able to provide a specialist palaeontological assessment for this project and informed the client as much at the time of quotation.
- A key concept in the management of heritage resources is that of non-renewability: damage to or destruction of most resources, including that caused by bona fide research endeavours, cannot be reversed or undone. Accordingly, management recommendations for heritage resources in the context of development are as conservative as possible.
- Human sciences are necessarily both subjective and objective in nature. eThembeni staff members strive to manage heritage resources to the highest standards in accordance with national and international best practice, but recognise that their opinions might differ from those of other heritage practitioners.
- Staff members involved in this project have no vested interest in it; are qualified to undertake the tasks as described in the terms of reference (refer to Appendix D); and comply at all times with the Codes of Ethics and Conduct of the Association of Southern African Professional Archaeologists.
- eThembeni staff members take no personal or professional responsibility for the misuse of the information contained in this report, although they will take all reasonable precautions against such misuse.

# **APPENDIX D SPECIALIST COMPETENCY AND DECLARATION OF INDEPENDENCE**

#### Specialist competency

Len van Schalkwyk is accredited by the Cultural Resources Management section of the Association of South African Professional Archaeologists (ASAPA) to undertake HIAs in South Africa. Mr van Schalkwyk has a master's degree in archaeology (specialising in the history of early farmers in southern Africa) from the University of Cape Town and 25 years' experience in heritage management. He has worked on projects as diverse as the establishment of the Ondini Cultural Museum in Ulundi, the cultural management of Chobe National Park in Botswana and various archaeological excavations and oral history recording projects. He was part of the writing team that produced the KwaZulu-Natal Heritage Act 1997. He has worked with many rural communities to establish integrated heritage and land use plans and speaks good Zulu.

Mr van Schalkwyk left his position as assistant director of Amafa aKwaZulu-Natali, the provincial heritage management authority, to start eThembeni in partnership with Elizabeth Wahl, who was head of archaeology at Amafa at the time. Over the past decade they have undertaken almost 1000 HIAs throughout South Africa, as well as in Mozambique.

Elizabeth Wahl has a BA Honours in African Studies from the University of Cape Town, majoring in archaeology, and has completed various Masters courses in Heritage and Tourism at the University of KwaZulu-Natal. She is currently studying for an MPhil in the Conservation of the Built Environment at the University of Cape Town. She is also a member of ASAPA.

Ms Wahl was an excavator and logistical coordinator for Glasgow University Archaeological Research Division's heritage programme at Isandlwana Battlefield; has undertaken numerous rock painting surveys in the uKhahlamba/Drakensberg Mountains, northern KwaZulu-Natal, the Cederberg and the Koue Bokkeveld in the Cape Province; and was the principal excavator of Scorpion Shelter in the Cape Province, and Lenjane and Crystal Shelters in KwaZulu-Natal. Ms Wahl compiled the first cultural landscape management plan for the Mnweni Valley, northern uKhahlamba/Drakensberg, and undertook an assessment of and made recommendations for cultural heritage databases and organisational capacity in parts of Lesotho and South Africa for the Global Environment Facility of the World Bank for the Maloti Drakensberg Transfrontier Conservation and Development Area. She developed the first cultural heritage management plan for the uKhahlamba Drakensberg Park World Heritage Site, following UNESCO recommendations for rock art management in southern Africa.

#### **Declaration of independence**

We declare that Len van Schalkwyk, Elizabeth Wahl and eThembeni Cultural Heritage have no financial or personal interest in the proposed development, nor its developers or any of its subsidiaries, apart from in the provision of HIA and management consulting services.

LOS Schalby?

-ANH