Phase 1 Cultural Heritage Impact Assessment:

THE DEVELOPMENT OF A FUEL FILLING STATION ON PART OF PORTION 119, MIDDELBURG TOWN AND TOWNLANDS 287JS, STEVE TSHWETE LOCAL MUNICIPALITY, MPUMALANGA PROVINCE

Prepared for:

Envirolution Consulting: Ms S Bolingo

• Address: Vista Place Suite 1a & 2, No. 52, Cnr Vorster Avenue & Glen Avenue, Glenanda; Tel: 0861 44 44 99; E-mail: sheila@envirolution.co.za

Prepared by:

J A van Schalkwyk (D Litt et Phil),

- Heritage Consultant: ASAPA Registration No.: 164 Principal Investigator: Iron Age, Colonial Period, Industrial Heritage.
- Postal Address: 62 Coetzer Avenue, Monument Park, 0181; Tel: 076 790 6777; E-mail: jvschalkwyk@mweb.co.za

Report No: 2020/JvS/064

- Status: Final
- Date: October 2020
- Revision No: -
- Date: -

Submission of the report:

It remains the responsibility of the client to submit the report to the South African Heritage Resources Agency (SAHRA) or relevant Provincial Heritage Resources Agency (PHRA) by means of the online SAHRIS System.



Copyright:

This report is intended solely for the use of the individual or entity to whom it is addressed or to whom it was meant to be addressed. It is provided solely for the purposes set out in it and may not, in whole or in part, be used for any other purpose or by a third party, without the author's prior written consent.

Specialist competency:

Johan A van Schalkwyk, D Litt et Phil, heritage consultant, has been working in the field of heritage management for more than 40 years. Originally based at the National Museum of Cultural History, Pretoria, he has actively done research in the fields of anthropology, archaeology, museology, tourism and impact assessment. This work was done in Limpopo Province, Gauteng, Mpumalanga, North West Province, Eastern Cape Province, Northern Cape Province, Botswana, Zimbabwe, Malawi, Lesotho and Swaziland. Based on this work, he has curated various exhibitions at different museums and has published more than 70 papers, most in scientifically accredited journals. During this period, he has done more than 2000 impact assessments (archaeological, anthropological, historical and social) for various government departments and developers. Projects include environmental management frameworks, roads, pipeline-, and power line developments, dams, mining, water purification works, historical landscapes, refuse dumps and urban developments.

ha the

J A van Schalkwyk Heritage Consultant October 2020



SPECIALIST DECLARATION

I, J A van Schalkwyk, as the appointed independent specialist, in terms of the 2014 EIA Regulations (as amended), hereby declare that I:

- I act as the independent specialist in this application;
- I perform the work relating to the application in an objective manner, even if this results in views and findings that are not favourable to the applicant;
- regard the information contained in this report as it relates to my specialist input/study to be true and correct, and do not have and will not have any financial interest in the undertaking of the activity, other than remuneration for work performed in terms of the NEMA, the Environmental Impact Assessment Regulations, 2014 (as amended) and any specific environmental management Act;
- I declare that there are no circumstances that may compromise my objectivity in performing such work;
- I have expertise in conducting the specialist report relevant to this application, including knowledge
 of the Act, Regulations and any guidelines that have relevance to the proposed activity;
- I will comply with the Act, Regulations and all other applicable legislation;
- I have no, and will not engage in, conflicting interests in the undertaking of the activity;
- I have no vested interest in the proposed activity proceeding;
- I undertake to disclose to the applicant and the competent authority all material information in my
 possession that reasonably has or may have the potential of influencing any decision to be taken
 with respect to the application by the competent authority; and the objectivity of any report, plan
 or document to be prepared by myself for submission to the competent authority;
- I have ensured that information containing all relevant facts in respect of the specialist input/study
 was distributed or made available to interested and affected parties and the public and that
 participation by interested and affected parties was facilitated in such a manner that all interested
 and affected parties were provided with a reasonable opportunity to participate and to provide
 comments on the specialist input/study;
- I have ensured that the comments of all interested and affected parties on the specialist input/study were considered, recorded and submitted to the competent authority in respect of the application;
- all the particulars furnished by me in this specialist input/study are true and correct; and
- I realise that a false declaration is an offence in terms of regulation 48 and is punishable in terms of section 24F of the Act.

Signature of the specialist

Behr Mingh

J A van Schalkwyk October 2020

EXECUTIVE SUMMARY

Phase 1 Cultural Heritage Impact Assessment: THE DEVELOPMENT OF A FUEL FILLING STATION ON PART OF PORTION 119, MIDDELBURG TOWN AND TOWNLANDS 287JS, STEVE TSHWETE LOCAL MUNICIPALITY, MPUMALANGA PROVINCE

It is proposed to develop a fuel filling station on Part of Portion 119 of the farm Middelburg Town and Townlands 287JS, in Nazareth township on the south-eastern outskirts of Middelburg, Mpumalanga.

In accordance with Section 38 of the NHRA, an independent heritage consultant was appointed by *Envirolution Consulting (Pty) Ltd* to conduct a cultural heritage assessment to determine if the development of the fuel filling station would have an impact on any sites, features or objects of cultural heritage significance.

This report describes the methodology used, the limitations encountered, the heritage features that were identified and the recommendations and mitigation measures proposed relevant to this. The investigation consisted of a desktop study (archival sources, database survey, maps and aerial imagery) and a physical survey that also included the interviewing of relevant people. It should be noted that the implementation of the mitigation measures is subject to SAHRA/PHRA's approval.

The cultural landscape qualities of the region essentially consist of two components. The first is a rural area in which the human occupation is made up of a very limited pre-colonial (Stone Age and Iron Age) occupation and a much later colonial (farmer) component. The second component is a mining and urban one which developed during the last 150 years or less.

Identified sites

During the physical survey no sites, features or objects of cultural significance were identified.

Impact assessment and proposed mitigation measures

Impact analysis of cultural heritage resources under threat of the proposed development, is based on the present understanding of the development:

• For the current study, as no sites, features or objects of cultural significance were identified, no mitigation measures are proposed.

Legal requirements

The legal requirements related to heritage specifically are specified in Section 3 of this report. For this Proposed Project, the assessment has determined that no sites, features or objects of heritage significance occur in the project area. If heritage features are identified during construction, as stated in the management recommendation, these finds would have to be assessed by a specialist, after which a decision will be made regarding the application for relevant permits.

Reasoned opinion as to whether the proposed activity should be authorised:

• From a heritage point of view, it is recommended that the Proposed Project be allowed to continue on acceptance of the mitigation measures presented above and the conditions proposed below.

Conditions for inclusion in the environmental authorisation:

- The Palaeontological Sensitivity Map (http://www.sahra.org.za/sahris/map/palaeo) indicate that project area has a moderate sensitivity of fossil remains to be found and therefore a palaeontological desktop study is required.
- Should archaeological sites or graves be exposed during construction work, it must immediately be reported to a heritage practitioner so that an investigation and evaluation of the finds can be made.

Baha Vingle

J A van Schalkwyk Heritage Consultant October 2020

TECHNICAL SUMMARY

Project description	
Description	Development of a fuel filling station in Nazareth, Middelburg
Project name	Nazareth Fuel Filling Station

Applicant

-

Environmental assessment practitioner
Envirolution
Ms S Bolingo

Property details						
Province	Mpu	malanga				
Magisterial district	Midd	elburg				
Local Municipality	Steve	Tshwete				
Topo-cadastral map	2529	DC				
Farm name	Midd	elburg Town an	d Townlands 28	7JS		
Closest town	Midd	elburg				
Coordinates	Centi	Centre point (approximate)				
	No	Latitude	Longitude	No	Latitude	Longitude
	1	S 25,78536	E 29,50319			
	.kml files1		* =			

Development criteria in terms of Section 38(1) of the NHR Act	Yes/No
Construction of road, wall, power line, pipeline, canal or other linear form of development	No
or barrier exceeding 300m in length	
Construction of bridge or similar structure exceeding 50m in length	No
Development exceeding 5000 sq m	Yes
Development involving three or more existing erven or subdivisions	No
Development involving three or more erven or divisions that have been consolidated	No
within past five years	
Rezoning of site exceeding 10 000 sq m	No
Any other development category, public open space, squares, parks, recreation grounds	No

Land use	
Previous land use	Farming
Current land use	Vacant

¹ Left click on the icon to open the file in Google Earth, if installed on the computer. Alternatively, right click on the icon. In dialog box, select "Save Embedded File to Disk" and save to folder of choice.

TABLE OF CONTENTS

	Page
SPECIALIST DECLARATION	II
EXECUTIVE SUMMARY	III
TECHNICAL SUMMARY	V
COMPLIANCE WITH APPENDIX 6 OF THE 2014 EIA REGULATIONS (AS AMENDED)	IX
1. INTRODUCTION	1
2. LEGISLATIVE FRAMEWORK	2
3. HERITAGE RESOURCES	3
4. PROJECT DESCRIPTION	4
5. STUDY APPROACH AND METHODOLOGY	6
6. DESCRIPTION OF THE AFFECTED ENVIRONMENT	
7. SURVEY RESULTS	14
8. IMPACT ASSESSMENT RATINGS AND MITIGATION MEASURES	15
9. MANAGEMENT MEASURES	
10. CONCLUSIONS AND RECOMMENDATIONS	
11. REFERENCES	19
12. ADDENDUM	21
1. Indemnity and terms of use of this report	21
2. Assessing the significance of heritage resources and potential impacts	22
3. Mitigation measures	25
4. Relocation of graves	27
5. Curriculum vitae	

LIST OF FIGURES

	Page
Figure 1. Location of the project area in regional context	5
Figure 2. Location of the farm portion indicated in red	6
Figure 3. Location of known heritage sites and features in relation to the project area	8
Figure 4. Map indicating the track log of the field survey	9
Figure 5. Views over the project area	10
Figure 6. The Palaeontological sensitivity of the project area	10
Figure 7. Section of Jeppe's Map of the Transvaal (1899)	12
Figure 8. Aerial view of the project area dating to 1943	13
Figure 9. Aerial view of the project area dating to 1964	13
Figure 10. Aerial view of the project area dating to 2020	14
Figure 11. Location of heritage sites in the project area	15

LIST OF TABLES

	Page
Table 1: Pre-Feasibility Assessment	7
Table 3A: Construction Phase: Environmental Management Programme for the project	17
Table 3B: Operation Phase: Environmental Management Programme for the project	17

GLOSSARY OF TERMS AND ABBREVIATIONS

TERMS

Bioturbation: The burrowing by small mammals, insects and termites that disturb archaeological deposits.

Cumulative impacts: In relation to an activity, means the past, current and reasonably foreseeable future impact of an activity, considered together with the impact of activities associated with that activity, that in itself may not be significant, but may become significant when added to existing and reasonably foreseeable impacts eventuating from similar or diverse activities.

Debitage: Stone chips discarded during the manufacture of stone tools.

Factory site: A specialised archaeological site where a specific set of technological activities has taken place – usually used to describe a place where stone tools were made.

Historic Period: Since the arrival of the white settlers - c. AD 1830 - in this part of the country.

Holocene: The most recent time period, which commenced c. 10 000 years ago.

Iron Age (also referred to as **Early Farming Communities**): Period covering the last 1800 years, when new people brought a new way of life to southern Africa. They established settled villages, cultivated domestic crops such as sorghum, millet and beans, and herded cattle, sheep and goats. As they produced their own iron tools, archaeologists call this the Iron Age.

Early Iron Age	AD 200 - AD 900
Middle Iron Age	AD 900 - AD 1300
Later Iron Age	AD 1300 - AD 1830

Midden: The accumulated debris resulting from human occupation of a site.

Mitigation, means to anticipate and prevent negative impacts and risks, then to minimise them, rehabilitate or repair impacts to the extent feasible.

National Estate: The collective heritage assets of the Nation.

Pleistocene: Geological time period of 3 000 000 to 20 000 years ago.

Stone Age: The first and longest part of human history is the Stone Age, which began with the appearance of early humans between 3-2 million years ago. Stone Age people were hunters, gatherers and scavengers who did not live in permanently settled communities. Their stone tools preserve well and are found in most places in South Africa and elsewhere.

Early Stone Age	2 500 000 - 250 000 Before Present
Middle Stone Age	250 000 - 40-25 000 BP
Later Stone Age	40-25 000 - until c. AD 200

Tradition: As used in archaeology, it is a seriated sequence of artefact assemblages, particularly ceramics.

ACRONYMS and ABBREVIATIONS

AD	Anno Domini (the year 0)
ASAPA	Association of Southern African Professional Archaeologists

BCEBefore the Common Era (the year 0)BPBefore Present (calculated from 1950 when radio-carbon dating was establ	ished)
BP Before Present (calculated from 1950 when radio-carbon dating was estable	ished)
CE Common Era (the year 0)	
CRM Cultural Resources Management	
CS-G Chief Surveyor-General	
DMRE Department of Mineral Resources and Energy	
EAP Environmental Assessment Practitioner	
ECO Environmental Control Officer	
EIA Early Iron Age	
EIA Environmental Impact Assessment	
EMPr Environmental Management Programme	
ESA Early Stone Age	
HIA Heritage Impact Assessment	
I & AP's Interested and Affected Parties	
ICOMOS International Council on Monuments and Sites	
LIA Late Iron Age	
LSA Later Stone Age	
MIA Middle Iron Age	
MSA Middle Stone Age	
NASA National Archives of South Africa	
NEMA National Environmental Management Act 107 of 1998	
NHRA National Heritage Resources Act	
PHRA Provincial Heritage Resources Agency	
SAHRA South African Heritage Resources Agency	
SAHRIS South African Heritage Resources Information System	
WUL Water Use Licence	

COMPLIANCE WITH APPENDIX 6 OF THE 2014 EIA REGULATIONS (AS AMENDED)

Requirements of Appendix 6 – GN R982	Addressed in th Specialist Report
1. (1) A specialist report prepared in terms of these Regulations must contain-	
a) details of-	
i. the specialist who prepared the report; and	Front page
ii. the expertise of that specialist to compile a specialist report including a	Page i
curriculum vitae;	Addendum Section 5
b) a declaration that the specialist is independent in a form as may be specified by the competent authority;	Page ii
 c) an indication of the scope of, and the purpose for which, the report was prepared; 	Section 1
(cA) an indication of the quality and age of base data used for the specialist report;	Section 4
	Section 7
(cB) a description of existing impacts on the site, cumulative impacts of the proposed	Section 7
development and levels of acceptable change;	Continu A
 d) the duration, date and season of the site investigation and the relevance of the season to the outcome of the assessment; 	Section 4
e) a description of the methodology adopted in preparing the report or carrying	Section 4
out the specialised process inclusive of equipment and modelling used;	
f) details of an assessment of the specific identified sensitivity of the site related to	Section 7;
the proposed activity or activities and its associated structures and	Figure 11
infrastructure, inclusive of a site plan identifying site alternatives;	
g) an identification of any areas to be avoided, including buffers;	Section 8
h) a map superimposing the activity including the associated structures and	Figure 11
infrastructure on the environmental sensitivities of the site including areas to be	Section 7 & 8
avoided, including buffers;	
 a description of any assumptions made and any uncertainties or gaps in knowledge; 	Section 2
j) a description of the findings and potential implications of such findings on the	Section 7
impact of the proposed activity or activities;	
k) any mitigation measures for inclusion in the EMPr;	Section 8 & 10
 any conditions for inclusion in the environmental authorisation; 	Section 10
m) any monitoring requirements for inclusion in the EMPr or environmental	Section 9
authorisation;	
n) a reasoned opinion-	
 whether the proposed activity, activities or portions thereof should be authorised; 	Section 10
(iA) regarding the acceptability of the proposed activity or activities; and	
ii. if the opinion is that the proposed activity, activities or portions thereof	Section 8, 9 & 10
should be authorised, any avoidance, management and mitigation	Section 0, 5 & 10
measures that should be included in the EMPr, and where applicable, the	
closure plan;	
o) a description of any consultation process that was undertaken during the course	-
of preparing the specialist report;	
p) a summary and copies of any comments received during any consultation	-
process and where applicable all responses thereto; and	
q) any other information requested by the competent authority.	-
2) Where a government notice by the Minister provides for any protocol or minimum	-
nformation requirement to be applied to a specialist report, the requirements as	
indicated in such notice will apply.	

Phase 1 Cultural Heritage Impact Assessment: THE DEVELOPMENT OF A FUEL FILLING STATION ON PART OF PORTION 119, MIDDELBURG TOWN AND TOWNLANDS 287JS, STEVE TSHWETE LOCAL MUNICIPALITY, MPUMALANGA PROVINCE

1. INTRODUCTION

1.1 Background

It is proposed to develop a fuel filling station on Part of Portion 119 of the farm Middelburg Town and Townlands 287JS, in Nazareth township on the south-eastern outskirts of Middelburg, Mpumalanga.

Envirolution Consulting (Pty) Ltd was contracted as the independent environmental consultant to undertake the environmental impact assessment (EIA) and Water Use License (WUL) application for the development of the fuel filling station.

South Africa's heritage resources, also described as the 'national estate', comprise a wide range of sites, features, objects and beliefs. However, according to Section 27(18) of the National Heritage Resources Act, No. 25 of 1999 (NHRA), no person may destroy, damage, deface, excavate, alter, remove from its original position, subdivide or change the planning status of any heritage site without a permit issued by the heritage resources authority responsible for the protection of such site.

In accordance with Section 38 of the NHRA, an independent heritage consultant was appointed by *Envirolution Consulting (Pty) Ltd* to conduct a cultural heritage assessment to determine if the development of the fuel filling station would have an impact on any sites, features or objects of cultural heritage significance.

This report forms part of the Environmental Impact Assessment (EIA) as required by the EIA Regulations in terms of the National Environmental Management Act, 1998 (Act No. 107 of 1998) as amended and is intended for submission to the South African Heritage Resources Agency (SAHRA).

1.2 Terms and references

The aim of a full heritage impact assessment (HIA) investigation is to provide an informed heritagerelated opinion about the proposed development by an appropriate heritage specialist. The objectives are to identify heritage resources (involving site inspections, existing heritage data and additional heritage specialists if necessary); assess their significances; assess alternatives in order to promote heritage conservation issues; and to assess the acceptability of the proposed development from a heritage perspective.

The result of this investigation is a HIA report indicating the presence/ absence of heritage resources and how to manage them in the context of the proposed development.

Depending on SAHRA's acceptance of this report, the developer may receive permission to proceed with the proposed development, on condition of successful implementation of proposed mitigation measures.

1.2.1 Scope of work

The aim of this study is to determine the cultural heritage significance of the area where the fuel filling station is to be developed. This included:

- Conducting a desk-top investigation of the project area; and
- A visit to the proposed project area.

The project area includes the following properties:

• Part of Portion 119, Middelburg.

The objectives were to:

- Evaluate the potential impacts of construction, operation and maintenance of the proposed development on archaeological, cultural and historical resources;
- Recommend mitigation measures to ameliorate any negative impacts on areas of archaeological, cultural or historical importance; and
- Provide guideline measures to manage any impacts that might occur during the proposed project's construction and implementation phases.

1.2.2 Assumptions and Limitations

The investigation has been influenced by the following factors:

- It is assumed that the description of the proposed project, provided by the client, is accurate;
- The unpredictability of buried archaeological remains;
- No subsurface investigation (i.e. excavations or sampling) were undertaken, since a permit from SAHRA is required for such activities;
- It is assumed that the public consultation process undertaken as part of the Environmental Impact Assessment (EIA) is sufficient and that it does not have to be repeated as part of the HIA.

2. LEGISLATIVE FRAMEWORK

2.1 Background

HIAs are governed by national legislation and standards and International Best Practise. These include:

- South African Legislation
 - National Heritage Resources Act, 1999 (Act No. 25 of 1999) (NHRA);
 - Mineral and Petroleum Resources Development Act, 2002 (Act No. 22 of 2002) (MPRDA);
 - o National Environmental Management Act 1998 (Act No. 107 of 1998) (NEMA); and
 - National Water Act, 1998 (Act No. 36 of 1998) (NWA).
- Standards and Regulations
 - o South African Heritage Resources Agency (SAHRA) Minimum Standards;
 - Association of Southern African Professional Archaeologists (ASAPA) Constitution and Code of Ethics;
 - Anthropological Association of Southern Africa Constitution and Code of Ethics.
 - International Best Practise and Guidelines
 - ICOMOS Standards (Guidance on Heritage Impact Assessments for Cultural World Heritage Properties); and
 - The UNESCO Convention concerning the Protection of the World Cultural and Natural Heritage (1972).

2.2 Heritage Impact Assessment Studies

South Africa's unique and non-renewable archaeological and palaeontological heritage sites are 'generally' protected in terms of the NHRA (Section 35) and may not be disturbed at all without a permit from the relevant heritage resources authority, subject to the provisions of Section 38(8) of the NHRA.

The NHRA, Section 38, contains requirements for Cultural Resources Management and prospective developments:

"38 (1) Subject to the provisions of subsections (7), (8) and (9), any person who intends to undertake a development categorised as:

(a) the construction of a road, wall, powerline, pipeline, canal or other similar form of linear development or barrier exceeding 300m in length;

(b) the construction of a bridge or similar structure exceeding 50m in length;

(c) any development or other activity which will change the character of a site:

(i) exceeding 5 000 m2 in extent; or

(ii) involving three or more existing erven or subdivisions thereof; or

(iii) involving three or more erven or divisions thereof which have been consolidated within he past five years; or

(iv) the costs of which will exceed a sum set in terms of regulations by SAHRA or a provincial heritage resources authority;

(d) the re-zoning of a site exceeding 10 000 m_2 in extent; or

(e) any other category of development provided for in regulations by SAHRA or a provincial heritage resources authority, must at the very earliest stages of initiating such a development, notify the responsible heritage resources authority and furnish it with details regarding the location, nature and extent of the proposed development."

And:

"38 (3) The responsible heritage resources authority must specify the information to be provided in a report required in terms of subsection (2)(a): Provided that the following must be included:

(a) The identification and mapping of all heritage resources in the area affected;

(b) an assessment of the significance of such resources in terms of the heritage assessment criteria set out in section 6(2) or prescribed under section 7;

(c) an assessment of the impact of the development on such heritage resources;

(d) an evaluation of the impact of the development on heritage resources relative to the sustainable social and economic benefits to be derived from the development;

(e) the results of consultation with communities affected by the proposed development and other interested parties regarding the impact of the development on heritage resources; (f) if heritage resources will be adversely affected by the proposed development, the

consideration of alternatives; and

(g) plans for mitigation of any adverse effects during and after the completion of the proposed development."

3. HERITAGE RESOURCES

3.1 The National Estate

The NHRA defines the heritage resources of South Africa which are of cultural significance or other special value for the present community and for future generations that must be considered part of the national estate to include:

- places, buildings, structures and equipment of cultural significance;
- places to which oral traditions are attached or which are associated with living heritage;
- historical settlements and townscapes;
- landscapes and natural features of cultural significance;
- geological sites of scientific or cultural importance;
- archaeological and palaeontological sites;
- graves and burial grounds, including-

- ancestral graves;
- royal graves and graves of traditional leaders;
- o graves of victims of conflict;
- o graves of individuals designated by the Minister by notice in the Gazette;
- historical graves and cemeteries; and
- o ther human remains which are not covered in terms of the Human Tissue Act, 1983 (Act No. 65 of 1983);
- sites of significance relating to the history of slavery in South Africa;
- movable objects, including-
 - objects recovered from the soil or waters of South Africa, including archaeological and palaeontological objects and material, meteorites and rare geological specimens;
 - o objects to which oral traditions are attached or which are associated with living heritage;
 - ethnographic art and objects;
 - military objects;
 - objects of decorative or fine art;
 - o objects of scientific or technological interest; and
 - books, records, documents, photographic positives and negatives, graphic, film or video material or sound recordings, excluding those that are public records as defined in section 1(xiv) of the National Archives of South Africa Act, 1996 (Act No. 43 of 1996).

3.2 Cultural significance

In the NHRA, Section 2 (vi), it is stated that "cultural significance" means aesthetic, architectural, historical, scientific, social, spiritual, linguistic or technological value or significance. This is determined in relation to a site or feature's uniqueness, condition of preservation and research potential.

According to Section 3(3) of the NHRA, a place or object is to be considered part of the national estate if it has cultural significance or other special value because of

- its importance in the community, or pattern of South Africa's history;
- its possession of uncommon, rare or endangered aspects of South Africa's natural or cultural heritage;
- its potential to yield information that will contribute to an understanding of South Africa's natural or cultural heritage;
- its importance in demonstrating the principal characteristics of a particular class of South Africa's natural or cultural places or objects;
- its importance in exhibiting particular aesthetic characteristics valued by a community or cultural group;
- its importance in demonstrating a high degree of creative or technical achievement at a particular period;
- its strong or special association with a particular community or cultural group for social, cultural or spiritual reasons;
- its strong or special association with the life or work of a person, group or organisation of importance in the history of South Africa; and
- sites of significance relating to the history of slavery in South Africa.

A matrix (see Section 2 of Addendum) was developed whereby the above criteria were applied for the determination of the significance of each identified site. This allowed some form of control over the application of similar values for similar identified sites.

4. PROJECT DESCRIPTION

4.1 Site location

The proposed fuel filling station is to be located east of the N11, in the northern part of Nazareth Township in Middelburg, Steve Tshwete Local Municipality of Mpumalanga Province (Fig. 1). For more information, see the Technical Summary on p. V above.

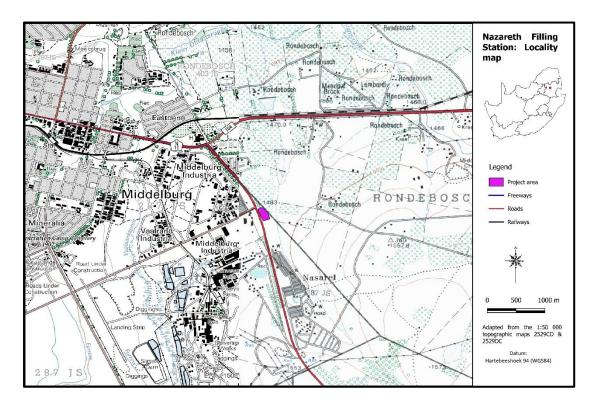


Figure 1. Location of the project area in regional context

4.2 Development proposal

Apart from the locality and size of the site (Fig. 2) and the intended development, i.e. a fuel filling station, no other information was available during the site visit.

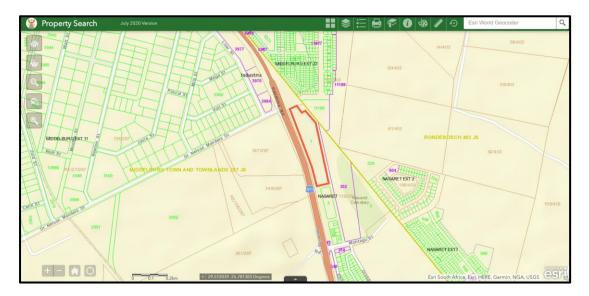


Figure 2. Location of the farm portion indicated in red (https://csg.esri-southafrica.com/portal/apps/webappviewer/index.html

5. STUDY APPROACH AND METHODOLOGY

5.1 Extent of the Study

This survey and impact assessment cover all facets of cultural heritage located in the project area as presented in Section 4 above and illustrated in Figures 1 & 2.

5.2 Methodology

5.2.1 Pre-feasibility assessment

5.2.1.1 Survey of the literature

A survey of the relevant literature was conducted with the aim of reviewing the previous research done and determining the potential of the area. In this regard, various anthropological, archaeological and historical sources were consulted – see list of references in Section 11.

Information on events, sites and features in the larger region were obtained from these sources.

5.2.1.2 Survey of heritage impact assessments (HIAs)

A survey of HIAs done for projects in the region by various heritage consultants was conducted with the aim of determining the heritage potential of the area – see list of references in Section 11.

• Information on sites and features in the larger region were obtained from these sources.

5.2.1.3 Data bases

The Heritage Atlas Database, various SAHRA databases, the Environmental Potential Atlas, the Chief Surveyor General and the National Archives of South Africa were consulted.

- Database surveys produced a number of sites located in the larger region of the proposed development.
- 5.2.1.4 Other sources

Aerial photographs and topocadastral and other maps were also studied - see the list of references below.

• Information of a very general nature were obtained from these sources.

The results of the above investigation are presented in Table 1 and Figure 3 below – see list of references in Section 11 - and can be summarised as follows:

- Sites containing stone tools dating to the Middle Stone Age have been reported from the region to the northeast of the project area;
- Stone walled sites dating to the Late Iron Age occur to the west of the project area;
- Historic structures, inclusive of buildings, monuments and bridges, occur sporadically all over the larger region;
- Formal and informal burial sites occur sporadically throughout the region.

Based on the above assessment, the probability of cultural heritage sites, features and objects occurring in the project area is deemed to be **low**.

Category	Period	Probability	Reference
Landscapes			
Natural/Cultural		Low	Historic maps & aerial photographs
Early hominin	Pliocene – Lower Pleistocene		
	Early hominin	None	-
Stone Age	Lower Pleistocene – Holocene		
	Early Stone Age	Low	
	Middle Stone Age	Low	Heritage Atlas Database
	Later Stone Age	None	-
	Rock Art	None	-
Iron age	Holocene		
	Early Iron Age	None	-
	Middle Iron Age	None	-
	Late Iron Age	Low	Heritage Atlas Database; Huffman (2007);
			Mason (1968)
Colonial period	Holocene		
	Contact period/Early historic	Possible	Nkangale District Municipality (2004);
	Recent history	Possible	Grundlingh (1952); Nkangale District
			Municipality (2004); Van Schalkwyk (2004,
			2008, 2017)
	Industrial heritage	Low	Heritage Atlas Database

Table 1: Pre-Feasibility Assessment

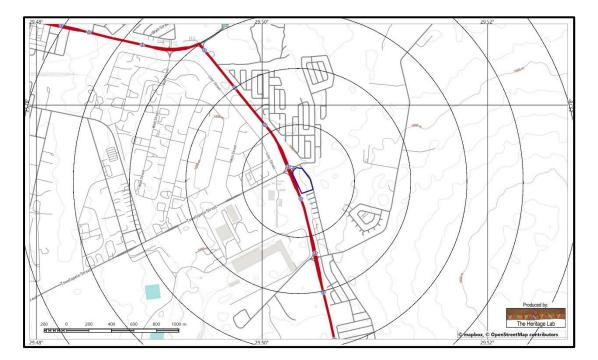


Figure 3. Location of known heritage sites and features in relation to the project area (Circles spaced at a distance of 0,5km: heritage sites = coded green dots)

5.2.2 Field survey

The field survey was done according to generally accepted archaeological practices, and was aimed at locating all possible heritage sites, objects and structures. The area that had to be investigated was identified by *Envirolution Consulting* by means of maps and .kml files indicating the project area. This was loaded onto a Samsung digital device and used in Google Earth during the field survey to access the project area.

The site was visited on 5 October 2020 and was investigated by walking around the property (Fig. 4).

 During the visit, the archaeological visibility was good as no vegetation cover was found on the project area (Fig. 5).

5.2.3 Documentation

All sites, objects and structures that were identified are documented according to the general minimum standards accepted by the archaeological profession. Coordinates of individual localities are determined by means of the *Global Positioning System* (GPS) and plotted on a map. This information is added to the description to facilitate the identification of each locality. Map datum used: Hartebeeshoek 94 (WGS84).

The track log and identified sites were recorded by means of a Garmin Oregon 550 handheld GPS device. Photographic recording was done by means of a Canon EOS 550D digital camera. Geo-rectifying of the aerial photographs and historic maps was done by means of a professional software package: ExpertGPS.

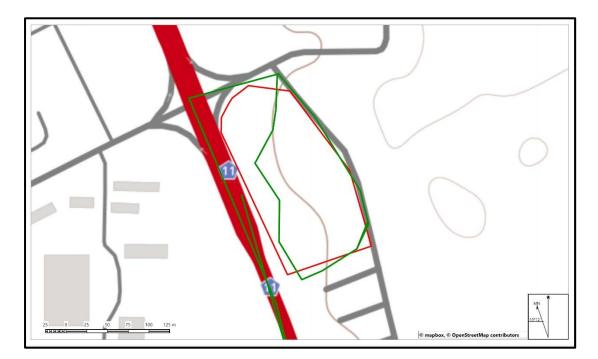


Figure 4. Map indicating the track log of the field survey. (Site = red polygon; track log = green line)

6. DESCRIPTION OF THE AFFECTED ENVIRONMENT

6.1 Natural Environment

The geology of the region is made up of mudrock, sandstone, conglomerate, volcanic rocks of the Loskop Formation of the Transvaal Supergroup. The original vegetation is classified as Rand Highveld Grassland, forming part of the Mesic Highveld Grassland Bioregion (Muncina & Rutherford 2006). However, most of this has been transformed due to agricultural activities and urbanisation. The topography of the region is classified as moderately undulating plains and pans and no hills or outcrops are known to exist in the vicinity of the project area.






Figure 5. Views over the project area

The Palaeontological Sensitivity Map (http://www.sahra.org.za/sahris/map/palaeo) indicate that project area (Fig. 6) has a moderate sensitivity of fossil remains to be found and therefore a palaeontological desktop study is required.

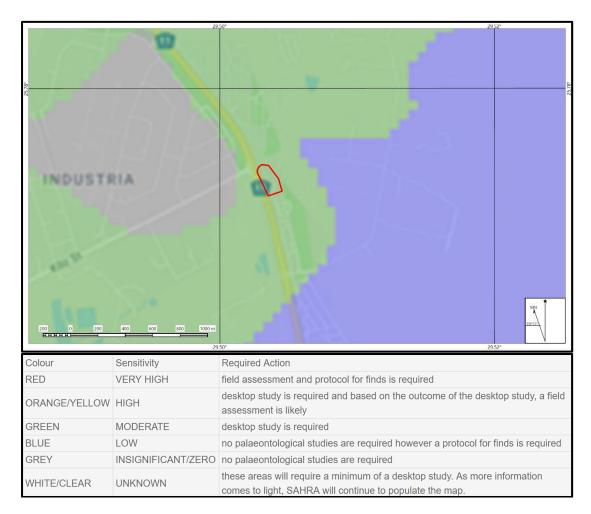


Figure 6. The Palaeontological sensitivity of the project area

6.2 Cultural Landscape

The aim of this section is to present an overview of the history of the larger region in order to eventually determine the significance of heritage sites identified in the project area, within the context of their historic, aesthetic, scientific and social value, rarity and representivity.

The cultural landscape qualities of the region is made up of a pre-colonial element consisting of very limited Stone Age and Iron Age occupation, as well as a much later colonial (farmer) component, which eventually gave rise to an urban and industrial component.

Stone Age

Little information about Stone Age habitation of the area is available. It is unlikely that Early Stone Age people would have occupied the area specific, as it would have been too cold.

In all probability people occupied the area during Middle Stone Age times for shorter periods during summer. People were more mobile and as result of increased technological capabilities they started to occupy areas formerly avoided. Middle Stone Age tools are therefore usually found over large areas. However, it might have been too cold for them to occupy this area permanently and consequently they would have visited it only on a seasonal basis, keeping close to the various perennial water sources.

Late Stone Age people had more advanced technology than the MSA people and therefore succeeded in occupying even more diverse habitats. However, they preferred rock shelters and caves to live in. These are usually found close to rivers at outcrops. No such sites are known to exist in the region of the project area.

Iron Age

Iron Age people started to settle in southern Africa c. AD 300, with one of the oldest known sites at Silver Leaves, south east of Tzaneen dating to AD 270. However, Iron Age occupation of the eastern highveld area (including the project area) did not start much before the 1500s. Although no such sites were identified in the project area, they are known to exist north, west and southwest of the town, especially in proximity of the Olifants River and the Elandspruit (Van Schalkwyk 2008). Another area of settlement is located on the escarpment, starting from east of Belfast towards Lydenburg and eastwards towards Carolina. These sites are attributed to the Ndebele and Koni (Sotho) people respectively.

Historic period

The historical period in this area starts with the arrival of early missionaries, hunters and traders, followed later by the Voortrekkers, who settled permanently and started to farm in the area. The establishment of the town Middelburg was recommended by a Rev. J. H. Neethling, as the selected site was located approximately halfway between Pretoria and Lydenburg. However, a new district was demarcated and named Nazareth and later a town by the same name was established by the Dutch Reformed Church on the farm Sterkfontein. This created a problem with regard to future development of the town and its services. Therefore, after investigation and deliberation the Volksraad decided on 23 October 1874, instead of establishing a new town, to rename the existing one to Middelburg. During its first year of existence, the town had only seven houses. The Kruger Dam was built in 1897 to supply

the town with water (Grundlingh 1952). By 1899, at least four collieries were operating in the Middelburg-Witbank² district, supplying the gold mining industry (Praagh 1906).

Due to its history and location, the town boasts a number of heritage sites: Meijer Bridge across the Klein Olifants River; the old NZASM railway station; the Gedenkkerk (Dutch Reformed); Anglo Boer War concentration camp cemeteries; and a variety of other old buildings. Most of these were declared as National Monuments under the previous legislation. Under current legislation they would probably be reclassified as Grade II heritage resources. However, none of these resources are in danger of being impacted on by the proposed development.

6.3 Site specific review

Although landscapes with cultural significance are not explicitly described in the NHRA, they are protected under the broad definition of the National Estate (Section 3): Section 3(2)(c) and (d) list "historical settlements and townscapes" and "landscapes and natural features of cultural significance" as part of the National Estate.

The examination of historical maps and aerial photographs help us to reconstruct how the cultural landscape has changed over time as is show how humans have used the land.

One of the oldest maps of the region, *Jeppe's Map of the Transvaal or South African Republic* (Fig. 7), dating to 1899, indicate the various farms in the larger region. The railway line as well as the road from the south are indicated on the map.

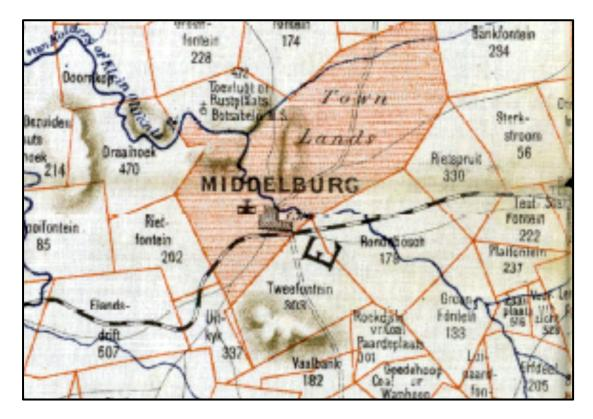


Figure 7. Section of Jeppe's Map of the Transvaal (1899)

² Witbank was established only after 1903.

The 1943 version of the official aerial photograph (Fig. 8) shows a landscape with little development in it. Most of the area has been subjected to agricultural activities. A farmstead can be seen located to the north and a large natural pan to the south. The latter has disappeared in recent times due to urbanisation activities. Twenty years later, as can be seen on the official aerial photograph dating to 1964 (Fig. 9) the situation is largely the same, apart from the development of what is now known as the N11 road which passes on the western side of the project area.




Figure 8. Aerial view of the project area dating to 1943 (CS-G photograph: 38_022_06433)




Figure 9. Aerial view of the project area dating to 1964 (CS-G photograph: 481_014_00685)

The last image (Fig. 10) dating to 2020, shows the current situation, with most of the project area being surrounded by houses and light industrial developments.



Figure 10. Aerial view of the project area dating to 2020 (Image: Google Earth)

7. SURVEY RESULTS

During the physical survey, the following sites, features and objects of cultural significance were identified in the project area (Fig. 11).

7.1 Stone Age

 No sites, features or objects of cultural significance dating to the Stone Age were identified in the project area

7.2 Iron Age

 No sites, features or objects of cultural significance dating to the Iron Age were identified in the project area.

7.3 Historic period

• No sites, features or objects of cultural significance dating to the historic period were identified in the project area.

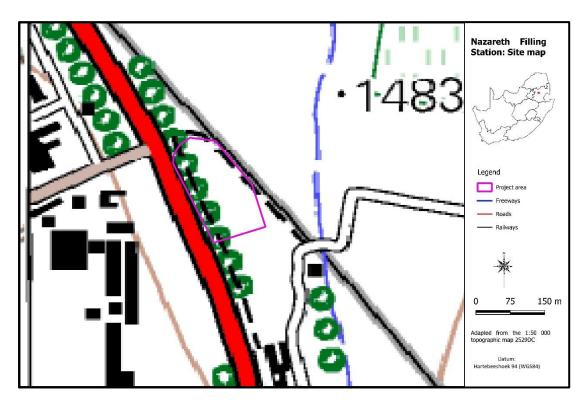


Figure 11. Location of heritage sites in the project area (Please note, that as nothing was found on the site, nothing is indicated on the map)

8. IMPACT ASSESSMENT RATINGS AND MITIGATION MEASURES

8.1 Impact assessment

Heritage impacts are categorised as:

- Direct or physical impacts, implying alteration or destruction of heritage features within the project boundaries;
- Indirect impacts, e.g. restriction of access or visual intrusion concerning the broader environment;
- Cumulative impacts that are combinations of the above.

Impact analysis of cultural heritage resources under threat of the proposed development, is based on the present understanding of the development and is summarised in Table 2 below:

• As no sites, features or objects of cultural historic significance have been identified in the project area, there would be no impact as a result of the proposed development.

Table 2: Impact assessment

	Nazareth Filling Station, Middelburg Region	
Impact assessment		

As no sites, features or objects of cultural heritage significance were identified on the project area, there would be no impact as a result of the proposed development

there would be no impact us a result		
	Without mitigation	With mitigation
Extent	Site (1)	Site (1)
Duration	Permanent (5)	Permanent (5)
Intensity	Minor (2)	Minor (2)
Probability	Very improbable (1)	Very improbable (1)
Significance	Low (8)	Low (8)
Status (positive or negative)	Neutral	Neutral
Reversibility	n/a	n/a
Irreplaceable loss of resources?	No	No
Can impacts be mitigated	n/a	
Mitigation: Avoidance of site		
Cumulative impact: None		

8.2 Mitigation measures

Mitigation: means to anticipate and prevent negative impacts and risks, then to minimise them, rehabilitate or repair impacts to the extent feasible.

For the current project, as no sites, features or objects of cultural significance were identified, no
mitigation measures are proposed.

9. MANAGEMENT MEASURES

Heritage sites are fixed features in the environment, occurring within specific spatial confines. Any impact upon them is permanent and non-reversible. Those resources that cannot be avoided and are directly impacted by the proposed development can be excavated/recorded and a management plan can be developed for future action. Those sites that are not impacted on can be written into the management plan, whence they can be avoided or cared for in the future.

Sources of risk were considered with regards to development activities defined in Section 2(viii) of the NHRA that may be triggered and are summarised in Table 3A and 3B below. These issues formed the basis of the impact assessment described. The potential risks are discussed according to the various phases of the project below.

9.1 Objectives

- Protection of archaeological, historical and any other site or land considered being of cultural value within the Project Area against vandalism, destruction and theft.
- The preservation and appropriate management of new discoveries in accordance with the NHRA, should these be discovered during construction activities.

The following shall apply:

- Known sites should be clearly marked, so that they can be avoided during construction activities;
- The contractors and workers should be notified that archaeological sites might be exposed during the construction activities;
- Should any heritage artefacts be exposed during excavation, work on the area where the artefacts were discovered, shall cease immediately and the Environmental Control Officer (ECO) shall be notified as soon as possible;

- All discoveries shall be reported immediately to a heritage practitioner so that an investigation and evaluation of the finds can be made. Acting upon advice from these specialists, the ECO will advise the necessary actions to be taken;
- Under no circumstances shall any artefacts be removed, destroyed or interfered with by anyone on the site; and
- Contractors and workers shall be advised of the penalties associated with the unlawful removal of cultural, historical, archaeological or palaeontological artefacts, as set out in the NHRA, Section 51(1).

9.2 Control

In order to achieve this, the following should be in place:

- A person or entity, e.g. the ECO, should be tasked to take responsibility for the heritage sites and held accountable for any damage.
- Known sites should be located and isolated, e.g. by fencing them off. All construction workers should be informed that these are no-go areas, unless accompanied by the individual or persons representing the ECO as identified above.
- In areas where the vegetation is threatening the heritage sites, e.g. growing trees pushing walls over, it should be removed, but only after permission for the methods proposed has been granted by SAHRA. A heritage official should be part of the team executing these measures.

Action required	Protection of heritage sites, features and objects		
Potential Impact	The identified risk is damage or changes to resources that are generally protected in		
	terms of Sections 27, 28, 31, 32, 3	4, 35, 36 and 37 of the N⊦	IRA that may occur in the
	Project Area.		
Risk if impact is not	Loss or damage to sites, features or objects of cultural heritage significance		
mitigated			
Activity / issue	Mitigation: Action/control	Responsibility	Timeframe
1. Removal of	See discussion in Section 9.1	Environmental	During construction
Vegetation	above	Control Officer	only
2. Construction of			
required infrastructure,			
e.g. access roads, water			
pipelines			
Monitoring	See discussion in Section 9.2 above		

Table 3A: Construction Phase: Environmental Management Programme for the project

Table 3B: Operation Phase: Environmental Management Programme for the project

Action required	Protection of heritage sites, features and objects		
Potential Impact	It is unlikely that the negative impacts identified for pre-mitigation will occur if the recommendations are followed.		
Risk if impact is not	Loss or damage to sites, features or objects of cultural heritage significance		
mitigated			
Activity / issue	Mitigation: Action/control	Responsibility	Timeframe
1. Removal of	See discussion in Section 9.1	Environmental	During construction
Vegetation	above	Control Officer	only
2. Construction of			
required infrastructure,			
e.g. access roads, water			
pipelines			
Monitoring	See discussion in Section 9.2 above		

10. CONCLUSIONS AND RECOMMENDATIONS

It is proposed to develop a fuel filling station on Part of Portion 119 of the farm Middelburg Town and Townlands 287JS, in Nazareth township on the south-eastern outskirts of Middelburg, Mpumalanga.

This report describes the methodology used, the limitations encountered, the heritage features that were identified and the recommendations and mitigation measures proposed relevant to this. The investigation consisted of a desktop study (archival sources, database survey, maps and aerial imagery) and a physical survey that also included the interviewing of relevant people. It should be noted that the implementation of the mitigation measures is subject to SAHRA/PHRA's approval.

The cultural landscape qualities of the region essentially consist of two components. The first is a rural area in which the human occupation is made up of a very limited pre-colonial (Stone Age and Iron Age) occupation and a much later colonial (farmer) component. The second component is a mining and urban one which developed during the last 150 years or less.

Identified sites

During the physical survey no sites, features or objects of cultural significance were identified.

Impact assessment and proposed mitigation measures

Impact analysis of cultural heritage resources under threat of the proposed development, is based on the present understanding of the development:

• For the current study, as no sites, features or objects of cultural significance were identified, no mitigation measures are proposed.

Legal requirements

The legal requirements related to heritage specifically are specified in Section 3 of this report. For this Proposed Project, the assessment has determined that no sites, features or objects of heritage significance occur in the project area. If heritage features are identified during construction, as stated in the management recommendation, these finds would have to be assessed by a specialist, after which a decision will be made regarding the application for relevant permits.

Reasoned opinion as to whether the proposed activity should be authorised:

• From a heritage point of view, it is recommended that the Proposed Project be allowed to continue on acceptance of the mitigation measures presented above and the conditions proposed below.

Conditions for inclusion in the environmental authorisation:

- The Palaeontological Sensitivity Map (http://www.sahra.org.za/sahris/map/palaeo) indicate that
 project area has a moderate sensitivity of fossil remains to be found and therefore a
 palaeontological desktop study is required.
- Should archaeological sites or graves be exposed during construction work, it must immediately be reported to a heritage practitioner so that an investigation and evaluation of the finds can be made.

11. REFERENCES

11.1 Data bases

Chief Surveyor General Environmental Potential Atlas, Department of Environmental Affairs and Tourism. Heritage Atlas Database, Pretoria National Archives of South Africa SAHRA Archaeology and Palaeontology Report Mapping Project (2009) SAHRIS Database

11.2 Literature

Grundlingh, F.A. 1952. Geskiedenis van Middleburg, Transvaal. Middelburg: Van Riebeeck-Fees.

Huffman, T.N. 2007. Handbook to the Iron Age. Scottsville: University of KwaZulu-Natal Press.

Mason, R.J. 1968. Transvaal and Natal Iron Age settlement revealed by aerial photography and excavation. *African Studies* Vol. 27.

Mason, R.J. 1969. The Prehistory of the Transvaal. Johannesburg: Witwatersrand University Press.

Muncina, L. & Rutherford, M.C. 2006. *The Vegetation Map of South Africa, Lesotho and Swaziland*. Pretoria: SANBI.

Nkangale District Municipality (2004). *Formalization of Cultural and Historic sites*. Compiled by Cultmatric cc, Pretoria.

Praagh, L.V. (ed.) 1906. The Transvaal and its mines. London: Praagh & Lloyd.

Richardson, D. 2001. Historic sites of South Africa. Cape Town: Struik Publishers.

Van Schalkwyk, J.A. 2004. Heritage impact scoping report for the Rockdale-Middelburg electricity subtransmission line, Mpumalanga. Unpublished report 2004KH21.

Van Schalkwyk, J.A. 2008. Heritage impact survey report for the proposed mining development on the farm Elandspruit 291JS, Middelburg magisterial district, Mpumalanga Province. Unpublished report 2008JvS007.

Van Schalkwyk, J.A. 2017. *Phase 1 Cultural Heritage Impact Assessment: the proposed development of a township named Rockdale North Extension 1, Middelburg, Steve Tshwete Local Municipality, Mpumalanga Province*. Pretoria: Unpublished report 2017/JvS/003.

Van Vollenhoven, A.C. & Collins, Z. 2014. A report on an archaeological and built environment impact assessment for a proposed residential development on Portion 52 of the farm Rondebosch 403JS, close to Middelburg, Mpumalanga Province. Pretoria: Unpublished report.

Van Vollenhoven, A.C. 2017. A report on a cultural heritage impact assessment for the proposed housing development on the remaining extent of the farm Rockdale 442JS, close to Middelburg, Mpumalanga Province. Pretoria: Unpublished report.

11.3 Archival sources, maps and aerial photographs

1: 50 000 Topographic maps Google Earth Aerial Photographs: Chief Surveyor-General http://artefacts.co.za http://vmus.adu.org.za http://www.sahra.org.za/sahris/map/palaeo

12. ADDENDUM

1. Indemnity and terms of use of this report

The findings, results, conclusions and recommendations given in this report are based on the author's best scientific and professional knowledge as well as available information. The report is based on survey and assessment techniques which are limited by time and budgetary constraints relevant to the type and level of investigation undertaken and the author reserve the right to modify aspects of the report including the recommendations if and when new information may become available from ongoing research or further work in this field, or pertaining to this investigation.

Although all possible care is taken to identify all sites of cultural importance during the investigation of study areas, it is always possible that hidden or sub-surface sites could be overlooked during the study. The author of this report will not be held liable for such oversights or for costs incurred as a result of such oversights.

Although the author exercises due care and diligence in rendering services and preparing documents, he accepts no liability and the client, by receiving this document, indemnifies the author against all actions, claims, demands, losses, liabilities, costs, damages and expenses arising from or in connection with services rendered, directly or indirectly by the author and by the use of the information contained in this document.

This report must not be altered or added to without the prior written consent of the author. This also refers to electronic copies of this report which are supplied for the purposes of inclusion as part of other reports, including main reports. Similarly, any recommendations, statements or conclusions drawn from or based on this report must make reference to this report. If these form part of a main report relating to this investigation or report, this report must be included in its entirety as an appendix or separate section to the main report.

2. Assessing the significance of heritage resources and potential impacts

A system for site grading was established by the NHRA and further developed by the South African Heritage Resources Agency (SAHRA 2007) and has been approved by ASAPA for use in southern Africa and was utilised during this assessment.

2.1 Significance of the identified heritage resources

According to the NHRA, Section 2(vi) the **significance** of a heritage sites and artefacts is determined by it aesthetic, architectural, historical, scientific, social, spiritual, linguistic or technical value in relation to the uniqueness, condition of preservation and research potential. It must be kept in mind that the various aspects are not mutually exclusive, and that the evaluation of any site is done with reference to any number of these.

Matrix used for assessing the significance of each identified site/feature

1. SIT	E EVALUATION			
	storic value			
	portant in the community, or pattern of history			
	it have strong or special association with the life or work of a person,	group or o	rganisation	
	portance in history	8	0	
	t have significance relating to the history of slavery			
	esthetic value			
It is ir	nportant in exhibiting particular aesthetic characteristics valued by a	community	or cultural	
group				
1.3 Sc	ientific value			
	it have potential to yield information that will contribute to an under al heritage	standing of	natural or	
Is it in	nportant in demonstrating a high degree of creative or technical achie	vement at a	a particular	
perio	1			
1.4 Sc	ocial value			
Does	it have strong or special association with a particular community or cu	Itural group	o for social,	
	al or spiritual reasons			
1.5 Ra	•			
	it possess uncommon, rare or endangered aspects of natural or culturation	al heritage		
1.6 Representivity				
Is it important in demonstrating the principal characteristics of a particular class of natural or				
cultural places or objects				
Importance in demonstrating the principal characteristics of a range of landscapes or				
	onments, the attributes of which identify it as being characteristic of it		C 1. C	
	tance in demonstrating the principal characteristics of human activities		•	
	ophy, custom, process, land-use, function, design or technique) in th n, province, region or locality.	ie environn	nent of the	
	here of Significance	High	Medium	Low
-	ational	TIIGH	INEUIUIII	LOW
National Provincial				
Regional				
Local				
Specific community				
3. Field Register Rating				
National/Grade 1: High significance - No alteration whatsoever without permit from SAHRA				
2.				
provincial heritage authority.				
3.	Local/Grade 3A: High significance - Mitigation as part of development process not advised.			
J.			st un incu.	

4.	Local/Grade 3B: High significance - Could be mitigated and (part) retained as heritage register site	
5.	Generally protected 4A: High/medium significance - Should be mitigated before destruction	
6.	Generally protected 4B: Medium significance - Should be recorded before destruction	
7.	Generally protected 4C: Low significance - Requires no further recording before destruction	

2.2 Significance of the anticipated impact on heritage resources

All impacts identified during the HIA stage of the study will be classified in terms of their significance. Issues would be assessed in terms of the following criteria:

Nature of the impact

A description of what causes the effect, what will be affected and how it will be affected.

Extent

The physical **extent**, wherein it is indicated whether:

- 1 The impact will be limited to the site;
- 2 The impact will be limited to the local area;
- 3 The impact will be limited to the region;
- 4 The impact will be national; or
- 5 The impact will be international.

Duration

Here it should be indicated whether the lifespan of the impact will be:

- 1 Of a very short duration (0–1 years);
- 2 Of a short duration (2-5 years);
- 3 Medium-term (5–15 years);
- 4 Long term (where the impact will persist possibly beyond the operational life of the activity); or
- 5 Permanent (where the impact will persist indefinitely).

Magnitude (Intensity)

The magnitude of impact, quantified on a scale from 0-10, where a score is assigned:

- 0 Small and will have no effect;
- 2 Minor and will not result in an impact;
- 4 Low and will cause a slight impact;
- 6 Moderate and will result in processes continuing but in a modified way;
- 8 High, (processes are altered to the extent that they temporarily cease); or
- 10 Very high and results in complete destruction of patterns and permanent cessation of processes.

Probability

This describes the likelihood of the impact actually occurring and is estimated on a scale where:

- 1 Very improbable (probably will not happen);
- 2 Improbable (some possibility, but low likelihood);
- 3 Probable (distinct possibility);
- 4 Highly probable (most likely); or
- 5 Definite (impact will occur regardless of any prevention measures).

Significance

The significance is determined through a synthesis of the characteristics described above (refer to the formula below) and can be assessed as low, medium or high:

- $S = (E+D+M) \times P$; where
- S = Significance weighting

E = Extent

D = Duration

M = Magnitude

P = Probability

Significance of impact			
Points	Significant Weighting	Discussion	
< 30 points	Low	Where this impact would not have a direct influence on the decision to develop in the area.	
31-60 points	Medium	Where the impact could influence the decision to develop in the area unless it is effectively mitigated.	
> 60 points	High	Where the impact must have an influence on the decision process to develop in the area.	

Confidence

This should relate to the level of confidence that the specialist has in establishing the nature and degree of impacts. It relates to the level and reliability of information, the nature and degree of consultation with I&AP's and the dynamic of the broader socio-political context.

- High, where the information is comprehensive and accurate, where there has been a high degree of consultation and the socio-political context is relatively stable.
- Medium, where the information is sufficient but is based mainly on secondary sources, where there has been a limited targeted consultation and socio-political context is fluid.
- Low, where the information is poor, a high degree of contestation is evident and there is a state of socio-political flux.

Status

• The status, which is described as either positive, negative or neutral.

Reversibility

• The degree to which the impact can be reversed.

Mitigation

• The degree to which the impact can be mitigated.

Nature:			
	Without mitigation	With mitigation	
Construction Phase			
Probability			
Duration			
Extent			
Magnitude			
Significance			
Status (positive or negative)			
Operation Phase			
Probability			
Duration			
Extent			
Magnitude			
Significance			
Status (positive or negative)			
Reversibility			
Irreplaceable loss of resources?			
Can impacts be mitigated			

3. Mitigation measures

• Mitigation: means to anticipate and prevent negative impacts and risks, then to minimise them, rehabilitate or repair impacts to the extent feasible.

Impacts can be managed through one or a combination of the following mitigation measures:

- Avoidance
- Investigation (archaeological)
- Rehabilitation
- Interpretation
- Memorialisation
- Enhancement (positive impacts)

For the current study, the following mitigation measures are proposed, to be implemented only if any of the identified sites or features are to be impacted on by the proposed development activities:

- (1) Avoidance/Preserve: This is viewed to be the primary form of mitigation and applies where any type of development occurs within a formally protected or significant or sensitive heritage context and is likely to have a high negative impact. This measure often includes the change / alteration of development planning and therefore impact zones in order not to impact on resources. The site should be retained *in situ* and a buffer zone should be created around it, either temporary (by means of danger tape) or permanently (wire fence or built wall). Depending on the type of site, the buffer zone can vary from
 - o 10 metres for a single grave, or a built structure, to
 - o 50 metres where the boundaries are less obvious, e.g. a Late Iron Age site.
- (2) Archaeological investigation/Relocation of graves: This option can be implemented with additional design and construction inputs. This is appropriate where development occurs in a context of heritage significance and where the impact is such that it can be mitigated. Mitigation is to excavate the site by archaeological techniques, document the site (map and photograph) and analyse the recovered material to acceptable standards. This can only be done by a suitably qualified archaeologist.
 - $\circ~$ This option should be implemented when it is impossible to avoid impacting on an identified site or feature.
 - This also applies for graves older than 60 years that are to be relocated. For graves younger than 60 years a permit from SAHRA is not required. However, all other legal requirements must be adhered to.
 - Impacts can be beneficial e.g. mitigation contribute to knowledge
- (3) Rehabilitation: When features, e.g. buildings or other structures are to be re-used. Rehabilitation is considered in heritage management terms as an intervention typically involving the adding of a new heritage layer to enable a new sustainable use.
 - The heritage resource is degraded or in the process of degradation and would benefit from rehabilitation.
 - Where rehabilitation implies appropriate conservation interventions, i.e. adaptive reuse, repair and maintenance, consolidation and minimal loss of historical fabric.
 - Conservation measures would be to record the buildings/structures as they are (at a particular point in time). The records and recordings would then become the 'artefacts' to be preserved and managed as heritage features or (movable) objects.
 - This approach automatically also leads to the enhancement of the sites or features that are re-used.

- (4) Mitigation is also possible with additional design and construction inputs. Although linked to
 the previous measure (rehabilitation) a secondary though 'indirect' conservation measure would
 be to use the existing architectural 'vocabulary' of the structure as guideline for any new designs.
 - The following principle should be considered: heritage informs design.
 - This approach automatically also leads to the enhancement of the sites or features that are re-used.
- (5) No further action required: This is applicable only where sites or features have been rated to be of such low significance that it does not warrant further documentation, as it is viewed to be fully documented after inclusion in this report.
 - Site monitoring during development, by an ECO or the heritage specialist are often added to this recommendation to ensure that no undetected heritage/remains are destroyed.

4. Relocation of graves

If the graves are younger than 60 years, an undertaker can be contracted to deal with the exhumation and reburial. This will include public participation, organising cemeteries, coffins, etc. They need permits and have their own requirements that must be adhered to.

If the graves are older than 60 years old or of undetermined age, an archaeologist must be in attendance to assist with the exhumation and documentation of the graves. This is a requirement by law.

Once it has been decided to relocate particular graves, the following steps should be taken:

- Notices of the intention to relocate the graves need to be put up at the burial site for a period of 60 days. This should contain information where communities and family members can contact the developer/archaeologist/public-relations officer/undertaker. All information pertaining to the identification of the graves needs to be documented for the application of a SAHRA permit. The notices need to be in at least 3 languages, English, and two other languages. This is a requirement by law.
- Notices of the intention needs to be placed in at least two local newspapers and have the same information as the above point. This is a requirement by law.
- Local radio stations can also be used to try contact family members. This is not required by law, but is helpful in trying to contact family members.
- During this time (60 days) a suitable cemetery need to be identified close to the development area or otherwise one specified by the family of the deceased.
- An open day for family members should be arranged after the period of 60 days so that they can gather to discuss the way forward, and to sort out any problems. The developer needs to take the families requirements into account. This is a requirement by law.
- Once the 60 days has passed and all the information from the family members have been received, a permit can be requested from SAHRA. This is a requirement by law.
- Once the permit has been received, the graves may be exhumed and relocated.
- All headstones must be relocated with the graves as well as any items found in the grave.

Information needed for the SAHRA permit application

- The permit application needs to be done by an archaeologist.
- A map of the area where the graves have been located.
- A survey report of the area prepared by an archaeologist.
- All the information on the families that have identified graves.
- If graves have not been identified and there are no headstones to indicate the grave, these are then unknown graves and should be handled as if they are older than 60 years. This information also needs to be given to SAHRA.
- A letter from the landowner giving permission to the developer to exhume and relocate the graves.
- A letter from the new cemetery confirming that the graves will be reburied there.
- Details of the farm name and number, magisterial district and GPS coordinates of the gravesite.

5. Curriculum vitae

Johan Abraham van Schalkwyk

Personal particulars

Date of birth:	14 April 1952
Identity number:	520414 5099 08 4
Marital status:	Married; one daughter
Nationality:	South African

Current address: home

62 Coetzer Ave, Monument Park, Pretoria, 0181 Mobile: 076 790 6777; E-mail: jvschalkwyk@mweb.co.za

Qualifications

1995 DLitt et Phil (Anthropology), University of South Africa
1985 MA (Anthropology), University of Pretoria
1981 BA (Hons), Anthropology, University of Pretoria
1979 Post Graduate Diploma in Museology, University of Pretoria
1978 BA (Hons), Archaeology, University of Pretoria
1976 BA, University of Pretoria

Non-academic qualifications

12th HSRC-School in Research Methodology - July 1990 Dept. of Education and Training Management Course - June 1992 Social Assessment Professional Development Course - 1994 Integrated Environmental Management Course, UCT - 1994

Professional experience

Private Practice

2017 - current: Professional Heritage Consultant

National Museum of Cultural History

- 1992 2017: Senior researcher: Head of Department of Research. Manage an average of seven researchers in this department and supervise them in their research projects. Did various projects relating to Anthropology and Archaeology in Limpopo Province, Mpumalanga, North West Province and Gauteng. Headed the Museum's Section for Heritage Impact Assessments.
- 1978 1991: Curator of the Anthropological Department of the Museum. Carried out extensive fieldwork in both anthropology and archaeology

Department of Archaeology, University of Pretoria

1976 - 1977: Assistant researcher responsible for excavations at various sites in Limpopo Province and Mpumalanga.

Awards and grants

- 1. Hanisch Book Prize for the best final year Archaeology student, University of Pretoria 1976.
- 2. Special merit award, National Cultural History Museum 1986.
- 3. Special merit award, National Cultural History Museum 1991.

4. Grant by the Department of Arts, Culture, Science and Technology, to visit the various African countries to study museums, sites and cultural programmes - 1993.

5. Grant by the USA National Parks Service, to visit the United States of America to study museums, sites, tourism development, cultural programmes and impact assessment programmes - 1998.

6. Grant by the USA embassy, Pretoria, under the Bi-national Commission Exchange Support Fund, to visit cultural institutions in the USA and to attend a conference in Charleston - 2000.

7. Grant by the National Research Foundation to develop a model for community-based tourism - 2001.

8. Grant by the National Research Foundation to develop a model for community-based tourism - 2013. In association with RARI, Wits University.

Publications

Published more than 70 papers, mostly in scientifically accredited journals, but also as chapters in books.

Conference Contributions

Regularly presented papers at conferences, locally as well as internationally, on various research topics, ranging in scope from archaeology, anthropological, historical, cultural historical and tourism development.

Heritage Impact Assessments

Since 1992, I have done more than 2000 Phase 1 and Phase 2 impact assessments (archaeological, anthropological, historical and social) for various government departments and developers. Projects include environmental management frameworks, roads, pipeline-, and power line developments, dams, mining, water purification works, historical landscapes, refuse dumps and urban developments.