HERITAGE IMPACT ASSESSMENT

(REQUIRED UNDER SECTION 38(8) OF THE NHRA (No. 25 OF 1999)

FOR THE PROPOSED CLAYVILLE BULK SERVICES AND MIXED USE DEVELPMENT, GAUTENG PROVINCE

Type of development: Bulk Services and Mixed-Use Development

Client:

LEAP

Client info:

Zelda van Wyk

E - mail: env3@leapenviro.co.za

Developer: The Gauteng Department of Agriculture and Rural Development (GDARD)



HCAC - Heritage Consultants Private Bag X 1049 Suite 34 Modimolle 0510 Tel: 082 373 8491 Fax: 086 691 6461 E-Mail: jaco.heritage@gmail.com

Report Author: Mr. J. van der Walt <u>Project Reference:</u> HCAC Project number 2170507 <u>Report date:</u> May 2017

APPROVAL PAGE

Project Name	Clayville Bulk Services and Mix Use development
Report Title	Heritage Impact Assessment Clayville Bulk Services and Mix Use development
Authority Reference Number	TBC
Report Status	Final Report
Applicant Name	Ekurhuleni Metropolitan Municipality

	Name	Signature	Qualifications and Certifications	Date
Document Compilation	Jaco van der Walt	Walt.	MA Archaeology ASAPA #159	May 2017
	Marko Hutten	Mutho	BA Hons Archaeology	May 2017



DOCUMENT PROGRESS

Distribution List

Date	Report Reference Number	Document Distribution	Number of Copies
16 May 2017	2170507	Leap	Electronic Copy

Amendments on Document

Date	Report Reference Number	Description of Amendment



HIA - Clayville Bulk Services and Mix Use Development

INDEMNITY AND CONDITIONS RELATING TO THIS REPORT

The findings, results, observations, conclusions and recommendations given in this report are based on the author's best scientific and professional knowledge as well as available information. The report is based on survey and assessment techniques which are limited by time and budgetary constraints relevant to the type and level of investigation undertaken and HCAC reserves the right to modify aspects of the report including the recommendations if and when new information becomes available from ongoing research or further work in this field, or pertaining to this investigation.

Although HCAC exercises due care and diligence in rendering services and preparing documents, HCAC accepts no liability, and the client, by receiving this document, indemnifies HCAC against all actions, claims, demands, losses, liabilities, costs, damages and expenses arising from or in connection with services rendered, directly or indirectly by HCAC and by the use of the information contained in this document.

This report must not be altered or added to without the prior written consent of the author. This also refers to electronic copies of this report which are supplied for the purposes of inclusion as part of other reports, including main reports. Similarly, any recommendations, statements or conclusions drawn from or based on this report must make reference to this report. If these form part of a main report relating to this investigation or report, this report must be included in its entirety as an appendix or separate section to the main report.

COPYRIGHT

Copyright on all documents, drawings and records, whether manually or electronically produced, which form part of the submission and any subsequent report or project document, shall vest in HCAC.

The client, on acceptance of any submission by HCAC and on condition that the client pays to HCAC the full price for the work as agreed, shall be entitled to use for its own benefit:

- The results of the project;
- The technology described in any report; and
- Recommendations delivered to the client.

Should the applicant wish to utilise any part of, or the entire report, for a project other than the subject project, permission must be obtained from HCAC to do so. This will ensure validation of the suitability and relevance of this report on an alternative project.



REPORT OUTLINE

Appendix 6 of the GNR 326 EIA Regulations published on 7 April 2017 provides the requirements for specialist reports undertaken as part of the environmental authorisation process. In line with this, Table 1 provides an overview of Appendix 6 together with information on how these requirements have been met.

Table 1. Specialist Report Requirements.

Requirement from Appendix 6 of GNR 326 of 7 April 2017	Chapter
(a) Details of -	Section a
(i) the specialist who prepared the report; and	Section 12
(ii) the expertise of that specialist to compile a specialist report including a curriculum vitae	
(b) Declaration that the specialist is independent in a form as may be specified by the	Declaration of
competent authority	Independence
(c) Indication of the scope of, and the purpose for which, the report was prepared	Section 1
(cA)an indication of the quality and age of base data used for the specialist report	Section 3.4 and 7.1.
(cB) a description of existing impacts on the site, cumulative impacts of the proposed	9
development and levels of acceptable change;	
(d) Duration, Date and season of the site investigation and the relevance of the season to the	Section 3.4
outcome of the assessment	
(e) Description of the methodology adopted in preparing the report or carrying out the	Section 3
specialised process inclusive of equipment and modelling used	
(f) details of an assessment of the specific identified sensitivity of the site related to the	Section 8 and 9
proposed activity or activities and its associated structures and infrastructure,	
inclusive of a site plan identifying site alternatives;	
(g) Identification of any areas to be avoided, including buffers	Section 9
(h) Map superimposing the activity including the associated structures and infrastructure on the	Section 8
environmental sensitivities of the site including areas to be avoided, including buffers	
(I) Description of any assumptions made and any uncertainties or gaps in knowledge	Section 3.7
(j) a description of the findings and potential implications of such findings on the impact	Section 9
of the proposed activity including identified alternatives on the environment or	
activities;	
(k) Mitigation measures for inclusion in the EMPr	Section 9 and 10
(I) Conditions for inclusion in the environmental authorisation	Section 9 and 10
(m) Monitoring requirements for inclusion in the EMPr or environmental authorisation	Section 9 and 10
(n) Reasoned opinion -	Section 10.2
(i) as to whether the proposed activity, activities or portions thereof should be authorised;	
(iA) regarding the acceptability of the proposed activity or activities; and	
(ii) if the opinion is that the proposed activity, activities or portions thereof should be authorised,	
any avoidance, management and mitigation measures that should be included in the EMPr, and	
where applicable, the closure plan	
(o) Description of any consultation process that was undertaken during the course of preparing	Section 6
the specialist report	
(p) A summary and copies of any comments received during any consultation process and	Refer to BA report
where applicable all responses thereto; and	
(q) Any other information requested by the competent authority	Section 10



Executive Summary

Leap were appointed by GDARD to conduct an Environmental Basic Assessment for the proposed Clayville Bulk Services and Mix Use development. The study area falls under the jurisdiction of the Ekurhuleni Metropolitan Municipality. HCAC was appointed to conduct a Heritage Impact Assessment of the proposed project to determine the presence of cultural heritage sites and the impact of the proposed development on these non-renewable resources. The study area was assessed both on desktop level and by a field survey. The field survey was conducted as a non-intrusive pedestrian survey to cover the extent of the development footprint.

No archaeological sites or artefacts were recorded during the survey. Therefore, no further mitigation prior to construction is recommended in terms of the archaeological component of Section 35 for the proposed development to proceed. The paleontological component will be assessed independently. In terms of the built environment of the area (Section 34), no standing structures older than 60 years occur within the study area. In terms of Section 36 of the Act no burial sites were recorded. However, if any graves are located in future they should ideally be preserved *in-situ* or alternatively relocated according to existing legislation. No public monuments are located within or close to the study area. Some informal churches were identified in the study area. It is recommended that during the public participation process the congregation must be involved in the process and informed of the proposed development, giving them adequate time to find a suitable replacement site.

The study area is surrounded by residential developments and road infrastructure developments and the proposed development will not impact negatively on significant cultural landscapes or viewscapes. During the public participation process conducted for the project no heritage concerns was raised.

Due to the lack of significant heritage resources in the study area the impact of the proposed project on heritage resources is considered low and it is recommended that the proposed project can commence on the condition that the following recommendations are implemented as part of the EMPr and based on approval from SAHRA:

- Implementation of a chance find procedure.
- The congregation relating to the informal churches must be involved in the public participation process and informed of the proposed development, giving them adequate time to find a suitable replacement site.



Declaration of Independence

Specialist Name	Jaco van der Walt
Declaration of Independence	 I declare, as a specialist appointed in terms of the National Environmental Management Act (Act No 108 of 1998) and the associated 2014 Environmental Impact Assessment (EIA) Regulations, that I: I act as the independent specialist in this application; I will perform the work relating to the application in an objective manner, even if this results in views and findings that are not favourable to the applicant; I declare that there are no circumstances that may compromise my objectivity in performing such work; I have expertise in conducting the specialist report relevant to this application, including knowledge of the Act, Regulations and any guidelines that have relevance to the proposed activity; I will comply with the Act, Regulations and all other applicable legislation; I have no, and will not engage in, conflicting interests in the undertaking of the activity; I undertake to disclose to the applicant and the competent authority all material information in my possession that reasonably has or may have the potential of influencing - any decision to be taken with respect to the application by the competent authority; and - the objectivity of any report, plan or document to be prepared by myself for submission to the competent authority; All the particulars furnished by me in this form are true and correct; and I realise that a false declaration is an offence in terms of regulation 48 and is punishable in terms of section 24F of the Act.
Date	16/05/2017

1

a) Expertise of the specialist

Jaco van der Walt has been practising as a CRM archaeologist for 15 years. He obtained an MA degree in Archaeology from the University of the Witwatersrand focussing on the Iron Age in 2012 and is a PhD candidate at the University of Johannesburg focussing on Stone Age Archaeology with specific interest in the Middle Stone Age (MSA) and Later Stone Age (LSA). Jaco is an accredited member of ASAPA (#159) and have conducted more than 500 impact assessments in Limpopo, Mpumalanga, North West, Free State, Gauteng, KZN as well as he Northern and Eastern Cape Provinces in South Africa.

Jaco has worked on various international projects in Zimbabwe, Botswana, Mozambique, Lesotho, DRC Zambia and Tanzania. Through this he has a sound understanding of the IFC Performance Standard requirements, with specific reference to Performance Standard 8 – Cultural Heritage.



TABLE OF CONTENTS

REPC	DRT OUTLINE	4
EXEC	CUTIVE SUMMARY	5
DECL	ARATION OF INDEPENDENCE	1
A)	EXPERTISE OF THE SPECIALIST	1
ABBF	REVIATIONS	4
GLOS	SSARY	4
1 1	NTRODUCTION AND TERMS OF REFERENCE:	5
1.1	Terms of Reference	5
2 L	EGISLATIVE REQUIREMENTS	10
3 N	IETHODOLOGY	11
3.1	LITERATURE REVIEW	11
3.2	GENEALOGICAL SOCIETY AND GOOGLE EARTH MONUMENTS	11
3.3		
3.4		
3.5	SITE SIGNIFICANCE AND FIELD RATING	
3.6		
3.7		
	DESCRIPTION OF SOCIO ECONOMIC ENVIRONMENTAL	
	DESCRIPTION OF THE PHYSICAL ENVIRONMENT:	
	RESULTS OF PUBLIC CONSULTATION AND STAKEHOLDER ENGAGEMENT:	
7 L	ITERATURE / BACKGROUND STUDY:	18
7.1	LITERATURE REVIEW	18
7.2	GENERAL HISTORY OF THE AREA	19
7.3	HISTORICAL INFORMATION	21
8 F	INDINGS OF THE SURVEY	27
9 D	DESCRIPTION OF IDENTIFIED HERITAGE RESOURCES (NHRA SECTION 34 -36):	29
9.1	CULTURAL LANDSCAPES, INTANGIBLE AND LIVING HERITAGE.	29
9.2		
9.3	BATTLEFIELDS AND CONCENTRATION CAMPS	31
9.4	POTENTIAL IMPACT	32
10	RECOMMENDATIONS AND CONCLUSION	33
10.1	1 CHANCE FIND PROCEDURES	34
11	REFERENCES	35
12	APPENDICES:	35
CUF	RRICULUM VITAE OF SPECIALIST	



LIST OF FIGURES

FIGURE 1. PROVINCIAL LOCALITY MAP (1: 250 000 TOPOGRAPHICAL MAP)	7
FIGURE 2: REGIONAL LOCALITY MAP (1:50 000 TOPOGRAPHICAL MAP)	8
FIGURE 3. SATELLITE IMAGE INDICATING THE STUDY AREA IN RED (GOOGLE EARTH 2016).	9
FIGURE 4: TRACK LOGS OF THE SURVEY IN BLACK.	13
FIGURE 5. 1939 TOPOGRAPHICAL MAP OF THE SITE UNDER INVESTIGATION. THE APPROXIMATE STUDY AREA IS INDICATED WITH A YELD	LOW
BORDER. A TRIBUTARY OF THE KAALSPRUIT FLOWED THROUGH THE SITE. FOUR FARM ROADS RUN THROUGH THE PROPERTY. NO	I
OTHER DEVELOPMENTS ARE VISIBLE. (TOPOGRAPHICAL MAP 1939)	22
FIGURE 6. 1964 TOPOGRAPHICAL MAP OF THE SITE UNDER INVESTIGATION. THE APPROXIMATE STUDY AREA IS INDICATED WITH A YELD	LOW
BORDER. A FARM ROAD RUNS THROUGH THE WESTERN PART OF THIS SECTION. CULTIVATED LANDS ARE VISIBLE IN THE SOUTHERI	N
part of the study area, as well as to the south thereof. To the south one can also see a number of traditional	
huts/kraals and a grave site. (Topographical Map 1964)	23
FIGURE 7. 1975 TOPOGRAPHICAL MAP OF THE SITE UNDER INVESTIGATION. THE APPROXIMATE STUDY AREA IS INDICATED WITH A YELD	LOW
BORDER. THE TRIBUTARY OF THE KAALSPRUIT FLOWED THROUGH THE PROPERTY INTO A SMALL DAM. THE SOUTHERN PART OF TH	HE
PROPERTY WAS USED AS CULTIVATED FIELDS, AND TO THE SOUTH ONE CAN SEE A NUMBER OF BUILDINGS AND MORE CULTIVATED)
LANDS. THE FARM ROAD FROM THE 1964 MAP IS ALSO STILL VISIBLE. (TOPOGRAPHICAL MAP 1975)	24
FIGURE 8. 1995 TOPOGRAPHICAL MAP OF THE SITE UNDER INVESTIGATION. THE APPROXIMATE STUDY AREA IS INDICATED WITH A YELD	LOW
BORDER. AN EXCAVATION SITE WITH A CONVEYOR BELT CAN BE SEEN IN THE NORTHERN PART OF THE LAND UNDER INVESTIGATIO	N.
Two buildings are also visible near a farm road. A track leads from this road and goes through the property. T	HREE
DAMS ARE VISIBLE IN THE STUDY AREA. (TOPOGRAPHICAL MAP 1995)	25
FIGURE 9. 2001 TOPOGRAPHICAL MAP OF THE SITE UNDER INVESTIGATION. THE APPROXIMATE STUDY AREA IS INDICATED WITH A YELD	LOW
BORDER. A MINE EXCAVATION SITE IS STILL VISIBLE IN THE NORTHERN PART OF THE PROPERTY, NEXT TO A FARM ROAD THAT GOE	S
THROUGH THE SITE. ONE BUILDING CAN BE SEEN NEAR THE EXCAVATION SITE. IN THE WESTERN PART OF THE PROPERTY, THE GRE	Y
AREA INDICATES THE PRESENCE OF EROSION OR SAND. THERE WERE THREE DAMS ON THE PROPERTY. A NUMBER OF TRACKS/HIKI	ING
TRAILS GO THROUGH THE SOUTHERN PART OF THE STUDY AREA, AND IN THE SOUTH-WESTERN CORNER ONE CAN SEE A DIGGINGS	SITE.
(TOPOGRAPHICAL MAP 2001)	26
FIGURE 10. GENERAL SITE CONDITIONS - GRAZING	27
FIGURE 11. CEMENT PALISADE SURROUNDING THE SITE.	27
FIGURE 12. INFORMAL CHURCHES	28
FIGURE 13. GENERAL SITE CONDITIONS	28
FIGURE 14. ILLEGAL DUMPING	28
FIGURE 15. GENERAL SITE CONDITIONS	28
FIGURE 16. STUDY AREA INDICATED IN BLUE ON THE SAHRA PALEONTOLOGICAL MAP.	30

LIST OF TABLES

TABLE 1. SPECIALIST REPORT REQUIREMENTS.	4
TABLE 2: PROJECT DESCRIPTION	6
TABLE 3: INFRASTRUCTURE AND PROJECT ACTIVITIES	6
TABLE 4: SITE INVESTIGATION DETAILS	12



ABBREVIATIONS

ABBREVIATIONS		
AIA: Archaeological Impact Assessment		
ASAPA: Association of South African Professional Archaeologists		
BGG Burial Ground and Graves		
BIA: Basic Impact Assessment		
CFPs: Chance Find Procedures		
CMP: Conservation Management Plan		
CRR: Comments and Response Report		
CRM: Cultural Resource Management		
DEA: Department of Environmental Affairs		
EA: Environmental Authorisation		
EAP: Environmental Assessment Practitioner		
ECO: Environmental Control Officer		
EIA: Environmental Impact Assessment*		
EIA: Early Iron Age*		
EIA Practitioner: Environmental Impact Assessment Practitioner		
EMP: Environmental Management Programme		
ESA: Early Stone Age		
ESIA: Environmental and Social Impact Assessment		
GIS Geographical Information System		
GPS: Global Positioning System		
GRP Grave Relocation Plan		
HIA: Heritage Impact Assessment		
LIA: Late Iron Age		
LSA: Late Stone Age		
MEC: Member of the Executive Council		
MIA: Middle Iron Age		
MPRDA: Mineral and Petroleum Resources Development Act		
MSA: Middle Stone Age		
NEMA National Environmental Management Act, 1998 (Act No. 107 of 1998)		
NHRA National Heritage Resources Act, 1999 (Act No. 25 of 1999)		
NID Notification of Intent to Develop		
NoK Next-of-Kin		
PRHA: Provincial Heritage Resource Agency		
SADC: Southern African Development Community		
SAHRA: South African Heritage Resources Agency		
* Although FIA water to both Frankrammantal langes of According to and the F		

*Although EIA refers to both Environmental Impact Assessment and the Early Iron Age both are internationally accepted abbreviations and must be read and interpreted in the context it is used.

GLOSSARY

Archaeological site (remains of human activity over 100 years old) Early Stone Age (~ 2.6 million to 250 000 years ago) Middle Stone Age (~ 250 000 to 40-25 000 years ago) Later Stone Age (~ 40-25 000, to recently, 100 years ago) The Iron Age (~ AD 400 to 1840) Historic (~ AD 1840 to 1950) Historic building (over 60 years old)



1 Introduction and Terms of Reference:

Heritage Contracts and Archaeological Consulting CC (**HCAC**) has been contracted by Leap to conduct a heritage impact assessment of the proposed infrastructure for the Clayville residential township development with associated uses. The report forms part of the Basic Assessment Report (BAR) and Environmental Management Programme Report (EMPR) for the Clayville Bulk Services and Mix Use development.

The aim of the study is to survey the proposed development footprint to identify cultural heritage sites, document, and assess their importance within local, provincial and national context. It serves to assess the impact of the proposed project on non-renewable heritage resources, and to submit appropriate recommendations with regard to the responsible cultural resources management measures that might be required to assist the developer in managing the discovered heritage resources in a responsible manner. It is also conducted to protect, preserve, and develop such resources within the framework provided by the National Heritage Resources Act of 1999 (Act No 25 of 1999). The report outlines the approach and methodology utilized before and during the survey, which includes: Phase 1, review of relevant literature; Phase 2, the physical surveying of the area on foot and by vehicle; Phase 3, reporting the outcome of the study.

During the survey, no heritage sites were identified. General site conditions and features on sites were recorded by means of photographs, GPS locations, and site descriptions. Possible impacts were identified and mitigation measures are proposed in the following report. SAHRA as a commenting authority under section 38(8) of the National Heritage Resources Act, 1999 (Act No. 25 of 1999) require all environmental documents, complied in support of an Environmental Authorisation application as defined by NEMA EIA Regs section 40 (1) and (2), to be submitted to SAHRA. As such the Basic Assessment report and its appendices must be submitted to the case as well as the EMPr, once it's completed by the Environmental Assessment Practitioner (EAP).

1.1 Terms of Reference

Field study

Conduct a field study to: (a) locate, identify, record, photograph and describe sites of archaeological, historical or cultural interest; b) record GPS points of sites/areas identified as significant areas; c) determine the levels of significance of the various types of heritage resources affected by the proposed towers.

Reporting

Report on the identification of anticipated and cumulative impacts the operational units of the proposed project activity may have on the identified heritage resources for all 3 phases of the project; i.e., construction, operation and decommissioning phases. Consider alternatives, should any significant sites be impacted adversely by the proposed project. Ensure that all studies and results comply with the relevant legislation, SAHRA minimum standards and the code of ethics and guidelines of ASAPA.

To assist the developer in managing the discovered heritage resources in a responsible manner, and to protect, preserve, and develop them within the framework provided by the National Heritage Resources Act of 1999 (Act No 25 of 1999).



Table 2: Project Description

Size of farm and portions	Approximately 50.7 Hectares on the Remainder of Erf
	6138 and part of the Remainder of Portion 175 of the Farm
	Olifantsfontein 410 J.R
Magisterial District	Ekhuruleni Metropolitan Municipality
1: 50 000 map sheet number	2528CC
Central co-ordinate of the	25°58'33.16"S,
development	28°11'20.12"E

Table 3: Infrastructure and project activities

Type of development	Mixed Use development	
Project size	50.7 Ha	
Project Components	The Applicant intends to develop bulk services as part of Clayville	
	Extension 45 and Clayville Extension 74 on the Remainder of Portion 175	
	of the Farm Olifantsfontein 410 J.R. within the City of Ekurhuleni	
	Metropolitan Municipality	



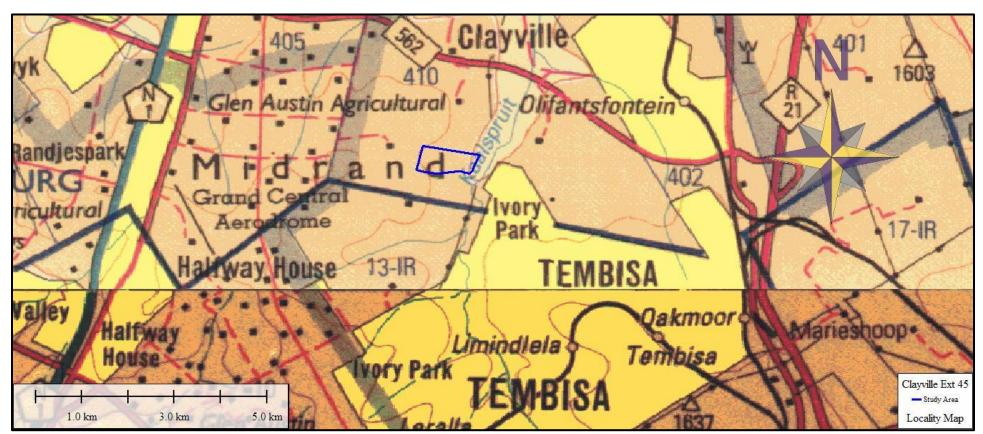


Figure 1. Provincial locality map (1: 250 000 topographical map)



May 2017

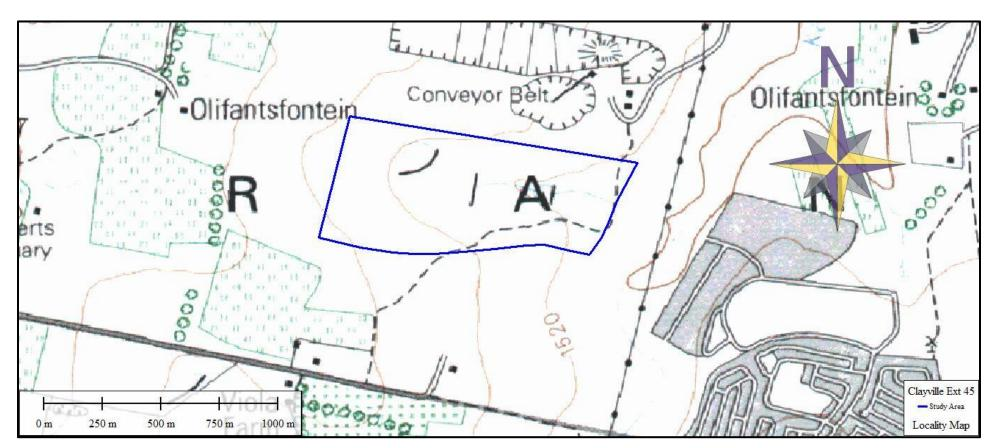


Figure 2: Regional locality map (1:50 000 topographical map).





Figure 3. Satellite image indicating the study area in red (Google Earth 2016).



2 Legislative Requirements

The HIA, as a specialist sub-section of the EIA, is required under the following legislation:

- National Heritage Resources Act (NHRA), Act No. 25 of 1999)
- National Environmental Management Act (NEMA), Act No. 107 of 1998 Section 23(2)(b)
- Mineral and Petroleum Resources Development Act (MPRDA), Act No. 28 of 2002 Section 39(3)(b)(iii)

A Phase 1 HIA is a pre-requisite for development in South Africa as prescribed by SAHRA and stipulated by legislation. The overall purpose of heritage specialist input is to:

- Identify any heritage resources, which may be affected;
- Assess the nature and degree of significance of such resources;
- Establish heritage informants/constraints to guide the development process through establishing thresholds of impact significance;
- Assess the negative and positive impact of the development on these resources; and
- Make recommendations for the appropriate heritage management of these impacts.

The HIA should be submitted, as part of the impact assessment report or EMPr, to the PHRA if established in the province or to SAHRA. SAHRA will ultimately be responsible for the professional evaluation of Phase 1 AIA reports upon which review comments will be issued. 'Best practice' requires Phase 1 AIA reports and additional development information, as per the impact assessment report and/or EMPr, to be submitted in duplicate to SAHRA after completion of the study. SAHRA accepts Phase 1 AIA reports authored by professional archaeologists, accredited with ASAPA or with a proven ability to do archaeological work.

Minimum accreditation requirements include an Honours degree in archaeology or related discipline and 3 years postuniversity CRM experience (field supervisor level). Minimum standards for reports, site documentation and descriptions are set by ASAPA in collaboration with SAHRA. ASAPA is based in South Africa, representing professional archaeology in the SADC region. ASAPA is primarily involved in the overseeing of ethical practice and standards regarding the archaeological profession. Membership is based on proposal and secondment by other professional members.

Phase 1 AIA's are primarily concerned with the location and identification of heritage sites situated within a proposed development area. Identified sites should be assessed according to their significance. Relevant conservation or Phase 2 mitigation recommendations should be made. Recommendations are subject to evaluation by SAHRA.

Conservation or Phase 2 mitigation recommendations, as approved by SAHRA, are to be used as guidelines in the developer's decision making process.

Phase 2 archaeological projects are primarily based on salvage/mitigation excavations preceding development destruction or impact on a site. Phase 2 excavations can only be conducted with a permit, issued by SAHRA to the appointed archaeologist. Permit conditions are prescribed by SAHRA and includes (as minimum requirements) reporting back strategies to SAHRA and deposition of excavated material at an accredited repository.

In the event of a site conservation option being preferred by the developer, a site management plan, prepared by a professional archaeologist and approved by SAHRA, will suffice as minimum requirement.

After mitigation of a site, a destruction permit must be applied for with SAHRA by the applicant before development may proceed.



11

Human remains older than 60 years are protected by the National Heritage Resources Act, with reference to Section 36. Graves older than 60 years, but younger than 100 years fall under Section 36 of Act 25 of 1999 (National Heritage Resources Act), as well as the Human Tissues Act (Act 65 of 1983), and are the jurisdiction of SAHRA. The procedure for Consultation Regarding Burial Grounds and Graves (Section 36[5]) of Act 25 of 1999) is applicable to graves older than 60 years that are situated outside a formal cemetery administrated by a local authority. Graves in this age category, located inside a formal cemetery administrated by a local authority. Graves in this age category, located inside a formal cometery administrated by a local authority, require the same authorisation as set out for graves younger than 60 years, in addition to SAHRA authorisation. If the grave is not situated inside a formal cemetery, but is to be relocated to one, permission from the local authority is required and all regulations, laws and by-laws, set by the cemetery authority, must be adhered to.

Human remains that are less than 60 years old are protected under Section 2(1) of the Removal of Graves and Dead Bodies Ordinance (Ordinance No. 7 of 1925), as well as the Human Tissues Act (Act 65 of 1983), and are the jurisdiction of the National Department of Health and the relevant Provincial Department of Health and must be submitted for final approval to the office of the relevant Provincial Premier. This function is usually delegated to the Provincial MEC for Local Government and Planning; or in some cases, the MEC for Housing and Welfare. Authorisation for exhumation and reinternment must also be obtained from the relevant local or regional council where the grave is situated, as well as the relevant local or regional council to where the grave is being relocated. All local and regional provisions, laws and by-laws must also be adhered to. To handle and transport human remains, the institution conducting the relocation should be authorised under Section 24 of Act 65 of 1983 (Human Tissues Act).

3 METHODOLOGY

3.1 Literature Review

A brief survey of available literature was conducted to extract data and information on the area in question to provide general heritage context into which the development would be set. This literature search included published material, unpublished commercial reports and online material, including reports sourced from the South African Heritage Resources Information System (SAHRIS).

3.2 Genealogical Society and Google Earth Monuments

Google Earth and 1:50 000 maps of the area were utilised to identify possible places where sites of heritage significance might be located; these locations were marked and visited during the field work phase. The database of the Genealogical Society was consulted to collect data on any known graves in the area.

3.3 Public Consultation and Stakeholder Engagement:

Stakeholder engagement is a key component of any BAR process, it involves stakeholders interested in, or affected by the proposed development. Stakeholders are provided with an opportunity to raise issues of concern (for the purposes of this report only heritage related issues will be included). The aim of the public consultation process was to capture and address any issues raised by community members and other stakeholders during key stakeholder and public meetings. The process involved:

- Placement of advertisements and site notices
- Stakeholder notification (through the dissemination of information and meeting invitations);
- Stakeholder meetings undertaken with I&APs;
- Authority Consultation
- The compilation of a Basic Assessment Report (BAR).
- The compilation of a Comments and Response Report (CRR).



3.4 Site Investigation

Conduct a field study to: a) systematically survey the proposed project area to locate, identify, record, photograph and describe sites of archaeological, historical or cultural interest; b) record GPS points of sites/areas identified as significant areas; c) determine the levels of significance of the various types of heritage resources recorded in the project area.

Table 4: Site Investigation Details

	Site Investigation	
Date	22 April 2017	
Season	Summer –vegetation in the study area is high hampering archaeological visibility. The impact area was however sufficiently covered (Figure 4) to adequately record the presence of heritage resources.	









Figure 4: Track logs of the survey in black.

3.5 Site Significance and Field Rating

Section 3 of the NHRA distinguishes nine criteria for places and objects to qualify as 'part of the national estate' if they have cultural significance or other special value. These criteria are:

- Its importance in/to the community, or pattern of South Africa's history;
- Its possession of uncommon, rare or endangered aspects of South Africa's natural or cultural heritage;
- Its potential to yield information that will contribute to an understanding of South Africa's natural or cultural heritage;
- Its importance in demonstrating the principal characteristics of a particular class of South Africa's natural or cultural places or objects;
- Its importance in exhibiting particular aesthetic characteristics valued by a community or cultural group;
- Its importance in demonstrating a high degree of creative or technical achievement at a particular period;
- Its strong or special association with a particular community or cultural group for social, cultural or spiritual reasons;
- Its strong or special association with the life or work of a person, group or organisation of importance in the history of South Africa;
- Sites of significance relating to the history of slavery in South Africa.

The presence and distribution of heritage resources define a 'heritage landscape'. In this landscape, every site is relevant. In addition, because heritage resources are non-renewable, heritage surveys need to investigate an entire project area, or a representative sample, depending on the nature of the project. In the case of the proposed project the local extent of its impact necessitates a representative sample and only the footprint of the areas demarcated for development were surveyed. In all initial investigations, however, the specialists are responsible only for the identification of resources visible on the surface. This section describes the evaluation criteria used for determining the significance of archaeological and heritage sites. The following criteria were used to establish site significance with cognisance of Section 3 of the NHRA:

- The unique nature of a site;
- The integrity of the archaeological/cultural heritage deposits;
- The wider historic, archaeological and geographic context of the site;
- The location of the site in relation to other similar sites or features;
- The depth of the archaeological deposit (when it can be determined/is known);
- The preservation condition of the sites; and
- Potential to answer present research questions.

In addition to this criteria field ratings prescribed by SAHRA (2006), and acknowledged by ASAPA for the SADC region, were used for the purpose of this report. The recommendations for each site should be read in conjunction with section 10 of this report.

FIELD RATING	GRADE	SIGNIFICANCE	RECOMMENDED MITIGATION	
National Significance (NS)	Grade 1	-	Conservation; national site nomination	
Provincial Significance (PS)	Grade 2	-	Conservation; provincial site nomination	
Local Significance (LS)	Grade 3A	High significance	Conservation; mitigation not advised	
Local Significance (LS)	Grade 3B	High significance	Mitigation (part of site should be retained)	
Generally Protected A (GP.A)	-	High/medium significance	Mitigation before destruction	
Generally Protected B (GP.B)	-	Medium significance	Recording before destruction	
Generally Protected C (GP.C)	-	Low significance	Destruction	



3.6 Impact Assessment Methodology

The criteria below are used to establish the impact rating on sites:

- The nature, which shall include a description of what causes the effect, what will be affected and how it will be affected.
- The **extent**, wherein it will be indicated whether the impact will be local (limited to the immediate area or site of development) or regional, and a value between 1 and 5 will be assigned as appropriate (with 1 being low and 5 being high):
- The duration, wherein it will be indicated whether:
 - * the lifetime of the impact will be of a very short duration (0-1 years), assigned a score of 1;
 - * the lifetime of the impact will be of a short duration (2-5 years), assigned a score of 2;
 - * medium-term (5-15 years), assigned a score of 3;
 - * long term (> 15 years), assigned a score of 4; or
 - * permanent, assigned a score of 5;
 - The **magnitude**, quantified on a scale from 0-10 where; 0 is small and will have no effect on the environment, 2 is minor and will not result in an impact on processes, 4 is low and will cause a slight impact on processes, 6 is moderate and will result in processes continuing but in a modified way, 8 is high (processes are altered to the extent that they temporarily cease), and 10 is very high and results in complete destruction of patterns and permanent cessation of processes.
 - The **probability of occurrence**, which shall describe the likelihood of the impact actually occurring. Probability will be estimated on a scale of 1-5 where; 1 is very improbable (probably will not happen), 2 is improbable (some possibility, but low likelihood), 3 is probable (distinct possibility), 4 is highly probable (most likely) and 5 is definite (impact will occur regardless of any prevention measures).
 - The **significance**, which shall be determined through a synthesis of the characteristics described above and can be assessed as low, medium or high; and
 - the status, which will be described as either positive, negative or neutral.
 - the degree to which the impact can be reversed.
 - the degree to which the impact may cause irreplaceable loss of resources.
 - the *degree* to which the impact can be mitigated.

The **significance** is calculated by combining the criteria in the following formula:

- S=(E+D+M)P
- S = Significance weighting
- E = Extent
- D = Duration
- M = Magnitude
- P = Probability



The **significance weightings** for each potential impact are as follows:

- < 30 points: Low (i.e., where this impact would not have a direct influence on the decision to develop in the area),
- 30-60 points: Medium (i.e., where the impact could influence the decision to develop in the area unless it is effectively mitigated),
- 60 points: High (i.e., where the impact must have an influence on the decision process to develop in the area).

3.7 Limitations and Constraints of the study

The authors acknowledge that the brief literature review is not exhaustive on the literature of the area. Due to the subsurface nature of archaeological artefacts, the possibility exists that some features or artefacts may not have been discovered/recorded during the survey and the possible occurrence of unmarked graves and other cultural material cannot be excluded. Similarly the depth of the deposit of heritage sites cannot be accurately determined due its subsurface nature. This report only deals with the footprint area of the proposed development and consisted of non-intrusive surface surveys. This study did not assess the impact on medicinal plants and intangible heritage as it is assumed that these components would have been highlighted through the public consultation process if relevant. It is possible that new information could come to light in future, which might change the results of this Impact Assessment.

4 Description of Socio Economic Environmental

The 2012 – 2013 Integrated Development Plan highlighted the following Socio Economic issues in the Ekhuruleni Metropolitan Municipality, the poverty rate was at 28.3% and the unemployment rate was at 30.7% and GiniCoefficient at 0.62%. Reports also suggest that only 8% of Ekurhuleni's population has a post-matric qualification, this suggests a mismatch between the demand for labour and the skills available in the economy. Basic services such as water and sanitation as well as the provision of housing will provide much needed improvement of conditions as well as create employment opportunities.

5 Description of the Physical Environment:

The property is situated directly north of Tembisa and to the east of Midrand in the Ekurhuleni Metropolitan Municipality within the Gauteng Province. The farm Olifantsfontein and surrounding properties are situated in an area which was originally a part of a gold mining hub. Historically, urban development in this area has been closely associated with gold mining: Germiston, Boksburg, Benoni, Brakpan Springs and Nigel were located on the mining belt, while Edenvale, Alberton and Kempton Park developed adjacent to the goldfields. The urban development around the study area followed the same pattern as with the above-mentioned towns. This property however, was most probably used as a grazing facility for live-stock during those early mining days. Cattle were found grazing on the property during the survey.

The study area measures approximately 51ha in size and is situated in between the residential suburbs of Clayville Extension 45 to the south, Ivory Park Extension 13 to the east and open veld to the north and west. The site is bordered by Main Road in the east, a suburban tar road to the south and open veld to the north and west.

The proposed site is fenced off with a 9 feet cement palisade on the northern side and a 9 feet fence on the eastern side. The southern and western sides are open and are not fenced off. A cluster of trees or rather a small, unmanaged plantation is situated at the far western extent of the proposed site. A small dam is also situated on the western side of the property. This dam with its earthen wall was placed in a small intermittent stream which flows down to the Kaalspruit further to the east. This intermittent stream runs from the north-western corner of the study area across to the eastern side of the proposed site. Several dongas and areas with erosion were also identified across the study area. Tracks criss-cross the site as people commute to work and home across the site. Dumped material such as rocks, soil, building rubble and rubbish were also identified across the site.

Several cleared spaces were identified during the survey. These areas are used by people for religious gatherings. A number of religious gatherings took place on the day the survey was conducted. The area slopes down to the Kaalspruit further to the east, but it also slopes inwards to the intermittent stream that crosses the site. Most of the site is covered with lush grass after the recent spate of good rains. The vegetation and landscape is described by Mucina and Rutherford (2006) as Egoli Granite Grassland and the local geology can be described as Granite-gneiss.

6 Results of Public Consultation and Stakeholder Engagement:

Adjacent landowners and the public at large were informed of the proposed activity as part of the BA process. Site notices and advertisements notifying interested and affected parties were placed at strategic points and in local newspapers as part of the process.



7 Literature / Background Study:

7.1 Literature Review

Five previously recorded sites are on record for the 2528 CC topographic map at the Wits database.

CRM reports consulted for this study:

Author	Year	Project	Findings	
Pelser, A.J.	2016	A Report On A Phase 1 HIA For Proposed Sand Mine Development On Olifantsfontein 410JR, Near Tembisa,	No heritage resources were identified.	
		Gauteng		
Van Schalkwyk, J.A.	2006	Heritage Impact Assessment: Clayville	A Large Cemetery was identified.	

7.1.1 Genealogical Society and Google Earth Monuments

No known grave sites are indicated close to the study area.



7.2 General History of the area

7.2.1 Archaeology of the area

7.2.1.1 The Stone Age

South Africa has a long and complex Stone Age sequence of more than 2 million years. The broad sequence includes the Later Stone Age, the Middle Stone Age and the Earlier Stone Age. Each of these phases contain sub-phases or industrial complexes, and within these we can expect regional variation regarding characteristics and time ranges. Excavations by Mason (1997) at the Boulders shopping centre (approximately 12 km to the south west of the current study area) was aimed at interpreting the cultural layering of the Midrand area and provides a good platform for understanding the cultural use of the wider landscape. He identified 7 occupational layers in his excavations that can be broadly divided into Stone Age, Iron Age and historical occupations.

The Stone Age can be divided in three main phases as follows;

- Later Stone Age; associated with Khoi and San societies and their immediate predecessors. Recently to ~30 thousand years ago
- Middle Stone Age; associated with Homo sapiens and archaic modern humans. 30-300 thousand years ago.
- Earlier Stone Age; associated with early Homo groups such as Homo habilis and Homo erectus. 400 000-> 2 million years ago.

Remains dating to all three of these phases were identified by Mason at the Boulders shopping Centre site, MSA and LSA material was also recorded at Glenn Ferness cave. The Iron Age of the region consists of Tswana speaking people who settled in the area from the early 16th century. J. S. Bergh's historical atlas of the four northern provinces of South Africa is a very useful source for the writing of local and regional history. The study area is located about 34 km north east of the Melville Koppies, which is a Middle Stone-Age site. (Bergh 1999: 4) This area was also important to Iron Age communities, since these people had smelted and worked iron ore at the Melville Koppies site since the year 1060, by approximation. (Bergh 1999: 7, 87)

There is evidence of the use of the larger area by Stone Age communities for example along the Kliprivier where ESA and MSA tools were recorded. The greater study area is located in the vicinity of the Linksfield and Primrose Middle Stone Age terrains (Bergh 1999: 4-8). For the Later Stone Age some petroglyphs occur to the south at Redan as well as along the Vaal River (Bergh 1999).



7.2.1.2 The Iron Age

The Iron Age as a whole represents the spread of Bantu speaking people and includes both the pre-Historic and Historic periods. It can be divided into three distinct periods:

- The Early Iron Age: Most of the first millennium AD.
- The Middle Iron Age: 10th to 13th centuries AD
- The Late Iron Age: 14th century to colonial period.

The Iron Age is characterised by the ability of these early people to manipulate and work Iron ore into implements that assisted them in creating a favourable environment to make a better living.

Regarding the Iron Age, the Smelting Site at Melville Koppies requires further mention. The site was excavated by Professor Mason from the Department of Archaeology of WITS in the 1980's. Extensive Stone walled sites are also recorded further South at Klipriviers Berg Nature reserve belonging to the Late Iron Age period. A large body of research is available on this area. These sites (Taylor's Type N, Mason's Class 2 & 5) are now collectively referred to as Klipriviersberg (Huffman 2007). These settlements are complex in that aggregated settlements are common, the outer wall sometimes includes scallops to mark back courtyards, there are more small stock kraals, and straight walls separate households in the residential zone. These sites date to the 18th and 19th centuries and was built by people in the Fokeng cluster.

In this area, the Klipriviersberg walling would have ended at about AD 1823, when Mzilikazi entered the area (Rasmussen 1978). This settlement type may have lasted longer in other areas because of the positive interaction between Fokeng and Mzilikazi.

The Difaqane (Sotho), or Mfekane ("the crushing" in Nguni) was a time of bloody upheavals in Natal and on the Highveld, which occurred around the early 1820's until the late 1830's (Bergh 1999: 10). It came about in response to heightened competition for land and trade, and caused population groups like gun-carrying Griquas and Shaka's Zulus to attack other tribes. (Bergh 1999: 14; 116-119) It seems that, in 1827, Mzilikazi's Ndebele started moving through the area where Johannesburg is located today. This group went on raids to various other areas in order to expand their area of influence (Bergh 1999: 11). These settlements are complex in that aggregated settlements are common, the outer wall sometimes includes scallops to mark back courtyards, there are more small stock kraals, and straight walls separate households in the residential zone. These sites date to the 18th and 19th centuries and was built by people in the Fokeng cluster. In this area, the Klipriviersberg walling would have ended at about AD 1823, when Mzilikazi entered the area (Rasmussen 1978). This settlement type may have lasted longer in other areas because of the positive interaction between Fokeng and Mzilikazi.



7.3 Historical Information

During the time of the Difaqane, a northwards migration of white settlers from the Cape was also taking place. Some travellers, missionaries and adventurers had gone on expeditions to the northern areas in South Africa, some already as early as the 1720's. It was however only by the late 1820's that a mass-movement of Dutch speaking people in the Cape Colony started advancing into the northern areas. This was due to feelings of mounting dissatisfaction caused by economical and other circumstances in the Cape. This movement later became known as the Great Trek.

This migration resulted in a massive increase in the extent of that proportion of modern South Africa dominated by people of European descent (Ross 2002: 39). By 1939 to 1940, farm boundaries were drawn up in an area that includes the present-day Johannesburg and Krugersdorp (Bergh 1999: 15).

The first settlers moved in the Midrand area in the 1820s, this included hunters, traders, missionaries and other travellers. Voortrekker farmers such as Frederik Andries Strydom and Johannes Elardus Erasmus established the farms Olifantsfontein and Randjesfontein respectively around the 1840's and this indicated permanent occupation of the area by white settlers. These early white settlers and their descendants were often buried on their farms and formal and informal graves and graveyards can be expected anywhere on the landscape (Van Schalkwyk 1998).

The Anglo-Boer War (1899-1902) also impacted the Midrand area. The area was a key focus of the British war effort for a short period of time when the British forces under Lord Roberts advanced through Midrand from Johannesburg while travelling to Pretoria. Pretoria was occupied on 5 June 1900. Some British military units were stationed close to the study area this includes the Escom Training Centre as well as Bibury Grange. No major battles took place in Midrand. Conflict in the area was defined by the Boer attempts to sabotage the railway line as well as attacks on troop trains. A notable incident was the successful Boer demolition of the railway culvert near the Pinedene Station (Van Schalkwyk 1998).



7.3.1 Anglo-Boer War

No major battles took place in Midrand. Conflict in the area was defined by the Boer attempts to sabotage the railway line as well as attacks on troop trains. A notable incident was the successful Boer demolition of the railway culvert near the Pinedene Station (Van Schalkwyk 1998). During the Anglo-Boer War (1899-1902) there was a skirmish between Boer and British forces near Olifantsfontein, while there was also a Black Concentration Camp built by the British near Olifantsfontein station/railway (Bergh 1999: 51; 55).

22

22

7.3.2 Cultural Landscape

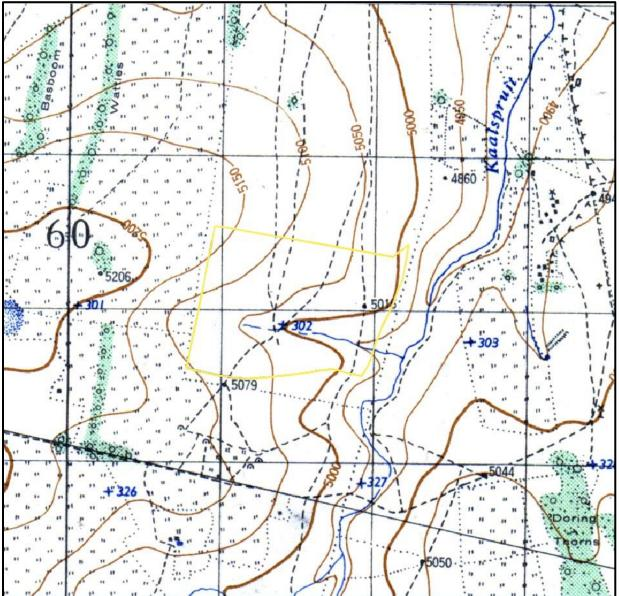


Figure 5. 1939 Topographical map of the site under investigation. The approximate study area is indicated with a yellow border. A tributary of the Kaalspruit flowed through the site. Four farm roads run through the property. No other developments are visible. (Topographical Map 1939)



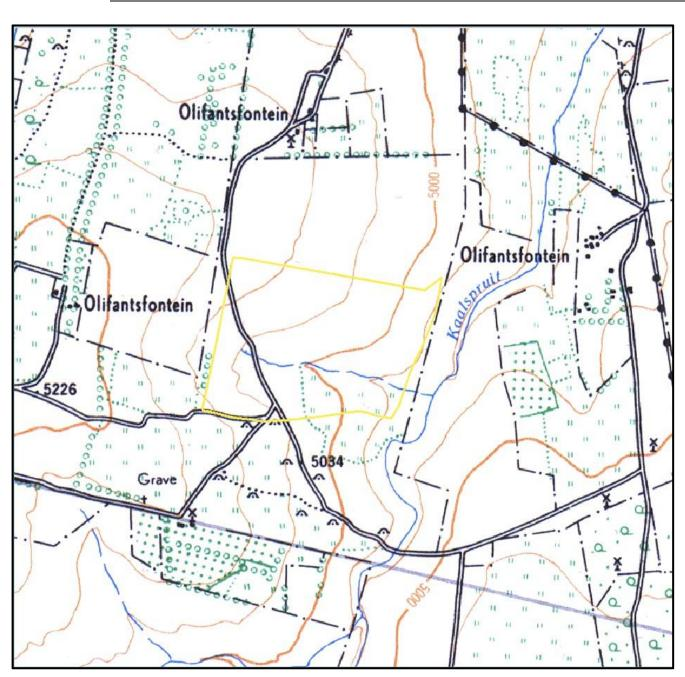


Figure 6. 1964 Topographical map of the site under investigation. The approximate study area is indicated with a yellow border. A farm road runs through the western part of this section. Cultivated lands are visible in the southern part of the study area, as well as to the south thereof. To the south one can also see a number of traditional huts/kraals and a grave site. (Topographical Map 1964)





HIA - Clayville Bulk Services and Mix Use development

24

24

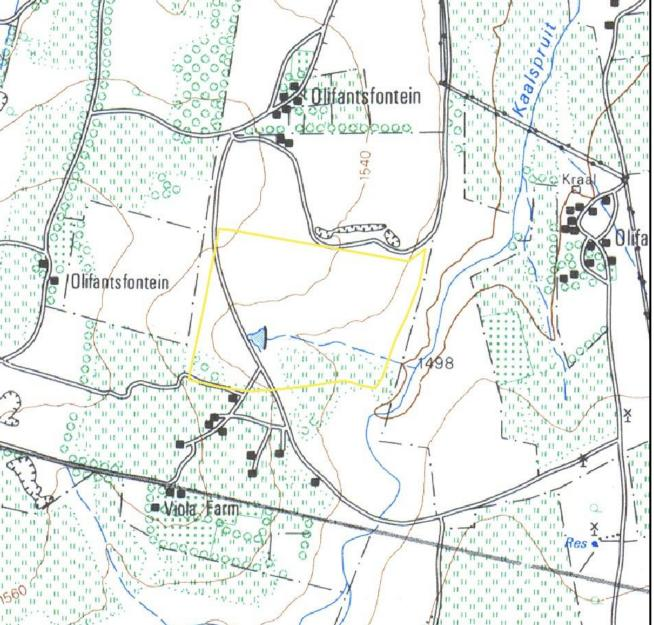


Figure 7. 1975 Topographical map of the site under investigation. The approximate study area is indicated with a yellow border. The tributary of the Kaalspruit flowed through the property into a small dam. The southern part of the property was used as cultivated fields, and to the south one can see a number of buildings and more cultivated lands. The farm road from the 1964 map is also still visible. (Topographical Map 1975)



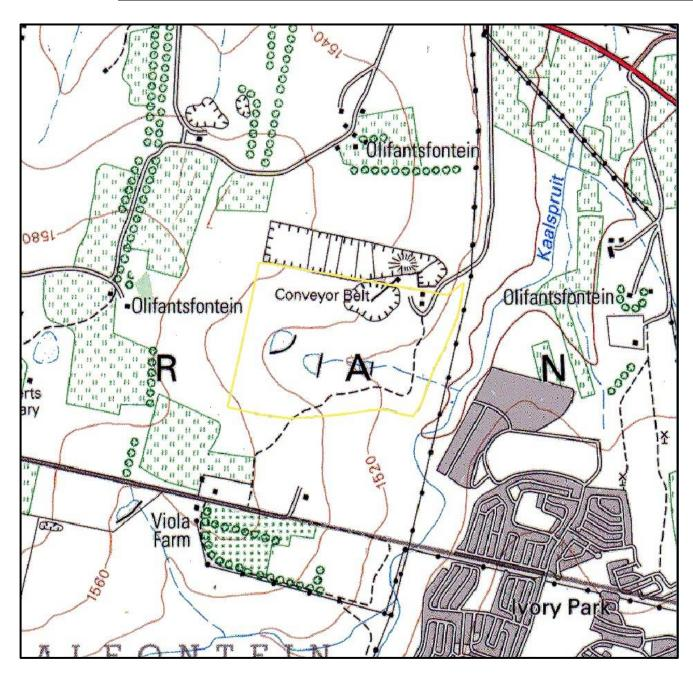


Figure 8. 1995 Topographical map of the site under investigation. The approximate study area is indicated with a yellow border. An excavation site with a conveyor belt can be seen in the northern part of the land under investigation. Two buildings are also visible near a farm road. A track leads from this road and goes through the property. Three dams are visible in the study area. (Topographical Map 1995)



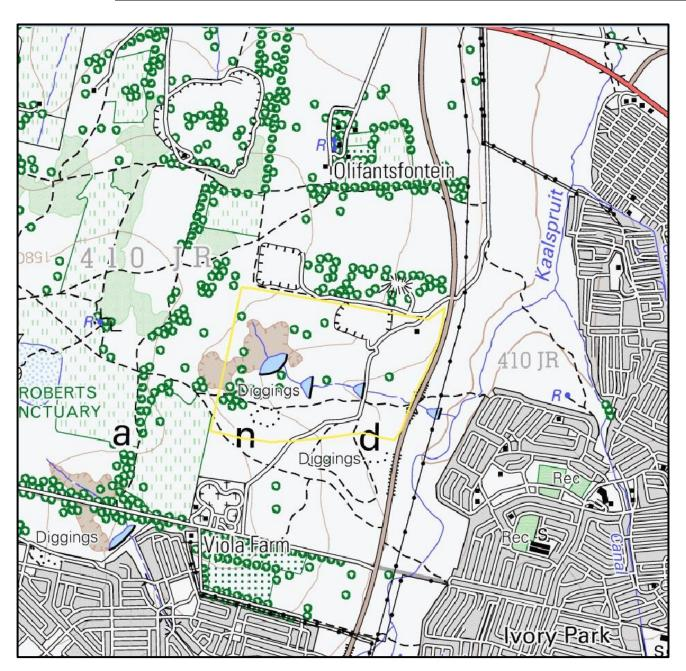


Figure 9. 2001 Topographical map of the site under investigation. The approximate study area is indicated with a yellow border. A mine excavation site is still visible in the northern part of the property, next to a farm road that goes through the site. One building can be seen near the excavation site. In the western part of the property, the grey area indicates the presence of erosion or sand. There were three dams on the property. A number of tracks/hiking trails go through the southern part of the study area, and in the south-western corner one can see a diggings site. (Topographical Map 2001)



8 Findings of the Survey

It is important to note that only the development footprint was surveyed. The proposed site is fenced off with a 9 feet cement palisade on the northern side and a 9 feet fence on the eastern side. The southern and western sides are open and are not fenced off. A cluster of trees or rather a small, unmanaged plantation is situated at the far western extent of the proposed site. A small dam is also situated on the western side of the property. This dam with its earthen wall was placed in a small intermittent stream which flows down to the Kaalspruit further to the east. This intermittent stream runs from the north-western corner of the study area across to the eastern side of the proposed site. Several dongas and areas with erosion were also identified across the study area. Tracks criss-cross the site as people commute to work and home across the site. Dumped material such as rocks, soil, building rubble and rubbish were also identified across the site.

Several cleared spaces were identified during the survey. These areas are used by people for religious gatherings and are classified as living heritage. A number of religious gatherings took place on the day the survey was conducted. The topography slopes down to the Kaalspruit further to the east, but it also slopes inwards to the intermittent stream that crosses the site. Most of the site is covered with lush grass after the recent spate of good rains.

Apart from the informal churches no tangible heritage sites was identified within the proposed study area.



Figure 10. General site conditions - grazing



Figure 11. Cement palisade surrounding the site.



May 2017



Figure 12. Informal churches.



Figure 14. Illegal dumping



Figure 13. General site conditions



Figure 15. General Site conditions



9 Description of Identified Heritage Resources (NHRA Section 34 -36):

No sites or finds of any heritage value or significance were identified within the proposed study area.

9.1 Built Environment (Section 34 of the NHRA)

No standing structures older than 60 years occur in the study area.

9.2 Archaeological and palaeontological resources (Section 35 of the NHRA)

No archaeological sites or material was recorded during the survey and based on the SAHRIS Paleontological Sensitivity Map the area is of insignificant paleontological significance. Therefore, no further mitigation prior to construction is recommended in terms of Section 35 for the proposed development to proceed

9.3 Burial Grounds and Graves (Section 36 of the NHRA)

In terms of Section 36 of the Act no burial sites were recorded. However, if any graves are located in future they should ideally be preserved *in-situ* or alternatively relocated according to existing legislation.

9.4 Cultural Landscapes, Intangible and Living Heritage.

Several cleared spaces were identified during the survey. These areas are used by people for religious gatherings and are classified as living heritage.

Long term impact on the cultural landscape is considered to be negligible as the surrounding area consists of a densely-developed zone. Visual impacts to scenic routes and sense of place are also considered to be low due to the extensive developments in the area.



9.5 Palaeontological Resources

According to the palaeontological sensitivity map on SAHRIS the study area is located in an area of insignificant palaeontological sensitivity. Area with high sensitivity is however indicated to the east (Figure 12).

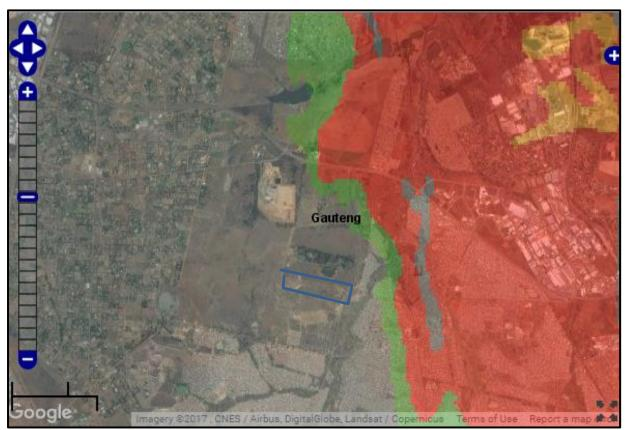


Figure 16. Study area indicated in blue on the SAHRA Paleontological map.

Colour	Sensitivity	Required Action
RED	VERY HIGH	Field assessment and protocol for finds is required
ORANGE/YELLOW	HIGH	Desktop study is required and based on the outcome of the desktop study, a field assessment is likely
GREEN	MODERATE	Desktop study is required
BLUE	LOW	No palaeontological studies are required however a protocol for finds is required
GREY	INSIGNIFICANT/ZERO	No palaeontological studies are required
WHITE/CLEAR	UNKNOWN	These areas will require a minimum of a desktop study. As more information comes to light, SAHRA will continue to populate the map.

Legend to the SAHRA paleontological sensitivity map:



9.6 Battlefields and Concentration Camps

No battles took place in the study area. During the Anglo-Boer War (1899-1902) there was a skirmish between Boer and British forces near Olifantsfontein, while there was also a Black Concentration Camp built by the British near Olifantsfontein station/railway (Bergh 1999: 51; 55).



9.7 Potential Impact

The chances of impacting unknown archaeological sites in the study area is considered to be negligible. Any direct impacts that did occur would be during the construction phase only and would be of very low significance. Cumulative impacts occur from the combination of effects of various impacts on heritage resources. The importance of identifying and assessing cumulative impacts is that the whole is greater than the sum of its parts. In the case of the development, it will, with the recommended mitigation measures and management actions, not impact any heritage resources directly. However, this and other projects in the area could have an indirect impact on the heritage landscape. The lack of any heritage resources in the immediate area minimises additional impact on the landscape.

9.7.1 Pre-Construction phase:

It is assumed that the pre-construction phase involves the removal of topsoil and vegetation as well as the establishment of infrastructure needed for the construction phase. These activities can have a negative and irreversible impact on heritage sites. Impacts include destruction or partial destruction of non-renewable heritage resources.

9.7.2 Construction Phase

During this phase, the impacts and effects are similar in nature but more extensive than the pre-construction phase. These activities can have a negative and irreversible impact on heritage sites. Impacts include destruction or partial destruction of non-renewable heritage resources.

9.7.3 Operation Phase:

No impact is envisaged for the recorded heritage resources during this phase.

Nature: During the construction phase activities resulting in disturbance of surfaces and/or subsurfaces may destroy, damage, alter, or remove from its original position archaeological and paleontological material or objects.

	With and with action	Mith matienties	
	Without mitigation	With mitigation	
		(Preservation/ excavation	
		of site)	
Extent	Local (3)	Local (3)	
Duration	Permanent (5)	Permanent (5)	
Magnitude	Low (2)	Low (2)	
Probability	Not probable (2)	Not probable (2)	
Significance	20 (Low)	20 (Low)	
Status (positive or	Negative	Negative	
negative)			
Reversibility	Not reversible	Not reversible	
Irreplaceable loss of	No resources were recorded	No resources were recorded.	
resources?			
Can impacts be mitigated?	Yes, a chance find procedure	Yes	
	should be implemented.		

Mitigation:

Due to the lack of apparent significant archaeological resources no further mitigation is required prior to construction.

Cumulative impacts:

A Chance Find Procedure should be incorporated into the EMPr should any sites be identified during the construction process.

Residual Impacts:

If sites are destroyed this results in the depletion of archaeological record of the area. However, if sites are recorded and preserved or mitigated this adds to the record of the area.



10 Recommendations and conclusion

No archaeological sites or artefacts were recorded during the survey. Therefore, no further mitigation prior to construction is recommended in terms of the archaeological component of Section 35 for the proposed development to proceed. The paleontological component will be assessed independently. In terms of the built environment of the area (Section 34), no standing structures older than 60 years occur within the study area. In terms of Section 36 of the Act no burial sites were recorded. However, if any graves are located in future they should ideally be preserved *in-situ* or alternatively relocated according to existing legislation. No public monuments are located within or close to the study area. Some informal churches were identified in the study area and can be classified as living heritage with a Generally Protected C field rating. The study area is surrounded by residential developments and road infrastructure developments and the proposed development will not impact negatively on significant cultural landscapes or viewscapes. During the public participation process conducted for the project no heritage concerns was raised.

33

Due to the lack of significant heritage resources in the study area the impact of the proposed project on heritage resources is considered low and it is recommended that the proposed project can commence on the condition that the following recommendations are implemented as part of the EMPr and based on approval from SAHRA:

- The congregation relating to the informal churches must be involved in the public participation
 process and informed of the proposed development, giving them adequate time to find a suitable
 replacement site.
- Implementation of a chance find procedure as detailed below.



10.1 Chance Find Procedure

The possibility of the occurrence of subsurface finds or previously unknown sites cannot be excluded. Therefore, if during construction any possible finds such as stone tool scatters, artefacts or bone and fossil remains are made, the operations must be stopped and a qualified archaeologist must be contacted for an assessment of the find and therefor chance find procedures should be put in place as part of the EMP. A short summary of chance find procedures is discussed below.

This procedure applies to the developer's permanent employees, its subsidiaries, contractors and subcontractors, and service providers. The aim of this procedure is to establish monitoring and reporting procedures to ensure compliance with this policy and its associated procedures. Construction crews must be properly inducted to ensure they are fully aware of the procedures regarding chance finds as discussed below.

- If during the pre-construction phase, construction, operations or closure phases of this project, any person employed by the developer, one of its subsidiaries, contractors and subcontractors, or service provider, finds any artefact of cultural significance or heritage site, this person must cease work at the site of the find and report this find to their immediate supervisor, and through their supervisor to the senior on-site manager.
- It is the responsibility of the senior on-site Manager to make an initial assessment of the extent of the find, and confirm the extent of the work stoppage in that area.
- The senior on-site Manager will inform the ECO of the chance find and its immediate impact on operations. The ECO will then contact a professional archaeologist for an assessment of the finds who will notify the SAHRA.

10.2 Reasoned Opinion

The impact of the proposed project on heritage resources is considered low and no further preconstruction mitigation in terms of archaeological resources is required based on approval from SAHRA. Furthermore, the socio-economic benefits also outweigh the possible impacts of the development if the correct mitigation measures (i.e. chance find procedure) are included in the EMPr.



11 References

Archaeological Database Wits University Referenced 2009

Bergh, J.S., (ed.) Geskiedenisatlas van Suid-Afrika. Die vier noordelike provinsies. Pretoria: J. L. van Schaik Uitgewers. 1999.

35

Huffman, T.N. 2007. Handbook to the Iron Age: The Archaeology of Pre-Colonial Farming Societies in Southern Africa. University of KwaZulu-Natal Press, Scotsville.

Mason, R.J. 2012. A built stone alignment associated with an LSA artefact assemblage on Mia Farm, Midrand, South Africa. South African Archaeological Bulletin 67(196):214-230.

Pelser, A.J. 2016. A Report On A Phase 1 HIA For Proposed Sand Mine Development On Olifantsfontein 410JR, Near Tembisa, Gauteng

Rasmussen, R.K. 1978 Migrant kingdom: Mzilikaqzi's Ndebele in South Africa. London: Rex Collings Ross, R. A concise history of South Africa. Cambridge University Press. Cambridge. 1999.

SAHRA Report Mapping Project Version 1.0, 2009

SAHRIS (Cited 2016)

Van Schalkwyk, J.A. 1998. A Survey Of Cultural Resources In The Midrand Municipal Area, Gauteng Province. Unpublished report.

Van Schalkwyk, J.A. 2006. Heritage Impact Assessment: Clayville. Unpublished report.



12 Appendices:

Curriculum Vitae of Specialist

Jaco van der Walt Archaeologist

jaco.heritage@gmail.com +27 82 373 8491 +27 86 691 6461

Education:

Particulars of degrees/diplomas and Name of University or Institution: Degree obtained Year of graduation	d/or othe : :	r qualifications: University of Pretoria BA Heritage Tourism & Archaeology 2001
Name of University or Institution: Degree obtained Year of graduation	:	University of the Witwatersrand BA Hons Archaeology 2002
Name of University or Institution	:	University of the Witwatersrand
Degree Obtained	:	MA (Archaeology)
Year of Graduation	:	2012
Name of University or Institution	:	University of Johannesburg
Degree	:	PhD
Year	:	Currently Enrolled

EMPLOYMENT HISTORY:

2011 – Present:	Owner – HCAC (Heritage Contracts and Archaeological Consulting CC).
2007 – 2010 :	CRM Archaeologist, Managed the Heritage Contracts Unit at the
	University of the Witwatersrand.
2005 - 2007:	CRM Archaeologist, Director of Matakoma Heritage Consultants
2004:	Technical Assistant, Department of Anatomy University of Pretoria
2003:	Archaeologist, Mapungubwe World Heritage Site
2001 - 2002:	CRM Archaeologists, For R & R Cultural Resource Consultants,
	Polokwane
2000:	Museum Assistant, Fort Klapperkop.



Countries of work experience include:

Republic of South Africa, Botswana, Zimbabwe, Mozambique, Tanzania, The Democratic Republic of the Congo, Lesotho and Zambia.

SELECTED PROJECTS INCLUDE:

Archaeological Impact Assessments (Phase 1)

Heritage Impact Assessment Proposed Discharge Of Treated Mine Water Via The Wonderfontein Spruit Receiving Water Body Specialist as part of team conducting an Archaeological Assessment for the Mmamabula mining project and power supply, Botswana

Archaeological Impact Assessment Mmamethlake Landfill

Archaeological Impact Assessment Libangeni Landfill

Linear Developments

Archaeological Impact Assessment Link Northern Waterline Project At The Suikerbosrand Nature Reserve Archaeological Impact Assessment Medupi – Spitskop Power Line, Archaeological Impact Assessment Nelspruit Road Development

Renewable Energy developments

Archaeological Impact Assessment Karoshoek Solar Project

Grave Relocation Projects

Relocation of graves and site monitoring at Chloorkop as well as permit application and liaison with local authorities and social processes with local stakeholders, Gauteng Province.

Relocation of the grave of Rifle Man Maritz as well as permit application and liaison with local authorities and social processes with local stakeholders, Ndumo, Kwa Zulu Natal.

Relocation of the Magolwane graves for the office of the premier, Kwa Zulu Natal

Relocation of the OSuthu Royal Graves office of the premier, Kwa Zulu Natal

Phase 2 Mitigation Projects

Field Director for the Archaeological Mitigation For Booysendal Platinum Mine, Steelpoort, Limpopo Province. Principle investigator Prof. T. Huffman

Monitoring of heritage sites affected by the ARUP Transnet Multipurpose Pipeline under directorship of Gavin Anderson.

Field Director for the Phase 2 mapping of a late Iron Age site located on the farm Kameelbult, Zeerust, North West Province. Under directorship of Prof T. Huffman.

Field Director for the Phase 2 surface sampling of Stone Age sites effected by the Medupi – Spitskop Power Line, Limpopo Province

Heritage management projects

Platreef Mitigation project – mitigation of heritage sites and compilation of conservation management plan.



 \cap

Association of Southern African Professional Archaeologists. Member number 159

Accreditation:

- Field Director
- Iron Age Archaeology
- Field Supervisor Colonial Period Archaeology, Stone Age
- Archaeology and Grave Relocation
- Accredited CRM Archaeologist with SAHRA
- Accredited CRM Archaeologist with AMAFA
- Co-opted council member for the CRM Section of the Association of Southern African Association Professional Archaeologists (2011 – 2012)

PUBLICATIONS AND PRESENTATIONS

- A Culture Historical Interpretation, Aimed at Site Visitors, of the Exposed Eastern Profile of K8 on the Southern terrace at Mapungubwe.
 - J van der Walt, A Meyer, WC Nienaber
 - Poster presented at Faculty day, Faculty of Medicine University of Pretoria 2003
- 'n Reddingsondersoek na Anglo-Boereoorlog-ammunisie, gevind by Ifafi, Noordwes-Provinsie. South-African Journal for Cultural History 16(1) June 2002, with A. van Vollenhoven as co-writer.
- Fieldwork Report: Mapungubwe Stabilization Project.
 - WC Nienaber, M Hutten, S Gaigher, J van der Walt
 - Paper read at the Southern African Association of Archaeologists Biennial Conference 2004
- A War Uncovered: Human Remains from Thabantšho Hill (South Africa), 10 May 1864.
 - M. Steyn, WS Boshoff, WC Nienaber, J van der Walt
 - Paper read at the 12th Congress of the Pan-African Archaeological Association for Prehistory and Related Studies 2005
- Field Report on the mitigation measures conducted on the farm Bokfontein, Brits, North West Province .
 - J van der Walt, P Birkholtz, W. Fourie
 - Paper read at the Southern African Association of Archaeologists Biennial Conference 2007
- Field report on the mitigation measures employed at Early Farmer sites threatened by development in the Greater Sekhukhune area, Limpopo Province. J van der Walt
 - Paper read at the Southern African Association of Archaeologists Biennial Conference 2008
- Ceramic analysis of an Early Iron Age Site with vitrified dung, Limpopo Province South Africa.
 - J van der Walt. Poster presented at SAFA, Frankfurt Germany 2008



- Bantu Speaker Rock Engravings in the Schoemanskloof Valley, Lydenburg District, Mpumalanga (*In Prep*)
 - J van der Walt and J.P Celliers
- Sterkspruit: Micro-layout of late Iron Age stone walling, Lydenburg, Mpumalanga. W. Fourie and J van der Walt. A Poster presented at the Southern African Association of Archaeologists Biennial Conference 2011
- Detailed mapping of LIA stone-walled settlements' in Lydenburg, Mpumalanga. J van der Walt and J.P Celliers
 - Paper read at the Southern African Association of Archaeologists Biennial Conference 2011
- Bantu-Speaker Rock engravings in the Schoemanskloof Valley, Lydenburg District, Mpumalanga. J.P Celliers and J van der Walt
 - Paper read at the Southern African Association of Archaeologists Biennial Conference 2011
- Pleistocene hominin land use on the western trans-Vaal Highveld ecoregion, South Africa, Jaco van der Walt.
 - J van der Walt. Poster presented at SAFA, Toulouse, France. Biennial Conference 2016

	REFERENCES:			
1.	Prof Marlize Lombard	Senior Lecturer, University of Johannesburg, South Africa		
		E-mail: mlombard@uj.ac.za		
2.	. Prof TN Huffman Department of Archaeology Tel: (011) 717 6040			
		University of the Witwatersrand		
3.	Alex Schoeman	University of the Witwatersrand		
		E-mail:Alex.Schoeman@wits.ac.za		

