Phase 1 Cultural Heritage Impact Assessment:

THE PROSPECTING RIGHT APPLICATION COMBINED WITH A WASTE LICENCE APPLICATION FOR THE PROSPECTING OF DIAMONDS (ALLUVIAL, GENERAL & IN KIMBERLITE) & DIAMONDS NEAR DOUGLAS ON PORTION 1 OF THE FARMS VALS PAN 26, PORTION 2 & 3 OF THE FARM VRAAI PLAATS 27, PORTION 1 OF THE FARM ANNEX DIAMOND VALLEY, REGISTRATION DIVISION: HOPETOWN, NORTHERN CAPE PROVINCE

Prepared for:

Milnex CC Environmental Consultants: Mr C Baron

• Postal Address: P O Box 1086, Schweizer-Reneke, 2780; Tel: 084 735 6221; E-mail: Christiaan@milnex-sa.co.za

Prepared by:

J A van Schalkwyk (D Litt et Phil),

- Heritage Consultant: ASAPA Registration No.: 164 Principal Investigator: Iron Age, Colonial Period, Industrial Heritage.
- Postal Address: 62 Coetzer Avenue, Monument Park, 0181; Tel: 076 790 6777; E-mail: jvschalkwyk@mweb.co.za

Report No: 2022/JvS/065

- Status: Final
- Date: October 2022
- Revision No: -
- Date: -

Submission of the report:

It remains the responsibility of the client to submit the report to the South African Heritage Resources Agency (SAHRA) or relevant Provincial Heritage Resources Agency (PHRA) by means of the online SAHRIS System.



Copyright:

This report is intended solely for the use of the individual or entity to whom it is addressed or to whom it was meant to be addressed. It is provided solely for the purposes set out in it and may not, in whole or in part, be used for any other purpose or by a third party, without the author's prior written consent.

The copyright of all photographs used for background illustration purposes, unless otherwise indicated, is retained by the author of this report. This does not include photographs that resulted as a direct consequence of the project, which is available for use by the client, but only in relation to the current project.

Specialist competency:

Johan A van Schalkwyk, D Litt et Phil, heritage consultant, has been working in the field of heritage management for more than 40 years. Originally based at the National Museum of Cultural History, Pretoria, he has actively done research in the fields of anthropology, archaeology, museology, tourism and impact assessment. This work was done in Limpopo Province, Gauteng, Mpumalanga, North West Province, Eastern Cape Province, Northern Cape Province, Botswana, Zimbabwe, Malawi, Lesotho and Swaziland. Based on this work, he has curated various exhibitions at different museums and has published more than 70 papers, most in scientifically accredited journals. During this period, he has done more than 2000 impact assessments (archaeological, anthropological, historical and social) for various government departments and developers. Projects include environmental management frameworks, roads, pipeline-, and power line developments, dams, mining, water purification works, historical landscapes, refuse dumps and urban developments.

Behalknyk

J A van Schalkwyk Heritage Consultant October 2022



SPECIALIST DECLARATION

I, J A van Schalkwyk, as the appointed independent specialist, in terms of the 2014 EIA Regulations (as amended), hereby declare that I:

- I act as the independent specialist in this application;
- I perform the work relating to the application in an objective manner, even if this results in views and findings that are not favourable to the applicant;
- regard the information contained in this report as it relates to my specialist input/study to be true and correct, and do not have and will not have any financial interest in the undertaking of the activity, other than remuneration for work performed in terms of the NEMA, the Environmental Impact Assessment Regulations, 2014 (as amended) and any specific environmental management Act;
- I declare that there are no circumstances that may compromise my objectivity in performing such work;
- I have expertise in conducting the specialist report relevant to this application, including knowledge
 of the Act, Regulations and any guidelines that have relevance to the proposed activity;
- I will comply with the Act, Regulations and all other applicable legislation;
- I have no, and will not engage in, conflicting interests in the undertaking of the activity;
- I have no vested interest in the proposed activity proceeding;
- I undertake to disclose to the applicant and the competent authority all material information in my
 possession that reasonably has or may have the potential of influencing any decision to be taken
 with respect to the application by the competent authority; and the objectivity of any report, plan
 or document to be prepared by myself for submission to the competent authority;
- I have ensured that information containing all relevant facts in respect of the specialist input/study
 was distributed or made available to interested and affected parties and the public and that
 participation by interested and affected parties was facilitated in such a manner that all interested
 and affected parties were provided with a reasonable opportunity to participate and to provide
 comments on the specialist input/study;
- I have ensured that the comments of all interested and affected parties on the specialist input/study were considered, recorded and submitted to the competent authority in respect of the application;
- all the particulars furnished by me in this specialist input/study are true and correct; and
- I realise that a false declaration is an offence in terms of regulation 48 and is punishable in terms of section 24F of the Act.

Signature of the specialist

Kehalknyk

J A van Schalkwyk October 2022

EXECUTIVE SUMMARY

Phase 1 Cultural Heritage Impact Assessment: THE PROSPECTING RIGHT APPLICATION COMBINED WITH A WASTE LICENCE APPLICATION FOR THE PROSPECTING OF DIAMONDS (ALLUVIAL, GENERAL & IN KIMBERLITE) & DIAMONDS NEAR DOUGLAS ON PORTION 1 OF THE FARMS VALS PAN 26, PORTION 2 & 3 OF THE FARM VRAAI PLAATS 27, PORTION 1 OF THE FARM ANNEX DIAMOND VALLEY, REGISTRATION DIVISION: HOPETOWN, NORTHERN CAPE PROVINCE

Milnex 189 CC Environmental Consultants was contracted by *Mopane Tree SA (Pty) Ltd* as the independent environmental consultant to undertake the Scoping and EIA process for the proposed prospecting right combined with a waste licence application for the prospecting of diamonds (Alluvial, General & in Kimberlite) & diamonds near Douglas on Portion 1 of the Farms Vals Pan 26, Portion 2 & 3 of the farm Vraai Plaats 27, Portion 1 of the farm Annex Diamond Valley, Registration Division: Hopetown, Northern Cape Province.

In accordance with Section 38 of the NHRA, an independent heritage consultant was appointed by *Milnex CC Environmental Consultants* to conduct a cultural heritage assessment to determine if the proposed prospecting activities would have an impact on any sites, features or objects of cultural heritage significance.

This report describes the methodology used, the limitations encountered, the heritage features that were identified and the recommendations and mitigation measures proposed relevant to this. The HIA consisted of a desktop study (archival sources, database survey, maps and aerial imagery) and a physical survey that included the interviewing of relevant people. It should be noted that the implementation of the mitigation measures is subject to SAHRA/PHRA's approval.

The cultural landscape qualities of the region are made up of a pre-colonial element consisting of Stone Age and a much later colonial (farmer) component, which eventually also gave rise to an industrial (mining) component which manifest in a number of sites spread across the larger landscape.

Identified sites

During the survey, the following sites, features or objects of cultural significance were identified.

- 7.1.1 Change finds: A very low number of stone tools dating mostly to the Middle Stone Age, but some also dating to the Later Stone Age, have been identified as surface material.
- 7.3.1 7.3.2: Two very old and neglected burial sites were identified.

Impact assessment and proposed mitigation measures

Impact analysis of cultural heritage resources under threat of the proposed prospecting activities is based on the present understanding of the project:

Site	Site type	NHRA	Field rating	Impact rating:
No.		category		Before/After mitigation
7.1.1	Archaeological	Section 35	Generally protected 4C: Low significance -	Low (14)
	resources		Requires no further recording before destruction.	Low (14)
Mitigation: (5) No further action required				

Site No.	Site type	NHRA category	Field rating	Impact rating: Before/After mitigation
		Section 36		Medium (40)

7.3.1	Graves,		Generally protected 4A: High/medium	Low (14)
-	Cemeteries and		significance.	
7.3.2	Burial Grounds			
Mitigation: (1) Avoidance/Preserve: A minimum buffer of 100m must be established around the burial site for the duration				
of the mining operations.				

Legal requirements

- The legal requirements related to heritage specifically are specified in Section 3 of this report. For
 this proposed project, the assessment has determined that sites, features or objects of heritage
 significance occur in the project area, therefore various permits, depending on the type of site to
 be impacted on would be required.
- If heritage features are identified during prospecting activities, as stated in the management recommendation, these finds would have to be assessed by a specialist, after which a decision will be made regarding the application for relevant permits.

Reasoned opinion as to whether the proposed activity should be authorised:

• From a heritage point of view, it is recommended that the proposed prospecting activities be allowed to continue on acceptance of the proposed mitigation measures and the conditions proposed below.

Conditions for inclusion in the environmental authorisation:

- The Palaeontological Sensitivity Map (https://sahris.sahra.org.za/map/palaeo) indicate that the
 project area has a rather complex geological make-up, with large sections having a high sensitivity
 for which a desktop assessment is required, or a moderate possibility of fossil remains to be found
 and therefore a desktop palaeontological assessment is required.
- Should archaeological sites or graves be exposed during prospecting work, it must immediately be reported to a heritage practitioner so that an investigation and evaluation of the finds can be made.

Behalknyk

J A van Schalkwyk Heritage Consultant October 2022

TECHNICAL SUMMARY

Project description		
Description Prospecting Right Application on Portions of the Farms Vals Pan 26, V		
	Plaats 27 and Annex Diamond Valley	
Project name	Mopane Tree SA (Pty) Ltd Prospecting Right Application	

Applicant

Mopane Tree SA (Pty) Ltd

Environmental assessors

Milnex CC Environmental Consultants Mr C Baron

Property details						
Province	Northern Cape					
Magisterial district	Норе	town				
Local municipality	Siyancuma					
Topo-cadastral map	2923AD & 2923BC					
Farm name	Portions of farm Vals Pan 26, Portion 2 & 3 of the farm Vraai Plaats 27,			aai Plaats 27,		
	Portio	Annex Diamono	nnex Diamond Valley			
Closest town	Douglas					
Coordinates	Centre point (approximate)					
	No	Latitude	Longitude	No	Latitude	Longitude
	1	S 29,34151	E 23,44369	2		
	.kml 1	iles1	K			

Development criteria in terms of Section 38(1) of the NHR Act	Yes/No
Construction of road, wall, power line, pipeline, canal or other linear form of development	No
or barrier exceeding 300m in length	
Construction of bridge or similar structure exceeding 50m in length	No
Development exceeding 5000 sq m	Yes
Development involving three or more existing erven or subdivisions	No
Development involving three or more erven or divisions that have been consolidated	No
within past five years	
Rezoning of site exceeding 10 000 sq m	No
Any other development category, public open space, squares, parks, recreation grounds	No

Land use		
Previous land use	Farming	
Current land use	Farming	

¹ Left click on the icon to open the file in Google Earth, if installed on the computer. Alternatively, right click on the icon. In dialog box, select "Save Embedded File to Disk" and save to folder of choice.

TABLE OF CONTENTS

	Page
SPECIALIST DECLARATION	II
EXECUTIVE SUMMARY	III
TECHNICAL SUMMARY	
TABLE OF CONTENTS	VI
GLOSSARY OF TERMS AND ABBREVIATIONS	VII
COMPLIANCE WITH APPENDIX 6 OF THE 2014 EIA REGULATIONS (AS AMENDED)	IX
1. INTRODUCTION	1
2. LEGISLATIVE FRAMEWORK	2
3. HERITAGE RESOURCES	3
4. PROJECT DESCRIPTION	
5. STUDY APPROACH AND METHODOLOGY	8
6. DESCRIPTION OF THE AFFECTED ENVIRONMENT	11
7. SURVEY RESULTS	17
8. IMPACT ASSESSMENT RATINGS AND MITIGATION MEASURES	19
9. MANAGEMENT MEASURES	21
10. CONCLUSIONS AND RECOMMENDATIONS	22
11. REFERENCES	25
12. ADDENDUM	
1. Indemnity and terms of use of this report	27
2. Assessing the significance of heritage resources and potential impacts	
3. Mitigation measures	31
4. Management Plan: Burial Grounds and Graves, with reference to general heritage sites .	
5. Chance find procedures	
6. Curriculum vitae	

LIST OF FIGURES

	Page
Figure 1. Location of the project area in regional context	5
Figure 2. Layout of the project area	6
Figure 3. Location of known heritage sites and features in relation to the project area	10
Figure 4. Map indicating the track log of the field survey	11
Figure 5. Views over the project area	12
Figure 6. The Palaeontological sensitivity of the project area	13
Figure 7. Map Griqualand, dating 1900, showing the project area	15
Figure 8. Aerial view of the project area, dating to 1959	
Figure 9. The project area as seen on the 1964 topographic map	16
Figure 10. Aerial view of the project area in 2022	
Figure 11. Location of heritage sites in the project area	17
Figure 12. Type of environment where lithics were identified and some examples	18
Figure 13. Views of the burial site and some graves	19
Figure 14. Views of the burial site and some of the graves	

LIST OF TABLES

	Page
Table 1: Pre-Feasibility Assessment	9
Table 2A: Construction Phase: Environmental Management Programme for the project	22
Table 2B: Operation Phase: Environmental Management Programme for the project	22

GLOSSARY OF TERMS AND ABBREVIATIONS

TERMS

Bioturbation: The burrowing by small mammals, insects and termites that disturb archaeological deposits.

Cumulative impacts: "Cumulative Impact", in relation to an activity, means the past, current and reasonably foreseeable future impact of an activity, considered together with the impact of activities associated with that activity, that in itself may not be significant, but may become significant when added to existing and reasonably foreseeable impacts eventuating from similar or diverse activities.

Debitage: Stone chips discarded during the manufacture of stone tools.

Factory site: A specialised archaeological site where a specific set of technological activities has taken place – usually used to describe a place where stone tools were made.

Historic Period: Since the arrival of the white settlers - c. AD 1830 - in this part of the country.

Holocene: The most recent time period, which commenced c. 10 000 years ago.

Iron Age (also referred to as **Early Farming Communities**): Period covering the last 1800 years, when new people brought a new way of life to southern Africa. They established settled villages, cultivated domestic crops such as sorghum, millet and beans, and they herded cattle as well as sheep and goats. As they produced their own iron tools, archaeologists call this the Iron Age.

Early Iron Age	AD 200 - AD 900
Middle Iron Age	AD 900 - AD 1300
Later Iron Age	AD 1300 - AD 1830

Midden: The accumulated debris resulting from human occupation of a site.

Mitigation, means to anticipate and prevent negative impacts and risks, then to minimise them, rehabilitate or repair impacts to the extent feasible.

National Estate: The collective heritage assets of the Nation.

Pleistocene: Geological time period of 3 000 000 to 20 000 years ago.

Stone Age: The first and longest part of human history is the Stone Age, which began with the appearance of early humans between 3-2 million years ago. Stone Age people were hunters, gatherers and scavengers who did not live in permanently settled communities. Their stone tools preserve well and are found in most places in South Africa and elsewhere.

Early Stone Age	2 500 000 - 250 000 Before Present
Middle Stone Age	250 000 - 40 000 - 25 000 BP
Later Stone Age	40-25 000 - until c. AD 200

Tradition: As used in archaeology, it is a seriated sequence of artefact assemblages, particularly ceramics.

ACRONYMS and ABBREVIATIONS

AD	Anno Domini (the year 0)
ASAPA	Association of Southern African Professional Archaeologists

вс	Before the Birth of Christ (the year 0)
BCE	Before the Common Era (the year 0)
BP	Before Present (calculated from 1950 when radio-carbon dating was established)
CE	Common Era (the year 0)
CRM	Cultural Resources Management
-	-
CS-G	Chief Surveyor-General
EAP	Environmental Assessment Practitioner
EIA	Early Iron Age
ESA	Early Stone Age
HIA	Heritage Impact Assessment
I & AP's	Interested and Affected Parties
ICOMOS	International Council on Monuments and Sites
LIA	Late Iron Age
LSA	Later Stone Age
MIA	Middle Iron Age
MSA	Middle Stone Age
NGI	National Geospatial Information
NASA	National Archives of South Africa
NHRA	National Heritage Resources Act
PHRA	Provincial Heritage Resources Agency
SAHRA	South African Heritage Resources Agency
SAHRIS	South African Heritage Resources Information System
5/ 41115	south American Heritage Resources information system

COMPLIANCE WITH APPENDIX 6 OF THE 2014 EIA REGULATIONS (AS AMENDED)

Requirements of Appendix 6 – GN R982	Addressed in the Specialist Report	
1. (1) A specialist report prepared in terms of these Regulations must contain-		
a) details of-		
i. the specialist who prepared the report; and	Front page	
ii. the expertise of that specialist to compile a specialist report including a	Page i	
curriculum vitae;	Addendum Section 5	
b) a declaration that the specialist is independent in a form as may be specified by	Page ii	
the competent authority;	l uge li	
c) an indication of the scope of, and the purpose for which, the report was	Section 1	
prepared;	Section 1	
(cA) an indication of the quality and age of base data used for the specialist report;	Section 4	
	Section 7	
(cB) a description of existing impacts on the site, cumulative impacts of the proposed	Section 7	
development and levels of acceptable change;		
d) the duration, date and season of the site investigation and the relevance of the	Section 4.2.2	
season to the outcome of the assessment;		
e) a description of the methodology adopted in preparing the report or carrying	Section 4	
out the specialised process inclusive of equipment and modelling used;		
f) details of an assessment of the specific identified sensitivity of the site related to	Section 7;	
the proposed activity or activities and its associated structures and	Figure 11	
infrastructure, inclusive of a site plan identifying site alternatives;		
g) an identification of any areas to be avoided, including buffers;	Section 8	
h) a map superimposing the activity including the associated structures and	Figure 11	
infrastructure on the environmental sensitivities of the site including areas to be	Section 7	
avoided, including buffers;		
i) a description of any assumptions made and any uncertainties or gaps in	Section 2	
knowledge;		
j) a description of the findings and potential implications of such findings on the	Section 7	
impact of the proposed activity or activities;		
k) any mitigation measures for inclusion in the EMPr;	Section 8 & 10	
 any conditions for inclusion in the environmental authorisation; 	Section 10	
m) any monitoring requirements for inclusion in the EMPr or environmental	Section 9	
authorisation;		
n) a reasoned opinion-		
i. whether the proposed activity, activities or portions thereof should be	Section 10	
authorised;		
(iA) regarding the acceptability of the proposed activity or activities; and		
ii. if the opinion is that the proposed activity, activities or portions thereof	Section 8, 10	
should be authorised, any avoidance, management and mitigation	000000000000000000000000000000000000000	
measures that should be included in the EMPr, and where applicable, the		
closure plan;		
 a description of any consultation process that was undertaken during the course 	-	
of preparing the specialist report;		
p) a summary and copies of any comments received during any consultation	1_	
process and where applicable all responses thereto; and		
	-	
 q) any other information requested by the competent authority. 2) Where a government notice by the Minister provides for any protocol or minimum 	-	
	-	
nformation requirement to be applied to a specialist report, the requirements as ndicated in such notice will apply.		

Phase 1 Cultural Heritage Impact Assessment: THE PROSPECTING RIGHT APPLICATION COMBINED WITH A WASTE LICENCE APPLICATION FOR THE PROSPECTING OF DIAMONDS (ALLUVIAL, GENERAL & IN KIMBERLITE) & DIAMONDS NEAR DOUGLAS ON PORTION 1 OF THE FARMS VALS PAN 26, PORTION 2 & 3 OF THE FARM VRAAI PLAATS 27, PORTION 1 OF THE FARM ANNEX DIAMOND VALLEY, REGISTRATION DIVISION: HOPETOWN, NORTHERN CAPE PROVINCE

1. INTRODUCTION

1.1 Background

Milnex 189 CC Environmental Consultants was contracted by *Mopane Tree SA (Pty) Ltd* as the independent environmental consultant to undertake the Scoping and EIA process for the proposed prospecting right combined with a waste licence application for the prospecting of diamonds (Alluvial, General & in Kimberlite) & diamonds near Douglas on Portion 1 of the Farms Vals Pan 26, Portion 2 & 3 of the farm Vraai Plaats 27, Portion 1 of the farm Annex Diamond Valley, Registration Division: Hopetown, Northern Cape Province.

South Africa's heritage resources, also described as the 'national estate', comprise a wide range of sites, features, objects and beliefs. However, according to Section 27(18) of the National Heritage Resources Act (NHRA), No. 25 of 1999, no person may destroy, damage, deface, excavate, alter, remove from its original position, subdivide or change the planning status of any heritage site without a permit issued by the heritage resources authority responsible for the protection of such site.

In accordance with Section 38 of the NHRA, an independent heritage consultant was appointed by *Milnex CC Environmental Consultants* to conduct a cultural heritage assessment to determine if the proposed prospecting activities would have an impact on any sites, features or objects of cultural heritage significance.

This report forms part of the Environmental Impact Assessment (EIA) as required by the EIA Regulations in terms of the National Environmental Management Act, 1998 (Act No. 107 of 1998) as amended and is intended for submission to the South African Heritage Resources Agency (SAHRA).

1.2 Terms and references

The aim of a full HIA investigation is to provide an informed heritage-related opinion about the proposed development by an appropriate heritage specialist. The objectives are to identify heritage resources (involving site inspections, existing heritage data and additional heritage specialists if necessary); assess their significances; assess alternatives in order to promote heritage conservation issues; and to assess the acceptability of the proposed development from a heritage perspective.

The result of this investigation is a heritage impact assessment report indicating the presence/ absence of heritage resources and how to manage them in the context of the proposed development.

Depending on SAHRA's acceptance of this report, the developer will receive permission to proceed with the proposed development, on condition of successful implementation of proposed mitigation measures.

1.2.1 Scope of work

The aim of this study is to determine if any sites, features or objects of cultural heritage significance occur within the boundaries of the area where the prospecting activities is to take place. This included:

• Conducting a desk-top investigation of the area;

• A visit to the proposed development area.

The project area includes the following properties:

• Portion 4 of the Farm Stratford 154 and Portion 2 of the Farm Torquay 157

The objectives were to:

- Identify possible archaeological, cultural and historic sites within the proposed development areas.
- Identify any potential 'fatal flaws' related to the proposed development.
- Evaluate the potential impacts of construction, operation and maintenance of the proposed development on archaeological, cultural and historical resources.
- Recommend mitigation measures to ameliorate any negative impacts on areas of archaeological, cultural or historical importance.
- Provide guideline measures to manage any impacts that might occur during the construction phase as well as the implementation phase.

1.2.2 Assumptions and Limitations

The investigation has been influenced by the following factors:

- It is assumed that the description of the proposed project, provided by the client, is accurate.
- The unpredictability of buried archaeological remains.
- No subsurface investigation (i.e. excavations or sampling) were undertaken, since a permit from SAHRA is required for such activities.
- It is assumed that the public consultation process undertaken as part of the Environmental Impact Assessment (EIA) is sufficient and that it does not have to be repeated as part of the heritage impact assessment;
- The vegetation cover encountered during a site visit can have serious limitations on ground visibility, obscuring features (artefacts, structures) that might be an indication of human settlement.

2. LEGISLATIVE FRAMEWORK

2.1 Background

Heritage Impact Assessments are governed by national legislation and standards and International Best Practise. These include:

- South African Legislation
 - National Heritage Resources Act, 1999 (Act No. 25 of 1999) (NHRA);
 - o Mineral and Petroleum Resources Development Act, 2002 (Act No. 22 of 2002) (MPRDA);
 - o National Environmental Management Act 1998 (Act No. 107 of 1998) (NEMA); and
 - National Water Act, 1998 (Act No. 36 of 1998) (NWA).
- Standards and Regulations
 - o South African Heritage Resources Agency (SAHRA) Minimum Standards;
 - Association of Southern African Professional Archaeologists (ASAPA) Constitution and Code of Ethics;
 - Anthropological Association of Southern Africa Constitution and Code of Ethics.
- International Best Practise and Guidelines
 - ICOMOS Standards (Guidance on Heritage Impact Assessments for Cultural World Heritage Properties); and

• The UNESCO Convention concerning the Protection of the World Cultural and Natural Heritage (1972).

2.2 Heritage Impact Assessment Studies

South Africa's unique and non-renewable archaeological and palaeontological heritage sites are 'generally' protected in terms of the National Heritage Resources Act (Act No 25 of 1999, Section 35) and may not be disturbed at all without a permit from the relevant heritage resources authority.

The National Heritage Resources Act (Act No. 25 of 1999, Section 38) provides guidelines for Cultural Resources Management and prospective developments:

"38 (1) Subject to the provisions of subsections (7), (8) and (9), any person who intends to undertake a development categorised as:

(a) the construction of a road, wall, powerline, pipeline, canal or other similar form of linear development or barrier exceeding 300m in length;

(b) the construction of a bridge or similar structure exceeding 50m in length;

(c) any development or other activity which will change the character of a site:

(i) exceeding 5 000 m2 in extent; or

(ii) involving three or more existing erven or subdivisions thereof; or

(iii) involving three or more erven or divisions thereof which have been consolidated within the past five years; or

(iv) the costs of which will exceed a sum set in terms of regulations by SAHRA or a provincial heritage resources authority;

(d) the re-zoning of a site exceeding 10 000 m_2 in extent; or

(e) any other category of development provided for in regulations by SAHRA or a provincial heritage resources authority, must at the very earliest stages of initiating such a development, notify the responsible heritage resources authority and furnish it with details regarding the location, nature and extent of the proposed development."

And:

"38 (3) The responsible heritage resources authority must specify the information to be provided in a report required in terms of subsection (2)(a): Provided that the following must be included:

(a) The identification and mapping of all heritage resources in the area affected;

(b) an assessment of the significance of such resources in terms of the heritage assessment criteria set out in section 6(2) or prescribed under section 7;

(c) an assessment of the impact of the development on such heritage resources;

(d) an evaluation of the impact of the development on heritage resources relative to the sustainable social and economic benefits to be derived from the development;

(e) the results of consultation with communities affected by the proposed development and other interested parties regarding the impact of the development on heritage resources;
(f) if heritage resources will be adversely affected by the proposed development, the consideration of alternatives; and

(g) plans for mitigation of any adverse effects during and after the completion of the proposed development."

3. HERITAGE RESOURCES

3.1 The National Estate

The National Heritage Resources Act (No. 25 of 1999) defines the heritage resources of South Africa which are of cultural significance or other special value for the present community and for future generations that must be considered part of the national estate to include:

- places, buildings, structures and equipment of cultural significance;
- places to which oral traditions are attached or which are associated with living heritage;
- historical settlements and townscapes;
- landscapes and natural features of cultural significance;
- geological sites of scientific or cultural importance;
- archaeological and palaeontological sites;
- graves and burial grounds, including-
 - ancestral graves;
 - royal graves and graves of traditional leaders;
 - graves of victims of conflict;
 - o graves of individuals designated by the Minister by notice in the Gazette;
 - o historical graves and cemeteries; and
 - other human remains which are not covered in terms of the Human Tissue Act, 1983 (Act No. 65 of 1983);
- sites of significance relating to the history of slavery in South Africa;
- movable objects, including
 - o objects recovered from the soil or waters of South Africa, including archaeological and palaeontological objects and material, meteorites and rare geological specimens;
 - o objects to which oral traditions are attached or which are associated with living heritage;
 - ethnographic art and objects;
 - military objects;
 - objects of decorative or fine art;
 - objects of scientific or technological interest; and
 - books, records, documents, photographic positives and negatives, graphic, film or video material or sound recordings, excluding those that are public records as defined in section 1(xiv) of the National Archives of South Africa Act, 1996 (Act No. 43 of 1996).

3.2 Cultural significance

In the NHRA, Section 2 (vi), it is stated that "cultural significance" means aesthetic, architectural, historical, scientific, social, spiritual, linguistic or technological value or significance. This is determined in relation to a site or feature's uniqueness, condition of preservation and research potential.

According to Section 3(3) of the NHRA, a place or object is to be considered part of the national estate if it has cultural significance or other special value because of

- its importance in the community, or pattern of South Africa's history;
- its possession of uncommon, rare or endangered aspects of South Africa's natural or cultural heritage;
- its potential to yield information that will contribute to an understanding of South Africa's natural or cultural heritage;
- its importance in demonstrating the principal characteristics of a particular class of South Africa's natural or cultural places or objects;
- its importance in exhibiting particular aesthetic characteristics valued by a community or cultural group;
- its importance in demonstrating a high degree of creative or technical achievement at a particular period;
- its strong or special association with a particular community or cultural group for social, cultural or spiritual reasons;
- its strong or special association with the life or work of a person, group or organisation of importance in the history of South Africa; and
- sites of significance relating to the history of slavery in South Africa.

A matrix (see Section 2 of Addendum) was developed whereby the above criteria were applied for the determination of the significance of each identified site. This allowed some form of control over the application of similar values for similar identified sites.

4. PROJECT DESCRIPTION

4.1 Site location

The project area is located approximately 30km southeast of Douglas in the Thembelihle Local Municipality of Northern Cape Province. (Fig. 1). For more information, see the Technical Summary on p. V above.

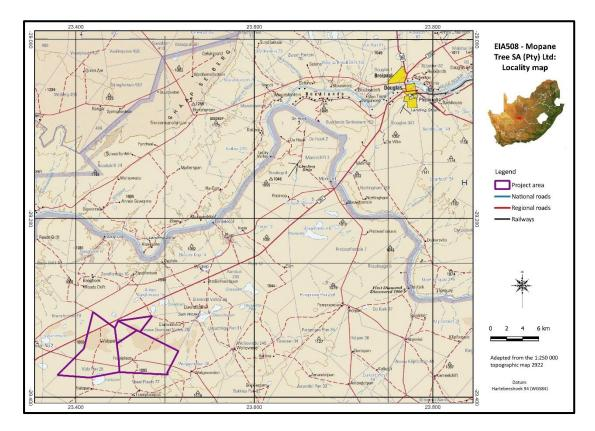


Figure 1. Location of the project area in regional context

4.2 Development proposal

The description of the activities to be undertaken including associated structures and infrastructure was taken from the scoping report prepared by Milnex CC (2021):

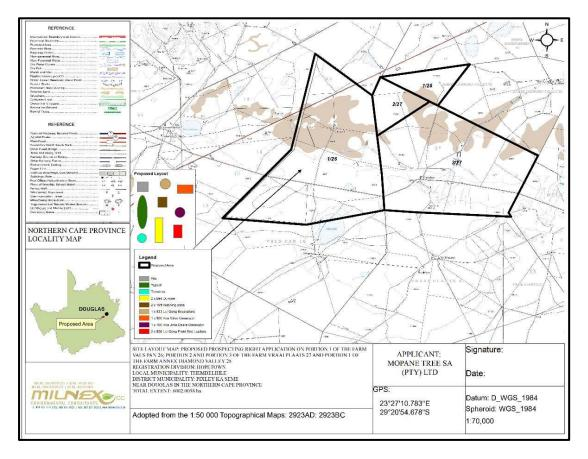


Figure 2. Layout of the project area (Map supplied by Milnex CC)

Phase 1 – Site Visits

The applicant will appoint Pierre de Jager as the project geologist to conduct the site visit. A formal site visit will be done within 90 days after the prospecting right has been executed. It is foreseen that more than one site visit will be conducted on the farms.

The purpose of the site visit is to assist the applicant to be familiar with the environment and with the assessment of the topography and the general geology before invasive prospecting activities. During this process the applicant will also review all documentation that has been received in relation to the geology of the area.

Phase 2 – Desktop Studies

Desktop studies will be undertaken after a site investigation is done to determine the target areas including the identification of any infrastructure to be build and any potential problems that may need to be addressed.

This phase involves reviewing the literature surveys, interpretation of aerial photographs, satellite images and ground validation of targets. A preliminary analysis of the environment will be obtained which will improve the project's efficiency and cost by providing a clearer understanding of the challenges may be encountered. Compilation of the results of analysis will be done by the geologist after the finalization of the desktop studies.

Phase 3 – Pitting

A trial pit / test pit or inspection pit investigation is a highly effective way of obtaining data on the sub surface soil and rock conditions which underlie a prospecting right. It allows for the various soils and rock types to be locked, the soil to be sampled and a preliminary assessment to be made.

Pits will be dug, locked, sampled and backfilled. To dig the pits the applicant will make use of the systems of Pierre de Jager, the appointed project geologist.

The applicant will at the end of the pitting process have locked the pits with the following information:

- A description of the soil and rock types from ground level to the base of the pits;
- Record of rock head depth and refusal depth, a list of where the samples will be taken, a record of where ground water seepage will be recorded;
- A general note of the geology and conditions in the vicinity of the test pits
- Pitting will be done within the period of 24 months once the prospecting right has been granted.

Calculations

It is planned that 150 pits will be dug (it may be less depending on the results) at an extent of 3m (length) x 2m (breath) x 4m (depth).

- 150 pits / 2years = 75 pits dug per year
- Total area to be disturbed per year = 75 pits x (3m x 2m) / 10 000 = 0.045 Ha disturbed per year
- Total area disturbed for 24 months = 150 pits x (3m x 2m) / 10 000 = 0.09 Ha disturbed

Phase 4 – Trenches

Due to nature of the alluvial diamond deposit, samples are not taken for assay as would be normal practice to evaluate hard rock precious or base-metal prospects. The diamond distribution pattern grade of alluvial diamonds is also of such a nature that there is no repeatability of sample results, even from adjacent samples.

Bulk samples will have to be taken to determine the average sample grade. By taking of the bulk samples, the applicant foresees to determine the grade of the diamond deposits as the number of carats contained in 100 tons (cpht) of gravel and to determine the average diamond sizes. During these activities the applicant will then find out the size and value distribution of trenches. Diamond distribution patterns of alluvial deposits varies to such a nature that there is no repeatability of sample results even from adjacent samples.

Alluvial diamond deposits can only be sampled through bulk sampling comprising thousands of cubic meters of gravel. Given the extent of the area and the grades expected to be very low, the applicant will have to process bulk samples of approximately 216 000 tonnes.

The appointed geologist will advise where the samples will be taken. Bulk samples will not be taken along a systematic grid as in the case of drilling.

As the anticipated mining plan for the properties will be based on high volumes (low grades), the bulk samples will have to address average recovery.

As indicated, the bulk sampling exercise has to be conducted to determine the grades (cpht), the diamond size distribution and thereafter to sell the diamonds to determine the diamond values.

The plant/ bulk sampling technique will be that of a typical South African alluvial diamond mining operation. The method is a strip-mining process with oversize material and tailings recovered from the plant will be used as backfill material prior to final rehabilitation. Gravels are excavated, loaded and transported to the treatment facility using dump trucks.

The bulk sampling operation will be conducted using a fleet of conventional open pit mining equipment compromising of dump trucks supported by appropriate excavators and front-end-loaders. All equipment is planned to be diesel driven.

Before excavation commences vegetation will be cleared from the proposed bulk sampling block. These will be done as per environmental regulations. Topsoil will then be removed and stored separately for later used for rehabilitation.

The bulk samples will be made in the form of box cuts the dimensions of these individual box cuts will on average be 40m long x 30m wide. It is estimated that the bulk samples will be 5 m in depth.

Gravel will be removed by excavators and will be loaded directly into dump trucks. Ore will be hauled to the screening plant. The material will be screened where after the screened material will be moved to the processing plant where the gravel will be processed.

Concentrate will be moved to the sorting plant where the concentrate will be sorted.

It is estimated that pitting and trenching will take approximately 48 months.

5. STUDY APPROACH AND METHODOLOGY

5.1 Extent of the Study

This survey and impact assessment cover all facets of cultural heritage located in the project area as presented in Section 4 above and illustrated in Figures 1 & 2.

5.2 Methodology

5.2.1 Pre-feasibility assessment

The objectives of this review were to:

- Gain an understanding of the cultural landscape within which the project is located;
- Inform the field survey.

5.2.1.1 Survey of the literature

A survey of the relevant literature was conducted with the aim of reviewing the previous research done and determining the potential of the area. In this regard, various anthropological, archaeological and historical sources were consulted – see list of references in Section 11.

Information on events, sites and features in the larger region were obtained from these sources.

5.2.1.2 Survey of heritage impact assessments (HIAs)

A survey of HIAs done for projects in the region by various heritage consultants was conducted with the aim of determining the heritage potential of the area – see list of references in Section 11.

• Information on sites and features in the larger region were obtained from these sources.

5.2.1.3 Data bases

The Heritage Atlas Database, various SAHRA databases, the Environmental Potential Atlas, the Chief Surveyor General and the National Archives of South Africa were consulted.

• Database surveys produced a number of sites located in the larger region of the proposed prospecting activities.

5.2.1.4 Other sources

Aerial photographs and topocadastral and other maps were also studied - see the list of references below.

• Information of a very general nature were obtained from these sources

The results of the above investigation are summarised in Table 1 and Figure 3 below - see list of references in Section 11 - and can be summarised as follows:

- Stone Age tools, dating to the MSA occur as surface scatters on the banks of the river, near outcrops and on valley floors in the larger region;
- Sites containing rock engravings are known to occur some distance to the south and east of the project area;
- Historic structures, inclusive of buildings, fortifications, monuments and bridges, occur mostly in an urban environment, although they also occur sporadically on farms;
- Formal burial sites occur in an urban setting, with a number of informal ones occurring sporadically throughout the countryside.

Based on the above assessment, the probability of cultural heritage sites, features and objects occurring in the project area is deemed to be **low** but **possible**.

Category	Period	Probability	Reference
Landscapes			
Natural/Cultural		Low	Historic maps & aerial photographs
Early hominin	Pliocene – Lower Pleistocene		
	Early hominin	None	-
Stone Age	Lower Pleistocene – Holocene		
	Early Stone Age	None	-
	Middle Stone Age	Low	Heritage Atlas Database; Rossouw (n.d.); Van Schalkwyk (2016, 2022)
	Later Stone Age	er Stone Age Low Heritage Atlas Da	
	Rock Art	Low	Morris (2007); Rossouw (n.d.); Van Schalkwyk (2008)
Iron age	Holocene		
	Early Iron Age	None	-
	Middle Iron Age	None	-
	Late Iron Age	None	-
Colonial period	Holocene		
	Contact period/Early historic	Low	Kutz (1988)
	Recent history	Possible	Van Schalkwyk (2016, 2018, 2022)
	Industrial heritage	Low	Heritage Atlas Database

Table 1: Pre-Feasibility Assessment

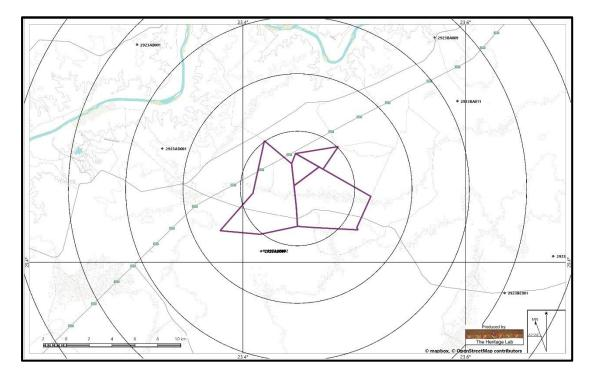


Figure 3. Location of known heritage sites and features in relation to the project area (Circles spaced at 5km: heritage sites = coded green dots)

5.2.2 Field survey

The field survey was done according to generally accepted archaeological practices, and was aimed at locating all possible sites, objects and structures. The area that had to be investigated was identified by the *Milnex CC Environmental Consultants* by means of maps and .kml files indicating the project area. This was loaded onto a Samsung digital device and used in Google Earth during the field survey to access the area.

The site was visited on 29 September 2022. During the site visit, archaeological visibility was much limited in some sections due to the dense vegetation cover – see Fig. 5 below.

During the site visit, the farm manager, Mr M Scheun was interview. He confirmed that there are graves on the project area, and that no sites containing rock engravings occur on the farm.

- I completed a controlled-exclusive surface survey, where 'sufficient information exists on an area
 to make solid and defensible assumptions and judgements about where [heritage resource and]
 sites may and may not be' and 'an inspection of the surface of the ground, wherever this surface
 is visible, is made, with no substantial attempt to clear brush, turf, deadfall, leaves or other material
 that may cover the surface and with no attempt to look beneath the surface beyond the inspection
 of rodent burrows, cut banks and other exposures that are observed by accident' (King 1978).
- Due to the very flat nature of the environment, the focus of the survey was placed on natural pans, stream banks, valleys, hills and rocky outcrops.
 - None of the areas sampled outside of these landforms produced any material of significance and in line with the principles of the controlled-exclusive survey, it is assumed that this would hold true for larger project area as well.

This approach is supported by the application of information contained in a personal database (Heritage Atlas Database). During the 1970s, Prof Revil Mason, formerly of the archaeology department at Wits University, got me interested in predictive modelling in archaeology (e.g. see Mason 1972). Aspects such as proximity to water, cultivatable soil, rock shelters for staying in, outcrops for accessing stone for building purposes, etc. are factored in to generate a picture of the possible human occupation of a region. Over the years I have built up a database of heritage sites in the country that runs into tens of thousands of sites. This has, over the past decade been digitised, ground-truthed and annotated by means of publications and photographs.

5.2.3 Documentation

All sites, objects and structures that are identified are documented according to the general minimum standards accepted by the archaeological profession. Coordinates of individual localities are determined by means of the *Global Positioning System* (GPS) and plotted on a map. This information is added to the description in order to facilitate the identification of each locality. Map datum used: Hartebeeshoek 94 (WGS84).

The track log and identified sites were recorded by means of a Garmin Oregon 550 handheld GPS device. Photographic recording was done by means of a Canon EOS 550D digital camera. Geo-rectifying of the aerial photographs and historic maps was done by means of a professional software package: ExpertGPS.

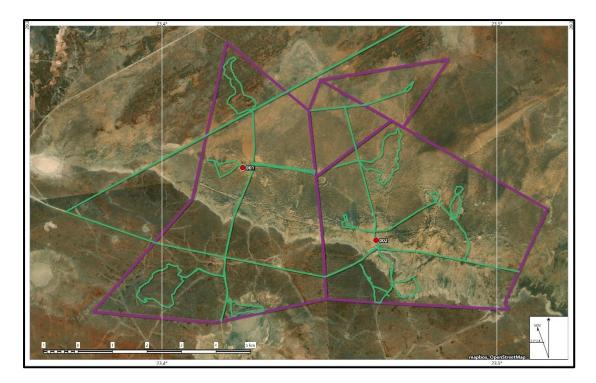


Figure 4. Map indicating the track log of the field survey (Project areas = purple polygons; track log = green lines)

6. DESCRIPTION OF THE AFFECTED ENVIRONMENT

6.1 Natural Environment

The present Orange River between Douglas and Prieska displays a meandering channel morphology, best developed in areas underlain by the Dwyka Group. All the different fluvial terrace deposits are covered by Rooikoppie gravels, which represent mobile, multi-cycle deflation and gravitational deposits and/or elevated (inverted) fluvial deposits and preserved and recycled repeatedly from one successive land surface to the next.

The area forms further part of the old Palaeo River Valley which flowed from north to south and the Vaal River. The geology is made up of Diamictite (polymictic clasts, set in a poorly sorted, fine-grained matrix) with varved shale, mudstone with dropstones and fluvioglacial gravel common in the north, of the Dwyka Group of the Karoo Supergroup.

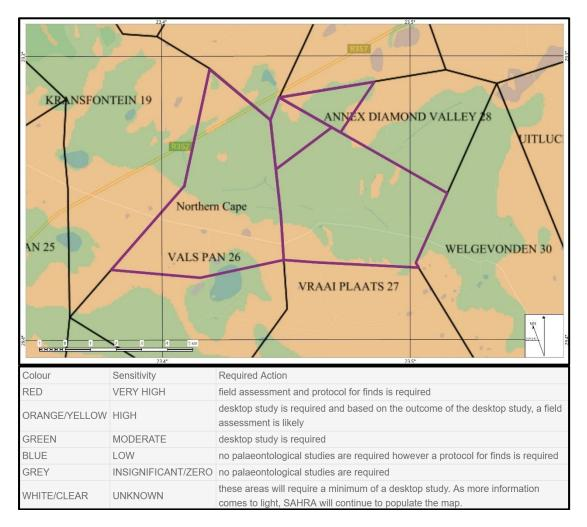
The proposed area falls within Northern Upper Karoo vegetation of the Nama-Karoo Biome, forming part of the larger Upper Karoo Bioregion.

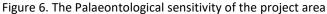
The general ground view of the area consists of calcrete and/or scree surface gravels, with aeolian sand deposits in the more eastern section of the project area.



Figure 5. Views over the project area

The Palaeontological Sensitivity Map (https://sahris.sahra.org.za/map/palaeo) indicate that the project area has a rather complex geological make-up (Fig. 6), with large sections having a high sensitivity for which a desktop assessment is required, or a moderate possibility of fossil remains to be found and therefore a desktop palaeontological assessment is required.





6.2 Cultural Landscape

The aim of this section is to present an overview of the history of the larger region in order to eventually determine the significance of heritage sites identified in the project area, within the context of their historic, aesthetic, scientific and social value, rarity and representivity.

The cultural landscape qualities of the region are made up of a pre-colonial element consisting of Stone Age and a much later colonial (farmer) component, which eventually also gave rise to an industrial (mining) component which manifest in a number of sites spread across the larger landscape.

6.2.1 Stone Age

The Stone Age archaeological footprint in the region include material dating to the Early, Middle and Later Stone Age. In the vicinity of the Orange River, it is mostly surface scatters of ESA and MSA material. This continues away from the river, but now consists mostly of MSA surfaces scatters in smaller numbers and the only places where significant numbers of stone tools are located are alongside natural pans, at outcrops and in sheltered valleys. This observation is also confirmed by Van Ryneveld (2005a, 2005b & 2013).

The Kalahari Group sands (red dunes) which cover large sections of the region, have produced localized occurrence of LSA material. As the wind slowly move the dunes, these sites are exposed, only later to be covered again.

Rock engravings in the region are mostly found on andesite rocks. Sites with engravings on farms in the Herbert district in the vicinity of the study area include Carnarvon and Backhouse and some as yet to be confirmed ones are on the farm Summerhill south of the project area. Sites on farms in the Hopetown district in the vicinity of the project area are De Kalk, Paarde Put, Wit Pan and Disselfontein.

6.2.2 Iron Age

Iron Age occupation did not take place in the region and the most southerly distribution of Iron Age settlement in the northern Cape was limited to north of the Orange River (Humphreys 1976; Huffman 2007). According to Mr Nel, one of the reasons being that cattle do not do well in the region, as the grass lack certain nutrients (phosphates) and without additional supplements, they soon die off.

Legassick (2010) describes the early historical occupation of the region known as Transorangia, with the formations of the various Griqua states and the influence it had on population movements and interactions with different societies such as the Tswana, early white settlers and British colonial administration.

6.2.3 Historic period

The Orange River area between Douglas and Hopetown also lies within the confines of the historical Albania Settlement of Griqualand West that lasted from 1866 to its demise in 1878. This was an effort to establish farmers of English descent in the region to form a "buffer" with the mostly Afrikaans speaking farmers to the east (Kurtz 1988).

With the discovery of the first diamonds in 1866 on the farm De Kalk north-west of the study area, the population composition of the region changed drastically as hundreds of fortune seekers entered the region.

Later on, during the Second South African War (1899-1902) a number of serious engagements between the British Imperial forces and the Republican forces took place in the larger landscape, mostly along the road and railway line towards Kimberley. Battle sites such as Belmont and Graspan are located in the larger region of the study area.

Although diamond mining has been taking place in the larger region, according to the aerial images below, it seems as if it only started on a large scale during the past 15 years.

6.3 Site specific review

Although landscapes with cultural significance are not explicitly described in the NHRA, they are protected under the broad definition of the National Estate (Section 3): Section 3(2)(c) and (d) list "historical settlements and townscapes" and "landscapes and natural features of cultural significance" as part of the National Estate.

The examination of historical maps and aerial photographs help us to reconstruct how the cultural landscape has changed over time as is show how humans have used the land.

As study of the available old maps and aerial photographs (Fig. 7 - 11), indicates that very little development took place in the region. Even diamond mining seems to have taken place on limited scale. The most obvious features are roads and tracks crisscrossing the project area.

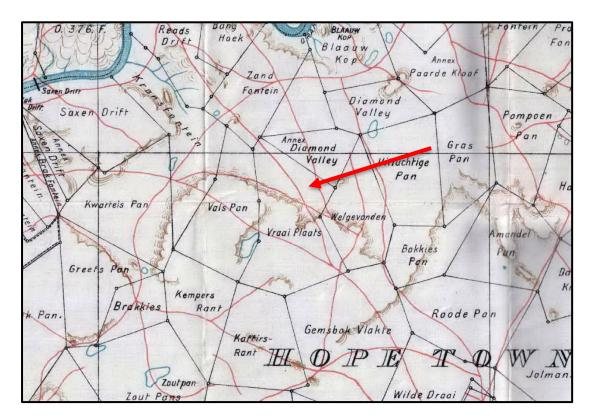


Figure 7. Map Griqualand, dating 1900, showing the project area (Map produced by the Field Intelligence Department)

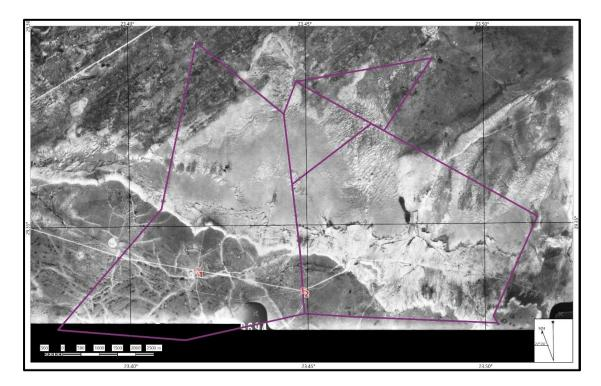


Figure 8. Aerial view of the project area, dating to 1959 (NGI photographs: 432_007_09694; 432_007_09695; 432_007_09696) (red wheel-crosses = calibration points)

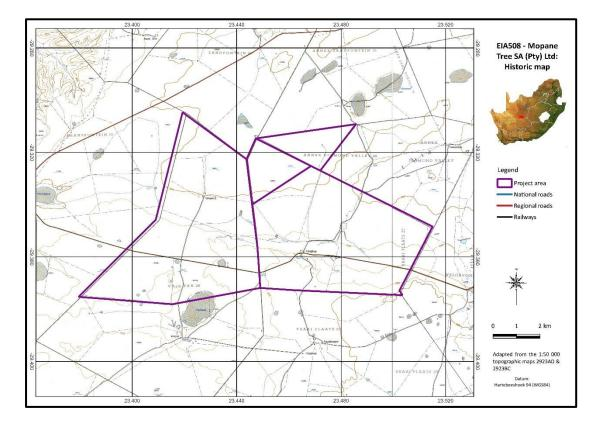


Figure 9. The project area as seen on the 1964 topographic map

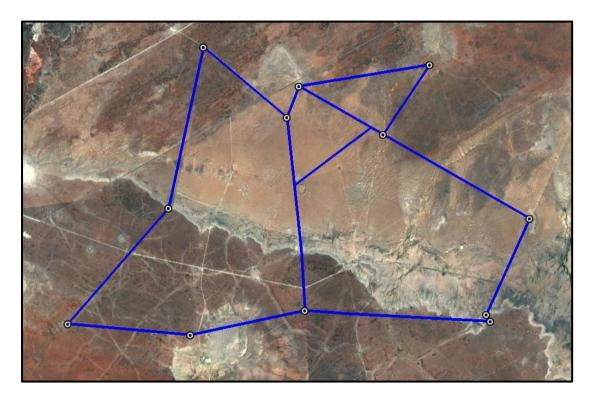


Figure 10. Aerial view of the project area in 2022 (Image: Google Earth)

7. SURVEY RESULTS

During the physical survey, the following sites, features and objects of cultural significance were identified in the project area (Fig. 11).

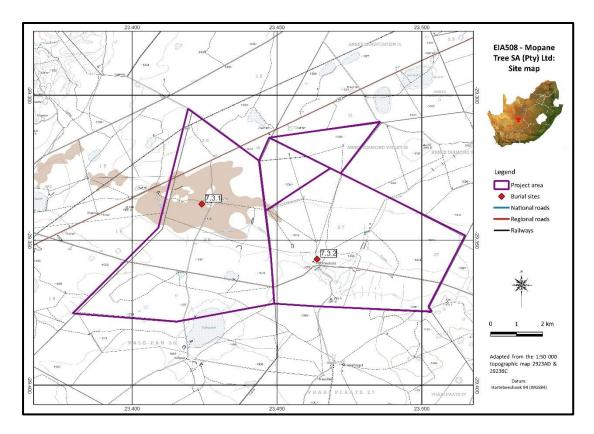


Figure 11. Location of heritage sites in the project area

7.1 Stone Age

NHRA Category	Archaeological resources – Section 35		
7.1.1 Type: Stone Age chance finds. Fa	rm: Vals Pan 26 & Vraai Plaats 27		
Description : Some poorly formed stone tools, classified as side- and end scrapers as well as points, dating to the Middle Stone Age and the Later Stone Age were identified in isolated spots. It represents a density of probably one in 1000m ² . This absence of significant numbers of Stone Age			
	esearchers that surveyed the adjacent farms in the region.		
Significance of site/feature Generally protected 4C: Low significance			
Reasoned opinion : This material is rated to have low significance due to their low numbers as well			
as the fact that it is surface material and is not in its primary position anymore.			
References: Engelbrecht & Fivaz (2018); Morris (2020a, 2020b)			




Figure 12. Type of environment where lithics were identified and some examples

7.2 Iron Age

• No sites, features or objects of cultural significance dating to the Iron Age were identified in the project area.

7.3 Historic period

NHRA Category	Graves, Cemeteries and Burial Grounds - Section 36		
7.3.1. Type: Burial site. Farm: Vals	Pan 26. Coordinates: S 2933759; E 23,42407		
Description: Some very neglected	graves. Due to the nature of the material used to mark the graves		
- rough calcrete bocks, it is diffi	cult to determine a correct number. Two of the graves have		
headstones, but only one of which	i is still legible: Fred. Links, who died in 1962.		
Significance of site/feature Generally protected 4A: High/medium significance.			
Reasoned opinion: Burial sites are viewed as having high emotional and sentimental value.			
However, mitigation is possible if proper procedures have been followed.			
References: -			



Figure 13. Views of the burial site and some graves

NHRA CategoryGraves, Cemeteries and Burial Grounds - Section 367.3.2. Type: Burial site. Farm: Vraai Plaats 27. Coordinates: S 29,35656; E 23,46385

Description: Approximately 12 graves marked only by stone cairns. Some have a headstone of similar material, but no inscriptions were found. Based on the stone of preservation, location and lack of maintenance, these graves are presumed to be quite old.

Significance of site/feature Generally protected 4A: High/medium significance.

Reasoned opinion: Burial sites are viewed as having high emotional and sentimental value. However, mitigation is possible if proper procedures have been followed.

References: -



Figure 14. Views of the burial site and some of the graves

8. IMPACT ASSESSMENT RATINGS AND MITIGATION MEASURES

8.1 Impact assessment

Heritage impacts are categorised as:

- Direct or physical impacts, implying alteration or destruction of heritage features within the project boundaries;
- Indirect impacts, e.g. restriction of access or visual intrusion concerning the broader environment;
- Cumulative impacts that are combinations of the above.

7.1.1 Chance find Stone Age material

Impact assessment: Although this material is found inside the project area, their low significance as well as the fact that the area has already extensively been disturbed as surface occurrences flooding the plain, the impact is viewed to be very low.

housing the plain, the impact is viewed to be very low.			
	Without mitigation	With mitigation	
Extent	Local area (1)	Local area (1)	
Duration	Permanent (5)	Permanent (5)	
Intensity	Low (1)	Low (1)	
Probability	Improbable (2)	Improbably (2)	
Significance	Low (14)	Low (14)	
Status (positive or negative)	Negative	Neutral	
Reversibility	Non-reversible	-	
Irreplaceable loss of resources?	Yes	No	
Can impacts be mitigated No			
Cumulative impact: Loss of limited number of similar features in the larger landscape.			

7.3.1 – 7.3.2 Type: Burial sites				
Impact assessment				
These sites are located inside the project area. Due to their location it might be impacted on by the				
proposed prospecting activities.				
	Without mitigation	With mitigation		
Extent	Site (1)	Site (1)		
Duration	Permanent (5)	Permanent (5)		
Intensity (Magnitude)	Low (4)	Low (1)		
Probability	Highly probable (4)	Improbable (2)		
Significance	Medium (40)	Low (14)		
Status (positive or negative)	Negative	Neutral		
Reversibility	Non-reversible	Non-reversible		
Irreplaceable loss of resources?	Yes	No		
Can impacts be mitigated Yes				
Cumulative impact: Loss of a limited number of similar features in the larger landscape.				

8.2 Mitigation measures

Mitigation: means to anticipate and prevent negative impacts and risks, then to minimise them, rehabilitate or repair impacts to the extent feasible.

• For the current study, the following mitigation measures are proposed.

7.1.1 Type: Chance finds Stone Age material

Mitigation

(5) No further action required: This is applicable only where sites or features have been rated to be of such low significance that it does not warrant further documentation, as it is viewed to be fully documented after inclusion in this report.

7.3.1 – 7.3.2 Type: Burial sites

Mitigation

(1) Avoidance/Preserve: This is viewed to be the primary form of mitigation and applies where any type of development occurs within a formally protected or significant or sensitive heritage context and is likely to have a high negative impact. This measure often includes the change / alteration of development planning and therefore impact zones in order not to impact on resources.

• If it is decided to retain the burial site, it should be fenced off permanently by means of a wire fence or brick wall, with a buffer zone of at least 100m.

Requirements: In the event of an impact occurring on the identified burial site, a permit for mitigation and/or destruction must be obtained from SAHRA/PHRA prior to any work being carried out.

• The appropriate steps to take are indicated in Section 9 of the report, as well as in the **Management Plan: Burial Grounds and Graves, with reference to general heritage sites**, in the Addendum, Section 13.5.

9. MANAGEMENT MEASURES

Heritage sites are fixed features in the environment, occurring within specific spatial confines. Any impact upon them is permanent and non-reversible. Those resources that cannot be avoided and that are directly impacted by the proposed development can be excavated/recorded and a management plan can be developed for future action. Those sites that are not impacted on can be written into the management plan, whence they can be avoided or cared for in the future.

Sources of risk were considered with regards to development activities defined in Section 2(viii) of the NHRA that may be triggered and are summarised in Table 2A and 2B below. These issues formed the basis of the impact assessment described. The potential risks are discussed according to the various phases of the project below.

9.1 Objectives

- Protection of archaeological, historical and any other site or land considered being of cultural value within the project boundary against vandalism, destruction and theft.
- The preservation and appropriate management of new discoveries in accordance with the NHRA, should these be discovered during construction activities.

The following shall apply:

- Known sites should be clearly marked in order that they can be avoided during construction activities.
- The contractors and workers should be notified that archaeological sites might be exposed during the construction activities.
- Should any heritage artefacts be exposed during excavation, work on the area where the artefacts were discovered, shall cease immediately and the Environmental Control Officer shall be notified as soon as possible;
- All discoveries shall be reported immediately to a heritage practitioner so that an investigation and evaluation of the finds can be made. Acting upon advice from these specialists, the Environmental Control Officer will advise the necessary actions to be taken;
- Under no circumstances shall any artefacts be removed, destroyed or interfered with by anyone on the site; and
- Contractors and workers shall be advised of the penalties associated with the unlawful removal of cultural, historical, archaeological or palaeontological artefacts, as set out in the National Heritage Resources Act (Act No. 25 of 1999), Section 51. (1).

9.2 Control

In order to achieve this, the following should be in place:

- A person or entity, e.g. the Environmental Control Officer, should be tasked to take responsibility for the heritage sites and should be held accountable for any damage.
- Known sites should be located and isolated, e.g. by fencing them off. All construction workers should be informed that these are no-go areas, unless accompanied by the individual or persons representing the Environmental Control Officer as identified above.
- In areas where the vegetation is threatening the heritage sites, e.g. growing trees pushing walls over, it should be removed, but only after permission for the methods proposed has been granted by SAHRA. A heritage official should be part of the team executing these measures.

Table 2A: Construction Phase: Environmental Management Programme for the project

Action required	Protection of heritage sites, features and objects					
Potential Impact	The identified risk is damage or changes to resources that are generally protected in					
	terms of Sections 27, 28, 31, 32, 3	4, 35, 36 and 37 of the N⊦	IRA that may occur in the			
	proposed project area.					
Risk if impact is not	Loss or damage to sites, features	or objects of cultural heri	tage significance			
mitigated						
Activity / issue	Mitigation: Action/control	Responsibility	Timeframe			
1. Removal of	See discussion in Section 9.1	Environmental	During construction			
Vegetation	above Control Officer only					
2. Construction of						
required infrastructure,						
e.g. access roads, water						
pipelines						
Monitoring	See discussion in Section 9.2 above					

Table 2B: Operation Phase: Environmental Management Programme for the project

Action required	Protection of heritage sites, features and objects				
Potential Impact	It is unlikely that the negative impacts identified for pre-mitigation will occur if the				
	recommendations are followed.				
Risk if impact is not	Loss or damage to sites, features	or objects of cultural heri	tage significance		
mitigated					
Activity / issue	Mitigation: Action/control Responsibility Timeframe				
1. Removal of	See discussion in Section 9.1	Environmental	During construction		
Vegetation	above Control Officer only				
2. Construction of					
required infrastructure,					
e.g. access roads, water					
pipelines					
Monitoring	See discussion in Section 9.2 above				

10. CONCLUSIONS AND RECOMMENDATIONS

Milnex 189 CC Environmental Consultants was contracted by Mopane Tree SA (Pty) Ltd as the independent environmental consultant to undertake the Scoping and EIA process for the proposed prospecting right combined with a waste licence application for the prospecting of diamonds (Alluvial, General & in Kimberlite) & diamonds near Douglas on Portion 1 of the Farms Vals Pan 26, Portion 2 & 3 of the farm Vraai Plaats 27, Portion 1 of the farm Annex Diamond Valley, Registration Division: Hopetown, Northern Cape Province.

This report describes the methodology used, the limitations encountered, the heritage features that were identified and the recommendations and mitigation measures proposed relevant to this. The HIA consisted of a desktop study (archival sources, database survey, maps and aerial imagery) and a physical

survey that included the interviewing of relevant people. It should be noted that the implementation of the mitigation measures is subject to SAHRA/PHRA's approval.

The cultural landscape qualities of the region are made up of a pre-colonial element consisting of Stone Age and a much later colonial (farmer) component, which eventually also gave rise to an industrial (mining) component which manifest in a number of sites spread across the larger landscape.

Identified sites

During the survey, the following sites, features or objects of cultural significance were identified.

- 7.1.1 Change finds: A very low number of stone tools dating mostly to the Middle Stone Age, but some also dating to the Later Stone Age, have been identified as surface material.
- 7.3.1 7.3.2: Two very old and neglected burial sites were identified.

Impact assessment and proposed mitigation measures

Impact analysis of cultural heritage resources under threat of the proposed prospecting activities is based on the present understanding of the project:

Site	Site type	NHRA	Field rating	Impact rating:		
No.		category		Before/After mitigation		
7.1.1	Archaeological	Section 35	Generally protected 4C: Low significance -	Low (14)		
	resources Requires no further recording before destruction. Low (14)					
Mitiga	Mitigation: (5) No further action required					

Site	Site type	NHRA	Field rating	Impact rating:	
No.		category		Before/After mitigation	
7.3.1	Graves,	Section 36	Generally protected 4A: High/medium	Medium (40)	
-	Cemeteries and		significance.	Low (14)	
7.3.2	Burial Grounds				
Mitigation: (1) Avoidance/Preserve: A minimum buffer of 100m must be established around the burial site for the duration					
of the i	of the mining operations.				

Legal requirements

- The legal requirements related to heritage specifically are specified in Section 3 of this report. For
 this proposed project, the assessment has determined that sites, features or objects of heritage
 significance occur in the project area, therefore various permits, depending on the type of site to
 be impacted on would be required.
- If heritage features are identified during prospecting activities, as stated in the management recommendation, these finds would have to be assessed by a specialist, after which a decision will be made regarding the application for relevant permits.

Reasoned opinion as to whether the proposed activity should be authorised:

• From a heritage point of view, it is recommended that the proposed prospecting activities be allowed to continue on acceptance of the proposed mitigation measures and the conditions proposed below.

Conditions for inclusion in the environmental authorisation:

The Palaeontological Sensitivity Map (https://sahris.sahra.org.za/map/palaeo) indicate that the
project area has a rather complex geological make-up, with large sections having a high sensitivity
for which a desktop assessment is required, or a moderate possibility of fossil remains to be found
and therefore a desktop palaeontological assessment is required.

• Should archaeological sites or graves be exposed during prospecting work, it must immediately be reported to a heritage practitioner so that an investigation and evaluation of the finds can be made.

11. REFERENCES

11.1 Data bases

Chief Surveyor General Environmental Potential Atlas, Department of Environmental Affairs and Tourism. Heritage Atlas Database, Pretoria National Archives of South Africa SAHRA Archaeology and Palaeontology Report Mapping Project (2009) SAHRIS Database

11.2 Literature

Beaumont, P. & Morris, D. 1990. *Guide to the archaeological sites in the Northern Cape*. McGregor Museum. Unpublished Conference Guide. SAAA Conference, Kimberley.

Dreyer, C. 2008. First phase archaeological and cultural heritage assessment of the proposed diamond prospecting development at the farm Kameeldrift 40, Douglas, Northern Cape. Bloemfontein: Unpublished report.

Engelbrecht, J. & Fivaz, H. 2018. *Phase 1 HIA Sewage Gravity Line/Fallout, Hopetown, Northern Cape: The Proposed Upgrade of the Hopetown Sewage Gravity Line/Outfall from Steynville to Existing Oxidation Ponds in Hopetown, Thembelihle Local Municipality, Pixley Ka Seme District Municipality, Northern Cape.* Unpublished Report: Weltevreden Park.

Humphreys, A.J.B. 1976. Note on the southern limits of Iron Age Settlement in the Northern Cape. South African Archaeological Bulletin 31(121/122): 54-57.

King, T.F. 1978. *The Archaeological Survey: Its Methods and Uses*. Interagency Archaeological Services, Department of the Interior, Washington, D.C.

Kurtz, J.M. 1988. *The Albania Settlement of Griqualand West (1866-1878)*. Unpublished MA thesis. Rhodes University.

Legassick, M.C. 2010. The Politics of a South African Frontier. Basel: Basler Afrika Bibliographien.

Milnex CC: EIA508PR – Draft EIR: Application for an Environmental Authorisation for the proposed Prospecting Right combined with a Waste Licence application for the prospecting of Diamonds (Alluvial, General & in Kimberlite) & Diamonds near Douglas on Portion 1 of the farm Vals Pan 26, Portion 2 and Portion 3 of the farm Vraai Plaats 27, Portion 1 of the farm Annex Diamond Valley, Registration Division: Hopetown, Northern Cape Province.

Morris, D. 2007. *Mokala National Park: a first report on heritage resources*. Kimberley: McGregor Museum.

Morris, D. 2020a. *Heritage Impact Assessment for proposed drilling site at Biessie Laagte 96, near Hopetown, Northern Cape*. Kimberley: McGregor Museum.

Morris, D. 2020b. *Heritage Impact Assessment for proposed drilling site at Klipjes Pan, near Hopetown, Northern Cape*. Kimberley: McGregor Museum.

Muncina, L. & Rutherford, M.C. 2006. *The Vegetation Map of South Africa, Lesotho and Swaziland*. Pretoria: SANBI.

Raper, P.E. 2004. South African place names. Johannesburg: Jonathan Ball Publishers.

Rossouw, L. n.d. *Phase 1 Archaeological Impact Assessment of the proposed new Meerkat Hydoelectrical facility on the Orange River between Douglas and Hopetown, NC Province*. Bloemfontein: Unpublished report.

Van Ryneveld, K. 2005a. Cultural Resources Management Impact Assessment: (Portions of) Ettrick 182, Hopetown District, Northern Cape, South Africa. Kimberley: Unpublished report.

Van Ryneveld, K. 2005b. *Cultural Heritage Site Inspection Report for the purpose of a Prospecting Right EMP: (Portion of) De Kalk 37, Herbert District, Northern Cape, South Africa*. Kimberley: Unpublished report.

Van Ryneveld, K. 2013. *Phase 1 archaeological impact assessment: the North Hydroelectrical Power Site, Orange River, Siyancuma Local Municipality, Northern Cape, South Africa*. Beacon Bay: Unpublished report.

Van Schalkwyk, J.A. 2008. *Heritage impact survey report for the development of visitor facilities in the Mokala National Park, Northern Cape Province*. Pretoria: Unpublished report 2008/JvS/083.

Van Schalkwyk, J.A. 2016. Cultural heritage impact assessment for the proposed diamond mining development on the remainder of Portion 1 of the farm Saxendrift 20, Pixley Ka Seme District Municipality, Northern Cape Province. Pretoria: Unpublished report 2016/JvS/013.

Van Schalkwyk, J.A. 2018. Phase 1 Cultural Heritage Impact Assessment: Prospecting right application of diamonds alluvial & diamonds general on the remaining extent of Portion 1 (Spes Bona) of the Farm Klein Kareelaagte 168, remaining extent of the Farm Hereford 202, Portion 1 (Kameelfontein) and remaining extent of the Farm Ettrick 182, Herbert, Northern Cape Province. Pretoria: Unpublished report 2018/JvS/059.

Van Schalkwyk, J.A. 2022. Phase 1 Cultural Heritage Impact Assessment: The proposed prospecting right combined with a waste licence application for the prospecting of diamonds alluvial, diamonds general, diamonds in kimberlite and diamonds near Douglas on Portion 4 of the farm Stratford 154 and Portion 2 of the farm Torquay 157, Registration Division: Herbert, Northern Cape Province. Pretoria: Unpublished report 2022/JvS/042.

11.3 Archival sources, maps and aerial photographs

1: 50 000 Topographic maps Google Earth Aerial Photographs: Chief Surveyor-General http://artefacts.co.za https://csg.esri-southafrica.com https://screening.environment.gov.za/screeningtool https://sahris.sahra.org.za/map/palaeo http://vmus.adu.org.za

12. ADDENDUM

1. Indemnity and terms of use of this report

The findings, results, conclusions and recommendations given in this report are based on the author's best scientific and professional knowledge as well as available information. The report is based on survey and assessment techniques which are limited by time and budgetary constraints relevant to the type and level of investigation undertaken and the author reserve the right to modify aspects of the report including the recommendations if and when new information may become available from ongoing research or further work in this field, or pertaining to this investigation.

Although all possible care is taken to identify all sites of cultural importance during the investigation of study areas, it is always possible that hidden or sub-surface sites could be overlooked during the study. The author of this report will not be held liable for such oversights or for costs incurred as a result of such oversights.

Although the author exercises due care and diligence in rendering services and preparing documents, he accepts no liability and the client, by receiving this document, indemnifies the author against all actions, claims, demands, losses, liabilities, costs, damages and expenses arising from or in connection with services rendered, directly or indirectly by the author and by the use of the information contained in this document.

This report must not be altered or added to without the prior written consent of the author. This also refers to electronic copies of this report which are supplied for the purposes of inclusion as part of other reports, including main reports. Similarly, any recommendations, statements or conclusions drawn from or based on this report must make reference to this report. If these form part of a main report relating to this investigation or report, this report must be included in its entirety as an appendix or separate section to the main report.

2. Assessing the significance of heritage resources and potential impacts

A system for site grading was established by the NHRA and further developed by the South African Heritage Resources Agency (SAHRA 2007) and has been approved by ASAPA for use in southern Africa and was utilised during this assessment.

2.1 Significance of the identified heritage resources

According to the NHRA, Section 2(vi) the **significance** of a heritage sites and artefacts is determined by it aesthetic, architectural, historical, scientific, social, spiritual, linguistic or technical value in relation to the uniqueness, condition of preservation and research potential. It must be kept in mind that the various aspects are not mutually exclusive, and that the evaluation of any site is done with reference to any number of these.

Matrix used for assessing the significance of each identified site/feature

1. SITE EVALUATION				
1.1 Historic value				
Is it important in the community, or pattern of history				
Does it have strong or special association with the life or work of a person,	group or o	rganisation		
of importance in history		-		
Does it have significance relating to the history of slavery				
1.2 Aesthetic value				
It is important in exhibiting particular aesthetic characteristics valued by a	community	or cultural		
group				
1.3 Scientific value				
Does it have potential to yield information that will contribute to an understanding of natural or cultural heritage				
Is it important in demonstrating a high degree of creative or technical achie	vement at a	a particular		
period				
1.4 Social value				
Does it have strong or special association with a particular community or cu	Itural group	o for social,		
cultural or spiritual reasons				
1.5 Rarity				
Does it possess uncommon, rare or endangered aspects of natural or cultur	al heritage			
1.6 Representivity				
Is it important in demonstrating the principal characteristics of a particul	lar class of	natural or		
cultural places or objects				
Importance in demonstrating the principal characteristics of a ran	-	lscapes or		
environments, the attributes of which identify it as being characteristic of its class				
Importance in demonstrating the principal characteristics of human activitie		•		
philosophy, custom, process, land-use, function, design or technique) in the environment of the				
nation, province, region or locality.				
2. Sphere of Significance	High	Medium	Low	
International				
National				
Provincial		-		
Regional				
Local				
Specific community				
3. Field Register Rating				
	National/Grade 1: High significance - No alteration whatsoever without permit from SAHRA			
2. Provincial/Grade 2: High significance - No alteration whatsoever without permit from				
provincial heritage authority.				
3. Local/Grade 3A: High significance - Mitigation as part of development	nt process n	ot advised.		

4.	Local/Grade 3B: High significance - Could be mitigated and (part) retained as heritage register site	
5.	Generally protected 4A: High/medium significance - Should be mitigated before destruction	
6.	Generally protected 4B: Medium significance - Should be recorded before destruction	
7.	Generally protected 4C: Low significance - Requires no further recording before destruction	

2.2 Significance of the anticipated impact on heritage resources

All impacts identified during the HIA stage of the study will be classified in terms of their significance. Issues would be assessed in terms of the following criteria:

Nature of the impact

A description of what causes the effect, what will be affected and how it will be affected.

Extent

The physical **extent**, wherein it is indicated whether:

- 1 The impact will be limited to the site;
- 2 The impact will be limited to the local area;
- 3 The impact will be limited to the region;
- 4 The impact will be national; or
- 5 The impact will be international.

Duration

Here it should be indicated whether the lifespan of the impact will be:

- 1 Of a very short duration (0–1 years);
- 2 Of a short duration (2-5 years);
- 3 Medium-term (5–15 years);
- 4 Long term (where the impact will persist possibly beyond the operational life of the activity); or
- 5 Permanent (where the impact will persist indefinitely).

Magnitude (Intensity)

The magnitude of impact, quantified on a scale from 0-10, where a score is assigned:

- 0 Small and will have no effect;
- 2 Minor and will not result in an impact;
- 4 Low and will cause a slight impact;
- 6 Moderate and will result in processes continuing but in a modified way;
- 8 High, (processes are altered to the extent that they temporarily cease); or
- 10 Very high and results in complete destruction of patterns and permanent cessation of processes.

Probability

This describes the likelihood of the impact actually occurring and is estimated on a scale where:

- 1 Very improbable (probably will not happen);
- 2 Improbable (some possibility, but low likelihood);
- 3 Probable (distinct possibility);
- 4 Highly probable (most likely); or
- 5 Definite (impact will occur regardless of any prevention measures).

Significance

The significance is determined through a synthesis of the characteristics described above (refer to the formula below) and can be assessed as low, medium or high:

- $S = (E+D+M) \times P$; where
- S = Significance weighting

E = Extent

- D = Duration
- M = Magnitude
- P = Probability

Significance of impact				
Points	Significant Weighting	Discussion		
< 30 points	Low	Where this impact would not have a direct influence on the decision to develop in the area.		
31-60 points	Medium	Where the impact could influence the decision to develop in the area unless it is effectively mitigated.		
> 60 points	High	Where the impact must have an influence on the decision process to develop in the area.		

Confidence

This should relate to the level of confidence that the specialist has in establishing the nature and degree of impacts. It relates to the level and reliability of information, the nature and degree of consultation with I&AP's and the dynamic of the broader socio-political context.

- High, where the information is comprehensive and accurate, where there has been a high degree of consultation and the socio-political context is relatively stable.
- Medium, where the information is sufficient but is based mainly on secondary sources, where there has been a limited targeted consultation and socio-political context is fluid.
- Low, where the information is poor, a high degree of contestation is evident and there is a state of socio-political flux.

Status

• The status, which is described as either positive, negative or neutral.

Reversibility

• The degree to which the impact can be reversed.

Mitigation

• The degree to which the impact can be mitigated.

Nature:				
	Without mitigation	With mitigation		
Construction Phase				
Probability				
Duration				
Extent				
Magnitude				
Significance				
Status (positive or negative)				
Operation Phase				
Probability				
Duration				
Extent				
Magnitude				
Significance				
Status (positive or negative)				
Reversibility				
Irreplaceable loss of resources?				
Can impacts be mitigated				

3. Mitigation measures

• Mitigation: means to anticipate and prevent negative impacts and risks, then to minimise them, rehabilitate or repair impacts to the extent feasible.

Impacts can be managed through one or a combination of the following mitigation measures:

- Avoidance
- Investigation (archaeological)
- Rehabilitation
- Interpretation
- Memorialisation
- Enhancement (positive impacts)

For the current study, the following mitigation measures are proposed, to be implemented only if any of the identified sites or features are to be impacted on by the proposed development activities:

- (1) Avoidance/Preserve: This is viewed to be the primary form of mitigation and applies where any type of development occurs within a formally protected or significant or sensitive heritage context and is likely to have a high negative impact. This measure often includes the change / alteration of development planning and therefore impact zones in order not to impact on resources. The site should be retained *in situ* and a buffer zone should be created around it, either temporary (by means of danger tape) or permanently (wire fence or built wall). Depending on the type of site, the buffer zone can vary from
 - o 10 metres for a single grave, or a built structure, to
 - o 50 metres where the boundaries are less obvious, e.g. a Late Iron Age site.
- (2) Archaeological investigation/Relocation of graves: This option can be implemented with additional design and construction inputs. This is appropriate where development occurs in a context of heritage significance and where the impact is such that it can be mitigated. Mitigation is to excavate the site by archaeological techniques, document the site (map and photograph) and analyse the recovered material to acceptable standards. This can only be done by a suitably qualified archaeologist.
 - $\circ~$ This option should be implemented when it is impossible to avoid impacting on an identified site or feature.
 - This also applies for graves older than 60 years that are to be relocated. For graves younger than 60 years a permit from SAHRA is not required. However, all other legal requirements must be adhered to.
 - Impacts can be beneficial e.g. mitigation contribute to knowledge
- (3) Rehabilitation: When features, e.g. buildings or other structures are to be re-used. Rehabilitation is considered in heritage management terms as an intervention typically involving the adding of a new heritage layer to enable a new sustainable use.
 - The heritage resource is degraded or in the process of degradation and would benefit from rehabilitation.
 - Where rehabilitation implies appropriate conservation interventions, i.e. adaptive reuse, repair and maintenance, consolidation and minimal loss of historical fabric.
 - Conservation measures would be to record the buildings/structures as they are (at a particular point in time). The records and recordings would then become the 'artefacts' to be preserved and managed as heritage features or (movable) objects.
 - This approach automatically also leads to the enhancement of the sites or features that are re-used.

- (4) Mitigation is also possible with additional design and construction inputs. Although linked to the previous measure (rehabilitation) a secondary though 'indirect' conservation measure would be to use the existing architectural 'vocabulary' of the structure as guideline for any new designs.
 - The following principle should be considered: heritage informs design.
 - This approach automatically also leads to the enhancement of the sites or features that are re-used.
- (5) No further action required: This is applicable only where sites or features have been rated to be of such low significance that it does not warrant further documentation, as it is viewed to be fully documented after inclusion in this report.
 - Site monitoring during development, by an ECO or the heritage specialist are often added to this recommendation in order to ensure that no undetected heritage/remains are destroyed.

4. Management Plan: Burial Grounds and Graves, with reference to general heritage sites

1. Background

Burial grounds and graves are viewed as having high emotional and sentimental value and accordingly always carry a high cultural heritage significance rating. Best practice principles dictate that they should preferably be preserved *in situ*. It is only when it is unavoidable and the site cannot be retained, that the graves should be exhumed and relocated after all due processes had been successfully implemented.

For retaining the burial sites and graves, the SAHRA Burial Grounds and Graves (BGG) unit requires a detailed Heritage Management Plan (HMP) clearly outlining a grave management plan that provides details of grave management and access protocols. In addition, the HMP should also provide detailed change finds protocol or procedures in the case of the identification human remains.

The primary aim of the Burial Grounds and Graves Management Plan therefore is to assist in the implementation of mitigation measures to reduce potential negative impacts through the modification of the proposed project development design.

2. Legal Implications

South Africa's unique and non-renewable archaeological and palaeontological heritage sites, inclusive of burial grounds and graves, are 'generally' protected in terms various laws and by-laws:

- Nationally: National Heritage Resources Act, No. 25 of 1999;
- Provincially: KwaZulu-Natal Heritage Act, No. 4 of 2008.

In addition, the following also refer specifically to burial grounds and graves:

- Human Tissue Act, No. 65 of 1983;
- Section 46 of the National Health Act, No. 61 of 2003;
- Removal of Graves and Dead Bodies Ordinance (Ordinance No. 7 of 1925)
- By-laws:
 - R363 of 2013: Regulations Relating to the Management of Human Remains
 - Local Authorities Notice 34 of 2017, Cemeteries, Crematoria and Funeral Undertakers By-Laws as per Provincial Gazette of 7 April 2017 No. 2800.

In terms of the National Heritage Resources Act, No. 25 of 1999, graves and burial grounds are divided into the following categories:

- Ancestral graves;
- Royal graves and graves of traditional leaders;
- Graves of victims of conflict;
- Graves of individuals designated by the Minister by notice in the Gazette;
- Historical graves and cemeteries; and
- Other human remains which are not covered in terms of the Human Tissue Act, 1983 (Act No. 65 of 1983);

For KwaZulu-Natal, the KwaZulu-Natal Heritage Act No. 4 of 2008, graves and burial grounds are divided into the following categories:

- Clause 34: Clause 34 seeks to generally protect, against damage or alteration, graves of victims of conflict.
- Clause 35: Clause 35 seeks to generally protect, against damage or alteration, traditional burial places.

• Clause 40: Clause 40 seeks to give special protection to graves of members of the Royal Family listed in the schedule.

In terms of Section 36(3) of the National Heritage Resources Act, no person may, without a permit issued by the relevant heritage resources authority:

- Destroy, damage, alter, exhume or remove from its original position of otherwise disturb the grave of a victim of conflict, or any burial ground or part thereof which contains such graves;
- Destroy, damage, alter, exhume or remove from its original position or otherwise disturb any grave or burial ground older than 60 years which is situated outside a formal cemetery administered by a local authority; or
- Bring onto or use at a burial ground or grave referred to in paragraph (a) or (b) any excavation, or any equipment which assists in the detection or recovery of metals.

Marked graves younger than 60 years do not fall under the protection of the NHRA (Act No. 25 of 1999) with the result that exhumation, relocation and reburial can be conducted by a register undertaker. This will include logistical aspects such as social consultation, purchasing of plots in cemeteries, procurement of coffins, etc.

Marked graves older than 60 years are protected by the NHRA (Act No. 25 of 1999) an as a result an archaeologist must be in attendance to assist with the exhumation and documentation of the graves. Unmarked graves are by default regarded as older than 60 years and therefore also falls under the NHRA (Act No. 25 of 1999, Section 36).

For graves in KwaZulu-Natal permission is required as follows:

- Clause 34: Approval of the Council must first be sought;
- Clause 35: Approval of the Council must first be sought;
- Clause 40: Nothing is stated in the Act.

3. Management Plan

3.1 Definitions

Heritage Site Management: Heritage site management is the control of the elements that make up physical and social environment of a site, its physical condition, land use, human visitors, interpretation, etc. Management may be aimed at preservation or, if necessary, at minimizing damage or destruction or at presentation of the site to the public. A site management plan is designed to retain the significance of the place. It ensures that the preservation, enhancement, presentation and maintenance of the place/site is deliberately and thoughtfully designed to protect the heritage values of the place (from: *SAHRA Site management plans: guidelines for the development of plans for the management of heritage sites or places*).

Mitigation: means to anticipate and prevent negative impacts and risks, then to minimise them, rehabilitate or repair impacts to the extent feasible.

3.2 Heritage management plan (HMP)

3.2.1 Phase 1: Site identification and verification

This part of the process usually take place during the Phase 1 heritage impact assessment and is discussed in Section 7 of the main body of the HIA.

Locality and identification:

• The location of the identified site (e.g. farm name, GPS coordinates) is given;

• Determination of the number of graves and the date range of the burials.

The physical condition of the site is also described in terms of:

- The condition of the burial grounds and graves, e.g. has the headstones been pushed over;
- The approximate number of graves and the date range of the graves;
- Is the site fenced off;
- Is there access to the site, in the case it is fenced off;
- Has the site recently been visited by next of kin or other individuals;
- The status of the vegetation cover on the site.

3.2.2 Phase 2: Determination of the potential impact on the identified sites

Identified impacts on the graves and burial sites are calculated and discussed in Section 8.1 of the main body of the HIA.

The second phase consists of information that should be collected in order to develop the conservation management plan. This includes:

- The needs of the client;
- External needs, i.e. the next of kin;
- Requirements for the maintenance of the cultural significance.

From the above an evaluation is made of the impact of the proposed development project on the status of each of the identified burial grounds and graves.

3.2.3 Phase 3: Mitigation measures

Proposed mitigation measures for each identified burial ground or graves are developed and is discussed in the main body of the HIA (Section 8.2).

The main aim of the mitigation measures, as far as is feasible, is to remove any physical, direct impacts on the burial grounds and graves.

- A minimum buffer of 20m must be established around known burial grounds and graves for the duration of the mining/construction phase. This is relevant where the burial site has been static for a considerable period of time and has already been fenced off;
- In cases the burial site is still in use and might expand in the future and is not fenced off, a minimum buffer of 100m should be implemented;
- In the case where blasting takes place during mining activities, the buffers should increase correspondingly to 200m;
- The buffers must be clearly demarcated, and signage placed during the construction/mining period;
- Access to the graves should be allowed to the descendants. However, they should adhere to the managing authorities' conditions regarding permissions, appointments, health, environment and safety.
- The areas with graves should be kept clean and the grass short so that visitors may enter it without any concerns.
 - However, this might create problems as in many cases not all graves are well-marked, carrying the possibility that they might inadvertently be damaged and therefore contractors/land-owners might not be will to accept this responsibility. The descendants should therefore be held responsible for the maintenance of the site.

- Sites that are located close to access/haul roads might need additional mitigation. All personnel and especially drivers of heavy haul vehicles should be informed where these sites are, and they should keep to the speed limits (usually 30km/h on mining sites);
- Any change in the development layout, future development plans, condition of the grave sites and individual graves should immediately be reported to the heritage inspector/SAHRA for guidance;
- Relevant strategies should be put in place for the managing of the burial grounds and graves after the closure of the mine or the completion of the project. It needs to be stated that the land-owner or developer always will be responsible for the preservation of the site. Therefore, measures should be put in place to ensure that the site is handled appropriately after closure, which, in essence would entail the continuation measures already put in place;

3.3 Management strategy

A general approach to this is set out in Section 9 of the main body of the HIA report and is equally applicable to general heritage sites and feature as well as to burial grounds and graves.

A strategy for the implementation of the conservation plan is developed:

- A heritage practitioner should be appointed to develop a heritage induction program and conduct training for the ECO, as well as team leaders, in the identification of heritage resources and artefacts;
- Known sites must be demarcated and fenced off and signage placed during the construction/mining period;
- This management strategy should be applicable to the construction, operation as well as the post operation phases of the development/mining activities.
- Relevant strategies should be put in place for the managing of the burial grounds and graves after the closure of the mine or the completion of the project. It needs to be stated that the land-owner or developer always will be responsible for the preservation of the site. Therefore, measures should be put in place to ensure that the site is handled appropriately after closure, which, in essence would entail the continuation measures already put in place;
- The managing authority should be able to regularly inspect the sites in order to ensure that construction and other such activities do not damage the graves;
 - SAHRA and the relevant PHRA are the competent authorities responsible for the regulation of the HMP in terms of the national legislative framework. The NHRA states:
 - 36(1) Where it is not the responsibility of any other authority, SAHRA must conserve and generally care for burial grounds and graves protected in terms of this section, and it may make the necessary arrangement for their conservation as they see fit.

4. Relocation of graves

Once it has been decided to relocate particular graves, the following steps should be taken:

- Notices of the intention to relocate the graves need to be put up at the burial site for a period of 60 days. This should contain information where communities and family members can contact the developer/archaeologist/public-relations officer/undertaker. All information pertaining to the identification of the graves needs to be documented for the application of a SAHRA permit. The notices need to be in at least 3 languages, English, and two other languages. This is a requirement by law.
- Notices of the intention needs to be placed in at least two local newspapers and have the same information as the above point. This is a requirement by law.
- Local radio stations can also be used to try contact family members. This is not required by law, but is helpful in trying to contact family members.
- During this time (60 days) a suitable cemetery need to be identified close to the development area or otherwise one specified by the family of the deceased.

- An open day for family members should be arranged after the period of 60 days so that they can gather to discuss the way forward, and to sort out any problems. The developer needs to take the families requirements into account. This is a requirement by law.
- Once the 60 days has passed and all the information from the family members have been received, a permit can be requested from SAHRA. This is a requirement by law.
- Once the permit has been received, the graves may be exhumed and relocated.
- All headstones must be relocated with the graves as well as any items found in the grave.

Information needed for the SAHRA permit application:

- The permit application needs to be done by an archaeologist.
- A map of the area where the graves have been located.
- A survey report of the area prepared by an archaeologist.
- All the information on the families that have identified graves.
- If graves have not been identified and there are no headstones to indicate the grave, these are then unknown graves and should be handled as if they are older than 60 years. This information also needs to be given to SAHRA.
- A letter from the landowner giving permission to the developer to exhume and relocate the graves.
- A letter from the new cemetery confirming that the graves will be reburied there.
- Details of the farm name and number, magisterial district and GPS coordinates of the gravesite.

5. Defining next of kin

An extensive Burial Grounds and Graves Consultation process must be implemented in accordance with NHRA Regulations to identify bona fide next of kin and reach agreement regarding relocation of graves.

Anthropologically speaking three type of kin are distinguished: patrilineal (called *agnates*), maternal (*uterine* kin) and kin by marriage (*affines*). All three categories have their important part to play in social life.

In terminologies used in the west the close-knit group of family members is clearly marked off from other kin - family terms, such as 'father', 'mother', 'brother' and 'sister' are never used for aunts, uncles and cousins.

In many non-western societies this is not the case and the family is merged with the wider group of kin and the family terms are applied much more widely. Next of kin for the Southern Bantu-language speakers is based on a classificatory system where a man uses a term to refer to three significant relatives – his father, his father's brother and his mother's brother.

For example, a man (A) may call his father's brother (i.e. uncle) also a father. All of that latter person's children will then also be called his (A) brothers and sisters, prohibiting him from marrying any of them (however, *vide* preferred marriages). In Anthropology this system is referred to as the Iroquois system (with reference to the North American Indian tribe where it was first described). When a man calls his father's brother 'father' a suffix is usually added to indicate whether he is an elder or junior brother (e.g. (*ra*)*mogolo* = elder brother; (*ra*)*ngwane* = junior brother; also (*ra*)*kgadi* = younger sister; (*ma*)*lome* = mother's brother)(SePedi terminology is used).

Consultants having to relocate graves might find it confusing if they do not have insight into this complex system of kinship, where, for example a single individual can have more than one father or mother.

5. Chance find procedures

A general approach to this is set out in Section 9 of the main body of the HIA report and is equally applicable to general heritage sites and features as to burial grounds and graves.

- A heritage practitioner should be appointed to develop a heritage induction program and conduct training for the ECO, as well as team leaders, in the identification of heritage resources and artefacts;
- An appropriately qualified heritage consultant should be identified to be called upon if any possible heritage resources or artefacts are identified;
- Should an archaeological site or cultural material be discovered during construction (or operation), the area should be demarcated, and construction activities be halted;
- The qualified archaeologist will then need to come out to the site and evaluate the extent and importance of the heritage resources and make the necessary recommendations for mitigating the find and impact on the heritage resource;
- The contractor therefore should have some sort of contingency plan so that operations could move elsewhere temporarily while the material and data are recovered;
- Should the heritage consultant conclude that the find is a heritage resource protected in terms of the NHRA (1999) Sections 34, 35, 37 and NHRA (1999) Regulations (Regulation 38, 39, 40), he or she should notify SAHRA and/or the relevant PHRA;
- Based on the comments received from SAHRA and/or the PHRA, the heritage consultant would present the relevant terms of reference to the client for implementation;
- Construction/Operational activities can commence as soon as the site has been cleared and signed off by the archaeologist.

6. Curriculum vitae

Johan Abraham van Schalkwyk

Personal particulars

Date of birth:	14 April 1952
Identity number:	520414 5099 08 4
Marital status:	Married; one daughter
Nationality:	South African

Current address: home

62 Coetzer Ave, Monument Park, Pretoria, 0181 Mobile: 076 790 6777; E-mail: jvschalkwyk@mweb.co.za

Qualifications

1995 DLitt et Phil (Anthropology), University of South Africa
1985 MA (Anthropology), University of Pretoria
1981 BA (Hons), Anthropology, University of Pretoria
1979 Post Graduate Diploma in Museology, University of Pretoria
1978 BA (Hons), Archaeology, University of Pretoria
1976 BA, University of Pretoria

Non-academic qualifications

12th HSRC-School in Research Methodology - July 1990 Dept. of Education and Training Management Course - June 1992 Social Assessment Professional Development Course - 1994 Integrated Environmental Management Course, UCT - 1994

Professional experience

Private Practice

2017 - current: Professional Heritage Consultant

National Museum of Cultural History

- 1992 2017: Senior researcher: Head of Department of Research. Manage an average of seven researchers in this department and supervise them in their research projects. Did various projects relating to Anthropology and Archaeology in Limpopo Province, Mpumalanga, North West Province and Gauteng. Headed the Museum's Section for Heritage Impact Assessments.
- 1978 1991: Curator of the Anthropological Department of the Museum. Carried out extensive fieldwork in both anthropology and archaeology

Department of Archaeology, University of Pretoria

1976 - 1977: Assistant researcher responsible for excavations at various sites in Limpopo Province and Mpumalanga.

Awards and grants

- 1. Hanisch Book Prize for the best final year Archaeology student, University of Pretoria 1976.
- 2. Special merit award, National Cultural History Museum 1986.
- 3. Special merit award, National Cultural History Museum 1991.

4. Grant by the Department of Arts, Culture, Science and Technology, to visit the various African countries to study museums, sites and cultural programmes - 1993.

5. Grant by the USA National Parks Service, to visit the United States of America to study museums, sites, tourism development, cultural programmes and impact assessment programmes - 1998.

6. Grant by the USA embassy, Pretoria, under the Bi-national Commission Exchange Support Fund, to visit cultural institutions in the USA and to attend a conference in Charleston - 2000.

7. Grant by the National Research Foundation to develop a model for community-based tourism - 2001.

8. Grant by the National Research Foundation to develop a model for community-based tourism - 2013. In association with RARI, Wits University.

Publications

Published more than 70 papers, mostly in scientifically accredited journals, but also as chapters in books.

Conference Contributions

Regularly presented papers at conferences, locally as well as internationally, on various research topics, ranging in scope from archaeology, anthropological, historical, cultural historical and tourism development.

Heritage Impact Assessments

Since 1992, I have done more than 2000 Phase 1 and Phase 2 impact assessments (archaeological, anthropological, historical and social) for various government departments and developers. Projects include environmental management frameworks, roads, pipeline-, and power line developments, dams, mining, water purification works, historical landscapes, refuse dumps and urban developments.

Latest publications

Van Schalkwyk, J.A. 2020. A cognitive approach to ordering of the world: some case studies from the Sotho- and Tswana-speaking people of South Africa. In Whitley, D.S., Loubser, J.H.N. & Whitelaw, G. (eds.) *Cognitive Archaeology. Mind, Ethnography, and the Past in South African and Beyond*. London: Routledge. Pp. 184-200.

Namono, C. & Van Schalkwyk, J.A. 2020. Appropriating colonial dress in the rock art of the Makgabeng plateau, South Africa. In Wingfield, C., Giblin, J. & King, R. (eds) *The pasts and presence of art in South Africa: Technologies, Ontologies and Agents*. University of Cambridge: McDonald Institute for Archaeological Research. Pp. 51-62.