# **HERITAGE IMPACT ASSESSMENT**

(REQUIRED UNDER SECTION 38(8) OF THE NHRA (No. 25 OF 1999)

# FOR THE PROPOSED HENDRINA NORTH WIND ENERGY FACILITY, MPUMALANGA PROVINCE.

# Type of development:

Renewable Energy (Wind)

#### Client:

Cabanga Environmental

# Developer:

Hendrina North Wind Energy Facility (RF) Pty Ltd



Report Author:

Mr. J. van der Walt <u>Project Reference:</u> Project number 2238

Report date:

April 2022

Revised May 2022

# **Beyond Heritage**

Private Bag X 1049

Suite 34 Modimolle

0510

Tel: 082 373 8491 Fax: 086 691 6461

E-Mail: jaco@heritageconsultants.co.za

# APPROVAL PAGE

1

Project Name	Hendrina North Wind Energy Facility
Report Title	Heritage Impact Assessment for the Hendrina North Wind Energy Facility
Authority Reference Number	14/12/16/3/3/2/2130 SAHRIS Case ID 18013
Report Status	Final Report
Applicant Name	Hendrina North Wind Energy Facility (RF) Pty Ltd

Responsibility	Name	Qualifications and Certifications	Date
Fieldwork and reporting	Jaco van der Walt - Archaeologist	MA Archaeology ASAPA #159 APHP #114	April 2022
Fieldwork	Ruan van der Merwe - Archaeologist	BA Hons Archaeology	August 2021 and May 2022
Palaeontological Assessment	Prof Marion Bamford	PhD Paleo Botany	March 2022

# **DOCUMENT PROGRESS**

# **Distribution List**

Date	Report Reference Number	Document Distribution	Number of Copies
8 April 2022	2238	Cabanga Environmental	Electronic Copy
25 May 2022	2238	Cabanga Environmental	Electronic Copy
		I	

## **Amendments on Document**

Date	Report Reference Number	Description of Amendment
23 May 2022	2238	Technical revisions

#### INDEMNITY AND CONDITIONS RELATING TO THIS REPORT

The findings, results, observations, conclusions and recommendations given in this report are based on the author's best scientific and professional knowledge as well as available information. The report is based on survey and assessment techniques which are limited by time and budgetary constraints relevant to the type and level of investigation undertaken. Beyond Heritage reserves the right to modify aspects of the report including the recommendations if and when new information becomes available from ongoing research or further work in this field or pertaining to this investigation.

Although Beyond Heritage exercises due care and diligence in rendering services and preparing documents Beyond Heritage accepts no liability, and the client, by receiving this document, indemnifies Beyond Heritage against all actions, claims, demands, losses, liabilities, costs, damages and expenses arising from or in connection with services rendered, directly or indirectly by Beyond Heritage and by the use of the information contained in this document.

This report must not be altered or added to without the prior written consent of the author. This also refers to electronic copies of this report which are supplied for the purposes of inclusion as part of other reports, including main reports. Similarly, any recommendations, statements or conclusions drawn from or based on this report must make reference to this report. If these form part of a main report relating to this investigation or report, this report must be included in its entirety as an appendix or separate section to the main report.

#### **COPYRIGHT**

Copyright on all documents, drawings and records, whether manually or electronically produced, which form part of the submission and any subsequent report or project document, shall vest in Beyond Heritage.

The client, on acceptance of any submission by Beyond Heritage and on condition that the client pays to Beyond Heritage the full price for the work as agreed, shall be entitled to use for its own benefit:

- The results of the project;
- The technology described in any report; and
- Recommendations delivered to the client.

Should the applicant wish to utilise any part of, or the entire report, for a project other than the subject project, permission must be obtained from Beyond Heritage to do so. This will ensure validation of the suitability and relevance of this report on an alternative project.



## **REPORT OUTLINE**

Appendix 6 of the GNR 326 EIA Regulations published on 7 April 2017 provides the requirements for specialist reports undertaken as part of the environmental authorisation process. In line with this, Table 1 provides an overview of Appendix 6 together with information on how these requirements have been met.

4

**Table 1. Specialist Report Requirements.** 

Requirement from Appendix 6 of GN 326 EIA Regulation 2017	Chapter
(a) Details of -	Section a
(i) the specialist who prepared the report; and	
(ii) the expertise of that specialist to compile a specialist report including a	
curriculum vitae	
(b) Declaration that the specialist is independent in a form as may be specified by the	Declaration of
competent authority	Independence
(c) Indication of the scope of, and the purpose for which, the report was prepared	Section 1
(cA)an indication of the quality and age of base data used for the specialist report	Section 3.4
(cB) a description of existing impacts on the site, cumulative impacts of the proposed	Section 9
development and levels of acceptable change;	
(d) Duration, Date and season of the site investigation and the relevance of the season	Section 3.4
to the outcome of the assessment	
(e) Description of the methodology adopted in preparing the report or carrying out the	Section 3
specialised process inclusive of equipment and modelling used	
(f) details of an assessment of the specific identified sensitivity of the site related to	Section 8 and 9
the proposed activity or activities and its associated structures and infrastructure,	
inclusive of site plan identifying site alternatives;	
(g) Identification of any areas to be avoided, including buffers	Section 8 and 9
(h) Map superimposing the activity including the associated structures and	Section 8
infrastructure on the environmental sensitivities of the site including areas to be	
avoided, including buffers	
(I) Description of any assumptions made and any uncertainties or gaps in knowledge	Section 3.7
(j) a description of the findings and potential implications of such findings on the impact	Section 1.3
of the proposed activity including identified alternatives on the environment or	
activities;	0 : 10 1 110 5
(k) Mitigation measures for inclusion in the EMPr	Section 10.1 and 10.5
(I) Conditions for inclusion in the environmental authorisation	Section 10. 1 and 10.5
(m) Monitoring requirements for inclusion in the EMPr or environmental authorisation	Section 10. 4.
(n) Reasoned opinion -	Section 10.2
(i) as to whether the proposed activity, activities or portions thereof should be	
authorised;	
(iA) regarding the acceptability of the proposed activity or activities; and	
(ii) if the opinion is that the proposed activity, activities or portions thereof	
should be authorised, any avoidance, management and mitigation measures	
that should be included in the EMPr, and where applicable, the closure plan	On attack 5
(o) Description of any consultation process that was undertaken during the course of	Section 5
preparing the specialist report	Defente FIA non '
(p) A summary and copies of any comments received during any consultation process	Refer to EIA report
and where applicable all responses thereto; and	No other inferred to "
(q) Any other information requested by the competent authority	No other information is
	requested at this time



#### **Executive Summary**

Cabanga Environmental was appointed by Hendrina North Wind Energy Facility (RF) Pty Ltd to undertake an Environmental Impact Assessment (EIA) process for the proposed Hendrina North Wind Energy Facility on various Portions of the Farms Dunbar 189 IS, Weltevreden 193 IS, Uitgezocht 194 IS and Hartebeestkuil 185 IS. The Project is within the Steve Tshwete Local Municipality (Nkangala District Municipality) approximately 11 kilometres west of Hendrina, Mpumalanga. Beyond Heritage was appointed to conduct a Heritage Impact Assessment (HIA) for the project and the study area was assessed on desktop level and by a non-intrusive pedestrian field survey. Key findings of the assessment include:

- The Project area is characterised by extensive cultivated fields and is considered to be of low archaeological potential;
- This was confirmed during the field survey and no archaeological sites of significance were noted and finds were limited to ruins and graves;
- This assessment recorded the range of heritage resources expected in the Project area however more sites could be recorded during the pre-construction walkthrough;
- According to the SAHRA Paleontological sensitivity map the study area is of very high
  paleontological significance (Figure 8.9) and an independent study was conducted for this aspect.
  Bamford (2022) concluded that it is extremely unlikely that any fossils would be preserved in the
  loose soils and sands of the Quaternary. There is a very small chance that fossils may occur in
  the shales and siltstones of the early Permian Vryheid Formation, but only more than 5m below
  the surface, therefore, a Fossil Chance Find Protocol should be added to the Environmental
  Management Programme (EMPr).

The impact on heritage resources can be mitigated to an acceptable level provided that the recommendations in this report are adhered to, based on the South African Heritage Resource Authority (SAHRA) 's approval.

### **Recommendations:**

- o Implementation of the ENERTRAG Chance Find Procedure for the project (Appendix A);
- Avoidance of burial sites (Waypoint 088, 093, 094 and 098) with a 50 m buffer and access for family members:
- Based on the potential risks associated with BESS Option 2 it is recommended that this option is avoided:
- If impacted on the ruins at 097 must be documented and a destruction permit applied for from the PHRA;
- An access protocol must be developed for the project to ensure access to grave for family members;
- Preconstruction heritage walk down of the final layout.



## **Declaration of Independence**

Specialist Name	Jaco van der Walt	
Declaration of Independence  Signature	I declare, as a specialist appointed in terms of the National Environmental Management Act (Act No 107 of 1998) and the associated 2014 Environmental Impact Assessment (EIA) Regulations (as amended), that I:  I act as an independent specialist in this application;  I will perform the work relating to the application in an objective manner, even if this results in views and findings that are not favourable to the applicant;  I declare that there are no circumstances that may compromise my objectivity in performing such work;  I have expertise in conducting the specialist report relevant to this application, including knowledge of the Act, Regulations and any guidelines that have relevance to the proposed activity;  I will comply with the Act, Regulations and all other applicable legislation;  I have no, and will not engage in, conflicting interests in the undertaking of the activity;  I undertake to disclose to the applicant and the competent authority all material information in my possession that reasonably has or may have the potential of influencing - any decision to be taken with respect to the application by the competent authority; and - the objectivity of any report, plan or document to be prepared by myself for submission to the competent authority;  All the particulars furnished by me in this form are true and correct; and  I realise that a false declaration is an offence in terms of regulation 48 and is punishable in terms of section 49 A of the Act.	
Date	08/04/2022	

6

### a) Expertise of the specialist

Jaco van der Walt has been practising as a Cultural Resource Management (CRM) archaeologist for 15 years. He obtained an MA degree in Archaeology from the University of the Witwatersrand focussing on the Iron Age in 2012 and is a PhD candidate at the University of Johannesburg focussing on Stone Age Archaeology with specific interest in the Middle Stone Age (MSA) and Later Stone Age (LSA). Jaco is an accredited member of the Association of South African Professional Archaeologists (ASAPA) (#159) and have conducted more than 500 impact assessments in Limpopo, Mpumalanga, North West, Free State, Gauteng, Kwa Zulu Natal (KZN) as well as he Northern and Eastern Cape Provinces in South Africa.

Jaco has worked on various international projects in Zimbabwe, Botswana, Mozambique, Lesotho, Democratic Republic of the Congo (DRC) Zambia, Guinea, Afghanistan and Tanzania. Through this, he has a sound understanding of the International Finance Corporations (IFC) Performance Standard requirements, with specific reference to Performance Standard 8 – Cultural Heritage.



TABLE	OF CONTENTS	
REPO	RT OUTLINE	
EXEC	UTIVE SUMMARY	5
DECL	ARATION OF INDEPENDENCE	6
A)	EXPERTISE OF THE SPECIALIST	6
ABBR	EVIATIONS	1
GLOS	SARY	1
1 IN	TRODUCTION AND TERMS OF REFERENCE:	12
1.1	TERMS OF REFERENCE	12
1.2	Project Description	13
1.3	ALTERNATIVES	13
2 LI	EGISLATIVE REQUIREMENTS	17
3 M	ETHODOLOGY	18
3.1	LITERATURE REVIEW	18
3.2	GENEALOGICAL SOCIETY AND GOOGLE EARTH MONUMENTS	18
3.3	PUBLIC CONSULTATION AND STAKEHOLDER ENGAGEMENT:	18
3.4	SITE INVESTIGATION	19
3.5	SITE SIGNIFICANCE AND FIELD RATING	2
3.6	IMPACT ASSESSMENT METHODOLOGY	23
3.7	LIMITATIONS AND CONSTRAINTS OF THE STUDY	24
4 D	ESCRIPTION OF SOCIO-ECONOMIC ENVIRONMENT	24
5 R	ESULTS OF PUBLIC CONSULTATION AND STAKEHOLDER ENGAGEMENT:	24
6 LI	TERATURE / BACKGROUND STUDY:	25
6.1	LITERATURE REVIEW (SAHRIS)	2
6.2	ARCHAEOLOGICAL BACKGROUND	25
7 D	ESCRIPTION OF THE PHYSICAL ENVIRONMENT	27
8 FI	NDINGS OF THE SURVEY	28
8.1	HERITAGE RESOURCES	28
8.2	CULTURAL LANDSCAPE	34
8.3	PALEONTOLOGICAL HERITAGE	3!
9 P	OTENTIAL IMPACT	3
10	CONCLUSION AND RECOMMENDATIONS	4:



10.1	RECOMMENDATIONS FOR CONDITION OF AUTHORISATION	41
10.2.	REASONED OPINION	42
10.3.	POTENTIAL RISK	42
10.4.	MONITORING REQUIREMENTS	43
10.5.	MANAGEMENT MEASURES FOR INCLUSION IN THE EMPR	45
11. RE	FERENCES	48
APPENDIX	A ENERTRAG CHANCE FIND PROCEDURE	49
1 INTR	ODUCTION	51
2 OBJE	CTIVES	51
3 RESP	ONSIBILITIES	51
3.1	Developer	51
3.2	Contractor	51
4 TRAII	NING	51
5 PROC	EDURE	52
	ARCHAEOLOGICAL HERITAGE AND PALAEONTOLOGICAL DISCOVERIES DURING WORKS	
6 MON	ITORING	53
LIST OF FIG	GURES	
FIGURE 1 1	REGIONAL SETTING OF THE PROJECT (1: 250 000 TOPOGRAPHICAL MAP)	1/
	LOCAL SETTING OF THE PROJECT (1: 50 000 TOPOGRAPHICAL MAP)	
	AERIAL IMAGE OF THE STUDY AREA.	
	TRACKLOG OF THE SURVEY PATH IN GREEN.	
	HARVESTED MAIZE CROPS.	
	Areas used for grazing.	
	SITE DISTRIBUTION IN RELATION TO THE PROPOSED LAYOUT.	
	SITE CONDITIONS AT CEMETERY WAYPOINT 088.	
	RANGE OF GRAVE DRESSINGS AT WAYPOINT 088	
	DEMOLISHED REMAINS OF STRUCTURES AT WAYPOINT 091.	
	GENERAL SITE CONDITIONS SHOWING THE EPHEMERAL REMAINS OF THE STRUCTURES AT WAYPOINT 091	
	GRAVE DRESSINGS AT WAYPOINT 093.	
	SINGLE GRAVE AT WAYPOINT 094.	
FIGURE 8.8.	BRICK STRUCTURES AT WAYPOINT 97.	32
FIGURE 8.9.	CEMETERY RECORDED AT WAYPOINT 98.	32
FIGURE 8.10	). Foundations at Waypoint 104	33





FIGURE 8.11. FOUNDATIONS AT WAYPOINT 104.	33
FIGURE 8.12. BRICK AND CEMENT FOUNDATIONS AT WAYPOINT 105.	33
FIGURE 8.13.1965 TOPOGRAPHIC MAP SHOWING THE STRUCTURES AT WAYPOINTS 097 WERE PRESENT PRIOR TO 1965	34
Figure $8.14.1965$ Topographic map showing the structures and graves at Waypoints $089-094$ were present prior t	īΟ
1965	35
FIGURE 8.15. PALEONTOLOGICAL SENSITIVITY OF THE APPROXIMATE STUDY AREA (YELLOW POLYGON) AS INDICATED ON THE SAHRA	
PALAEONTOLOGICAL SENSITIVITY MAP.	36
Figure $9.1.$ Direct impact to demolished ruins ( $89$ to $92$ and $105$ ) and to burial sites ( $93,94$ and $98$ ) by Option $2$ BESS	38
FIGURE 9.2. DIRECT IMPACT TO RUINS AT WAYPOINT 097 BY BESS OPTION 1	39
FIGURE 9.3. NO DIRECT IMPACT IS EXPECTED ON THE BURIAL SITE WAYPOINT 088.	39



LIST OF TABLES	
Table 1. Specialist Report Requirements.	4
Table 2: Project Description	13
Table 3: Infrastructure and project activities	13
Table 4: Site Investigation Details	19
TABLE 5: HERITAGE SIGNIFICANCE AND FIELD RATINGS	22
Table 6. Studies conducted in the greater area	25
Table 7. Sites recorded in the study area.	29
Table 8. Areas not covered during field work and potential heritage sensitivity	34
TABLE 9. IMPACT ASSESSMENT OF PROJECT ON HERITAGE RESOURCES	40
TABLE 10. MONITORING REQUIREMENTS FOR THE PROJECT	43
Table 11. Heritage Management Plan for EMPr implementation	45

## **ABBREVIATIONS**

ASAPA: Association of South African Professional Archaeologists		
BGG Burial Ground and Graves		
CFPs: Chance Find Procedures		
CMP: Conservation Management Plan		
CRR: Comments and Response Report		
CRM: Cultural Resource Management		
DFFE: Department of Fisheries, Forestry and Environment,		
EA: Environmental Authorisation		
EAP: Environmental Assessment Practitioner		
ECO: Environmental Control Officer		
EIA: Environmental Impact Assessment*		
EIA: Early Iron Age*		
EAP: Environmental Assessment Practitioner		
EO: Environmental Officer		
EPC: Engineering Procurement and Construction		
EMPr: Environmental Management Programme		
ESA: Early Stone Age		
ESIA: Environmental and Social Impact Assessment		
GIS Geographical Information System		
GPS: Global Positioning System		
GRP Grave Relocation Plan		
HIA: Heritage Impact Assessment		
LIA: Late Iron Age		
LSA: Late Stone Age		
MEC: Member of the Executive Council		
MIA: Middle Iron Age		
MPRDA: Mineral and Petroleum Resources Development Act, 2002 (Act No. 28		
of 2002)		
MSA: Middle Stone Age		
NEMA National Environmental Management Act, 1998 (Act No. 107 of 1998)		
NHRA National Heritage Resources Act, 1999 (Act No. 25 of 1999)		
NID Notification of Intent to Develop		
NoK Next-of-Kin		
PRHA: Provincial Heritage Resource Agency		
SADC: Southern African Development Community		
SAHRA: South African Heritage Resources Agency		

<sup>\*</sup>Although EIA refers to both Environmental Impact Assessment and the Early Iron Age both are internationally accepted abbreviations and must be read and interpreted in the context it is used.

11

# **GLOSSARY**

Archaeological site (remains of human activity over 100 years old)

Early Stone Age (~ 2.6 million to 250 000 years ago)

Middle Stone Age (~ 250 000 to 40-25 000 years ago)

Later Stone Age (~ 40-25 000, to recently, 100 years ago)

The Iron Age (~ AD 400 to 1840)

Historic (~ AD 1840 to 1950)

Historic building (over 60 years old)



#### 1 Introduction and Terms of Reference:

Beyond Heritage was appointed to conduct a Heritage Impact Assessment (HIA) for the proposed construction of the Hendrina North Wind Energy Facility, within the Steve Tshwete Local Municipality (Nkangala District Municipality). The site is approximately 11 kilometres west of Hendrina, Mpumalanga (Figure 1.1 to 1.3). The report forms part of the Environmental Impact Assessment (EIA) and Environmental Management Programme (EMPr) for the development.

The aim of the study is to survey the proposed development footprint to identify cultural heritage sites, document, and assess their importance within local, provincial, and national context. It serves to assess the impact of the proposed project on non-renewable heritage resources, and to submit appropriate recommendations with regard to the responsible cultural resources management measures that might be required to assist the developer in managing the discovered heritage resources in a responsible manner. It is also conducted to protect, preserve, and develop such resources within the framework provided by the National Heritage Resources Act of 1999 (Act No 25 of 1999) (NHRA). The report outlines the approach and methodology utilized before and during the survey, which includes Phase 1, review of relevant literature; Phase 2, the physical surveying of the area on foot and by vehicle; Phase 3, reporting the outcome of the study.

During the survey, graves and ruins were recorded. General site conditions and features on sites were recorded by means of photographs, GPS locations and site descriptions. Possible impacts were identified and mitigation measures are proposed in this report. SAHRA as a commenting authority under section 38(8) of the NHRA require all environmental documents, compiled in support of an Environmental Authorisation application as defined by NEMA EIA Regulations section 40 (1) and (2), to be submitted to SAHRA for commenting. Upon submission to SAHRA the project will be automatically given a case number as reference. As such the EIA report and its appendices must be submitted to the case as well as the EMPr, once it's completed by the Environmental Assessment Practitioner (EAP).

#### 1.1 Terms of Reference

#### Field study

Conduct a field study to: (a) locate, identify, record, photograph and describe sites of archaeological, historical or cultural interest; b) record GPS points of sites/areas identified as significant areas; c) determine the levels of significance of the various types of heritage resources affected by the proposed development.

### Reporting

Report on the identification of anticipated and cumulative impacts the operational units of the proposed project activity may have on the identified heritage resources for all 3 phases of the project; i.e., construction, operation and decommissioning phases. Consider alternatives, should any significant sites be impacted adversely by the proposed project. Ensure that all studies and results comply with the relevant legislation, SAHRA minimum standards and the code of ethics and guidelines of ASAPA.

To assist the developer in managing the discovered heritage resources in a responsible manner, and to protect, preserve, and develop them within the framework provided by the National Heritage Resources Act of 1999 (Act No 25 of 1999).



# 1.2 Project Description

Project components and the location of the proposed Hendrina North Wind Energy Farm (WEF) are outlined under Table 2 and 3.

13

**Table 2: Project Description** 

Farm and Magisterial District	<ul> <li>Hartebeestkuil 185 IS (Portions 2, 3 and 4);</li> <li>Uitgezocht 194 IS (Portion 4);</li> <li>Dunbar 189 IS (Part of Portion 0 (RE), Part of Portion 1, Part of Portion 3, Portion 4, Part of Portion 5 and Part of Portion 6); and</li> <li>Weltevreden 193 IS (Part of Portion 14, Part of Portion 15, Part of Portion 16 and Part of Portion 17).</li> </ul>
	The Project is within the Steve Tshwete Local Municipality
	(Nkangala District Municipality).
Central co-ordinate of the development	26° 9'50.59"S 29°33'34.77"E
Topographic Map Number	2629 BA

Table 3: Infrastructure and project activities

Type of development	Renewable Energy (Wind) Facility					
Size of development	The extent of the development is 3600 ha with a buildable area of 200					
	ha					
Project Components	The Project will have up to 27 turbines and be up to 200MW. Turbines will have a rotor diameter of up to 200m with a hub height of up to 200m. The turbines will be connected via underground cables to the onsite substation and Battery Energy Storage System (BESS). Additional associated infrastructure will include: <ul> <li>Construction camps and temporary laydown areas;</li> <li>Operations and maintenance (O&amp;M) Buildings (including offices, workshop, and stores);</li> <li>Batching plant; and</li> <li>Internal roads and cables.</li> </ul>					

# 1.3 Alternatives

Two alternative substation sites were provided for assessment and the extent of the area assessed allows for siting of the development to minimize impacts to heritage resources.



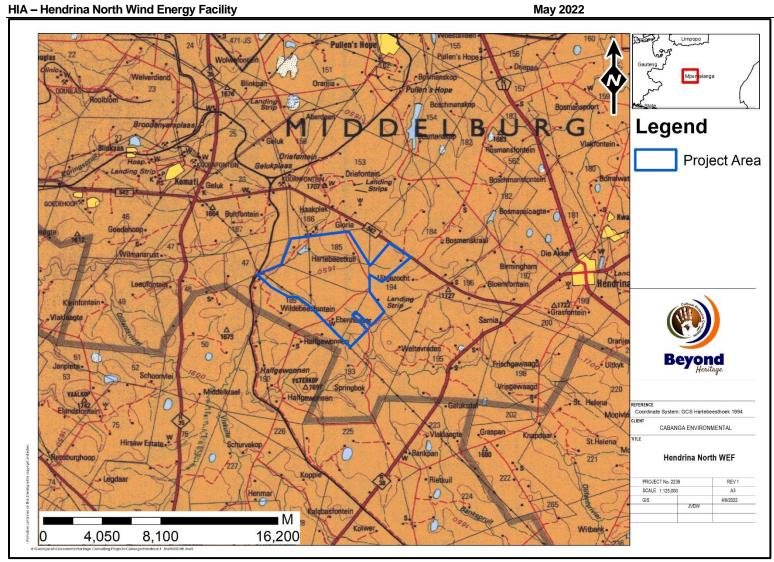


Figure 1.1. Regional setting of the Project (1: 250 000 topographical map).



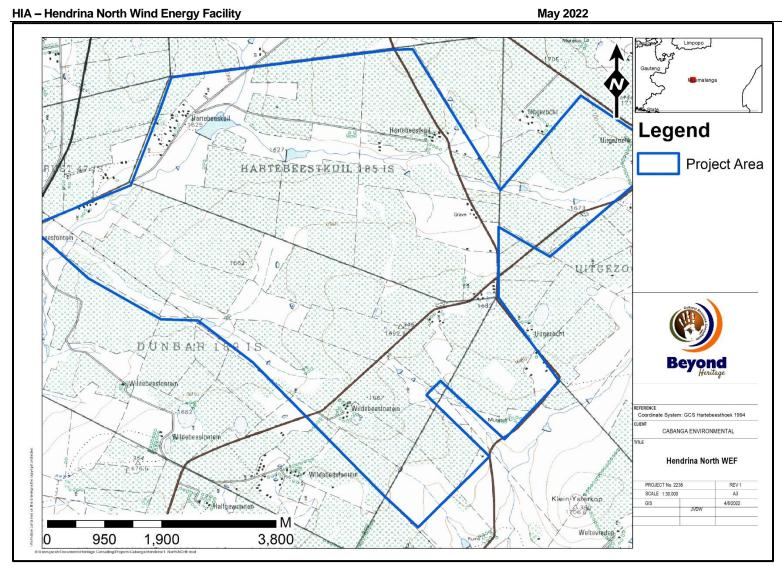


Figure 1.2. Local setting of the Project (1: 50 000 topographical map).



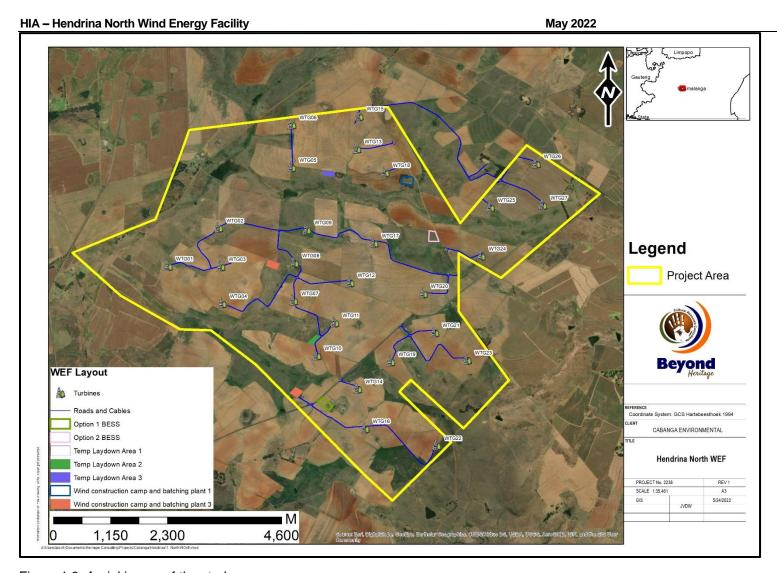


Figure 1.3. Aerial image of the study area.



### 2 Legislative Requirements

The HIA, as a specialist sub-section of the EIA, is required under the following legislation:

- National Heritage Resources Act (NHRA), Act No. 25 of 1999)
- National Environmental Management Act (NEMA), Act No. 107 of 1998 Section 23(2)(b)

A Phase 1 HIA is a pre-requisite for development in South Africa as prescribed by SAHRA and stipulated by legislation. The overall purpose of heritage specialist input is to:

- Identify any heritage resources, which may be affected;
- Assess the nature and degree of significance of such resources;
- Establish heritage informants/constraints to guide the development process through establishing thresholds of impact significance;
- Assess the negative and positive impact of the development on these resources; and
- Make recommendations for the appropriate heritage management (or avoidance) of these impacts.

The HIA should be submitted, as part of the impact assessment report or EMPr, to the PHRA if established in the province or to SAHRA. SAHRA will ultimately be responsible for the evaluation of Phase 1 HIA reports upon which review comments will be issued. 'Best practice' requires Phase 1 HIA reports and additional development information, as per the impact assessment report and/or EMPr, to be submitted in duplicate to SAHRA after completion of the study. SAHRA accepts Phase 1 HIA reports authored by professional archaeologists, accredited with ASAPA or with a proven ability to do archaeological work.

Minimum accreditation requirements include an Honours degree in archaeology or related discipline and 3 years postuniversity CRM experience (field supervisor level). Minimum standards for reports, site documentation and descriptions are set by ASAPA in collaboration with SAHRA. ASAPA is based in South Africa, representing professional archaeology in the SADC region. ASAPA is primarily involved in the overseeing of ethical practice and standards regarding the archaeological profession. Membership is based on proposal and secondment by other professional members.

Phase 1 HIA's are primarily concerned with the location and identification of heritage sites situated within a proposed development area. Identified sites should be assessed according to their significance. Relevant conservation or Phase 2 mitigation recommendations should be made. Recommendations are subject to evaluation by SAHRA.

Conservation or Phase 2 mitigation recommendations, as approved by SAHRA, are to be used as guidelines in the developer's decision-making process.

Phase 2 archaeological projects are primarily based on salvage/mitigation excavations preceding development destruction or impact on a site. Phase 2 excavations can only be conducted with a permit, issued by SAHRA to the appointed archaeologist. Permit conditions are prescribed by SAHRA and includes (as minimum requirements) reporting back strategies to SAHRA and deposition of excavated material at an accredited repository.

In the event of a site conservation option being preferred by the developer, a site management plan, prepared by a professional archaeologist and approved by SAHRA, will suffice as minimum requirement.

After mitigation of a site, a destruction permit must be applied for with SAHRA by the applicant before development may proceed.



#### HIA - Hendrina North Wind Energy Facility

May 2022

Human remains older than 60 years are protected by the National Heritage Resources Act, with reference to Section 36. Graves older than 60 years, but younger than 100 years fall under Section 36 of Act 25 of 1999 (National Heritage Resources Act), as well as the Human Tissues Act (Act 65 of 1983) and are the jurisdiction of SAHRA. The procedure for Consultation Regarding Burial Grounds and Graves (Section 36[5]) of Act 25 of 1999) is applicable to graves older than 60 years that are situated outside a formal cemetery administrated by a local authority. Graves in this age category, located inside a formal cemetery administrated by a local authority, require the same authorisation as set out for graves younger than 60 years, in addition to SAHRA authorisation. If the grave is not situated inside a formal cemetery, but is to be relocated to one, permission from the local authority is required and all regulations, laws and by-laws, set by the cemetery authority, must be adhered to.

Human remains that are less than 60 years old are protected under Section 2(1) of the Removal of Graves and Dead Bodies Ordinance (Ordinance No. 7 of 1925), as well as the Human Tissues Act (Act 65 of 1983) and are the jurisdiction of the National Department of Health and the relevant Provincial Department of Health and must be submitted for final approval to the office of the relevant Provincial Premier. This function is usually delegated to the Provincial MEC for Local Government and Planning; or in some cases, the MEC for Housing and Welfare. Authorisation for exhumation and reinternment must also be obtained from the relevant local or regional council where the grave is situated, as well as the relevant local or regional council to where the grave is being relocated. All local and regional provisions, laws and by-laws must also be adhered to. To handle and transport human remains, the institution conducting the relocation should be authorised under Section 24 of Act 65 of 1983 (Human Tissues Act).

#### 3 METHODOLOGY

#### 3.1 Literature Review

A brief survey of available literature was conducted to extract data and information on the area in question to provide general heritage context into which the development would be set. This literature search included published material, unpublished commercial reports and online material, including reports sourced from the South African Heritage Resources Information System (SAHRIS).

#### 3.2 Genealogical Society and Google Earth Monuments

Google Earth and 1:50 000 maps of the area were utilised to identify possible places where sites of heritage significance might be located; these locations were marked and visited during the fieldwork phase. The database of the Genealogical Society was consulted to collect data on any known graves in the area.

#### 3.3 Public Consultation and Stakeholder Engagement:

Stakeholder engagement is a key component of any Environmental Impact Assessment (EIA) process, it involves stakeholders interested in, or affected by the proposed development. Stakeholders are provided with an opportunity to raise issues of concern (for the purposes of this report only heritage related issues will be included). The aim of the public consultation process undertaken by the EAP was to capture and address any issues raised by community members and other stakeholders.



# 3.4 Site Investigation

The aim of the site visit was to:

- a) survey the proposed project area to understand the heritage character of the area and to record, photograph and describe sites of archaeological, historical or cultural interest;
- b) record GPS points of sites/areas identified as significant areas;
- c) determine the levels of significance of the various types of heritage resources recorded in the project area.

**Table 4: Site Investigation Details** 

	Site Investigation
Date	The week of 23 August 2021
Season	Summer – Heritage visibility was low in some areas due to cultivated fields with harvested crops. The layout was also slightly changed after the survey due to environmental constraints resulting in some areas not being physically surveyed. These areas are mostly of low heritage potential located in cultivated areas. The Project area was sufficiently covered to understand the heritage character of the area (Figure 3.1).





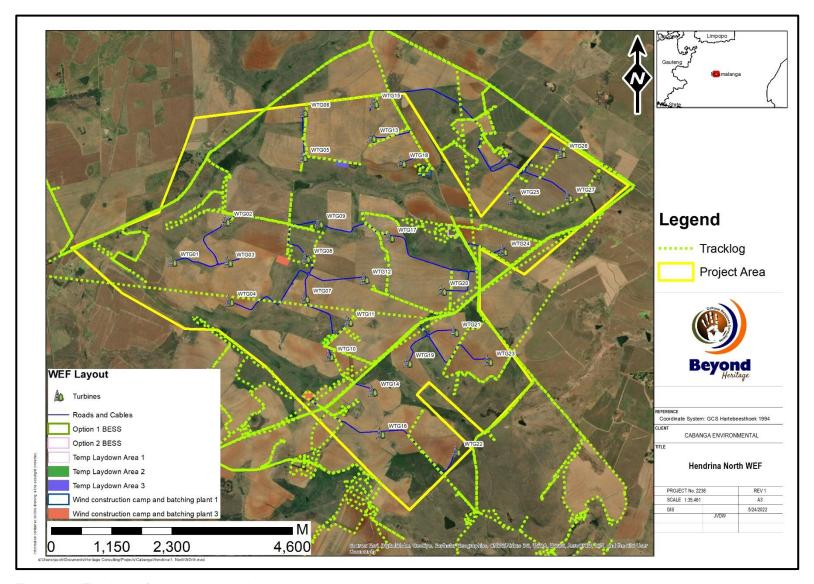


Figure 3.1. Tracklog of the survey path in green.



#### 3.5 Site Significance and Field Rating

Section 3 of the NHRA distinguishes nine criteria for places and objects to qualify as 'part of the national estate' if they have cultural significance or other special value. These criteria are:

- Its importance in/to the community, or pattern of South Africa's history;
- Its possession of uncommon, rare or endangered aspects of South Africa's natural or cultural heritage;
- Its potential to yield information that will contribute to an understanding of South Africa's natural or cultural heritage;
- Its importance in demonstrating the principal characteristics of a particular class of South Africa's natural or cultural places or objects;
- Its importance in exhibiting particular aesthetic characteristics valued by a community or cultural group;
- Its importance in demonstrating a high degree of creative or technical achievement at a particular period;
- Its strong or special association with a particular community or cultural group for social, cultural or spiritual reasons;
- Its strong or special association with the life or work of a person, group or organisation of importance in the history of South Africa;
- Sites of significance relating to the history of slavery in South Africa.

The presence and distribution of heritage resources define a 'heritage landscape'. In this landscape, every site is relevant. In addition, because heritage resources are non-renewable, heritage surveys need to investigate an entire project area, or a representative sample, depending on the nature of the project. In the case of the proposed project the local extent of its impact necessitates a representative sample and only the footprint of the areas demarcated for development were surveyed. In all initial investigations, however, the specialists are responsible only for the identification of resources visible on the surface. This section describes the evaluation criteria used for determining the significance of archaeological and heritage sites. The following criteria were used to establish site significance with cognisance of Section 3 of the NHRA:

- The unique nature of a site;
- The integrity of the archaeological/cultural heritage deposits;
- The wider historic, archaeological and geographic context of the site;
- The location of the site in relation to other similar sites or features;
- The depth of the archaeological deposit (when it can be determined/is known);
- The preservation condition of the sites; and
- Potential to answer present research questions.

In addition to this criteria field ratings prescribed by SAHRA (2007), and acknowledged by ASAPA for the SADC region, were used for the purpose of this report. The recommendations for each site should be read in conjunction with section 10 of this report.

Table 5: Heritage significance and field ratings

FIELD RATING	GRADE	SIGNIFICANCE	RECOMMENDED
			MITIGATION
National Significance (NS)	Grade 1	-	Conservation; national site
			nomination
Provincial Significance (PS)	Grade 2	-	Conservation; provincial site
			nomination
Local Significance (LS)	Grade 3A	High significance	Conservation; mitigation not
			advised
Local Significance (LS)	Grade 3B	High significance	Mitigation (part of site should
			be retained)
Generally Protected A (GP.	-	High/medium	Mitigation before destruction
A)		significance	
Generally Protected B (GP.	-	Medium significance	Recording before destruction
B)			
Generally Protected C (GP.C)	-	Low significance	Destruction

# 3.6 Impact Assessment Methodology

The following impact assessment rating was provided by the client and was used in this assessment.

	Weight	Description																			
	1		Unlikely: Impact Could occur in extreme events. Less than 15% chance of the impact ever																		
	2	occurring. Possible: pos 16% and 30%								due t	o desi	gn or	histor	іс ехр	erienc	e. Be	tween				
Probability	3	Probable The lifespan. 31%	ere is	a dis	stinct	possil	bility o	of the	impac		irring a	at leas	st onc	e duri	ng the	proje	ct				
	4	Highly Proba	ble: T	he ir	npac	t is ex	pecte	d to o	ccur.	Betwe	en 61	% an	d 85 %	6 char	nce of	the in	npact				
	5	Definite: There are sound scientific reasons to expect that the impact will occur and cannot be prevented.																			
	1	Short term: L	ess t	han 1	1 yea	r															
	2	Short to med	ium t	erm:	2 - 3	years															
Duration	3	Medium term - 3 to 10 years																			
	4	Long term: 1	1-20	years	3																
	5	Permanent: i	n exc	ess	of 20	years															
	1	Isolated: Lim	ited fo	ootpr	int wi	thin th	ne site	will t	e affe	cted (	less th	nan 5	0% of	the si	te)						
	2	Site Specific:	The	Entir	e Site	e will b	oe affe	ected													
Scale / Extent	3	Local: Will af	Local: Will affect the site and surrounding areas																		
	4	Regional: Will affect the entire region / catchment / province																			
	5	National: Wil	l affe	ct the	cour	ntry, a	nd po	ssibly	beyo	nd the	borde	ers of	the c	ountry							
	1	Slight: Little effect, negligible disturbance / benefit																			
	2	Slight to Moderate: Effects are observable but natural process continue without significant alteration																			
Magnitude/ Severity	3	Moderate: The effects of the impact change ecosystem processes / social dynamics and results in these processes being permanently altered, but functioning.																			
(Negative)	4	Moderate - High: The effects of the impact permanently alter natural / social processes to the point where function is limited																			
	5	High: The aspect is affected to such an extent that its functioning is compromised and this effect is irreversible																			
	1	Not sensitive (No irreplace						t sens	sitive t	o cha	nge o	r of pa	articul	ar sigr	nifican	ce to	people	Э			
	2	Somewhat so	ensiti	ve: T	he af	fected	l aspe	ct is o	of not	of sigr	nifican	t valu	e but	is sen	sitive	to cha	inge				
Sensitivity of the Aspect	3	Sensitive: Th	e affe	ected	l aspe	ect is	of mo	derate	value	e and	is sligl	ntly re	silien	t to ch	ange						
tile Aspect	4	Very Sensitiv	e: Th	e aff	ected	aspe	ct is o	of sign	ifican	t value	and	only s	lightly	resili	ent to	chanç	ge				
	5	Irreplaceable irreplaceable							icant	value	and ex	xtrem	ely se	nsitive	to ch	ange.	Direc	t :t			
	4 to 19	Insignificant		5	20	25	30	35	40	45	50	55	60	65	70	75	80	85	90	95	100
φ.	20 to	Low	poo	4	16	20	24	28	32	36	40	44	48	52	56	60	64	68	72	76	80
ouer	39		Likelihood	3	12	15	18	21	24	27	30	33	36	39	42	45	48	51	54	57	60
Consequence	40 to 59	Moderate	=	2	8	10 5	12 6	14 7	16 8	18 9	20 10	22 11	24 12	26 13	28 14	30 15	32 16	34 17	36 18	38 19	40 20
Co	60 to	High			4	5	6	7	8	9	10	11	12	13	14	15	16	17	18	19	20
	79 80 to	Significant											seque								
	100																				

#### 3.7 Limitations and Constraints of the study

The authors acknowledge that the brief literature review is not exhaustive on the literature of the area. Due to the nature of heritage resources and pedestrian surveys, the possibility exists that some features or artefacts may not have been discovered/recorded and the possible occurrence of graves and other cultural material cannot be excluded. This limitation is successfully mitigated with the implementation of a chance find procedure, pre-construction walkdown and monitoring of the study area by the ECO. This report only deals with the footprint area of the proposed development and consisted of non-intrusive surface surveys. This study did not assess the impact on medicinal plants and intangible heritage as it is assumed that these components will be highlighted through the public consultation process if relevant. It is possible that new information could come to light in future, which might change the results of this Impact Assessment.

## 4 Description of Socio-Economic Environment

According to Census 2011, Steve Tshwete Local Municipality has a total population of 217 073 people, of whom 73,6% are black African, and 21,8% are white. The other population groups make up the remaining 4,6%. Of those aged 20 years and older, 3,4% have completed primary school, 30,8% have some secondary education, 35% have completed matric, and 14,4% have some form of higher education, while 7,4% of have no form of schooling.

## 5 Results of Public Consultation and Stakeholder Engagement:

#### 5.1.1 Stakeholder Identification

Adjacent landowners and the public at large were informed of the proposed activity as part of the EIA process by the EAP. Site notices and advertisements notifying interested and affected parties were placed at strategic points and in local newspapers as part of the process. No heritage concerns have been raised thus far.

# 6 Literature / Background Study:

## 6.1 Literature Review (SAHRIS)

The area under investigation was not previously covered by heritage surveys and few HIA's was conducted in the immediate area. Studies conducted in the general area that were consulted is listed in Table 6.

Table 6. Studies conducted in the greater area.

Author	Year	Project	Findings
Huffman, T.N.	1995	Archaeological Survey of Forzando Coal	Homesteads and
		Holdings	Cemeteries
Van Schalkwyk, J	1997	A Survey of Cultural Resources in The	Cemeteries and a farm
		Proposed Kleinfontein Mining Area,	house as well as Stone Age
		Mpumalanga Province	scatters
Van Schalkwyk, J.	2002	A Survey of Cultural Resources for the	Farmsteads and cemeteries
		Koornfontein Mining Development,	
		Middelburg District, Mpumalanga	
		Province	
Van Schalkwyk, J.	2003	Goedehoop Mine, Mpumalanga:	No Sites
		Archaeological and Cultural Historical	
		Survey and Impact Assessment	
Van Vollenhoven,	2013	A Report on A Cultural Heritage Impact	No Sites
A.C.		Assessment for A Proposed Mining Right	
		Amendment Application at The	
		Halfgewonnen Colliery, Between Bethal	
		And Hendrina, Mpumalanga Province	
Van der Walt, J.	2019	Heritage Impact Assessment For The	Stone cairn, a farmstead
		Proposed Dunbar Opencast Coal Mine	and a structure
		Mpumalanga Province	

# 6.1.1 Google Earth and The Genealogical Society of South Africa (Graves and burial sites)

Google Earth and 1:50 000 maps of the area were utilised to identify possible places where archaeological and historical sites might be located. The database of the Genealogical Society of South Africa indicated no known grave sites within the study area.

# 6.2 Archaeological Background

# 6.2.1 Stone Age

The Stone Age is divided in Early; Middle and Late Stone Age and refers to the earliest people of South Africa who mainly relied on stone for their tools.

Very few Early Stone Age (ESA) sites are on record for Mpumalanga and no sites dating to this period are expected for the study area. An example in Mpumalanga is Maleoskop on the farm Rietkloof where ESA tools have been found. This is one of only a handful of such sites in Mpumalanga.

The Middle Stone Age (MSA) has not been extensively studied in Mpumalanga but evidence of this period has been excavated at Bushman Rock Shelter, a well-known site on the farm Klipfonteinhoek in the Ohrigstad district. This cave was excavated twice in the 1960's by Louw and later by Eloff. The MSA layers show that the cave was repeatedly visited over a long period. Lower layers have been dated to over 40 000

BP (Before Present) while the top layers date to approximately 27 000 BP (Esterhuizen & Smith in Delius, 2007; Bergh, 1998). Some isolated finds were recorded close to Witbank as well by Huffman (1999) on the farm Rietfontein.

The Later phases of the Stone Age began at around 20 000 years BP. This period was marked by numerous technological innovations and social transformations within these early hunter-gatherer societies. These people may be regarded as the first modern inhabitants of Mpumalanga, known as the San or Bushmen. They were a nomadic people who lived together in small family groups and relied on hunting and gathering of food for survival. Evidence of their existence is to be found in numerous rock shelters throughout the Eastern Mpumalanga where some of their rock paintings are still visible. A number of these shelters have been documented throughout the Province (Bornman, 1995; Schoonraad in Barnard, 1975; Delius, 2007). These include areas such as Witbank, Ermelo, Barberton, Nelspruit, White River, Lydenburg and Ohrigstad.

Three late Stone Age sites are on record in the greater area. The sites are Welgelegen Skuiling close to Ermelo, Chrissiesmeer (also known for rock art) and lastly Groenvlei close to Carolina, this area is also known for rock art (Bergh 1999).

#### 6.2.2 Iron Age

The Iron Age as a whole represents the spread of Bantu speaking people and includes both the pre-Historic and Historic periods. It can be divided into three distinct periods:

- The Early Iron Age: Most of the first millennium AD.
- The Middle Iron Age: 10th to 13th centuries AD
- The Late Iron Age: 14th century to colonial period.

The Iron Age is characterised by the ability of these early people to manipulate and work Iron ore into implements that assisted them in creating a favourable environment to make a better living. No Early Iron Age sites are on record in the greater region. Around 220 Late Iron Age stone walled sites are on record to the east of the study area (Bergh 1999) and is also associated with numerous pre-difaqane and difaqane wars that took place during the last quarter of the 18th century and during the first three decades of the 19th century. The sites are located close to Bethal. The study area was most probably inhabited by the Phuting group (Berg 1999). Around the study area the Phuting moved south due to the Ndebele migration (Difaqane). These wars led to the displacement of large numbers of Tswana clans on the Highveld where Mzilikazi's Ndebele caused chaos and havoc.

Late Iron Age settlements are characterised by extensive dry stonewalls and dates back to the 17th century. Late Iron Age communities who contributed to this stone walled architecture were the Sotho, Pedi, Ndebele and Swazi. The stone building tradition that these indigenous groups established many decades before the first colonial settlers arrived, may have influenced the colonial farmers to utilize these same resources as building material for the first farmsteads which arose on the Eastern Highveld (Pistorius 2006).

# 6.2.3 Historical Background

Sites dating to the historic period occur sporadically in the study area. These are mostly farming related, although some mining sites also occur. The farming related sites are usually farmsteads and farm cemeteries, either belonging to the landowners or their labourers. Mining related sites are for example the old Albion Colliery, dating to the 1940's.

# 6.2.4 The Anglo-Boer War (1899-1902)

The Anglo-Boer War, which took place between 1899 and 1902 in South Africa, was one of the most turbulent times in South Africa's history. Even before the outbreak of war in October 1899 British politicians, including Sir Alfred Milner and Mr. Chamberlain, had declared that should Britain's differences with the Z.A.R. result in violence, it would mean the end of republican independence. This decision was not immediately publicized, and therefore republican leader based their assessment of British intentions on the more moderate public utterances of British leaders. Consequently, in March 1900, they asked Lord Salisbury to agree to peace based on the status quo ante bellum. Salisbury's reply was, however, a clear statement of British war aims (Du Preez 1977).

During the Anglo-Boer War, several battles took place in the region. The one closest to the study area took place on the farm Wilmansrust, some distance to the east, in June 1901. During this clash, more than 50 British troops were killed.

# 7 Description of the Physical Environment

The landscape consists of slightly to moderately undulating plains with some low hills and pan depressions. The vegetation is short dense grassland dominated by the usual highveld grass composition, including species from the genera *Aristida*, *Digitaria*, *Eragrostis*, *Themeda* and *Tristachya*, with small, scattered rocky outcrops of wiry, sour grasses and some woody species such as *Senegalia caffra*, *Celtis africana*, *Diospyros lycioides* subsp *lycioides*, *Parinari capensis*, *Protea caffra*, *P. welwitschii* and *Englerophytum magalismontanum* (Mucina & Rutherford, 2006). Large sections of the area consist of ploughed fields that have been extensively cultivated for several years and other areas are used for grazing (Figure 7.1 to 7.2).



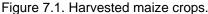




Figure 7.2. Areas used for grazing.

# 8 Findings of the Survey

# 8.1 Heritage Resources

Heritage finds were limited to burial sites and the demolished remains of residential dwellings (Figure 8.1). The recorded observations were given waypoint numbers recorded in the field. General site conditions, site distribution and selected features are illustrated in Figure 8.2 - 8.14. Recorded observations are briefly described in Table 7.

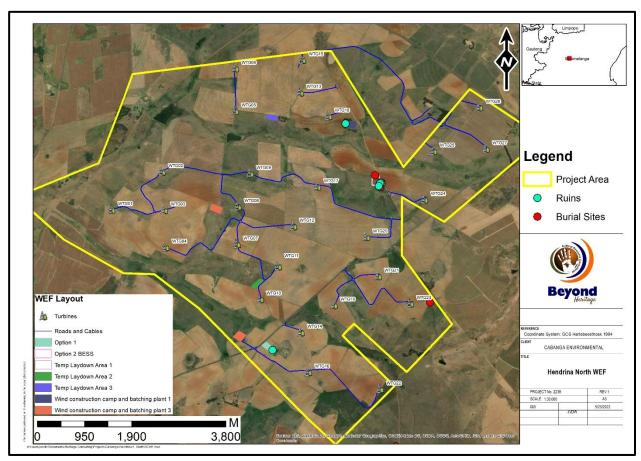


Figure 8.1. Site distribution in relation to the proposed layout.

Table 7. Sites recorded in the study area.

Label	Location	Type Site	Description	Significance and Field Rating
88	-26.1797006, 29.586785	Cemetery	Small cemetery (~40 x 30 m) located next to a main access road into the study area. The cemetery contains multiple graves with grave dressings consisting of granite, cement, and stone packed graves. These include adult as well as children graves. The cemetery contains historical as well as modern graves that are still being maintained.	GP A High Social significance
089, 090, 091, 092	-26.1580157, 29.5780821	Ruins	Remains of a small homestead on the side of a large gravel road. The site consists of the remains of multiple small, demolished structures that are half buried under overgrown grass over an area measuring ~ 40 x 40m. Only the ephemeral foundations of the structures are left. These features are located in association with burial sites recorded as 093 and 094.	The ruins potential to contribute to aesthetic, historic, scientific and social aspects are non-existent, and it is therefore of low heritage significance (GP C) unless associated with burial sites (e.g., still born graves) in which case the burial sites are of high social significance (GP A)
093	-26.158594, 29.577451	Cemetery	Four graves situated in a small fenced off area (4 x 10 m) near the main access road traversing the study area. New granite gravestones and skirting have been placed over the graves with the older material laying on the side of the small cemetery.	GP A High Social significance
094	-26.158772, 29.577805	Cemetery	A single grave like that of waypoint 93. This grave is also fenced off and is probably that of a child due to its size. The grave also has a fairly modern granite gravestone and cover Dated 1932.	GP A High Social significance
097	-26.18833, 29.5581918	Ruins	Large partially broken-down farmstead situated near the main road. The farmstead contains multiple broken-down structures scattered across a wide area including a large farmhouse, brick silo and various cement foundations. The structures are mostly broken down and overgrown. The site is also surrounded by a maize crop.	The ruins potential to contribute to aesthetic, historic, scientific and social aspects are non-existent, and it is therefore of low heritage significance (GP C)

098	-26.1565282,	Cemetery	4 to 5 graves in a small cemetery	GP A
090	29.576831	Cemetery	situated on the fence line of a large	High Social
	29.570031		crop field. The cemetery is fairly	•
			, ,	significance
			degraded and overgrow. The feature	
101	00.4444050	D 1	measures 4 x 2 m.	The state of the state of
104	-26.1441659,	Ruins	Large house foundation near multiple	The ruins potential to
	29.5861664		agricultural features such as an	contribute to aesthetic,
			historical stone-built kraal and a	historic, scientific and
			disused windpump. Secondary	social aspects are non-
			foundation of stone is located near the	existent, and it is
			main house. This structure is circular	therefore of low
			and built with large rocks. A square	heritage significance
			mound is next to this feature. Large	(GP C)
			portions of the various features can	
			still be seen such as these outline of	
			different rooms within the large	
			structure and the stone-built kraal	
			nearby. The feature is located just	
			outside the impact area.	
105	-26.1472032,	Ruins	Multiple foundations situated among a	The ruins potential to
	29.5714828		large thicket of Large Eucalyptus	contribute to aesthetic,
			trees. One foundation is built from	historic, scientific and
			brick and cement. The second	social aspects are non-
			foundation is a small cement	existent, and it is
			foundation. The structures have been	therefore of low
			demolished and only ephemeral	heritage significance
			features were noted.	(GP C).



Figure 8.2. Site conditions at cemetery Waypoint 088.



Figure 8.4 Demolished remains of structures at Waypoint 091.



Figure 8.3. Range of grave dressings at Waypoint 088



Figure 8.5. General site conditions showing the ephemeral remains of the structures at Waypoint 091.



Figure 8.6. Grave dressings at Waypoint 093.



Figure 8.8. Brick structures at Waypoint 97. .



Figure 8.7 Single grave at Waypoint 094.




Figure 8.9. Cemetery recorded at Waypoint 98.



Figure 8.10. Foundations at Waypoint 104.



Figure 8.11. Foundations at Waypoint 104.




Figure 8.12. Brick and cement foundations at Waypoint 105.

Due to lay out changes after the completion of the field work some project components were not covered during the field work. The components and the potential heritage sensitivity are listed below in Table 8.

Table 8. Areas not covered of	during field work and	potential heritage sensitivity.
-------------------------------	-----------------------	---------------------------------

Tower	Heritage Sensitivity	Motivation		
WTG 1	Low	Located in cultivated field		
WTG 2	Low	Located in cultivated field		
WTG 3	Low	Located in cultivated field		
WTG 4	Low	Located in cultivated field		
WTG 8	Low	Located in cultivated field		
WTG 9	Low	No features indicated on aerial		
		photographs and historical maps.		
WTG 12	Low	Located in cultivated field		
WTG 14	Low	Located in cultivated field		
WTG 16	Low	Located in cultivated field		
WTG 18	Low	Located in cultivated field		
WTG 19	Low	Located in cultivated field		
WTG 20	Low	Located in cultivated field		
WTG 21	Low	Located in cultivated field		
WTG 22	Low	Located in cultivated field		
WTG 23	Low	Located in cultivated field		
WTG 24	Low	Located in cultivated field		
WTG 27	Low	Located in cultivated field		

# 8.2 Cultural Landscape

The study area is in a rural setting and characterised by cultivation and agricultural activities with a historical layering consisting of burial sites and dwellings dating from prior to 1965 (Figure 8.8).

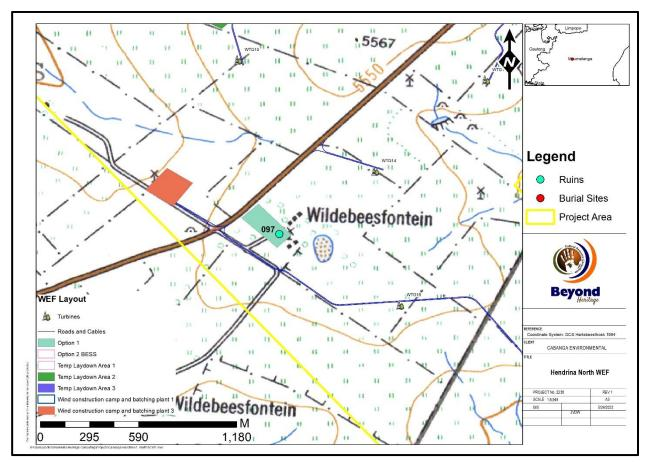


Figure 8.13.1965 Topographic map showing the structures at Waypoints 097 were present prior to 1965.

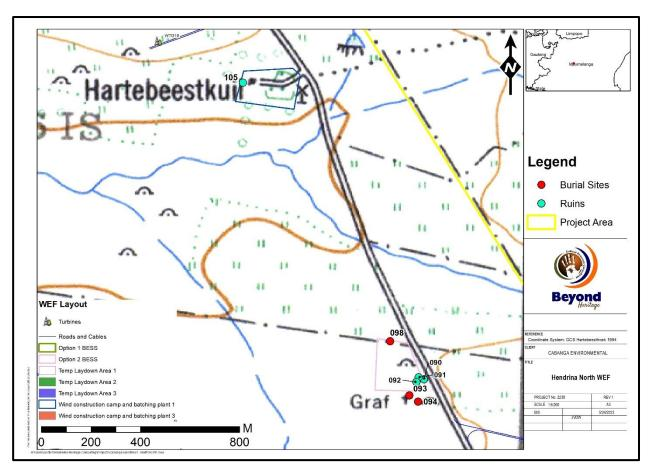
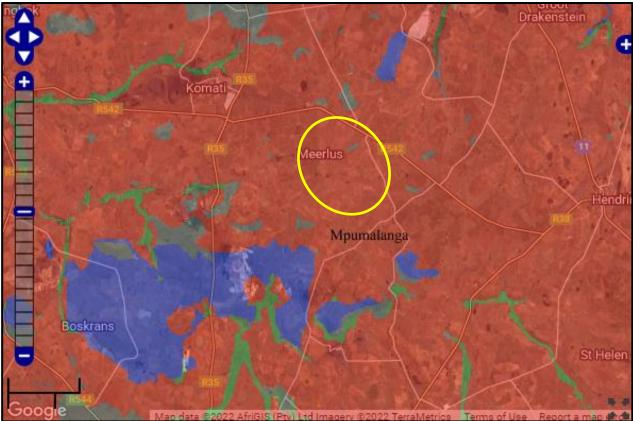


Figure 8.14. 1965 Topographic map showing the structures and graves at Waypoints 089 – 094 were present prior to 1965.

# 8.3 Paleontological Heritage

According to the SAHRA Paleontological map the study area is of very high paleontological significance (Figure 8.15) and an independent study was conducted for this aspect. Bamford (2022) concluded that it is extremely unlikely that any fossils would be preserved in the loose soils and sands of the Quaternary. There is a very small chance that fossils may occur in the shales and siltstones of the early Permian Vryheid Formation, but only more than 5m below the surface, therefore, a Fossil Chance Find Protocol should be added to the EMPr.



Colour	Sensitivity	Required Action				
RED	VERY HIGH	field assessment and protocol for finds is required				
ORANGE/YELLOW	HIGH	Desktop study is required and based on the outcome of the desktop study, a field assessment is likely				
GREEN	MODERATE	Desktop study is required				
BLUE	LOW	No palaeontological studies are required however a protocol for finds is required				
GREY	INSIGNIFICANT/ZERO	No palaeontological studies are required				
WHITE/CLEAR	UNKNOWN	These areas will require a minimum of a desktop study. As more information comes to light, SAHRA will continue to populate the map				

Figure 8.15. Paleontological sensitivity of the approximate study area (yellow polygon) as indicated on the SAHRA Palaeontological sensitivity map.

# 9 Potential Impact

Impacts to heritage resources without mitigation within the project footprint will be permanent and negative and occur during the pre-construction and construction activities. The recorded ruins (Waypoints 089, 090, 091, 092, 097, 104 and 105) potential to contribute to aesthetic, historic, scientific and social aspects are non-existent, and it is therefore of low heritage significance unless associated with burial sites (e.g., still born graves) in which case the burial sites are of high social significance. The recorded burial sites (Waypoints 88, 93 & 94 and 98) are of high social significance.

Based on the current lay out (Figure 9.1, 9.2 and 9.3) the burial site at Waypoint 088 will not be impacted on and retained *in situ*, consequentially the there is no impact on waypoint 088. BESS Option 1 will directly impact the ruins at Waypoint 97. This feature is indicated on maps predating 1965 and is assumed to be older than 60 years and falls under the ambit of the NHRA and the impact prior to mitigation is moderate.

BESS Option 2 can have a secondary impact on the graves at 093, 094, a direct impact on 098 which will be significant. BESS Option 2 will also directly impact on the ruins (089, 090, 091, 092) and these ruins are protected by the NHRA. This option is not preferred from a heritage point of view.

The Wind Construction Camp and Batching Plant 1 will directly impact on Waypoint 105. The only remains are ephemeral foundations and all the structures have been completely demolished. Due to the extent of the demolishment no further permits is recommended and the impact is low.

Any additional effects to subsurface heritage resources can be successfully mitigated by implementing a Chance Find Procedure. Mitigation measures for specific sites as outlined under Table 8 and additional recommendations in this report should be implemented during all phases of the project. With the implementation of the recommended mitigation measures impacts of the project on heritage resources is acceptable (Table 9).

Cumulative impacts considered as an effect caused by the proposed action that results from the incremental impact of an action when added to other past, present, or reasonably foreseeable future actions. (Cornell Law School Information Institute, 2020). Cumulative impacts occur from the combination of effects of various impacts on heritage resources. The importance of identifying and assessing cumulative impacts is that the whole is greater than the sum of its parts. In the case of this project, impacts can be mitigated to an acceptable level. However, this and other projects in the area can have a negative impact on heritage sites in the area where these sites have been destroyed unknowingly.

# 9.1.1 Pre-Construction phase

It is assumed that the pre-construction phase involves the removal of topsoil and vegetation as well as the establishment of infrastructure. These activities can have a negative and irreversible impact on heritage features if any occur. Impacts include destruction or partial destruction of non-renewable heritage resources.

# 9.1.2 Construction Phase

During this phase, the impacts and effects are similar in nature but more extensive than the pre-construction phase. Potential impacts include destruction or partial destruction of non-renewable heritage resources.

# 9.1.3 Operation Phase

No impacts are expected during the operation phase.

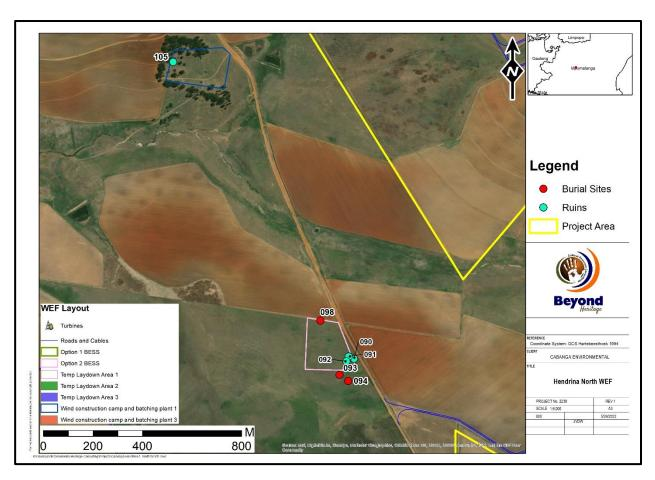


Figure 9.1. Direct impact to demolished ruins (89 to 92 and 105) and to burial sites (93, 94 and 98) by Option 2 BESS.

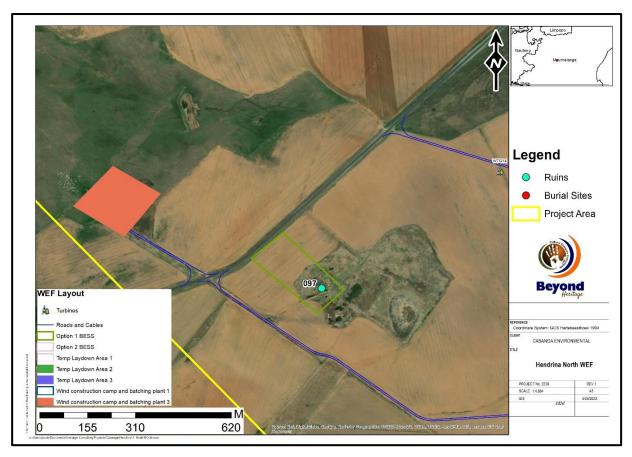


Figure 9.2. Direct impact to ruins at Waypoint 097 by BESS option 1.

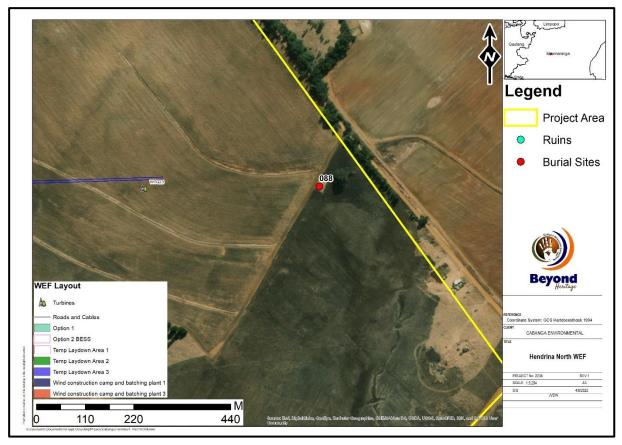


Figure 9.3. No direct impact is expected on the burial site Waypoint 088.

# 9.1.4 Impact Assessment Tables

Table 9. Impact assessment of project on heritage resources.

N C	Activity	Aspect	Impact / Risk Descript ion	Nature of Impact	Probabil ity	Sensitivity of the Aspect	Severity of the Impact (Magnitude)	Duratio n	Scale / Extent		ignificance out Mitigation)	Management Actions	Probabil ity	Sensitiv ity of the Aspect	Severity of the Impact	Duratio n	Scale / Extent		ance (with gation)
1	Construction of BESS Option2 and laydown areas	Ruins at 089, 090, 091, 092	Destructi on of ruins	Negative	5 Definite	1 Not sensitive	3 Moderate	5 Permane nt	2 Site	55	Moderate	The features can be associated with the graves of still borns and should be avoided.	2 Possible	1 Not sensitive	2 Slight to Moderate	5 Permane nt	2 Site	20	Low
2	Construction of BESS Option 2 and laydown areas	Graves at 93, 094 and 098	Clearing, levelling and construction activities will permane ntly destroy heritage features.	Negative	5 Definite	4 Very sensitive	5 High	5 Permane nt	3 Local	85	Significant	Avoidance of the graves and retaining the graves in situ with a 50 m buffer If this is not possible the graves can be relocated adhering to all legal requirements.	3 Probable	3 Sensitive	3 Moderate	5 Permane nt	2 Site	39	Low
3	Wind Construction n and Batching Plant Hendrina North		Clearing, levelling and construct ion activities	Negative	2 Possible	2 Somewhat sensitive	3 Moderate	5 Permane nt	3 Local	26	Low	The feature has been demolished to such an extent that only ephemeral foundations remain and no permit is recommended.	2 Possible	2 Somewh at sensitive	3 Moderate	5 Permane nt	2 Site	24	Low
4	Construction of BESS Option 1	Ruins at 097	Destructi on of ruins	Negative	4 Highly Probable	3 Sensitive	3 Moderate	5 Permane nt	2 Site	52	Moderate	Recording and mapping prior to destruction permit application	3 Probable	2 Somewh at sensitive	1 Slight	5 Permane nt	2 Site	30	Low
5	Restriction of access	Ancestra I burial grounds	Access restrictio ns to graves	Negative	3 Probable	4 Very sensitive	4 Moderate to High	4 Long Term	2 Site	42	Moderate	An access protocol must be developed for the project by the developer.	1 Unlikely	4 Very sensitive	4 Moderate to High	3 Medium Term	2 Site	13	Insignificant

# 10 Conclusion and recommendations

The Project area is characterised by extensive cultivated fields and is considered to be of low archaeological potential. This was confirmed during the field survey and no archaeological sites of significance were noted and finds were limited to the remains of demolished dwellings and burial sites.

The ruins at 089, 090, 091, 092, 097, 104 and 105 potential to contribute to aesthetic, historic, scientific and social aspects are non-existent, and it is therefore of low heritage significance unless associated with burial sites (e.g., still born graves) in which case the burial sites are of high social significance. The burial sites (088, 093, 094 and 098) are of high significance and should be avoided. Based on the current lay out the burial site at Waypoint 088 will not be directly impacted on and retained *in situ* consequentially the impact on waypoint 088 is expected to be insignificant. However, the construction of the BESS Option 2 can have a secondary impact on the graves at 093 and 094, a direct impact on 098 and will directly impact on the ruins (089, 090, 091 and 092) and although of low significance the possible presence of graves is a risk, and the impact is moderate (if not mitigated). This option is not preferred from a heritage point of view.

According to the SAHRA Paleontological sensitivity map the study area is of very high paleontological significance (Figure 8.15) and an independent study was conducted for this aspect. Bamford (2022) concluded that it is extremely unlikely that any fossils would be preserved in the loose soils and sands of the Quaternary. There is a very small chance that fossils may occur in the shales and siltstones of the early Permian Vryheid Formation, but only more than 5m below the surface, therefore, a Fossil Chance Find Protocol should be added to the EMPr.

The impact to heritage resources can be mitigated to an acceptable level provided that the recommendations in this report are adhered to, based on the South African Heritage Resource Authority (SAHRA)'s approval

# 10.1 Recommendations for condition of authorisation

The following recommendations for Environmental Authorisation apply and the project may only proceed based on approval from SAHRA:

## Recommendations:

- o Implementation of the ENERTRAG Chance Find Procedure for the project (Appendix A);
- Avoidance of burial sites (Waypoint 088, 093, 094 and 098) with a 50 m buffer and access for family members;
- Based on the potential risks associated with BESS Option 2 it is recommended that this option is avoided;
- If impacted on the ruins at 097 must be documented and a destruction permit applied for from the PHRA;
- An access protocol must be developed for the project to ensure access to grave for family members;
- Preconstruction heritage walk down of the final layout.

# 10.2. Reasoned Opinion

The overall impact of the project can be managed to an acceptable level through implementation of the recommendations made in this report. The socio-economic benefits also outweigh the possible impacts of the development if the correct mitigation measures are implemented for the project.

## 10.3. Potential risk

Potential risks to the proposed project are the occurrence of intangible features and unrecorded cultural resources (of which graves and subsurface cultural material are the highest risk). This can cause delays during construction, as well as additional costs involved in mitigation, and possible layout changes.

# 10.4. Monitoring Requirements

Day to day monitoring can be conducted by the Environmental Control Officers (ECO). The ECO or other responsible persons should be trained along the following lines:

- Induction training: Responsible staff identified by the developer should attend a short course on heritage management and identification of heritage resources.
- Site monitoring and watching brief: As most heritage resources occur below surface, all earth-moving activities need to be routinely monitored in case of accidental discoveries. The greatest potential impacts are from pre-construction and construction activities. The ECO should monitor all such activities. If any heritage resources are found, the chance finds procedure must be followed as outlined above.

**Table 10**. Monitoring requirements for the project

	Heritage Monitoring							
Aspect	Area	Responsible for monitoring and measuring	Frequency	Proactive or reactive measurement	Method			
Cultural Heritage Resources	Entire project area	EO & ECO	Weekly (Pre construction and construction phase)	Proactively	<ul> <li>If risks are manifested (accidental discovery of heritage resources) the chance find procedure should be implemented:         <ol> <li>Cease all works immediately;</li> <li>Report incident to Site Manager</li> </ol> </li> <li>EPC (Engineering Procurement and Construction) Contractor to contact an archaeologist/ palaeontologist to inspect the site;</li> <li>Report incident to SAHRA; as advised by specialist and</li> <li>Employ site specific mitigation measures recommended by the specialist after</li> </ul>			

	Heritage Monitoring						
Aspect	Area	Responsible for monitoring and measuring	Frequency	Proactive or reactive measurement	Method		
					assessment in accordance with the requirements of the relevant authorities.		
					Only recommence operations once impacts have been mitigated.		

10.5. Management Measures for inclusion in the EMPr

Table 11. Heritage Management Plan for EMPr implementation

Area	Mitigation measures	Phase	Timeframe	Responsible party for implementation	Target	Performance indicators (Monitoring tool)
General project area	Implement chance find procedures in case possible heritage finds are uncovered	Construction	Throughout the project	EPC Environmental Officer (EO)	Ensure compliance with relevant legislation and recommendations from SAHRA under Section 35, 36 and 38 of NHRA	EO/ECO Checklist/Report
Graves at 088, 093, 094 and 098	Avoid and retain in situ with a 50 m buffer.	Pre- construction	Throughout the project	EPC Contractor	Ensure compliance with relevant legislation and recommendations from SAHRA under Section 36 of NHRA	ECO Checklist/Report
BESS Option 2	Avoid this area for development alternatively mitigation measures will have to be employed including social consultation, grave relocation, monitoring and a development of a management plan.	Pre- construction and during construction	Pre- Construction and construction	EPC Contractor t	Ensure compliance with relevant legislation and recommendations from SAHRA under Section 34 and 36 of NHRA	ECO Checklist/Report
Ruins at 97	Recording and mapping prior to destruction permit application	Pre- Construction	Pre- Construction	EPC Contractor t	Ensure compliance with relevant legislation and recommendations from SAHRA under Section 34 of NHRA	ECO Checklist/Report

General		Pre	Throughout the	Applicant/ Developer	Ensure compliance	ECO Checklist/
Project area:	An access protocol must be	Construction	project		with relevant	Report
Access	developed for family members to				legislation and	
Restrictions to	access their graves.				recommendations	
ancestral	access their graves.				from SAHRA under	
graves					Section 36 of NHRA	
Final Lay out	Heritage walkthrough of final lay	Pre-	Pre-	Applicant/ Developer	Ensure compliance	Heritage Statement
	out.	Construction	construction	to appoint suitably	with relevant	
				qualified archaeologist	legislation and	
				to undertake walk-	recommendations	
				through	from SAHRA under	
					Section 35, 36 and 38	
					of NHRA	

## 11. References

- Archaeological database, University of the Witwatersrand.
- Bamford, M. K. 2022. Palaeontological Impact Assessment for the proposed Hendrina Renewable Energy Complex, Hendrina, Mpumalanga Province.
- Barnard, C. 1975. Die Transvaalse Laeveld. Komee van 'n Kontrei.
- Bergh. J.S. 1999. Geskiedenisatlas van Suid-Afrika. Die vier noordelike provinsies. J. L. van Schaik Uitgewers.
- Bornman, H. (red.) 1979. Nelspruit: 75 in '80. Stadsraad van Nelspruit.
- https://www.law.cornell.edu/cfr/text/40/1508.7 Cited 12 January 2021
- Delius, P. 2007. Mpumalanga History and Heritage. University of KwaZulu-Natal Press.
- Du Preez, S. J. 1977. Peace attempts during the Anglo Boer War until March 1901. Magister Artium thesis in History. Pretoria: University of Pretoria.
- Esterhuysen, A. & Smith, J. 2007. The Archaeology of Mpumalanga. In: Delius, P. (ed.) *Mpumalanga History and Heritage:*Recapturing the Past, Defining the Future pp: 7-18. KwaZulu-Natal: University of KwaZulu-Natal Press
- Huffman, T.N. 1995. Archaeological Survey of Forzano Coal Holdings
- Mucina, L. & Rutherford, M.C. 2006. The vegetation map of South Africa, Lesotho and Swaziland. SANBI, Pretoria.
- National Heritage Resources Act NHRA of 1999 (Act 25 of 1999)
- Pistorius, J.C.C. 2006. A Base Line Heritage Impact Assessment Study For X Strata Coal's Tweefontein Division On The Eastern Highveld In The Mpumalanga Province Of South Africa. Unpublished report done for X Strata Coal.
- SAHRA Report Mapping Project Version 1.0, 2009
- SAHRA. 2007. Minimum Standards: Archaeological And Palaeontological Components Of Impact Assessment Reports
- Van Schalkwyk, J. 1997. A Survey of Cultural Resources in The Proposed Kleinfontein Mining Area, Mpumalanga Province.

  Unpublished report.
- Van Schalkwyk, J. 2002. A Survey of Cultural Resources for the Koornfontein Mining Development, Middelburg District, Mpumalanga Province. Unpublished report.
- Van Schalkwyk, J. 2003. Goedehoop Mine, Mpumalanga: Archaeological and Cultural Historical Survey and Impact Assessment
- Van Vollenhoven, A.C. 2013. A Report on A Cultural Heritage Impact Assessment for A Proposed Mining Right Amendment Application at The Halfgewonnen Colliery, Between Bethal And Hendrina, Mpumalanga Province

# **Appendix A ENERTRAG Chance Find Procedure**

# Contents

1.	•	INTRODUCTION	51	
2.		OBJECTIVES	51	
3.	3. RESPONSIBILITIES		:S	51
	3.1	DEVELOPER	51	
	3.2	CONTRACTOR	51	
4.		TRAINING	51	
5.		PROCEDURE	52	
	5.1	ARCHAEOLOGICAL H	IERITAGE A	ND PALAEONTOLOGICAL DISCOVERIES DURING WORKS 52
	5.1	.1 Stop Wo	ork	52
	5.1	.2 Reportii	ng	52
	5.1	.3 General	Mitigati	on / Treatment Strategies 53
6.	•	MONITORING	53	

#### 1 Introduction

Cultural heritage can represent irreplaceable sources of life and inspiration and should be safeguarded. Although there are always cultural heritage studies conducted in the Project and its area of influence, there is always potential for new discoveries to be made, especially during excavation activities. Finds can include fossils, archaeological, paleontological or sacred sites as well as more modern graves.

Heritage resources are protected in terms of the Heritage Resources Act (Act No 25 OF 1999). The Act usually sets out the overarching administrative processes for protecting and preserving cultural heritage and management by the Developer. Successful implementation requires everyone being alert to the possibility of finds, applying the specified measures and notifying immediate Site Supervisor, Environmental Officer, Environmental Control Officer (ECO) that should in turn inform relevant Authorities as appropriate.

# 2 Objectives

This Procedure aims to protect and preserve any cultural heritage discovery from potential adverse impacts associated with the construction and operation activities of the proposed Project.

## 3 Responsibilities

## 3.1 Developer

Developer shall:

 Ensure correct implementation of chance find procedure upon any chance finds or suspected discoveries.

# 3.2 Contractor

The Contractor shall:

- Oversee and provide resources for the implementation of this procedure;
- Co-ordinate the chance find with the Archaeologist / other Heritage Specialist.
- Inform relevant Authorities as appropriate in case of find; and
- Obtain any necessary permits if required

## 4 Training

Awareness training should be conducted by the EPC Environmental Officer (EO) for all Employees. The training should include, as a minimum, the following:

- Identifying potential features of heritage significance;
- Procedures for dealing with heritage resources discovered on site;
- Applicable Legislation pertaining to the protection of heritage resources; and
- The importance of protecting heritage resources.

Photographs of similar fossil plants must be provided to the EPC to assist in recognizing the fossil plants in the shales and mudstones. This information will be built into the EMPr's training and awareness plan and procedures

## 5 Procedure

# 5.1 Archaeological Heritage and Palaeontological Discoveries during Works

Any archaeological or heritage site discoveries during works should be reported to immediate Supervisor, EO and/ECO and treated as an incident. Following the incident and within two hours the Contractor EO notify Developer in writing. Work at the affected area should cease immediately, the area should be demarcated until further instructions by relevant Specialist and /or relevant Authorities. The EPC Contractor or other person discovering a potentially significant site or artefact should initiate the following actions:

## 5.1.1 Stop Work

- Inform the immediate Supervisor, EO, ECO and Developer;
- Stop work in the immediate area and take digital photographs to record the find; and
- Install temporary site protection measures (e.g. delineate a 'no-go' area using warning tape, stakes and signage / deploy worker and give instructions to prevent access or further disturbance) and take all reasonable steps to avoid any further disturbance or damage from excavation, vibration, plant or machinery.

# 5.1.2 Reporting

- Inform all relevant Employees of the chance find and whether access to the work area is being restricted;
- EPC EO to consult with an Archaeologist / Palaeontologist Specialist, providing photographic records for a preliminary assessment.
- The specialist shall be responsible for evaluating whether the chance find needs to be classified as cultural heritage etc and if so, whether it is isolated or part of a larger site or feature;
- The specialist will be required to highlight the way forward
- EPC will notify the relevant Authorities
- Should any fossils or artefact need to be removed from the site a SAHRA permit must be obtained by the EPC.
- Annual reports must be submitted to SAHRA as required by the relevant permits.

# 5.1.3 General Mitigation / Treatment Strategies

- Artefacts are to be left in place for recording by the specialist/archaeologist. It is important they are not disturbed or moved as there setting is as important as the artefact/fossil; if materials are to be collected they should be placed in bags and labelled by the Specialist /Archaeologist and forwarded to the Authorities in a manner that ensures the integrity of the 'chain of custody';
- Project personnel are not permitted to take or keep artefacts as personal possessions as that is a criminal offence;
- Any damage, accidental or otherwise, should be investigated by the EPC Contractor detailing corrective actions, with digital images, maps and plans showing any locations that are no-go, limited access or present risks of further chance finds;
- Stakeholder engagement may be needed with affected communities to determine the correct mitigation actions or, if applicable, suitable compensation (e.g. reburial costs). Site treatment scenarios may include:
  - Preservation in place through avoidance or re-routing or specialized construction techniques, and/or
  - Rescue excavations to remove, record and relocate in advance of further construction work if avoidance is not possible.
- If the chance find is an isolated artefact/site or is not classed as cultural heritage, the Site Supervisor should approve the removal of site protection measures and activity can resume only with consultation and approval of the Local Authorities;
- While required treatment is ongoing, EPC Contractor should coordinate with the relevant Employees keeping them informed as to the status and schedule of investigations / actions, and informing them when activities may resume;

# 6 Monitoring

Monitoring should be conducted as required to assess control success, to gauge the effectiveness of prevention plans. The Contractor should monitor their activities to prevent the damaging of heritage resources. Monitoring for heritage resources should be integrated into EO and ECO monitoring Programme.