## **SITE PHOTOS**





Photo #1 and #2: Warden Rural Substation





Photo #3 and #4: Vrede Substation and Powerlines







Photo #5 and #6 : Route Alternative 1 Along R103






Photo #7 and #8 : Alternative 1 and Alternative 2 joins in this Area



Photo #9: Entrance to Warden



Photo#10: Farm access along R103






Photo #11 and #12 : Route Alternative 2





Photo #13 and #14 : Farms and Ranches found along Alternative 2



Photo #15: Powerlines in the vicinity of Vrede Substation