

# HERITAGE IMPACT ASSESSMENT REPORT ENVIRONMENTAL IMPACT ASSESSMENT PHASE

Proposed establishment of the San Solar Energy Facility located north of Kathu on a Portion of the Farm Wincanton 472, Northern Cape Province.

Prepared By:





#### **Credit Sheet**

**Project Director** 

STEPHAN GAIGHER (BA Hons, Archaeology, UP)

Principal Investigator for G&A Heritage

Member of ASAPA (Site Director Status)

SAHRA Accredited Heritage Practitioner

Tel.: (015) 516 1561 Cell.: 073 752 6583

E-mail: stephan@gaheritage.co.za Website: www.gaheritage.co.za

#### **Report Author**

STEPHAN GAIGHER

**Disclaimer;** Although all possible care is taken to identify all sites of cultural importance during the investigation of study areas, it is always possible that hidden or sub-surface sites could be overlooked during the study. G&A Heritage and its personnel will not be held liable for such oversights or for costs incurred as a result of such oversights.

#### Statement of Independence

As the duly appointed representative of G&A Heritage, I Stephan Gaigher, hereby confirm my independence as a specialist and declare that neither I nor G&A Heritage have any interests, be it business or otherwise, in any proposed activity, application or appeal in respect of which the Environmental Consultant was appointed as Environmental Assessment Practitioner, other than fair remuneration for work performed on this project.

Signed off by S. Gaigher

**Site name and location:** Proposed establishment of the San Solar Energy Facility, on a Portion of the Farm Wincanton 472, located 16km south of Kathu, Northern Cape Province.

**Municipal Area:** Gamagara Local Municipality. **Developer:** San Solar Energy Facility (PTY) Ltd

Consultant: G&A Heritage, PO Box 522, Louis Trichardt, 0920, South Africa. 38A Voster

Str. Louis Trichardt, 0920

**Date of Report:** 26 February 2013

#### **Management Summary**

The purpose of the management summary is to distil the information contained in the report into a format that can be used to give specific results quickly and facilitate management decisions. It is not the purpose of the management summary to repeat in shortened format all the information contained in the report, but rather to give a statement of results for decision making purposes.

This study focuses on the development of the San Solar Energy Facility. This will entail the construction of a 75MW solar generation plant as well as a power line for grid integration.

This study forms part of the Environmental Impact Assessment phase of the environmental management process and is described as a First Phase Heritage Impact Assessment.

The purpose of this phase of the study is to determine the possible occurrence of sites with cultural heritage significance within the study area and the evaluation of the heritage significance of these sites as well as the possible impacts on such sites by the proposed developments.

#### **Findings**

Some railway related structures are located on the western fringe of the development, (outside of the study area) however they will not be affected by the development.

Recommendations
No site specific recommendations are necessary.

Fatal Flaws No fatal flaws were identified.

## Contents

Management Summaryvi
Introduction
Legislation and methodology11
Background Information 13
Proposed San Solar Facility
Project Description
Site Location14
Alternatives Considered17
Methodology 17
GPS Track Path 17
Evaluating Heritage Impacts17
Assessing Visual Impact19
Assumptions and Restrictions20
Heritage Indicators within the Receiving Environment 20
Regional Cultural Context20
Regional calculation contextininininininininininininininininininin
Stone Age
Stone Age20
Stone Age
Stone Age       20         Iron Age       20         The Historic Era       21
Stone Age       20         Iron Age       20         The Historic Era       21         Cultural Landscape       21
Stone Age       20         Iron Age       20         The Historic Era       21         Cultural Landscape       21         Impacts Anticipated       23
Stone Age       20         Iron Age       20         The Historic Era       21         Cultural Landscape       21         Impacts Anticipated       23         TYPE OF RESOURCE       23
Stone Age       20         Iron Age       20         The Historic Era       21         Cultural Landscape       21         Impacts Anticipated       23         TYPE OF RESOURCE       23         TYPE OF SIGNIFICANCE       23
Stone Age       20         Iron Age       20         The Historic Era       21         Cultural Landscape       21         Impacts Anticipated       23         TYPE OF RESOURCE       23         TYPE OF SIGNIFICANCE       23         DEGREES OF SIGNIFICANCE       24
Stone Age       20         Iron Age       20         The Historic Era       21         Cultural Landscape       21         Impacts Anticipated       23         TYPE OF RESOURCE       23         TYPE OF SIGNIFICANCE       23         DEGREES OF SIGNIFICANCE       24         Impact Statement       24
Stone Age       20         Iron Age       20         The Historic Era       21         Cultural Landscape       21         Impacts Anticipated       23         TYPE OF RESOURCE       23         TYPE OF SIGNIFICANCE       23         DEGREES OF SIGNIFICANCE       24         Impact Statement       24         Assessment of Impacts       24

26
27
30
32
.32
.32
.33

#### List of Figures

Figure 1. Proposed San Solar Plant Location	14
Figure 2. Aerial view of the proposed site at San Solar Park	15
Figure 3. General Landscape	15
Figure 4. Road access to the site	16
Figure 5. Edge of pan investigated	16
Figure 6. GPS Track Path	17
Figure 7. Solar plant design	19
Figure 8. Quartz deposit in study area	27
Figure 9. Poorly defined quartz tools	28
Figure 10 Location relative to track paths	28

#### **List of Abbreviations**

Bp Before Present
EIA Early Iron Age
ESA Early Stone Age

GPS Geographic Positioning System HIA Heritage Impact Assessment

LIA Late Iron Age LSA Late Stone Age MYA Million Years Ago MSA Middle Stone Age

NHRA National Heritage Resources Act no 22 of 1999

SAHRA South African Heritage Resource Agency S&EIR Scoping & Environmental Impact Reporting

WGS 84 World Geodetic System for 1984

#### Heritage Impact Assessment Report for the Proposed San Solar Energy Project

#### Introduction

#### Legislation and methodology

G&A Heritage was appointed by Savannah Environmental cc to undertake a heritage impact assessment for the proposed San Solar Energy Project. Section 27(1) of the South African Heritage Resources Act (25 of 1999) requires that a heritage study is undertaken for:

- (a) construction of a road, wall, power line, pipeline, canal or other similar form of linear development or barrier exceeding 300 m in length;
- (b) construction of a bridge or similar structure exceeding 50 m in length; and
- (c) any development, or other activity which will change the character of an area of land, or water –
- (1) exceeding 10 000 m<sup>2</sup> in extent;
- (2) involving three or more existing erven or subdivisions thereof; or
- (3) involving three or more erven, or subdivisions thereof, which have been consolidated within the past five years; or
  - (d) the costs of which will exceed a sum set in terms of regulations; or
  - (e) any other category of development provided for in regulations.

A heritage impact assessment is not limited to archaeological artefacts, historical buildings and graves. It is far more encompassing and includes intangible and invisible resources such as places, oral traditions and rituals. A heritage resource is defined as any place or object of cultural significance i.e. of aesthetic, architectural, historical, scientific, social, spiritual, linguistic or technological value or significance. This includes the following:

- (a) places, buildings, structures and equipment;
- (b) places to which oral traditions are attached or which are associated with living heritage;
- (c) historical settlements and townscapes:
- (d) landscapes and natural features;
- (e) geological sites of scientific or cultural importance;
- (f) archaeological and paleontological sites;
- (g) graves and burial grounds, including -
- (1) ancestral graves,
- (2) royal graves and graves of traditional leaders,
- (3) graves of victims of conflict (iv) graves of important individuals,
- (4) historical graves and cemeteries older than 60 years, and
- (5) other human remains which are not covered under the Human Tissues Act, 1983 (Act No.65 of 1983 as amended);
- (h) movable objects, including;
- (1) objects recovered from the soil or waters of South Africa including archaeological and paleontological objects and material, meteorites and rare geological specimens;
- (2) ethnographic art and objects;
- (3) military objects;
- (4) objects of decorative art;
- (5) objects of fine art;
- (6) objects of scientific or technological interest;
- (7) books, records, documents, photographic positives and negatives, graphic, film or video material or sound recordings; and
- (8) any other prescribed categories, but excluding any object made by a living person;
- (i) battlefields;
- (j) traditional building techniques.

#### A 'place' is defined as:

(a) A site, area or region;

- (b) A building or other structure (which may include equipment, furniture, fittings and articles associated with or connected with such building or other structure);
- (c) a group of buildings or other structures (which may include equipment, furniture, fittings and articles associated with or connected with such group of buildings or other structures); and (d) an open space, including a public square, street or park; and in relation to the management of a place, includes the immediate surroundings of a place.

'**Structures**' means any building, works, device, or other facility made by people and which is fixed to land any fixtures, fittings and equipment associated therewith older than 60 years.

#### 'Archaeological' means:

- (a) material remains resulting from human activity which are in a state of disuse and are in or on land and are older than 100 years, including artefacts, human and hominid remains and artificial features and structures;
- (b) rock art, being a form of painting, engraving or other graphic representation on a fixed rock surface or loose rock or stone, which was executed by human agency and is older than 100 years including any area within 10 m of such representation; and
- (c) wrecks, being any vessel or aircraft, or any part thereof, which was wrecked in South Africa, whether on land or in the maritime cultural zone referred to in section 5 of the Maritime Zones Act 1994 (Act 15 of 1994), and any cargo, debris or artefacts found or associated therewith, which are older than 60 years or which in terms of national legislation are considered to be worthy of conservation;
- (d) features, structures and artefacts associated with military history which are older than 75 years and the sites on which they are found.

**'Paleontological'** means any fossilised remains or fossil trace of animals or plants which lived in the geological past, other than fossil fuels or fossiliferous rock intended for industrial use, and any site which contains such fossilised remains or trace.

**'Grave'** means a place of interment and includes the contents, headstone or other marker of and any other structures on or associated with such place. The South African Heritage Resources Agency (SAHRA) will only issue a permit for the alteration of a grave if it is satisfied that every reasonable effort has been made to contact and obtain permission from the families concerned.

The removal of graves is subject to the following procedures as outlined by the SAHRA:

- Notification of the impending removals (using English, Afrikaans and local language media and notices at the grave site);
- Consultation with individuals or communities related or known to the deceased;
- Satisfactory arrangements for the curation of human remains and / or headstones in a museum, where applicable;
- Procurement of a permit from the SAHRA;
- Appropriate arrangements for the exhumation (preferably by a suitably trained archaeologist) and re-interment (sometimes by a registered undertaker, in a formally proclaimed cemetery);
- Observation of rituals or ceremonies required by the families.

The limitations and assumptions associated with this scoping study are as follows;

- Sites were evaluated by means of description of the cultural landscape and analysis of written sources and available databases.
- It was assumed that the power line and solar facility alignment/placement as provided by Savannah Environmental cc is accurate.
- We assumed that the public participation process performed as part of the Scoping process will be sufficiently encompassing not to be repeated in the Heritage Impact Assessment.

Table 1. Impacts on the NHRA Sections

Act	Section	Description	Possible Impact	Action
National Heritage Resources Ac	34	Preservation of buildings older than 60 years	No impact	None
(NHRA)	35	Archaeological, paleontological and meteor sites	Possible Impact	HIA
	36	Graves and burial sites	No Impact	HIA
	37	Protection of public monuments	No impact	None
	38	Does activity trigger a HIA?	Yes	HIA

Table 2. NHRA Triggers

Action Trigger	Yes/No	Description
Construction of a road, wall, power line, pipeline,	Yes	Various distribution power
canal or other linear form of development or barrier		lines and access roads
exceeding 300m in length.		
Construction of a bridge or similar structure	No	N/A
exceeding 50m in length.		
Development exceeding 5000 m <sup>2</sup>	Yes	San Solar Energy Facility
Development involving more than 3 erven or sub	No	N/A
divisions		
Development involving more than 3 erven or sub	No	N/A
divisions that have been consolidated in the past 5		
years		
Re-zoning of site exceeding 10 000 m <sup>2</sup>		N/A
Any other development category, public open	No	N/A
space, squares, parks or recreational grounds		

#### Background Information Proposed San Solar Facility

#### **Project Description**

An independent power developer of concentrating solar power plants is in the process of investigating the possible establishment of the San Solar Facility, using photovoltaic solar generation technology, on a site located on the Remainder of the Farm Wincanton 472 in the Gamagara Local Municipality in the Northern Cape.

The proposed site is preferred by virtue of climatic conditions (primarily as the economic viability of a solar energy facility is directly dependent on the annual direct solar irradiation values for a particular area), orographic conditions, relief and aspect and the availability of a grid connection (i.e. the point of connection to the National grid).

The facility is proposed to include several arrays of photovoltaic (PV) solar panels and/or concentrating photovoltaic solar panels with a generating capacity of approximately 75 Megawatts of electricity and includes the following associated infrastructure:

- PV panels with a generating capacity of 75MW.
- An on-site inverter to step up the power and a small substation to facilitate the connection.
- Between the solar energy facility and the Eskom electricity grid.
- Power line.
- · Internal access roads.

Workshop area for maintenance and storage.

The proposed development inclusive of associated infrastructure can be appropriately located on the identified site, which covers a total area of approximately 8 km2. The extent of the broader site is larger than the space required for the facility's development footprint. Therefore, the PV panels and the associated infrastructure can be appropriately placed within the boundaries of the broader site while aiming to avoid any environmental sensitivity identified through the EIA process.

#### **Site Location**

The site is located on the Remainder of the Farm Wincanton 472 in the Gamagara Local Municipality in the Northern Cape. This is approximately 16km south of the town of Kathu in the Northern Cape.

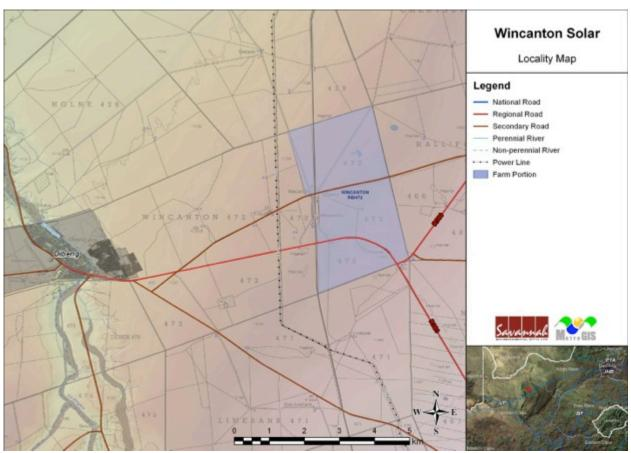


Figure 1. Proposed San Solar Plant Location



Figure 2. Aerial view of the proposed site at San Solar Park



Figure 3. General Landscape



Figure 4. Road access to the site



Figure 5. Edge of pan investigated

#### **Alternatives Considered.**

No alternatives were considered.

#### Methodology

This study defines the heritage component of the Basic Assessment process being undertaken for the Proposed San Solar Energy Project. It is described as a Heritage Impact Assessment. This report attempts to evaluate the accumulated heritage knowledge of the area as well as the heritage sensitivity of proposed development areas.

The site was accessed through the R380 road that bisects the southern corner of the study area. At the time of the investigation the final layout for the development had already been received and only the site for affected by this footprint was investigated. The area had been subject to heavy rainfall in the preceding months resulting in unusually dense vegetation cover making the identification of artifacts and sites very difficult.

One day was spent surveying the area derived from the GPS readings of the Google Earth layout received from the client. Heavy thorn tree growths made the following of parallel transects impossible. Areas were accessed as possible.

#### **GPS Track Path**



Figure 6. GPS Track Path

#### **Evaluating Heritage Impacts**

This Heritage Impact Assessment (HIA) relies on the analysis of written documents, maps, aerial photographs and other archival sources combined with the results of site

investigations and interviews with effected people. Site investigations are not exhaustive and often focus on areas such as river confluence areas, elevated sites or occupational ruins.

The following documents were consulted in this study;

- South African National Archive Documents
- SAHRA Database of Heritage Studies
- Upington Museum Information
- Internet Search
- Historic Maps
- 1936 and 1952 Surveyor General Topographic Map series
- 1952 1:10 000 aerial photo survey
- Google Earth 2011 & 2003 imagery
- Published articles and books
- JSTOR Article Archive

#### Previous studies I the area;

 2007, K Dreyer. Heritage Impact Assessment for the proposed construction of a 400kV Transmission power line between Ferrum Substation and Garona Substation - Northern Cape Province.

#### **Findings**

"Stone tools did not occur in the form of a general distribution. The lithic assemblages seem to concentrate around Garona Sub-Station and near the town of Kathu. At Garona the stone flakes are sparsely distributed on the surface and it is expected that the impact on the cultural heritage remains of the proposed developments at Garona will be of minor significance."

 2009, D Mabale. HERITAGE IMPACT ASSESSEMENT OF THE EXTENSION OF THE FERRUM SUBSTATION (UPGRADE AND RE-ALIGNMENT OF LINES) IN KATHU, NORTHERN CAPE.

#### **Findings**

"The upgrade and extension of the Ferrum substation will not impact on any heritage resources as stipulated in Section 3 of the National Heritage Resources Act (Act 25) of 1999."

2012, E, Becker. Transnet Capital Projects - Ngqura 16Mtpa Manganese Rail
 Phase 1 Heritage Impact Assessment.

#### Findings

"The screening of the proposed development area indicated that significant cultural landscapes inclusive of the footprints of the San, the South African War, and historical diamond digging areas were within and surround the development footprint. The historical railway lines, historical structures and foundations which are part of the rail industrial archaeology have also been identified and added to the significant heritage resources that are positioned alongside the existing railway line..."

- 2011, REPORT FOR THE PROPOSED COMPACT LINEAR FRESNEL REFLECTOR FACILITY ON PORTION 4, 5 AND REMAINDER OF THE FARM GROENWATER 453 AND FARM 455 , NORTHERN CAPE PROVINCE, SOUTH AFRICA.

#### **Findings**

"It is recommended that low density Stone Age occurrences be destroyed without the developer having to apply for SAHRA Site Destruction Permits, including PVSA1, PVSA2 and PVSA3. At PVSA4 Phase 2 archaeological recording and monitoring should coincide with development impact. . 2 archaeological recording and monitoring should coincide with development impact. It is recommended that Iron Age features of little significance and not associated with any stone walling be destroyed without the developer having to apply for SAHRA Site Destruction Permits and including features PVIA1, PVIA2 and PVIA8."

- De Jong, R.C. 2010. Draft heritage impact assessment report: proposed land use change to provide for a medicinal waste incinerator on Erf 12943, Upington, Kai! Garib Municipality, Northern Cape Province. Unpublished report 2010/36. Pretoria.

The information contained in the above reports was used during the study to guide the investigation. None of the findings was found to be useful.

#### **Assessing Visual Impact**

Visual impacts of developments result when sites that are culturally celebrated are visually affected by a development. The exact parameters for the determination of visual impacts have not yet been rigidly defined and are still mostly open to interpretation. CNdV and DEAP (2006) have developed some guidelines for the management of the visual impacts of wind turbines in the Western Cape, although these have not yet been formalized. In these guidelines they recommend a buffer zone of 1km around significant heritage sites to minimize the visual impact.



Figure 7. Solar plant design

Similar studies have determined that power lines 132 kV and above are visible but not intrusive in daylight from 5km away. Power lines are however not seen as intrusive until they are 450m or closer to the observer. This aspect will vary especially in cases of cultural landscapes rather than cultural sites. In the case of cultural landscapes the sense of thoroughfare created by the power lines can be seen as detrimental to the landscape

character and can significantly influence the "sense of place". The solar generation plant itself, due to possible high levels of reflectivity could be visually intrusive to larger distances.

#### **Assumptions and Restrictions**

- It is assumed that the SAHRA database locations are correct
- It is assumed that the social impact assessment and public participation process of the Basic Assessment phase will result in the identification of any intangible sites of heritage potential.
- It is assumed that the visual impact assessment performed as part of the EIA phase will be encompassing enough not to be repeated in the HIA.
- The area investigated was heavily overgrown due to unseasonable rains and years of over-grazing. The ground surface was thus mostly obscured and site identification and movement on the site was very difficult.

### Heritage Indicators within the Receiving Environment Regional Cultural Context

#### **Stone Age**

This area is home to all three of the known phases of the Stone Age, namely: the Early- $(2.5 \text{ million} - 250\ 000\ \text{years}\ \text{ago})$ , Middle- $(250\ 000\ - 22\ 000\ \text{years}\ \text{ago})$  and Late Stone Age (22 000 - 200 years ago). The Late Stone Age in this area also contains sites with rock art from the San and Khoi San cultural groups. Early to Middle Stone Age sites are less common in this area, however rock-art sites and Late Stone Age sites are much better known (Clark 1959).

During the Middle Stone Age, 200 000 years ago, modern man or Homo sapiens emerged, manufacturing a wider range of tools, with technologies more advanced than those from earlier periods (Deacon 1984). This enabled skilled hunter-gatherer bands to adapt to different environments. From this time onwards, rock shelters and caves were used for occupation and reoccupation over very long periods of time.

The Late Stone Age, considered to have started some 20 000 years ago, is associated with the predecessors of the San and Khoi Khoi. Stone Age hunter-gatherers lived well into the 19th century in some places in SA. Stone Age sites may occur all over the area where an unknown number may have been obliterated by mining activities, urbanisation, industrialisation, agriculture and other development activities during the past decades especially associated with the town of Kathu.

Specifically The Wonderwerk Cave in the Krurman hills has provided much Stone Age information. Spesific to the Kathu area are sites excavated at Kathu Pan, the Kathu Town lands site and Uitkoms 463. These sites provided a proliferation of stone tools (Beaumonth 1984, 2006).

A limited number of Rock-Art sites are located in this area, mostly due to the lack of suitable shelter sites.

#### Iron Age

Although there is documentary evidence of a large Iron Age Tswana village – Dithakong, located in the general area of the site the occurance of this is still hotly contested and the findings of Cobbing have been largely discredited (Cobbing 1988, SAHRA ARC pers. comm).

More recent research by Jacobs shows occupational Tswana site to occur during the later "Bantu Expansion" and "Proto-Difiqane between c1750 and 1830 in the study area. Specifically the Tlhaping and Tlharo chiefdoms are referred to here (N. J. Jacobs, 199). It is even suggested that some Sotho-Tswana people might have preceded the Tlhaping and

Tharo in this region. This is however not a recent postulations since Ellenberger and MacGregor already proposed earlier Iron Age communities in these areas as early as 1912 (Ellenberger & MacGregor, 1912).

#### **The Historic Era**

The town of Kathu is very young, being founded in 1973 as a mine town to accommodate workers in the local mines. The mine at Kathu is one of the 5 biggest open-cast mines in the world.

The cultural landscape comprises all the elements linked to the transhumance lifestyle of the Nama pastoralists. The authenticity of the grazing areas and stock posts is incontrovertible (http://www.awhf.net/?p=722).

#### **Cultural Landscape**

The following landscape types could possibly be present in the study areas.

Landscape	Description	Occurrence	Likely
Туре	2 3331 P 31311	still	occurrence?
,,,,		possible?	
1	Mostly fossil remains. Remains include	Yes, sub-	Unlikely
Paleontological	microbial fossils such as found in Baberton	surface	
	Greenstones		
2	Evidence of human occupation associated with	Yes, Stone	Unlikely
Archaeological	the following phases – Early-, Middle-, Late	Age sites	
	Stone Age, Early-, Late Iron Age, Pre-Contact	sub-surface	
	Sites, Post-Contact Sites		
3 Historic Built	<ul> <li>Historical townscapes/streetscapes</li> </ul>	No	No
Environment	- Historical structures; i.e. older than 60		
	years		
	- Formal public spaces		
	- Formally declared urban conservation		
	areas		
	- Places associated with social		
4 Historia	identity/displacement	NI -	NIa
4 Historic	These possess distinctive patterns of settlement and historical features such as:	No	No
Farmland			
	- Historical farm yards - Historical farm workers		
	villages/settlements		
	- Irrigation furrows		
	- Tree alignments and groupings		
	- Historical routes and pathways		
	- Distinctive types of planting		
	- Distinctive architecture of cultivation		
	e.g. planting blocks, trellising,		
	terracing, ornamental planting.		
5 Historic rural	- Historic mission settlements	No	No
town	- Historic townscapes		
6 Pristine	- Historical patterns of access to a	Yes	Unlikely
natural	natural amenity		
landscape	<ul> <li>Formally proclaimed nature reserves</li> </ul>		
	<ul> <li>Evidence of pre-colonial occupation</li> </ul>		
	- Scenic resources, e.g. view corridors,		
	viewing sites, visual edges, visual		
	linkages		
	- Historical structures/settlements older		
	than 60 years		

	- Pre-colonial or historical burial sites		
7 Relic	- Geological sites of cultural significance.	No	No
	<ul><li>Past farming settlements</li><li>Past industrial sites</li></ul>	NO	NO
Landscape	- Places of isolation related to attitudes		
	to medical treatment		
	- Battle sites		
8 Burial	- Sites of displacement,	Voc	Unlikoly
	- Pre-colonial burials (marked or	Yes,	Unlikely
grounds and grave sites	unmarked, known or unknown)		
grave sites	- Historical graves (marked or		
	unmarked, known or unknown)		
	- Graves of victims of conflict		
	- Human remains (older than 100 years)		
	- Associated burial goods (older than		
	100 years)		
	- Burial architecture (older than 60		
0.4	years)	Nie	N
9 Associated	- Sites associated with living heritage	No	No
Landscapes	e.g. initiation sites, harvesting of		
	natural resources for traditional		
	medicinal purposes		
	- Sites associated with displacement &		
	contestation		
	- Sites of political conflict/struggle		
	- Sites associated with an historic		
	event/person		
	- Sites associated with public memory		
10 Historical	- Setting of the yard and its context	No	No
Farmyard	- Composition of structures		
	- Historical/architectural value of		
	individual structures		
	- Tree alignments		
	- Views to and from		
	- Axial relationships		
	- System of enclosure, e.g. defining		
	walls		
	- Systems of water reticulation and		
	irrigation, e.g. furrows		
	- Sites associated with slavery and farm		
	labour		
44 111 1	- Colonial period archaeology		
11 Historic	- Historical prisons	No	No
institutions	- Hospital sites		
	- Historical school/reformatory sites		
10.0	- Military bases		
12 Scenic	- Scenic routes	No	No
visual	\ \ \ \ \ \ \ \ \ \ \ \ \ \ \ \ \ \ \	N.	
13 Amenity	- View sheds	No	No
landscape	- View points		
	- Views to and from		
	- Gateway conditions		
	- Distinctive representative landscape		
	conditions		
	- Scenic corridors		

#### **Impacts Anticipated**

In 2003 the SAHRA compiled the following guidelines to evaluate the cultural significance of individual heritage resources:

#### **TYPE OF RESOURCE**

- Place
- Archaeological Site
- Structure
- Grave
- Paleontological Feature
- Geological Feature

#### TYPE OF SIGNIFICANCE

#### 1. HISTORIC VALUE

It is important in the community, or pattern of history

- o Important in the evolution of cultural landscapes and settlement patterns
- Important in exhibiting density, richness or diversity of cultural features illustrating the human occupation and evolution of the nation, province, region or locality.
- o Important for association with events, developments or cultural phases that have had a significant role in the human occupation and evolution of the nation, province, region or community.
- o Important as an example for technical, creative, design or artistic excellence, innovation or achievement in a particular period.

It has strong or special association with the life or work of a person, group or organisation of importance in history

o Importance for close associations with individuals, groups or organisations whose life, works or activities have been significant within the history of the nation, province, region or community.

It has significance relating to the history of slavery

o Importance for a direct link to the history of slavery in South Africa.

#### 2. AESTHETIC VALUE

It is important in exhibiting particular aesthetic characteristics valued by a community or cultural group.

- Important to a community for aesthetic characteristics held in high esteem or otherwise valued by the community.
- o Importance for its creative, design or artistic excellence, innovation or achievement.
- o Importance for its contribution to the aesthetic values of the setting demonstrated by a landmark quality or having impact on important vistas or otherwise contributing to the identified aesthetic qualities of the cultural environs or the natural landscape within which it is located.
- o In the case of an historic precinct, importance for the aesthetic character created by the individual components which collectively form a significant streetscape, townscape or cultural environment.

#### 3. SCIENTIFIC VALUE

It has potential to yield information that will contribute to an understanding of natural or cultural heritage

- Importance for information contributing to a wider understanding of natural or cultural history by virtue of its use as a research site, teaching site, type locality, reference or benchmark site.
- o Importance for information contributing to a wider understanding of the origin of the universe or of the development of the earth.

- o Importance for information contributing to a wider understanding of the origin of life; the development of plant or animal species, or the biological or cultural development of hominid or human species.
- o Importance for its potential to yield information contributing to a wider understanding of the history of human occupation of the nation, Province, region or locality.
- o It is important in demonstrating a high degree of creative or technical achievement at a particular period
- Importance for its technical innovation or achievement.

#### 4. SOCIAL VALUE

- It has strong or special association with a particular community or cultural group for social, cultural or spiritual reasons
- Importance as a place highly valued by a community or cultural group for reasons of social, cultural, religious, spiritual, symbolic, aesthetic or educational associations.
- o Importance in contributing to a community's sense of place.

#### **DEGREES OF SIGNIFICANCE**

#### 1. RARITY

It possesses uncommon, rare or endangered aspects of natural or cultural heritage.

- Importance for rare, endangered or uncommon structures, landscapes or phenomena.

#### 2. REPRESENTIVITY

- It is important in demonstrating the principal characteristics of a particular class of natural or cultural places or objects.
- Importance in demonstrating the principal characteristics of a range of landscapes or environments, the attributes of which identify it as being characteristic of its class.
- Importance in demonstrating the principal characteristics of human activities (including way of life, philosophy, custom, process, land-use, function, design or technique) in the environment of the nation, province, region or locality.

The table below illustrates how a site's heritage significance is determined

Spheres of Significance	High	Medium	Low
International			
National			
Provincial			
Regional			
Local			
Specific Community			

What other similar sites may be compared to this site?

#### **Impact Statement**

#### **Assessment of Impacts**

Direct, indirect and cumulative impacts of the issues identified through the EIA phase are assessed in terms of the following criteria:

- The nature, which shall include a description of what causes the effect, what will be affected and how it will be affected.

- The extent, wherein it will be indicated whether the impact will be local (limited to the immediate area or site of development) or regional, and a value between 1 and 5 will be assigned as appropriate (with 1 being low and 5 being high):
- The duration, wherein it will be indicated whether:
  - the lifetime of the impact will be of a very short duration (0−1 years) − assigned a score of 1;
  - the lifetime of the impact will be of a short duration (2-5 years) assigned a score of 2;
  - medium-term (5–15 years) assigned a score of 3;
  - long term (> 15 years) assigned a score of 4; or
  - permanent assigned a score of 5;
- The magnitude, quantified on a scale from 0-10, where 0 is small and will have no effect on the environment, 2 is minor and will not result in an impact on processes, 4 is low and will cause a slight impact on processes, 6 is moderate and will result in processes continuing but in a modified way, 8 is high (processes are altered to the extent that they temporarily cease), and 10 is very high and results in complete destruction of patterns and permanent cessation of processes.
- The probability of occurrence, which shall describe the likelihood of the impact actually occurring. Probability will be estimated on a scale of 1–5, where 1 is very improbable (probably will not happen), 2 is improbable (some possibility, but low likelihood), 3 is probable (distinct possibility), 4 is highly probable (most likely) and 5 is definite (impact will occur regardless of any prevention measures).
- The significance, which shall be determined through a synthesis of the characteristics described above and can be assessed as low, medium or high; and
- The status, which will be described as either positive, negative or neutral.
- The degree to which the impact can be reversed.
- The degree to which the impact may cause irreplaceable loss of resources.
- The degree to which the impact can be mitigated.

The significance is calculated by combining the criteria in the following formula:

S=(E+D+M)P

S = Significance weighting

E = Extent

D = Duration

M = Magnitude

P = Probability

The significance weightings for each potential impact are as follows:

- < 30 points: Low (i.e. where this impact would not have a direct influence on the decision to develop in the area),</p>
- 30-60 points: Medium (i.e. where the impact could influence the decision to develop in the area unless it is effectively mitigated),
- > 60 points: High (i.e. where the impact must have an influence on the decision process to develop in the area).

#### **Heritage Management Planning**

#### Minimising the Impact on Archaeological Sites (as per the NHRA)

Objective 1: Minimising the impact on archaeological sites

The development of solar generation sites and associated infrastructure could impact on unidentified sites of archaeological importance.

Project Component	Solar Array, roads, power lines and construction camps
Potential Impact	Destruction of archaeological sites
Activity/Risk source	Solar array foundations, power lines and roads
Mitigation Target	Conserve archaeological sites

Mitigation: Action	Responsibility	Time Frame
No further mitigation is	N/A	N/A
required due to the low		
probability of sites occurring		
here.		

Performance Indicator	No destruction of archaeological sites
Monitoring	None

#### Minimising the impact on Burial and Grave Sites (as per the NHRA)

Objective 1: Minimising the impact on burial and grave sites

The placement of solar sites could impact on unidentified burial or grave sites

Project Component	Solar array, power lines, roads and construction camps
Potential Impact	Destruction of grave and burial sites
Activity/Risk source	Solar array and associated infrastructure
Mitigation Target	Mitigate impacts on burial or grave sites

Mitigation: Action	Responsibility	Time Frame
On uncovering a possible	Environmental control officer	Immediately
grave or burial site it is		
imperative that construction		
be ceased immediately. The		
area should be marked and a		
heritage practitioner should		
be informed immediately.		

Performance Indicator	Mitigation of burial and grave sites
Monitoring	No monitoring is required

#### Conclusion

One site for the placement of Solar Array generation plant was investigated. Due to the topographic requirements of Solar Arrays the areas are by nature flat and featureless with limited possibilities of water intrusion. Traditionally people have congregated in areas where shelter is found in some geographic feature or in areas that are elevated above the surrounding landscape. Accesses to water sources are also a deciding factor in the location of occupational sites. None of these factors were present in the areas investigated. Some dry dongas were located in some of the sites; however these are not reliable sources of water.

The area could still contain the remains of nomadic hunter/gatherer camps and some areas with suitable substrates could have been used as quarries for material to produce Stone Age tools. No such sites were however identified. We should however in this case apply the rule of *Absence of Evidence is not Evidence of Absence*.

#### **Artifacts Identified**

This area contained some poorly defined quartz stone artifacts. No cores or manufacturing amounts of flakes could be identified. It is believed that these tools are the result of alluvial relocation from a more prominent site, possibly within the river valley. The amount and composition of the finds does not warrant the site being described as a tool location site.



Figure 8. Quartz deposit in study area

Only four possible tools were discovered over an area of approximately 300m<sup>2</sup>. According to generally accepted definitions, this does not constitute a Stone Age site (G.M. Haynes, 1996). Work performed in the Duineveld project also disregarded finds of low-density quart scatters (Orton, J. 2002).



Figure 9. Poorly defined quartz tools

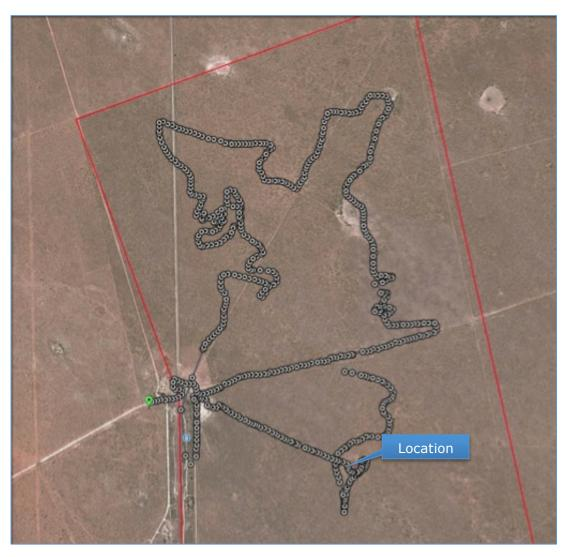


Figure 10 Location relative to track paths




Figure 11. Quartz scatter pattern

#### **References and Resources**

African World Heritage Fund (AWHF). {http://www.awhf.net/?p=722.}. Advisory body evaluation, 2010. Accessed 9 May 2012.

Beaumont, P. B. & Vogel, J. C. 1984. Spatial patterning of the Ceramic Later Stone Age in the northern Cape Province, South Africa. In: Hall, M., Avery, G.,

Beaumont, P.B. 2006d. On a Planned Extension of the Lambrechtsdrift Township, Siyanda District Municipality, Northern Cape.

Clark J. D. 1959. The prehistory of southern Africa. Harmondsworth: Penguin Books.

Deacon, J. 1984. Later Stone Age people and their descendants in southern Africa. In: Klein, R. G. (ed.)

D.F. Ellenberger and J.C. MacGregor, History of the Basotho Anicienit and Mode,-,z (London, Caxton, 1912), pp. 52-53. J.T. Brown

Engelbrecht, J. A. 1936. The Korana: an account of their customs and their history. Cape Town: Maskew Miller.

GREGORY M. HAYNES, 1996. Evaluating Flake Assemblages and Stone Tool Distributions at a Large Western Stemmed Tradition Site Near Yucca Mountain, Nevada

Jacobs J. N. 1999. Environment, Production and Social Difference in the Kalahari Thornveld, c1750-1830

Morris, A.G. 1995. The Einiqua: an analysis of the Kakamas skeletons. In Smith, A.B. (ed) 1995, *Einiqualand: studies of the Orange River frontier*. Cape Town: University of Cape Town Press.

Orton J. Patterns in Stone: The Lithic Assemblage from Dunefield Midden, Western Cape, South Africa. *The South African Archaeological Bulletin*, Vol. 57, No. 175 (Jun., 2002), pp. 31-37

Parsons, I. 2003. Lithic expressions of Later Stone Age lifeways in the Northern Cape. *South African Archaeological Bulletin* 58(177): 33-37.

Phillipson, D. W. 1977. The later prehistory of eastern and southern Africa. London: Heinemann.

Rudner, J. 1971. Ostrich egg-shell flasks and soapstone objects from the Gordonia District, north-western Cape. South African Archaeological Bulletin 26:139-142.

Wikipedia, 2012. {http://en.wikipedia.org/wiki/Kathu}. Accessed 9 May 2012. Author unknown. Wikipedia Foundation.



## Methodology Inventory

Inventory studies involve the in-field survey and recording of archaeological resources within a proposed development area. The nature and scope of this type of study is defined primarily by the results of the overview study. In the case of site-specific developments, direct implementation of an inventory study may preclude the need for an overview.

There are a number of different methodological approaches to conducting inventory studies. Therefore, the proponent, in collaboration with the archaeological consultant, must develop an inventory plan for review and approval by the SAHRA prior to implementation (*Dincause, Dena F., H. Martin Wobst, Robert J. Hasenstab and David M. Lacy 1984*).

#### **Significance Criteria**

There are several kinds of significance, including scientific, public, ethnic, historic and economic, that need to be taken into account when evaluating heritage resources. For any site, explicit criteria are used to measure these values. Checklists of criteria for evaluating pre-contact and post-contact archaeological sites are provided in Appendix B and Appendix C. These checklists are not intended to be exhaustive or inflexible. Innovative approaches to site evaluation which emphasize quantitative analysis and objectivity are encouraged. The process used to derive a measure of relative site significance must be rigorously documented, particularly the system for ranking or weighting various evaluated criteria.

Site integrity, or the degree to which a heritage site has been impaired or disturbed as a result of past land alteration, is an important consideration in evaluating site significance. In this regard, it is important to recognize that although an archaeological site has been disturbed, it may still contain important scientific information.

Heritage resources may be of scientific value in two respects. The potential to yield information which, if properly recovered, will enhance understanding of Southern African human history is one appropriate measure of scientific significance. In this respect, archaeological sites should be evaluated in terms of their potential to resolve current archaeological research problems. Scientific significance also refers to the potential for relevant contributions to other academic disciplines or to industry.

Public significance refers to the potential a site has for enhancing the public's understanding and appreciation of the past. The interpretive, educational and recreational potential of a site are valid indications of public value. Public significance criteria such as ease of access, land ownership, or scenic setting are often external to the site itself. The relevance of heritage resource data to private industry may also be interpreted as a particular kind of public significance.

Ethnic significance applies to heritage sites which have value to an ethnically distinct community or group of people. Determining the ethnic significance of an archaeological site may require consultation with persons having special knowledge of a particular site. It is essential that ethnic significance be assessed by someone properly trained in obtaining and evaluating such data.

Historic archaeological sites may relate to individuals or events that made an important, lasting contribution to the development of a particular locality or the province. Historically important sites also reflect or commemorate the historic socioeconomic character of an area. Sites having high historical value will also usually have high public value.

The economic or monetary value of a heritage site, where calculable, is also an important indication of significance. In some cases, it may be possible to project monetary benefits derived from the public's use of a heritage site as an educational or recreational facility. This may be accomplished by employing established economic evaluation methods; most of which have been developed for valuating outdoor recreation. The objective is to determine the willingness of users, including local residents and tourists, to pay for the experiences or services the site provides even though no payment is presently being made. Calculation of user benefits will normally require some study of the visitor population (Smith, L.D. 1977).

#### **Assessing Impacts**

A heritage resource impact may be broadly defined as the net change between the integrity of a heritage site with and without the proposed development. This change may be either beneficial or adverse.

Beneficial impacts occur wherever a proposed development actively protects, preserves or enhances a heritage resource. For example, development may have a beneficial effect by preventing or lessening natural site erosion. Similarly, an action may serve to preserve a site for future investigation by covering it with a protective layer of fill. In other cases, the public or economic significance of an archaeological site may be enhanced by actions which facilitate non-destructive public use. Although beneficial impacts are unlikely to occur frequently, they should be included in the assessment.

More commonly, the effects of a project on heritage sites are of an adverse nature. Adverse impacts occur under conditions that include:

- (a) destruction or alteration of all or part of a heritage site;
- (b) isolation of a site from its natural setting; and
- (c) introduction of physical, chemical or visual elements that are out-of-character with the heritage resource and its setting.

Adverse effects can be more specifically defined as direct or indirect impacts. Direct impacts are the immediately demonstrable effects of a project which can be attributed to particular land modifying actions. They are directly caused by a project or its ancillary facilities and occur at the same time and place. The immediate consequences of a project action, such as slope failure following reservoir inundation, are also considered direct impacts.

Indirect impacts result from activities other than actual project actions. Nevertheless, they are clearly induced by a project and would not occur without it. For example, project development may induce changes in land use or population density, such as increased urban and recreational development, which may indirectly impact upon heritage sites. Increased vandalism of heritage sites, resulting from improved or newly introduced access, is also considered an indirect impact. Indirect impacts are much more difficult to assess and quantify than impacts of a direct nature.

Once all project related impacts are identified, it is necessary to determine their individual level-of-effect on heritage resources. This assessment is aimed at determining the extent or degree to which future opportunities for scientific research, preservation, or public appreciation are foreclosed or otherwise adversely affected by a proposed action. Therefore, the assessment provides a reasonable indication of the relative significance or importance of

a particular impact. Normally, the assessment should follow site evaluation since it is important to know what heritage values may be adversely affected.

The assessment should include careful consideration of the following level-of-effect indicators, which are defined in Appendix D:

- magnitude
- severity
- duration
- range
- frequency
- diversity
- · cumulative effect
- rate of change

The level-of-effect assessment should be conducted and reported in a quantitative and objective fashion. The methodological approach, particularly the system of ranking level-of-effect indicators, must be rigorously documented and recommendations should be made with respect to managing uncertainties in the assessment. (Zubrow, Ezra B.A., 1984).

The study area was surveyed using standard archaeological surveying methods. The area was surveyed using directional parameters supplied by the GPS and surveyed by foot. This technique has proven to result in the maximum coverage of an area. This action is defined as;

'an archaeologist being present in the course of the carrying-out of the development works (which may include conservation works), so as to identify and protect archaeological deposits, features or objects which may be uncovered or otherwise affected by the works' (DAHGI 1999a, 28).

Standard archaeological documentation formats were employed in the description of sites. Using standard site documentation forms as comparable medium, it enabled the surveyors to evaluate the relative importance of sites found. Furthermore GPS (Global Positioning System) readings of all finds and sites were taken. This information was then plotted using a *Garmin Colorado* GPS (WGS 84- datum).

Indicators such as surface finds, plant growth anomalies, local information and topography were used in identifying sites of possible archaeological importance. Test probes were done at intervals to determine sub-surface occurrence of archaeological material. The importance of sites was assessed by comparisons with published information as well as comparative collections.

Test excavation is that form of archaeological excavation where the purpose is to establish the nature and extent of archaeological deposits and features present in a location which it is proposed to develop (though not normally to fully investigate those deposits or features) and allow an assessment to be made of the archaeological impact of the proposed development. It may also be referred to as archaeological testing' (DAHGI 1999a, 27).

'Test excavation should not be confused with, or referred to as, archaeological assessment which is the overall process of assessing the archaeological impact of development. Test excavation is one of the techniques in carrying out archaeological assessment which may also include, as appropriate, documentary research, field walking, examination of upstanding or visible features or structures, examination of aerial photographs, satellite or other remote sensing imagery, geophysical survey, and topographical assessment' (DAHGI 1999b, 18).

#### Scientific Significance

(a) Does the site contain evidence which may substantively enhance understanding of culture history, culture process, and other aspects of local and regional prehistory?

internal stratification and depth

chronologically sensitive cultural items

materials for absolute dating

association with ancient landforms

quantity and variety of tool type

distinct intra-site activity areas

tool types indicative of specific socio-economic or religious activity

cultural features such as burials, dwellings, hearths, etc.

diagnostic faunal and floral remains

exotic cultural items and materials

uniqueness or representativeness of the site

integrity of the site

(b) Does the site contain evidence which may be used for experimentation aimed at improving archaeological methods and techniques?

monitoring impacts from artificial or natural agents

site preservation or conservation experiments

data recovery experiments

sampling experiments

intra-site spatial analysis

(c) Does the site contain evidence which can make important contributions to paleoenvironmental studies?

topographical, geomorphological context

depositional character

diagnostic faunal, floral data

(d) Does the site contain evidence which can contribute to other scientific disciplines such as hydrology, geomorphology, pedology, meteorology, zoology, botany, forensic medicine, and environmental hazards research, or to industry including forestry and commercial fisheries?

Public Significance

(a) Does the site have potential for public use in an interpretive, educational or recreational capacity?

integrity of the site

technical and economic feasibility of restoration and development for public use

visibility of cultural features and their ability to be easily interpreted

accessibility to the public

opportunities for protection against vandalism representativeness and uniqueness of the site aesthetics of the local setting proximity to established recreation areas present and potential land use land ownership and administration legal and jurisdictional status local community attitude toward development

(b) Does the site receive visitation or use by tourists, local residents or school groups?

#### Ethnic Significance

(a) Does the site presently have traditional, social or religious importance to a particular group or community?

ethnographic or ethno-historic reference

documented local community recognition or, and concern for, the site

#### Economic Significance

(a) What value of user-benefits may be placed on the site?

visitors' willingness-to-pay

visitors' travel costs

#### Scientific Significance

- (a) Does the site contain evidence which may substantively enhance understanding of historic patterns of settlement and land use in a particular locality, regional or larger area?
- (b) Does the site contain evidence which can make important contributions to other scientific disciplines or industry?

#### Historic Significance

- (a) Is the site associated with the early exploration, settlement, land use, or other aspect of southern Africa's cultural development?
- (b) Is the site associated with the life or activities of a particular historic figure, group, organization, or institution that has made a significant contribution to, or impact on, the community, province or nation?
- (c) Is the site associated with a particular historic event whether cultural, economic, military, religious, social or political that has made a significant contribution to, or impact on, the community, province or nation?
- (d) Is the site associated with a traditional recurring event in the history of the community, province, or nation, such as an annual celebration?

#### Public Significance

(a) Does the site have potential for public use in an interpretive, educational or recreational capacity?

visibility and accessibility to the public

ability of the site to be easily interpreted

opportunities for protection against vandalism

economic and engineering feasibility of reconstruction, restoration and maintenance

representativeness and uniqueness of the site

proximity to established recreation areas

compatibility with surrounding zoning regulations or land use

land ownership and administration

local community attitude toward site preservation, development or destruction present use of site

(b) Does the site receive visitation or use by tourists, local residents or school groups?

#### Ethnic Significance

(a) Does the site presently have traditional, social or religious importance to a particular group or community?

#### **Economic Significance**

(a) What value of user-benefits may be placed on the site?

visitors' willingness-to-pay

visitors' travel costs

Integrity and Condition

- (a) Does the site occupy its original location?
- (b) Has the site undergone structural alterations? If so, to what degree has the site maintained its original structure?
- (c) Does the original site retain most of its original materials?
- (d) Has the site been disturbed by either natural or artificial means?

#### Other

- (a) Is the site a commonly acknowledged landmark?
- (b) Does, or could, the site contribute to a sense of continuity or identity either alone or in conjunction with similar sites in the vicinity?
- (c) Is the site a good typical example of an early structure or device commonly used for a specific purpose throughout an area or period of time?
- (d) Is the site representative of a particular architectural style or pattern?

Indicators of Impact Severity

#### Magnitude

The amount of physical alteration or destruction which can be expected. The resultant loss of heritage value is measured either in amount or degree of disturbance.

#### Severity

The irreversibility of an impact. Adverse impacts which result in a totally irreversible and irretrievable loss of heritage value are of the highest severity.

#### **Duration**

The length of time an adverse impact persists. Impacts may have short-term or temporary effects, or conversely, more persistent, long-term effects on heritage sites.

#### Range

The spatial distribution, whether widespread or site-specific, of an adverse impact.

#### Frequency

The number of times an impact can be expected. For example, an adverse impact of variable magnitude and severity may occur only once. An impact such as that resulting from cultivation may be of recurring or on-going nature.

#### **Diversity**

The number of different kinds of project-related actions expected to affect a heritage site.

#### **Cumulative Effect**

A progressive alteration or destruction of a site owing to the repetitive nature of one or more impacts.

#### Rate of Change

The rate at which an impact will effectively alter the integrity or physical condition of a heritage site. Although an important level-of-effect indicator, it is often difficult to estimate. Rate of change is normally assessed during or following project construction.