DESKTOP HIA FOR THE PROPOSED SUBDIVISION OF ERF 212 EDGLEY, KZN

FOR MR WALTER CHAMANE DATE: 19 MAY 2023

By Gavin Anderson
Umlando: Archaeological Surveys and Heritage
Management

PO Box 10153, Meerensee, 3901

Phone: 035-7531785 Cell: 0836585362

umlando@gmail.com



INDEMNITY AND CONDITIONS RELATING TO THIS REPORT

The findings, results, observations, conclusions and recommendations given in this report are based on the author's best scientific and professional knowledge as well as available information. The report is based on survey and assessment techniques which are limited by time and budgetary constraints relevant to the type and level of investigation undertaken. Umlando reserves the right to modify aspects of the report including the recommendations if and when new information becomes available from ongoing research or further work in this field or pertaining to this investigation.

Although Umlando exercises due care and diligence in rendering services and preparing documents Umlando accepts no liability, and the client, by receiving this document, indemnifies Umlando against all actions, claims, demands, losses, liabilities, costs, damages and expenses arising from or in connection with services rendered, directly or indirectly by Umlando and by the use of the information contained in this document.

This report must not be altered or added to without the prior written consent of the author. This also refers to electronic copies of this report which are supplied for the purposes of inclusion as part of other reports, including main reports. Similarly, any recommendations, statements or conclusions drawn from or based on this report must make reference to this report. If these form part of a main report relating to this investigation or report, this report must be included in its entirety as an appendix or separate section to the main report.

COPYRIGHT

Copyright on all documents, drawings and records, whether manually or electronically produced, which form part of the submission and any subsequent report or project document, shall vest in Umlando.

The client, on acceptance of any submission by Umlando and on condition that the client pays to Umlando the full price for the work as agreed, shall be entitled to use for its own benefit:

- The results of the project;
- The technology described in any report; and
- Recommendations delivered to the client.

Should the applicant wish to utilise any part of, or the entire report, for a project other than the subject project, permission must be obtained from Umlando to do so. This will ensure validation of the suitability and relevance of this report on an alternative project.

TABLE OF CONTENT

INTRODUCTION	5
KWAZULU NATAL AMAFA AND RESEARCH INSTITUTE, ACT 05, 2018,	
METHOD	14
Defining significance	15
RESULTS	
DESKTOP STUDY	18
MITIGATION	
CONCLUSION	
REFERENCES	
EXPERIENCE OF THE HERITAGE CONSULTANT	
DECLARATION OF INDEPENDENCE	
APPENDIX A	27
AFFIDAVITS REGARDING THE GRAVES	27
TABLE OF FIGURES	
FIG. 1 GENERAL LOCATION OF THE PROPOSED DEVELOPMENT	
FIG. 2: AERIAL OVERVIEW OF THE PROPOSED DEVELOPMENT	7
FIG. 3: TOPOGRAPHICAL MAP OF THE PROPOSED DEVELOPMENT (2000)	
FIG. 4: SCENIC VIEWS OF THE STUDY AREA: PROPSOED SUB A	
FIG. 5: SCENIC VIEWS OF THE STUDY AREA: PROPSOED SUB B	
TABLE 1: SAHRA GRADINGS FOR HERITAGE SITES	
FIG. 6: LOCATION OF KNOWN HERITAGE SITES IN THE GENERAL AREA	
FIG. 7: LOCATION OF THE STUDY AREA IN 1937	
FIG. 8: 1968 TOPOGRAPHICAL MAP OF THE STUDY AREA	
FIG. 9: STUDY AREA IN 2010	
FIG. 10: PALAEONTOLOGICAL SENSITIVITY MAP	

Abbreviations

EIA	Early Iron Age
ESA	Early Stone Age
HIA	Heritage Impact Assessment
HP	Historical Period
IIA	Indeterminate Iron Age
ISA	Indeterminate Stone Age
KZNARI	KwaZulu-Natal Amafa & Research Institute
LIA	Late Iron Age
LSA	Late Stone Age
MSA	Middle Stone Age
PIA	Palaeontological Impact Assessment
SAHRA	South African Heritage Resources Agency

INTRODUCTION

The land development application that is being submitted to the eThekwini Municipality is for the Subdivision of Erf 212 Edgley located along Magaba Road and/or 74020 TRK, under the suburb of Dlwembe, district of Ilanga, eNtshongweni broader area in the Outer West Region of the eThekwini Municipality. The landowner desires to separate the residential developments from the Church and the Church to have its own title deed. Therefore, proposal is to subdivide Erf 212 Edgley to form Sub A of Erf 212 Edgley, Sub B of Erf 212 Edgley, Sub C of Erf 212 Edgley and Special consent for a Place of Public Worship on proposed Sub B of Erf 212 Edgley.

The initial submission was rejected by KZNARI as more information was required. Umlando advised the applicant on what was required and undertook a desktop study of the proposed subdivision. Figures 1 – 4 show the location of the development.

erf 212 Edgley HIA desktop Umlando 25/05/2023

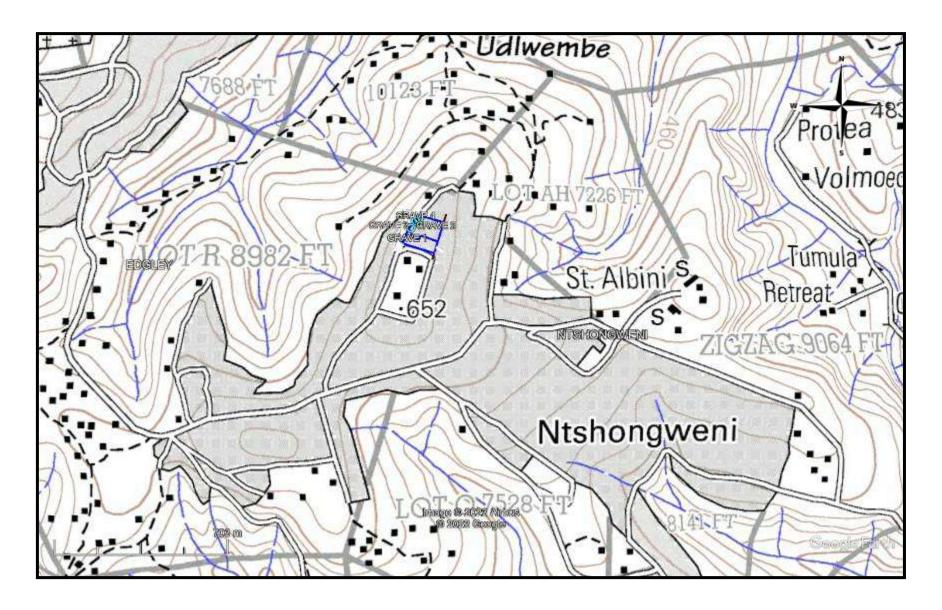
FIG. 1 GENERAL LOCATION OF THE PROPOSED DEVELOPMENT



FIG. 2: AERIAL OVERVIEW OF THE PROPOSED DEVELOPMENT



FIG. 3: TOPOGRAPHICAL MAP OF THE PROPOSED DEVELOPMENT (2000)¹



¹2930DC 2000 Hammarsdale

FIG. 4: SCENIC VIEWS OF THE STUDY AREA: PROPSOED SUB A




FIG. 5: SCENIC VIEWS OF THE STUDY AREA: PROPSOED SUB B













KWAZULU NATAL AMAFA AND RESEARCH INSTITUTE, ACT 05, 2018,

The KwaZulu Natal Amafa And Research Institute, Act 05, 2018, Chapter 8 (pp 29 – 32) defines heritage resources.

"General protection: Structures.

37.(1)(a)No structure which is, or which may reasonably be expected to be older than 60 years, may be demolished, altered or added to without the prior written approval of the Institute having been obtained on written application to the Council.

(b)Where the Institute does not grant approval, the Institute must consider special protection in terms of sections 38, 39, 40, 41 and 43 of Chapter 9.

The Institute may, by notice in the *Gazette*, exempt—

- (a) A defined geographical area; or
- (b) defined categories of sites within a defined geographical area, from the provisions of subsection where the Institute is satisfied that heritage resources falling in the defined geographical area or category have been identified and are adequately protected in terms of sections 38, 39, 40, 41 and 43 of Chapter 9.
- (3) A notice referred to in subsection (2) may, by notice in the *Gazette*, be amended or withdrawn by the Council.

General protection: Graves of victims of conflict.

- 38. No person may damage, alter, exhume, or remove from its original position
 - (a) the grave of a victim of conflict;
 - (b) a cemetery made up of such graves; or
 - (c) any part of a cemetery containing such graves, without the prior written approval of the Institute having been obtained on written application to the Council.

General protection: Informal and private burial grounds

39.(1) or burial ground older than 60 years, or deemed to be of heritage significance by a heritage authority -

- (a) not otherwise protected by this Act; and
- (b) not located in a formal cemetery managed or administered by a local authority, may be damaged, altered, exhumed, removed from its original position, or otherwise disturbed without the prior written approval of the Institute having been obtained on written application to the Council.

The Institute may only issue written approval once the Institute is satisfied that—

- (a) the applicant has made a concerted effort to consult with communities and individuals who by tradition may have an interest in the grave; and
- (b) the applicant and the relevant communities or individuals have reached agreement regarding the grave.

General protection: Battlefield sites, archaeological sites, rock art sites, palaeontological sites, historic fortifications, meteorite or meteorite impact sites.—

- 40 (1) No person may destroy, damage, excavate, alter, write or draw upon, or otherwise disturb any battlefield site, archaeological site, rock art site, palaeontological site, historic fortification, meteorite or meteorite impact site without the prior written approval of the Institute having been obtained on written application to the Council.
- (2) Upon discovery of archaeological or palaeontological material or a meteorite by any person, all activity or operations in the general vicinity of such material or meteorite must cease forthwith and a person who made the discovery must submit a written report to the Institute without delay.
- (3) The Institute may, after consultation with an owner or controlling authority, by way of written notice served on the owner or controlling authority, prohibit any activity considered by the Institute to be inappropriate within 50 metres of a rock art site.
- (4) No person may exhume, remove from its original position or otherwise disturb, damage, destroy, own or collect any object or material associated with any battlefield site, archaeological site, rock art site, palaeontological site,

historic fortification, meteorite or meteorite impact site without the prior written approval of the Institute having been obtained on written application to the Council.

- (5) No person may bring any equipment which assists in the detection of metals and archaeological and palaeontological objects and material, or excavation equipment onto any battlefield site, archaeological site, rock art site, palaeontological site, historic fortification, or meteorite impact site, or use similar detection or excavation equipment for the recovery of meteorites, without the prior written approval of the Institute having been obtained on written application to the Council.
- (6)(a) The ownership of any object or material associated with any battlefield site, archaeological site, rock art site, palaeontological site, historic fortification, meteorite or meteorite impact site, on discovery, vests in the Provincial Government and the Institute is regarded as the custodian on behalf of the Provincial Government.
- (b) The Institute may establish and maintain a provincial repository or repositories for the safekeeping or display of —
 - (i) archaeological objects;
 - (ii) palaeontological material;
 - (iii) ecofacts;
 - (iv) objects related to battlefield sites;
 - (v) material cultural artefacts; or
 - (vi) meteorites,
- (7) The Institute may, subject to such conditions as the Institute may determine, loan any object or material referred to in subsection (6) to a national or provincial museum or institution.
- (8) No person may, without the prior written approval of the Institute having been obtained on written application to the Institute, trade in, export or attempt to export from the Province ~
 - (a) any category of archaeological object;

- (b) any palaeontological material;
- (c) any ecofact;
- (d) any object which may reasonably be regarded as having been recovered from a battlefield site;
- (e) any material cultural artefact; or
- (f) any meteorite.
- (9)(a) A person or institution in possession of an object or material, referred to in paragraphs (a) ~(f) of subsection (8), must submit full particulars of such object or material, including such information as may be prescribed, to the Institute.
- (b) An object or material referred to in paragraph (a) must, subject to paragraph
- (c) and the directives of the Institute, remain under the control of the person or institution submitting the particulars thereof.
- (c) The ownership of any object or material referred to in paragraph (a) vests in the Provincial Government and the Institute is regarded as the custodian on behalf of the Provincial Government."

METHOD

The method for Heritage assessment consists of several steps.

The first step forms part of the desktop assessment. Here we would consult the database that has been collated by Umlando. This databases contains archaeological site locations and basic information from several provinces (information from Umlando surveys and some colleagues), most of the national and provincial monuments battlefields in Southern Africa and (http://www.vuvuzela.com/googleearth/monuments.html) and cemeteries southern Africa (information supplied by the Genealogical Society of Southern Africa). We use 1st and 2nd edition 1:50 000 topographical and 1937 aerial photographs where available, to assist in general location and dating of buildings and/or graves. The database is in Google Earth format and thus used as a quick reference when undertaking desktop studies. Where required we would consult with a local data recording centre, however these tend to be fragmented between different institutions and areas and thus difficult to access at times. We also consult with an historical architect, palaeontologist, and an historian where necessary.

The survey results will define the significance of each recorded site, as well as a management plan.

All sites are grouped according to low, medium, and high significance for the purpose of this report. Sites of low significance have no diagnostic artefacts or features. Sites of medium significance have diagnostic artefacts or features and these sites tend to be sampled. Sampling includes the collection of artefacts for future analysis. All diagnostic pottery, such as rims, lips, and decorated sherds are sampled, while bone, stone, and shell are mostly noted. Sampling usually occurs on most sites. Sites of high significance are excavated and/or extensively sampled. Those sites that are extensively sampled have high research potential, yet poor preservation of features.

Defining significance

Heritage sites vary according to significance and several different criteria relate to each type of site. However, there are several criteria that allow for a general significance rating of archaeological sites.

These criteria are:

1. State of preservation of:

- 1.1. Organic remains:
- 1.1.1. Faunal
- 1.1.2. Botanical
- 1.2. Rock art
- 1.3. Walling
- 1.4. Presence of a cultural deposit
- 1.5. Features:

- 1.5.1. Ash Features
- 1.5.2. Graves
- 1.5.3. Middens
- 1.5.4. Cattle byres
- 1.5.5. Bedding and ash complexes

2. Spatial arrangements:

- 2.1. Internal housing arrangements
- 2.2. Intra-site settlement patterns
- 2.3. Inter-site settlement patterns

3. Features of the site:

- 3.1. Are there any unusual, unique or rare artefacts or images at the site?
 - 3.2. Is it a type site?
- 3.3. Does the site have a very good example of a specific time period, feature, or artefact?

4. Research:

- 4.1. Providing information on current research projects
- 4.2. Salvaging information for potential future research projects

5. Inter- and intra-site variability

- 5.1. Can this particular site yield information regarding intra-site variability, i.e. spatial relationships between various features and artefacts?
- 5.2. Can this particular site yield information about a community's social relationships within itself, or between other communities?

6. Archaeological Experience:

6.1. The personal experience and expertise of the CRM practitioner should not be ignored. Experience can indicate sites that have potentially significant aspects, but need to be tested prior to any conclusions.

7. Educational:

- 7.1. Does the site have the potential to be used as an educational instrument?
 - 7.2. Does the site have the potential to become a tourist attraction?

7.3. The educational value of a site can only be fully determined after initial test-pit excavations and/or full excavations.

8. Other Heritage Significance:

- 8.1. Palaeontological sites
- 8.2. Historical buildings
- 8.3. Battlefields and general Anglo-Zulu and Anglo-Boer sites
- 8.4. Graves and/or community cemeteries
- 8.5. Living Heritage Sites
- 8.6. Cultural Landscapes, that includes old trees, hills, mountains, rivers, etc related to cultural or historical experiences.

The more a site can fulfill the above criteria, the more significant it becomes. Test-pit excavations are used to test the full potential of an archaeological deposit. This occurs in Phase 2. These test-pit excavations may require further excavations if the site is of significance (Phase 3). Sites may also be mapped and/or have artefacts sampled as a form of mitigation. Sampling normally occurs when the artefacts may be good examples of their type, but are not in a primary archaeological context. Mapping records the spatial relationship between features and artefacts. Table 1 lists the grading system.

TABLE 1: SAHRA GRADINGS FOR HERITAGE SITES

SITE SIGNIFICANCE	FIELD RATING	GRADE	RECOMMENDED MITIGATION
High Significance	National Significance	Grade 1	Site conservation / Site development
High Significance	Provincial Significance	Grade 2	Site conservation / Site development
High Significance	Local Significance	Grade 3A / 3B	
High / Medium Significance	Generally Protected A		Site conservation or mitigation prior to development / destruction
Medium Significance	Generally Protected B		Site conservation or mitigation / test excavation / systematic sampling / monitoring prior to or during development / destruction
Low Significance	Generally Protected C		On-site sampling monitoring or no archaeological mitigation required prior to or during development / destruction

RESULTS

DESKTOP STUDY

The desktop study consisted of analysing various maps for evidence of prior habitation in the study area, as well as for previous archaeological surveys. There are no known heritage surveys near the study area.

The general area has a low concentration of archaeological sites, and few are expected in the study area.

The 1937 aerial photograph indicates that there are no settlements within the study area (fig. 7). There study area is agricultural fields with settlements occurring over 100m away from it. Any site that could have occurred in the study area would have been destroyed by ploughing activity.

The 1968 1:50 000 topographical map indicates that there is one building within the proposed Sub A division (fig. 8). However, the 2010 Google Earth map indicates that that house has been replaced with a new house, and this in turn was replaced a few years later (fig. 2). Thus, the 1968 structure has been demolished and replaced.

The graves are 13m to 63m from the proposed property boundary and buffered by existing structures.

There are no *in tact* heritage sites within the footprint.


The area is of no palaeontological significance.

erf 212 Edgley HIA desktop Umlando 25/05/2023

FIG. 6: LOCATION OF KNOWN HERITAGE SITES IN THE GENERAL AREA



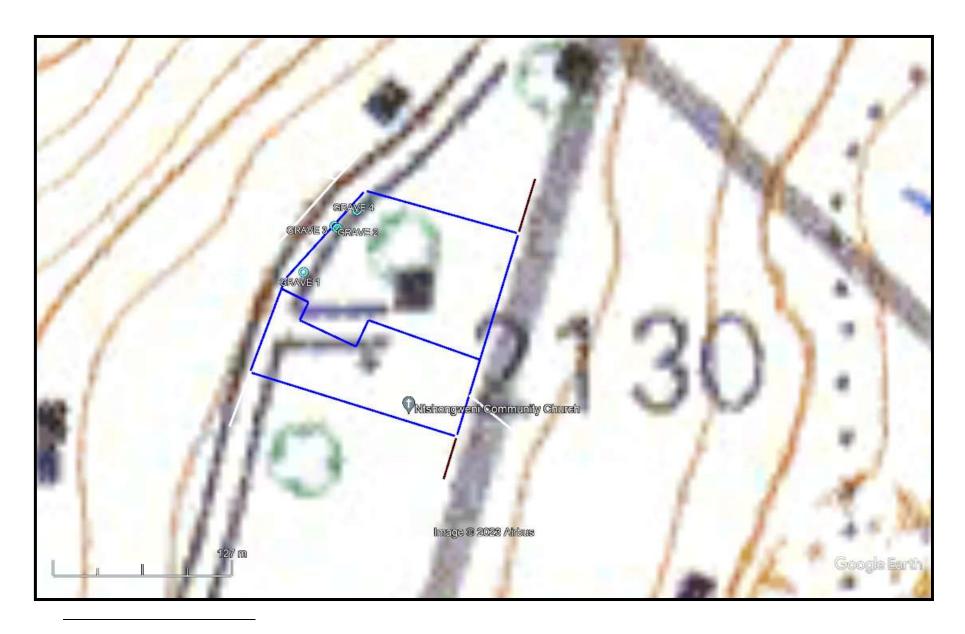
FIG. 7: LOCATION OF THE STUDY AREA IN 1937²



² 117B_024_39296

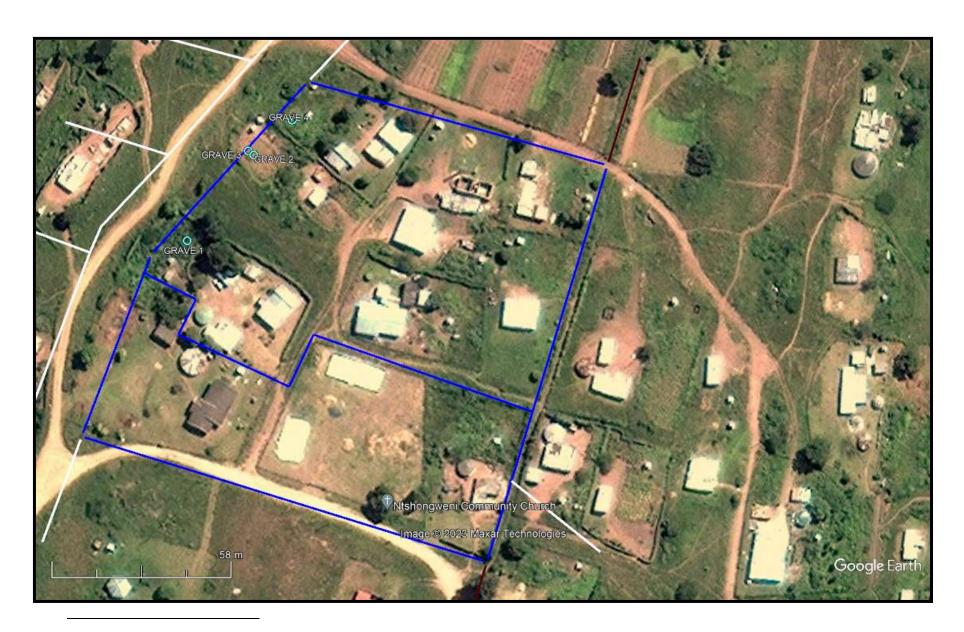
erf 212 Edgley HIA desktop Umlando 25/05/2023

FIG. 8: 1968 TOPOGRAPHICAL MAP OF THE STUDY AREA 3



³ 2930DC 2000 Hammarsdale

FIG. 9: STUDY AREA IN 2010⁴



⁴/Google Earth image 2010

PALAEONTOLOGICAL SENSITIVITY

The subdivision is in an area of low/no palaeontological sensitivity (fig. 10). No further mitigation is required

FIG. 10: PALAEONTOLOGICAL SENSITIVITY MAP



COLOUR	SENSITIVITY	REQUIRED ACTION
RED	VERY HIGH	field assessment and protocol for finds is required
ORANGE/YELLOW	HIGH	desktop study is required and based on the outcome of the desktop study, a field assessment is likely
GREEN	MODERATE	desktop study is required
BLUE	LOW	no palaeontological studies are required however a protocol for finds is required
GREY	INSIGNIFICANT/ZERO	no palaeontological studies are required
WHITE/CLEAR	UNKNOWN	these areas will require a minimum of a desktop study. As more information comes to light, SAHRA will continue to populate the map.

No fieldwork was undertaken, as it is a very clear that no heritage sites occur within the Erf, apart from the graves (fig. 11)). The graves occur within the proposed Sub A of Erf 212 and will not be affected. There are signed affidavits for this.

FIG. 11: GRAVES IN SUB A OF ERF 212







MITIGATION

No further mitigation is required since the graves will not be affected. There is a very low chance of any archaeological site occurring within the study area.

The living descendents related to the graves have signed affidavits stating they have no objections to the subdivision.

CONCLUSION

A desktop heritage survey was undertaken for the proposed subdivision of Erf 212 Edgley. The desktop noted that there are recent, i.e. least 60 years, graves in the proposed Sub A of the division. These graves will not be affected and there are signed affidavits regarding this.

The desktop study noted that there is a low chance of archaeological and a heritage site occurring with the study area since it has been under agricultural activity since the 1930s.

No further mitigation is required.

REFERENCES

Maps:

2930DC Hammarsdale 1968, 2002 117B_024_39296

Database

KZN Museum SAHRA Umlando

EXPERIENCE OF THE HERITAGE CONSULTANT

Gavin Anderson has a M. Phil (in archaeology and social psychology) degree from the University of Cape Town. Gavin has been working as a professional archaeologist and heritage impact assessor since 1995. He joined the Association of Professional Archaeologists of Southern Africa in 1998 when it was formed. Gavin is rated as a Principle Investigator with expertise status in Rock Art, Stone Age and Iron Age studies. In addition to this, he was worked on both West and East Coast shell middens, Anglo-Boer War sites, and Historical Period sites.

DECLARATION OF INDEPENDENCE

I, Gavin Anderson, declare that I am an independent specialist consultant and have no financial, personal or other interest in the proposed development, nor the developers or any of their subsidiaries, apart from fair remuneration for work performed in the delivery of heritage assessment services. There are no circumstances that compromise the objectivity of my performing such work.

Gavin Anderson

Archaeologist/Heritage Impact Assessor

erf 212 Edgley HIA desktop Umlando 25/05/2023

APPENDIX A AFFIDAVITS REGARDING THE GRAVES

AFFIDAVIT RELATING TO THE GRAVES LOCATED ON ERF 212, EDGELY

Bernad Neumolo BOOLOSSPPTORS, owner/ren	ter/lessee of the proposed Sub A of Erf 212, hereby
declare that I am directly related to the deceased bur	ried at Grave I am related to the deceased as
I confirm that I have no objection to the subdivision a	and that the graves will not be affected.
I confirm that Mr Walter Chamane has approached m	ne directly requesting the above information
Signed by: (name) Beneral Signed at: #Showsweri	witness: Nacy Namedo
Commissioner of Oath:	THIS IS A COPY OF THE ORIGINAL DOCUMENT CERTIFIED BY THE
Signed by: (name) WALFER CHAMANS Signed at: **TRUONGWSN: Stam	COMMISSIONER OF OATHS REV/PASTOR WALTER M. CHAMANE B.D.NO. 50461
Signed at: 178401640SnL Stam	p: DATE:



AFFIDAVIT RELATING TO THE GRAVES LOCATED ON ERF 212, EDGELY

I, VICTORIA N. MADIRUKO , owner/renter/lessee of the proposed Sub A of Erf 212, hereby declare that I am directly related to the deceased buried at Grave 2/3... I am related to the deceased as the DOUGHTER

I confirm that I have no objection to the subdivision and that the graves will not be affected.

I confirm that Mr Walter Chamane has approached me directly requesting the above information

Signed by: (name) VI STORIA MAZIBULO

VH Mazibuko

Signed at: MTCHOrough

WITNESS: KHAYELIHLE CHAMANE

N ISHONGWEN

Commissioner of Oath:

Signed by: (name) WALTER CHAMARE

Signed at: MT8601GW61

Stamp:

ORIGINAL DOCUMENT
CERTIFIED BY THE
COMMISSIONER OF OATHS
REV/PASTOR WALTER M. CHAMANE

DATE:

SIGN



	r/lessee of the proposed Sub A of Erf 212, hereby
declare that I am directly colated to the deceased burie the Grand Son	
I confirm that I have no objection to the subdivision and	d that the graves will not be affected.
I confirm that Mr Walter Chamane has approached me	directly requesting the above information
Signed by: (name) Nutrato Nycobo	Witness: Signesinle Chamone. Branges Misnorgaeni
Commissioner of Oath: Signed by: (name) WALTE CHAMANE Signed at: MRHONGWON' Stamp	THIS IS A COPY OF THE ORIGINAL DOCUMENT CERTIFIED BY THE COMMISSIONER OF OATHS REV/PASTOR WALTER M. CHAMANE B.D.NO. 50461

