DRAFT BASIC ASSESSMENT REPORT DIAMOND (ALLUVIAL) PROSPECTING RIGHT APPLICATION ON PORTION 3 OF ZOUTPAN 471 RD, PORTION 5 ROODELAAGTE 476 RD AND RE OF FARM HEIDONS 335 RD

IN THE NAMAKWALAND DISTRICT, NORTHERN CAPE PROVINCE.

DMR REFERENCE: NC 30/5/1/1/2/12540 PR





mineral resources

Department: Mineral Resources **REPUBLIC OF SOUTH AFRICA**

DRAFT BASIC ASSESSMENT REPORT AND ENVIRONMENTAL MANAGEMENT PROGRAMME REPORT

SUBMITTED FOR ENVIRONMENTAL AUTHORIZATIONS IN TERMS OF THE NATIONAL ENVIRONMENTAL MANAGEMENT ACT, 1998 AND THE NATIONAL ENVIRONMENTAL MANAGEMENT WASTE ACT, 2008 IN RESPECT OF LISTED ACTIVITIES THAT HAVE BEEN TRIGGERED BY APPLICATIONS IN TERMS OF THE MINERAL AND PETROLEUM RESOURCES DEVELOPMENT ACT, 2002 (MPRDA) (AS AMENDED).

NAME OF APPLICANT: Sinethobeka Projects (Pty) Ltd

TEL NO:

FAX NO: N/A
POSTAL ADDRESS:

PHYSICAL ADDRESS: 1726 Midstream Ext 20 | 19 Simpson Crescent | Midfield | 1692

FILE REFERENCE NUMBER SAMRAD: NC 30/5/1/1/2/12540PR COMPILED BY: LUSHIKA SERVICES (PTY) LTD DATE: September 2020

IMPORTANT NOTICE

In terms of the Mineral and Petroleum Resources Development Act (Act 28 of 2002 as amended), the Minister must grant a prospecting or mining right if among others the mining "will not result in unacceptable pollution, ecological degradation or damage to the environment".

Unless an Environmental Authorisation can be granted following the evaluation of an Environmental Impact Assessment and an Environmental Management Programme report in terms of the National Environmental Management Act (Act 107 of 1998) (NEMA), it cannot be concluded that the said activities will not result in unacceptable pollution, ecological degradation or damage to the environment.

In terms of section 16(3) (b) of the EIA Regulations, 2014, any report submitted as part of an application must be prepared in a format that may be determined by the Competent Authority and in terms of section 17 (1) (c) the competent Authority must check whether the application has taken into account any minimum requirements applicable or instructions or guidance provided by the competent authority to the submission of applications.

It is therefore an instruction that the prescribed reports required in respect of applications for an environmental authorization for listed activities triggered by an application for a right or a permit are submitted in the exact format of, and provide all the information required in terms of, this template. Furthermore please be advised that failure to submit the information required in the format provided in this template will be regarded as a failure to meet the requirements of the Regulation and will lead to the Environmental Authorisation being refused.

It is furthermore an instruction that the Environmental Assessment Practitioner must process and interpret his/her research and analysis and use the findings thereof to compile the information required herein. (Unprocessed supporting information may be attached as appendices). The EAP must ensure that the information required is placed correctly in the relevant sections of the Report, in the order, and under the provided headings as set out below, and ensure that the report is not cluttered with un-interpreted information and that it unambiguously represents the interpretation of the applicant.

OBJECTIVE OF THE BASIC ASSESSMENT PROCESS

The objective of the basic assessment process is to, through a consultative process-

- (a) determine the policy and legislative context within which the proposed activity is located and how the activity complies with and responds to the policy and legislative context;
- (b) identify the alternatives considered, including the activity, location, and technology alternatives;
- (c) describe the need and desirability of the proposed alternatives,
- (d) through the undertaking of an impact and risk assessment process inclusive of cumulative impacts which focused on determining the geographical, physical, biological, social, economic, heritage, and cultural sensitivity of the sites and locations within sites and the risk of impact of the proposed activity and technology alternatives on the these aspects to determine:
- (i) The nature, significance, consequence, extent, duration, and probability of the impacts occurring to; and

(ii) The degree to which these impacts—

(aa) can be reversed;

(bb) may cause irreplaceable loss of resources; and

(cc) can be managed, avoided or mitigated;

(e) Through a ranking of the site sensitivities and possible impacts the activity and technology alternatives will impose on the sites and location identified through the life of the activity to—

- (i) Identify and motivate a preferred site, activity and technology alternative;
- (ii) Identify suitable measures to manage, avoid or mitigate identified impacts; and
- (iii) Identify residual risks that need to be managed and monitored.

EXECUTIVE SUMMARY

Sinethobeka Projects (Pty) Ltd has applied for an Environmental Authorisation for the proposed prospecting activities for Diamond on Farm Zoutpan 471 Portion 3, Roodelaagte 476 Portion 5, and Heidons 335 Remainder: situated within Administrative District Namaqualand Northern Cape.

The application has been lodged in terms of Regulation 16 of the National Environmental Management Act (Act 107 of 1998) (NEMA): Environmental Impact Assessment (EIA) Regulations, 2014 and Section 16 of the Mineral and Petroleum Resources Development Act, 2002 (Act 28 of 2002). In terms of the NEMA (Act 107 of 1998). EIA regulations of 2014 (amended April 2017), the proposed prospecting activity triggers Activity 20 and 22 of Listing Notice 1 GNR 327 and the applicant cannot proceed without an Environmental Authorisation.

Lushika Services (Pty) Ltd has been appointed by Sinethobeka Projects (Pty) Ltd as an independent environmental assessment practitioner (EAP) to undertake the Environmental Impact Assessment for the proposed prospecting right project. The purpose of the study is to identify and assess all the possible impacts that may arise from the implementation of the proposed project and also to find the most effective way of enhancing environmental benefits and mitigating potential impacts to encourage sustainable development in the area.

The proposed prospecting activities will be undertaken over a period of five (5) years and the activities will be conducted in progressive phases which include Non-invasive and invasive methods. The Non-invasive method will include desktop studies and geological mapping, whereas Invasive methods will include drilling and sampling.

The potential risks and key issues identified were based on consultation with I&APs, internal process based on similar projects and the current state of the environment of the site. A description of the biophysical and social environment is included in the report, to ensure that all potential risks and issues are taken into consideration in all phases of the proposed project. A brief description of the potential aspects that will be impacted include the following:

- Air quality
- Fauna
- Flora
- Waste
- Ground water
- Geology
- Soils
- Cultural and Heritage
- Socio-economic

This document DRAFT BASIC ASSESSMENT REPORT (DBAR) and the Environmental Management Programme (EMPr), was compiled in terms of the EIA Regulations of 2014 (amended, April 2017).

Та	ble of (Conte	ents		
1 CONTACT PERSON AND CORRESPONDENCE ADDRESS					
	1.1	Deta	ails of1		
	1.1.1	1	Details of the EAP1		
	1.1.2	2	Expertise of the EAP1		
2	LOC	ΑΤΙΟ	N OF THE OVERALL ACTIVITY		
	2.1	LOC	ALITY MAP1		
3	DES	CRIPT	FION OF THE SCOPE OF THE PROPOSED OVERALL ACTIVITY		
4	LIST	ED AI	ND SPECIFIED ACTIVITIES		
5	DES	CRIPT	FION OF THE ACTIVITIES TO BE UNDERTAKEN		
6	POL	ICY A	ND LEGISLATIVE CONTEXT4		
7			D DESIRABILITY OF THE PROPOSED ACTIVITIES		
8			FION FOR THE OVERALL PREFERRED SITE, ACTIVITIES AND TECHNOLOGY ALTERNATIVE		
9			CRIPTION OF THE PROCESS FOLLOWED TO REACH THE PROPOSED PREFERRED ALTERNATIVES		
			ITE		
	9.1	Deta	ails of the development footprint alternatives considered7		
	9.1.3	1	Property on which or location where it is proposed to undertake the activity7		
	9.1.2	2	Type of activity to be undertaken7		
	9.1.3	3	Design or layout of the activity8		
	9.1.4	4	Technology to be used in the activity8		
	9.1.	5	Operational aspects of the activity8		
	9.1.0	6	Option of not implementing the activity9		
10	DET	AILS	OF THE PUBLIC PARTICIPATION PROCESS FOLLOWED9		
	10.1	Sum	mary of issues raised by I&APs 11		
11	BAS	ELINE	E ENVIRONMENT		
	11.1	Clim	nate		
	11.1	1	Temperature		
	11.1	2	Rainfall12		
	11.1	3	Frost Frequency		
	11.2	Тор	ography13		
	11.3	Geo	logy		
	11.4	Soil.			
	11.5	Biod	liversity16		

	11.5	5.1	Vegetation	16
	11.5	5.2	Avifauna	18
	11.5	5.3	Critical Biodiversity	18
	11.5	5.4	Protected Areas	19
1	1.6	Hydi	rology	19
1	1.7	Cult	ural Heritage	20
1	1.8	Soci	o-economy	20
	11.8	8.1	Spatial context	20
1	1.9	Desc	cription of specific environmental features and infrastructure on the site.	22
12	IMP	ACTS	AND RISKS IDENTIFIED	22
	2.1 Juratio		hodology used in determining and ranking the nature, significance, consequences, extend displaying the potential environmental impacts and risks	
	12.2 Ilterna		positive and negative impacts that the proposed activity (in terms of the initial site layout) a will have on the environment and the community that may be affected	
1	2.3	The	possible mitigation measures that could be applied and the level of risk	27
1	2.4	Mot	ivation where no alternative sites were considered	27
1	2.5	State	ement motivating the alternative development location within the overall site.	27
	2.6 ctivity		description of the process undertaken to identify, assess and rank the impacts and risks t impose on the preferred site.	
13	ASSI	ESSM	ENT OF EACH IDENTIFIED POTENTIALLY SIGNIFICANT IMPACT AND RISK	29
1	3.1	Envi	ronmental impact statement	33
	13.1	.1	Summary of the key findings of the environmental impact assessment	33
	13.1	.2	Final Site Map	33
	13.1 alte		Summary of the positive and negative impacts and risks of the proposed activity and identifi /es;	
14 INC			D IMPACT MANAGEMENT OBJECTIVES AND THE IMPACT MANAGEMENT OUTCOMES FOR THE EMPR	
15	ASP	ECTS	FOR INCLUSION AS CONDITIONS OF AUTHORISATION	35
16	DES	CRIPT	TON OF ANY ASSUMPTIONS, UNCERTAINTIES AND GAPS IN KNOWLEDGE	35
17 AU [.]			D OPINION AS TO WHETHER THE PROPOSED ACTIVITY SHOULD OR SHOULD NOT	
1	7.1	Reas	sons why the activity should be authorized or not	36
1	7.2	Con	ditions that must be included in the authorization	36
18	PER	IOD F	OR WHICH THE ENVIRONMENTAL AUTHORISATION IS REQUIRED.	37
19	UNE	DERTA	AKING	37

20		FINA	NCIA	AL PROVISION
	20	.1	Expl	ain how the aforesaid amount was derived
	20	.2	Cont	firm that this amount can be provided for from operating expenditure
21		SPEC	CIFIC	INFORMATION REQUIRED BY THE COMPETENT AUTHORITY
	21. the			pliance with the provisions of sections 24(4) (a) and (b) read with section 24 (3) (a) and (7) of a lenvironmental Management Act (Act 107 of 1998). The EIA report must include the:
		21.1	.1	Impact on the socio-economic conditions of any directly affected person
		21.1	.2	Impact on any national estate referred to in section 3(2) of the National Heritage Resources Act 39
		21.1	.3	Other matters required in terms of sections 24(4) (a) and (b) of the Act
1	I	DET	AILS (OF THE EAP
2	I	DES	CRIPT	ION OF THE ASPECTS OF THE ACTIVITY
3	(CON	1POS	ITE MAP 40
4	I	DES	CRIPT	ION OF IMPACT MANAGEMENT OBJECTIVES INCLUDING MANAGEMENT STATEMENTS 40
	4.1	L	Dete	ermination of closure objectives
	4.2	2	Volu	mes and rate of water use required for the operation.
	4.3	3	Has	a water use license has been applied for?41
5	I	IMP	ACTS	TO BE MITIGATED IN THEIR RESPECTIVE PHASES
6	I	FINA	NCIA	AL PROVISION
	6.1	L	Dete	ermination of the amount of Financial Provision
	6.2 en			cribe the closure objectives and the extent to which they have been aligned to the baseline of described under the Regulation
7				1 SPECIFICALLY THAT THE ENVIRONMENTAL OBJECTIVES IN RELATION TO CLOSURE HAVE BEEN
				VITH LANDOWNER AND INTERESTED AND AFFECTED PARTIES
8 M				A REHABILITATION PLAN THAT DESCRIBES AND SHOWS THE SCALE AND AERIAL EXTENT OF THE ACTIVITIES, INCLUDING THE ANTICIPATED MINING AREA AT THE TIME OF CLOSURE
	8.1	L	Expl 49	ain why it can be confirmed that the rehabilitation plan is compatible with the closure objectives
	8.2 en			ulate and state the quantum of the financial provision required to manage and rehabilitate the nt in accordance with the applicable guideline
	8.3	3	Cont	firm that the financial provision will be provided as determined
9 EN				ISMS FOR MONITORING COMPLIANCE WITH AND PERFORMANCE ASSESSMENT AGAINST THE TAL MANAGEMENT PROGRAMME AND REPORTING THEREON, INCLUDING
10 AL				THE FREQUENCY OF THE SUBMISSION OF THE PERFORMANCE ASSESSMENT/ ENVIRONMENTAL
11	. 1	ENV	IRON	MENTAL AWARENESS PLAN

	11.1	Manner in which the applicant intends to inform his or her employees of any environmental	risk
,	which	may result from their work	. 53
	11.2	Manner in which risks will be dealt with in order to avoid pollution or the degradation of	the
(enviro	nment	. 54
12	SPE	CIFIC INFORMATION REQUIRED BY THE COMPETENT AUTHORITY	. 54
13	UND	DERTAKING	. 55
14	APP	ENDICES	. 55

TABLE OF FIGURES

Figure 1: Locality Map showing proposed prospecting area	2
Figure 2: Locality Map showing proposed prospecting right area (1: 250 000)	2
Figure 3: Shows Maximum, Minimum and average temperatures of Koingnaas	12
Figure 4: Rainfall Data over the 10 years in Koingnaas	13
Figure 5: Topographic Map	14
Figure 6: Geological Map of the Western part of Namaqualand	15
Figure 7: Agricultural potential map	16
Figure 8: Vegetation map	17
Figure 9: Critical Biodiversity Map	19
Figure 10: Surface Water Map	20
Figure 11: Sinethobeka Projects (Pty) Ltd quantum calculations	38

LIST OF TABLES

Table 2: Applicable legislations4Table 3: Summary of issues raised by I &APs11Table 4: Impacts identified22Table 5: Status of impact23Table 6: Extent of Impacts23Table 7: Duration of impacts24Table 8: Severity of Impacts24Table 9: Probability of impacts24Table 10: Significance of Impacts25Table 11: Perceived Significance of Impacts25Table 12: Positive and Negative impacts26Table 13: Impact Assessment29Table 15: Impacts to be mitigated42Table 16: Rehabilitation Plan48Table 17: Mechanisms for monitoring compliance51Table 18: Environmental Awareness Plan53	Table 1: Listed activities in terms of NEMA	3
Table 4: Impacts identified.22Table 5: Status of impact23Table 6: Extent of Impacts23Table 7: Duration of impacts24Table 8: Severity of Impacts24Table 9: Probability of impacts24Table 10: Significance of Impacts25Table 11: Perceived Significance of Impacts25Table 12 Positive and Negative impacts26Table 13: Impact Assessment29Table 15: Impacts to be mitigated42Table 16: Rehabilitation Plan48Table 17: Mechanisms for monitoring compliance51	Table 2: Applicable legislations	4
Table 5: Status of impact23Table 6: Extent of Impacts23Table 7: Duration of impacts24Table 8: Severity of Impacts24Table 9: Probability of impacts24Table 10: Significance of Impacts25Table 11: Perceived Significance of Impacts25Table 12 Positive and Negative impacts26Table 13: Impact Assessment29Table 15: Impacts to be mitigated42Table 16: Rehabilitation Plan48Table 17: Mechanisms for monitoring compliance51	Table 3: Summary of issues raised by I & APs	11
Table 6: Extent of Impacts23Table 7: Duration of impacts24Table 8: Severity of Impacts24Table 9: Probability of impacts24Table 10: Significance of Impacts25Table 11: Perceived Significance of Impacts25Table 12 Positive and Negative impacts26Table 13: Impact Assessment29Table 15: Impacts to be mitigated42Table 16: Rehabilitation Plan48Table 17: Mechanisms for monitoring compliance51		
Table 6: Extent of Impacts23Table 7: Duration of impacts24Table 8: Severity of Impacts24Table 9: Probability of impacts24Table 10: Significance of Impacts25Table 11: Perceived Significance of Impacts25Table 12 Positive and Negative impacts26Table 13: Impact Assessment29Table 15: Impacts to be mitigated42Table 16: Rehabilitation Plan48Table 17: Mechanisms for monitoring compliance51	Table 5: Status of impact	23
Table 8: Severity of Impacts24Table 9: Probability of impacts24Table 10: Significance of Impacts25Table 11: Perceived Significance of Impacts25Table 12 Positive and Negative impacts26Table 13: Impact Assessment29Table 15: Impacts to be mitigated42Table 16: Rehabilitation Plan48Table 17: Mechanisms for monitoring compliance51		
Table 9: Probability of impacts24Table 10: Significance of Impacts25Table 11: Perceived Significance of Impacts25Table 12 Positive and Negative impacts26Table 13: Impact Assessment29Table 15: Impacts to be mitigated42Table 16: Rehabilitation Plan48Table 17: Mechanisms for monitoring compliance51	Table 7: Duration of impacts	
Table 10: Significance of Impacts25Table 11: Perceived Significance of Impacts25Table 12 Positive and Negative impacts26Table 13: Impact Assessment29Table 15: Impacts to be mitigated42Table 16: Rehabilitation Plan48Table 17: Mechanisms for monitoring compliance51		
Table 10: Significance of Impacts25Table 11: Perceived Significance of Impacts25Table 12 Positive and Negative impacts26Table 13: Impact Assessment29Table 15: Impacts to be mitigated42Table 16: Rehabilitation Plan48Table 17: Mechanisms for monitoring compliance51	Table 9: Probability of impacts	
Table 12 Positive and Negative impacts26Table 13: Impact Assessment29Table 15: Impacts to be mitigated42Table 16: Rehabilitation Plan48Table 17: Mechanisms for monitoring compliance51		
Table 13: Impact Assessment.29Table 15: Impacts to be mitigated42Table 16: Rehabilitation Plan48Table 17: Mechanisms for monitoring compliance51	Table 11: Perceived Significance of Impacts	25
Table 15: Impacts to be mitigated	Table 12 Positive and Negative impacts	26
Table 16: Rehabilitation Plan48Table 17: Mechanisms for monitoring compliance51	Table 13: Impact Assessment	29
Table 17: Mechanisms for monitoring compliance 51	Table 15: Impacts to be mitigated	42
	Table 16: Rehabilitation Plan	48
Table 18: Environmental Awareness Plan	Table 17: Mechanisms for monitoring compliance	51
	Table 18: Environmental Awareness Plan	53

PART A SCOPE OF ASSSSMENT AND BASIC ASSESSMENT REPORT

- **1** CONTACT PERSON AND CORRESPONDENCE ADDRESS
- 1.1 Details of
- 1.1.1 Details of the EAP

1.1.2 Expertise of the EAP.

1.1.2.1 The qualifications of the EAP

(with evidence).

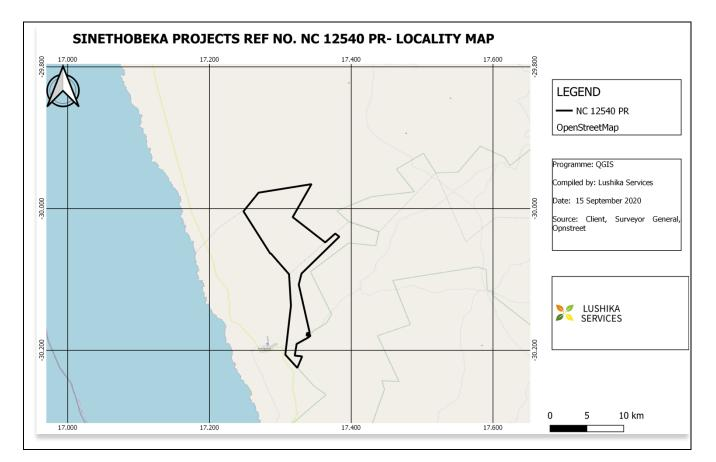
1.1.2.2 Summary of the EAP's past experience.

(In carrying out the Environmental Impact Assessment Procedure)

2 LOCATION OF THE OVERALL ACTIVITY.

2.1 LOCALITY MAP

(Show nearest town, scale not smaller than 1:250000).



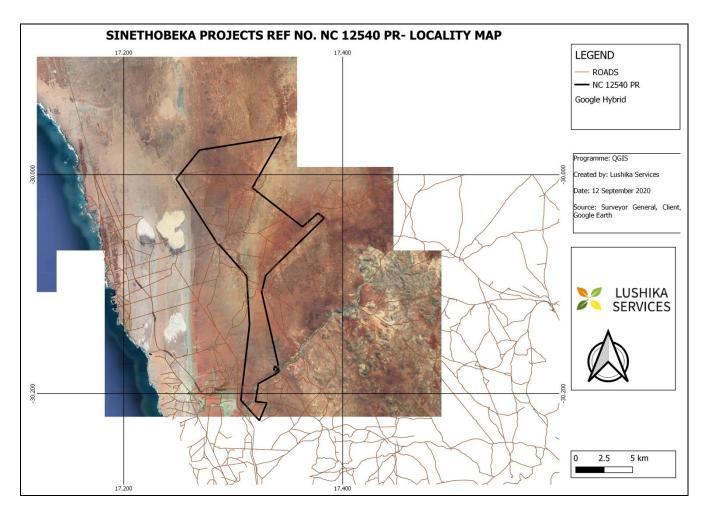


Figure 2: Locality Map showing proposed prospecting right area (1: 250 000) A larger locality maps will be attached as Appendix 3

3 DESCRIPTION OF THE SCOPE OF THE PROPOSED OVERALL ACTIVITY.

Provide a plan drawn to a scale acceptable to the competent authority but not less than 1: 10 000 that shows the location, and area (hectares) of all the aforesaid main and listed activities, and infrastructure to be placed on site.

Please take note: Prospecting tries to find out whether a mineral occur in an area, and if it does, how much of the mineral occur there; it is not mining. Prospecting means intentionally searching for any mineral by means of both non-invasive and invasive methods which disturbs the surface or subsurface of the earth. Prospecting starts with desktop studies that survey the land and gather information with no physical disturbance. The results from this study then allow the applicant to make an informed decision on where to drill, with minimal disruption to the existing landowner and the biophysical environment. All disturbances caused by the prospecting operations on the properties will be rehabilitated on a concurrent basis. Please note that prospecting does not necessarily guarantee mining of the deposit in the future.

In Phase 1 (Desktop study) there will be no activity on site apart from a few site visits. However Phases 2 to 5 will require work on site. Phase 2, 3, 4 and 5 Site Visit, Geomorphological Studies, Geophysical Survey, Drilling and Pitting will require access to the farm to be able to carry out a farm wide soil geochemistry and geophysical survey where existing farm access roads will need to be used. When drilling is carried out it is possible that access roads will need to be created. This will be discussed with the respective landowners. Since exploration

is temporary in nature no permanent structures will be constructed, negotiations and agreements will be made with the farm owners to set up temporary site camps for accommodation for the exploration team, access roads, storage and ablution facilities. The location of holes that will be drilled will be determined after desktop study results.

4 LISTED AND SPECIFIED ACTIVITIES

Table 1: Listed activities in terms of NEMA

NAME OF ACTIVITY	Aerial extent of the Activity	LISTED	APPLICABLE LISTING
	Ha or m ²	ACTIVITY	NOTICE
(E.g. For prospecting - drill			
site, site			
Drilling	11562.9372 Ha is the cadastral	Х	GNR 327 (as amended 07
	area for the prospecting area but		April 2017) Listed Activity
	the footprint of all 200 boreholes		20
	will be 0.98 Ha and		
	one borehole will be 0.0049 Ha (49		
	m ²) per drilling site		
Rehabilitation of drilling	1.325 На	Х	GNR 327 (as amended 07
site			April 2017) Listed Activity
			22
Site Preparation	0.2 Ha		
Access Roads	0.045 ha		
Sampling and storage	Less than 100 m ²		

5 DESCRIPTION OF THE ACTIVITIES TO BE UNDERTAKEN

(Describe Methodology or technology to be employed, including the type of commodity to be prospected/mined and for a linear activity, a description of the route of the activity)

The commodity to be prospected is Diamond. The prospecting activities are anticipated to be undertaken for a period of 5 years of which only 2 years will involve on site drilling activities. These prospecting activities will be conducted in phases, with the succeeding phase depending on the results and success of preceding phase. The intended phases in sequence are indicated below:

- Phase 1- Desktop Study:
 - Literature Review

Before any field work can commence, a desktop study will be conducted to obtain comprehensive knowledge of the regional geology of the drainage basin on which the proposed prospecting area is located, the constituent lithologies of the gravel being prospected for, the geomorphic and climatic factors which have affected the exploration area, the type of deposit to be sought and any post-depositional processes which may have affected the alluvial deposits being considered for exploration.

This comprehensive information will be obtained through the collection and interpretation of all available data such as aerial photos, orthophotos, aeromagnetic data, topo-cadastral maps, geological maps, historic exploration programmes and any other published literature and maps relating to alluvial diamond deposits in the Koingnaas area.

All the information compiled during the desktop study will assist in constructing a concise, comprehensive regional model upon which to base any alluvial diamond exploration program on the proposed prospecting area.

• Phase 2- Invasive prospecting (Drilling)

A site visit will be conducted to verify the desktop study findings.

• Phase 3- Geomorphological Studies

Geomorphological studies will be conducted to determine whether the palaeo-river straddles the proposed prospecting area, and to determine the direction of its flow..

• Phase 4- Geophysical Survey

The Electrical Resistivity method will be used to confirm the presence of gravel deposits in the river channel.

• Phase 5 - Reverse Circulation (RC) Drilling And Pitting:

Reverse circulation percussion drilling will be conducted to delineate the deposit. The exact number of boreholes and their locations will depend on the result of Phase 1: Desktop study, Phase 2: Site visit, Phase 3: Geomorphological studies and Phase 4: Geophysical Survey. For budget purposes, 200 RC holes will be drilled. The locations of the boreholes will be communicated to the DMR once finalized.

Pitting

The exact number of pits and their locations will depend on the result of RC drilling. The pits are likely to be dug in the vicinity of the paleao river channel. Should the pitting results prove negative, the pits will be backfilled, and should the results prove positive, they will be left open to cater for bulk sampling. A Section 20 application will be submitted should bulk sampling be required.

• Phase 6 – Pre-feasibility Study

After RC drilling and pitting and possibly after bulk sampling, should the first-pass recovery tests from RC drilling and pitting samples prove positive for diamonds, detailed test work program (bulk sampling) will be considered to assist in making a final project decision. Should programme prove to be successful; a pre-feasibility study will be conducted to determine the viability of a mining operation prior to applying for a mining right application.

Pre-feasibility studies usually include a range of options for the technical and economic aspects of a project and are used to justify continued exploration, to complete the required project permitting or to attract a joint venture partner. The aim of a pre-feasibility study is to select the preferred option (base case scenario) for the project development. This base case scenario is then developed in enough detail to underpin decisions to devote any additional funds required to move the project through subsequent stages of development and to a final feasibility study.

6 POLICY AND LEGISLATIVE CONTEXT

Table 2: Applicable legislations

APPLICABLE LEGISLATION AND GUIDELINES USED TO	REFERENCE WHERE APPLIED	COMPLIANCE WITH LEGISLATION AND POLICY CONTEXT.
COMPILE THE REPORT		
Constitution of the Republic of South Africa, 1996	During Operational and Decommissioning phase of the	Rights of all personnel who are directly or indirectly involved in the project has
	proposed development	indirectly involved in the project has

		been respected and their concerns attended to during public consultation
National Environmental Management Act, 1998 (Act No. 107 of 1998)	During Planning phase of the project, the proposed development is listed in GNR 327 Listing Notices 1. Activity Number 20 is triggered.	This is the key national legislation underpinning environmental Authorisations in South Africa. In terms of NEMA a Basic Assessment has been applied for. An impact Assessment is included and the appropriate mitigation measures and recommendations are made.
Mineral and Petroleum Resources Development Act	The prospecting right activities requires the prospecting right from the Department of Mineral Resources	A Prospecting Right Application has been submitted to the DMR by the Applicant (NC 30/5/1/1/2/12540 PR
National Heritage Resources Act (Act No 25 of 1999	All cultural and heritage resources should be protected if or when encountered	A permit may be required if identified cultural/heritage sites on the proposed site will be disturbed or destroyed as a result of the prospecting activities.
National Environmental Management: Air Quality Act (Act No 39 of 2004)	Minimal Dust from moving vehicles and drilling can be generated.	Standards for particulates and dust used in Impact Assessment to regulate the concentration of a substance that can be tolerated without any environmental deterioration
Occupational Health and Safety Act (No 85 Of 1993)	During operational phase, contractors and employees should adhere to the requirements of this legislation for a safe working environment.	The Act provides for the health and safety of persons at work and for the health and safety of persons in connection with the use of machinery; the protection of persons other than persons at work, against hazards to health and safety arising out of or in connection with the activities of persons at work.
National Environmental Management: Biodiversity Act (Act No 10 of 2004)	The prospecting activities may encounter critical endangered species	The appropriate buffer areas and sensitive areas to be excluded are applied. Species of conservation concern are protected or where required, a search and rescue operation will be carried out by a professional registered scientist. Alien invasive species management
National Forests Act (Act No. 84 of 1998)	During the Site establishment, there may be a clearance of vegetation which includes trees.	In terms of S5(1) no person may cut, disturb, damage or destroy any protected tree or possess, collect, remove, transport, export, purchase, sell donate or in any other manner acquire or dispose of any protected tree or any

		forest product derived from a protected tree.
Mine Health and Safety Act ,1996 (No. 29 of 1996	The mine Health and Safety Act, 1996 (No, 29 of 1996) provides for the protection of the health and safety of employees and other persons at mines and, for that purpose- promote culture of health and safety	Sinethobeka will be required to meet the requirements of the Mine Health and Safety Act during invasive and non- invasive prospecting phases.
National Water Act (Act No. 36 of 1998)	The proposed activities requires minimum use of water, however it will not consume enough water to trigger a water use license application.	No water use license is required for this application.
National Environmental Management: Waste Act, Act 59 of 2008	Management measures environmental awareness plan	The generation of potential waste will be minimized through ensuring employees of the drilling contractor are subjected to the appropriate environmental awareness campaign before commencement of drilling. All waste generated during drilling activities will be disposed of in a responsible legal manner.
Conservation of Agricultural Resources Act, 1983	The overall Prospecting Activities	The project should promote the conservation of soil, water and vegetation
Section 34 of the Local Government: Municipal Systems Act, 2000 (ACT 32 of 2000)	The overall prospecting activities	Municipal System Act compels municipalities to draw up the IDP's as a singular inclusive and strategic development plan. In terms of section 26 of the MSA, A municipality produces an IDP every five year.
National Development Plan 2030	The overall prospecting activities	The NDP aims to eliminate poverty and reduce inequality by 2030. According to the plan, South Africa can realize these goals by drawing on the energies of its people, growing an inclusive economy, building capabilities, enhancing the capacity of the state, and promoting leadership and partnership throughout society.

7 NEED AND DESIRABILITY OF THE PROPOSED ACTIVITIES.

(Motivate the need and desirability of the proposed development including the need and desirability of the activity in the context of the preferred location).

Should prospecting prove successful and a resource is quantified, it would indicate a potential viable economic activity in the form of mining. Mining will contribute greatly to local economic growth through direct employment, future business opportunities, royalties and tax revenues. The potential benefits of the proposed project are:

- Infrastructure development in the neighboring town.
- Needed job creation and other local, provincial, and national socio-economic benefits.
- Local growth in the economy in the surrounding areas, and for local businesses
- Economic benefits for contractors and other suppliers of goods and services.

8 MOTIVATION FOR THE OVERALL PREFERRED SITE, ACTIVITIES AND TECHNOLOGY ALTERNATIVE.

The proposed site was selected based on extensive research and following on information from previous prospecting activities in the area. There are known alluvial diamonds deposits in the area and there are companies that has mined in the past for alluvial diamond and some are still mining upstream from the preferred site. In terms of the technologies proposed, the proposed prospecting methods (i.e. RC drilling) have been chosen based on the known success of prospecting using the above method. The prospecting activities proposed in the Prospecting Works Programme (PWP) is dependent on the preceding phase as previously discussed, therefore no alternatives are indicated, but rather a phased approach of trusted prospecting techniques.

9 FULL DESCRIPTION OF THE PROCESS FOLLOWED TO REACH THE PROPOSED PREFERRED ALTERNATIVES WITHIN THE SITE.

NB!! – This section is about the determination of the specific site layout and the location of infrastructure and activities on site, having taken into consideration the issues raised by interested and affected parties, and the consideration of alternatives to the initially proposed site layout.

9.1 Details of the development footprint alternatives considered.

With reference to the site plan provided as Appendix 4 and the location of the individual activities on site, provide details of the alternatives considered with respect to

9.1.1 Property on which or location where it is proposed to undertake the activity.

No location alternative has been considered. The applicant's property or location is being guided by the presence of higher probability of alluvial diamond deposits thus not any location or property is suitable for the proposed activity.

9.1.2 **Type of activity to be undertaken**

Description of planned Non-invasive Activities

Desktop studies to be undertaken over the area would include studying of all available geological maps/plans, aerial photographs, topography maps and any other related geological information about this area. Upon completion of the desktop study, field geological mapping of the area will be conducted, and Geomorphological Studies and Geophysical Survey will be conducted to map out the occurrence of alluvial diamonds in the paleo streams

Description of planned Invasive Activities

This Prospecting Work Program is designed to establish the extent of the area of the alluvial diamonds deposit, and all available geological information will be utilized to better predict occurrence of alluvial diamonds and the economic viability of the Project.

Borehole planning will involve drilling program design and implementation procedures to ensure that drilling is conducted as safe and economic as possible. This phase will include cooperation between the drilling contractor, services contractors, geologists and other technical specialists. The planning process will also ensure that the health and safety of all working on the drilling sites and the environment are protected. It is envisaged that 200 core boreholes will be drilled at an average depth of 100m, the location for proposed borehole will be determined by the results from the Non – Invasive techniques of prospecting.

Reverse circulation percussion drilling will be conducted to delineate the deposit, holes are set up similarly to conventional holes, and the most important element of RC drilling is the sample. The goal is to capture as much as possible from the hole, preferably through the inner tube. High inside samples circulation is achieved by having the appropriate clearance between the bit shroud and the hole wall. This should forge a seal, thereby forcing the samples inside.

Sample Analysis

The borehole information will logged on site and captured in the Microsoft Excel while the database is being compiled using the Rockworks software. The 3-D geological model will be created and analysed by the Datamine 3-D modelling package. All samples collected throughout drilling will be submitted to a SANAS-accredited laboratory for comprehensive analyses and metallurgical recovery tests aimed at determining diamond quality.

9.1.3 **Design or layout of the activity**

Since exploration is temporary in nature limited permanent structures will be constructed. Negotiations and agreements will be made with the farm owners to use any existing infrastructure like accommodation for the explorers, access roads and other things like workshops.

Various designs and layouts for the prospecting operations have been considered and the layout has been altered to avoid potentially high impacted sensitivity areas.

The infrastructure/ processing area will be located in existing disturbed areas to ensure that less land will be lost and outside sensitive areas.

9.1.4 Technology to be used in the activity

The RC drilling technique is the only major method used in exploring for placer deposits of this type and also for resource definition and evaluation. The technology to be used cannot be replaced by any other methods thus these are the preferred activities.

9.1.5 **Operational aspects of the activity.**

Fluvial diamond are found at basal strata of the paleochannels, the first course of action is to find the paleochannels and depth of basal strata through drilling, and record the results of each borehole. The RC drilling is the preferred method at this stage of the project based on the its effectiveness on this type of strata.

9.1.6 **Option of not implementing the activity.**

The 'no-go' alternative is the option of not undertaking prospecting activities on the project site. The no-go option assumes the site remains in its current state. Drilling is required to investigate the potential and feasibility of the minerals on site. There is no potential for any future investment in a mine without the confirmation of the mineral resources availability which can only be obtained from drilling activities. Should the prospecting right not be granted, effectively the minerals being applied for will not benefit the local community. The socio-economic benefit and most notably the future employment and potential of mine development will be lost if the prospecting activities are not implemented to determine the feasibility of any deposits that may occur within the area.

The mining sector forms part of the backbone of the South African economy. Diamond prospecting can give rise to the local economy and add to the scientific body of knowledge of the area.

The jobs that were to be created during prospecting phase will also be missed; these employment opportunities would be reduced, causing an economic burden on the government as people dependant on social grants would not be reduced.

The state of the natural environment will remain the same, amongst other things the following will be beneficial:

- There will be no geological and soil disturbance which may lead to ground water contamination;
- No excessive generation of wastes from the proposed activities;
- No compaction of pathways affecting the growth pattern of grasses and movement of micro animals;
- No disturbance of wild life in the surrounding game farms will occur; and
- The biodiversity will not be altered as there will be no removal of plants and induced noise from prospecting activities.

10 DETAILS OF THE PUBLIC PARTICIPATION PROCESS FOLLOWED

Describe the process undertaken to consult interested and affected parties including public meetings and one on one consultation. NB the affected parties must be specifically consulted regardless of whether or not they attended public meetings. (Information to be provided to affected parties must include sufficient detail of the intended operation to enable them to assess what impact the activities will have on them or on the use of their land.

This section of the report provides an overview of the tasks undertaken for the Public Participation Process (PPP) to date. The PPP was conducted in terms of Chapter 6 of the NEMA and included the following:

- a) Identification of key Interested and Affected Parties (affected and adjacent landowners) and other stakeholders (organs of state and other parties);
- b) Placement of site notices on farms, and other accessible public areas;
- c) Formal notification of the application to key Interested and Affected Parties and other stakeholders;
- d) Consultation and correspondence with I&APs and Stakeholders and the addressing of their comments. This appendix will be included in the Final Basic Assessment; and
- e) Newspaper adverts.

The objectives of PPP include:

• Provides Interested and Affected parties (I&APs) with an opportunity to voice their support, concerns and raise questions regarding the project, application or decision;

- Provides an opportunity for I&APs, Environmental Assessment Practitioners (EAPs) and the Competent Authority (CA) to obtain clear, accurate and understandable information about the environmental, social and economic impacts of the proposed activity or implications of a decision.
- Provides I&APs with the opportunity of suggesting ways of reducing or mitigating negative impacts of an activity and for enhancing positive impacts; and
- Enables the applicant to incorporate the needs, preferences, and values of affected parties into the application.

The PPP must comply with the several important sets of legislation that require public participation as part of an application for authorisation or approval; namely:

- The Mineral and Petroleum Resources Development Act (Act No. 28 of 2002 MPRDA); and
- The National Environmental Management Act (Act No. 107 of 1998 NEMA).

Adherence to the requirements of the above-mentioned Acts will allow for an Integrated PPP to be conducted, and in so doing, satisfy the requirement for public participation referenced in the Acts.

During the process, the following methods are used to develop a stakeholder database which will be utilised to ensure a proper representation of stakeholders interested in or affected by the proposed Project.

This included the following:

- Search works and desktop searches are conducted in and around the project area to verify land ownership and obtain contact details;
- Responses received from newspaper advertisements, public notices and site notices;
- Identification and consultation with stakeholders including commenting authorities (local and district municipalities);
- Organs of state, other than the competent authority, such as the Department of Agriculture, Forestry and Fisheries (DAFF), Northern Cape Department of Agriculture and Rural Development, and Department of water and Sanitation having jurisdiction in respect of any aspect of the proposed project and affected authorities; and
- Consultations with affected landowners.

The PPP commenced on 11 August 2020 with a site visit which included the placing site notices in and around the fences of the respective farms. A registration period commenced the 12th August 2020 ending on the 13th September 2020.

- Newspaper advertisement: published in the "Die Namakwalander" for the week of 04 September 2020.
- Public Notices: distributed to identified stakeholders, landowners, and residence (where possible) on 13 August 2020 and throughout the registration period.

Consultation meeting will be held should the need arises, due to COVID-19 regulations, though Lushika has placed more sites notices around the site and town, of Hondeklip bay and Koegginag so that the communities can register on the database and be sent draft report, so they may comment.

10.1 Summary of issues raised by I&APs

(Complete the table summarizing comments and issues raised, and reaction to those responses)

See attached Consultation Report.

Table 3: Summary of issues raised by I & APs

Interested and Affected Parties List the names of persons consulted in this column, and Mark with an X where those who must be consulted were in fact consulted.	Date Comments Received	Issues raised	EAPs response to issues as mandated by the applicant	Section and paragraph reference in this report where the issues and or response were incorporated.

11 BASELINE ENVIRONMENT

11.1 Climate

11.1.1 Temperature

The Namakwaland is a semi -arid area, with generally hot weather conditions, and little to no rainfall. During summer temperatures can reach up to 40 degrees Celsius, with the highest temperatures experienced during the Month of January. During winter season temperature may drop to 7 degrees Celsius, over the night and picking up to 18 degrees Celsius on average.

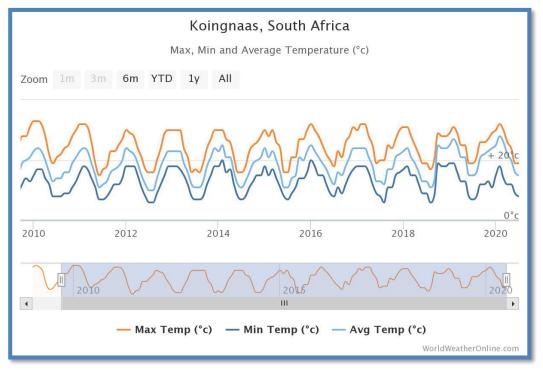


Figure 3: Shows Maximum, Minimum and average temperatures of Koingnaas

11.1.2 Rainfall

There is a significant decline in average annual rainfall from 2016 from the western escarpment to the Bushmanland plateau, and this also spans a transition from predominantly winter (cyclonic) rainfall to mainly summer thunderstorm rainfall. However, by July 2020 the rainfall was recorded the highest with rainfall of 4 days at 46,8mm compared to 5,72mm in July 2010.

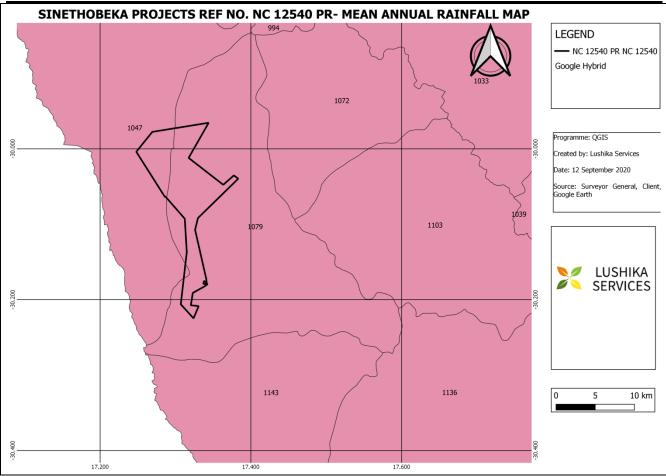


Figure 4: Rainfall Data over the 10 years in Koingnaas

11.1.3 Frost Frequency

Frosts are common in winter above 1000m, and snow falls on average once or twice a year, mainly above 1200m (pers. obs.). Summer maximum temperatures can be very high, even on the upper plateau, and many days are over 300C, with occasional peaks of over 40°.

11.2 Topography

The study site is along the Namaqualand coastline on the coastal foreland or 'Coastal Plain'. Elevation of the study area is between sea-level and 72 m above mean sea level (a.m.s.l.). Strong easterly bergwind conditions, especially in winter and spring, can rapidly raise ambient temperatures and lower humidity to very low levels. However, the persistent southern sea breeze off the cold Atlantic Ocean that dominates the littoral climate of Namaqualand significantly moderates the temperatures of south-west or seaward facing slopes of the Kamiesberg throughout the majority of the year. This oceanic influence also increases the incidence of fog and dew in these areas adding to the very strong west-east moisture gradient.

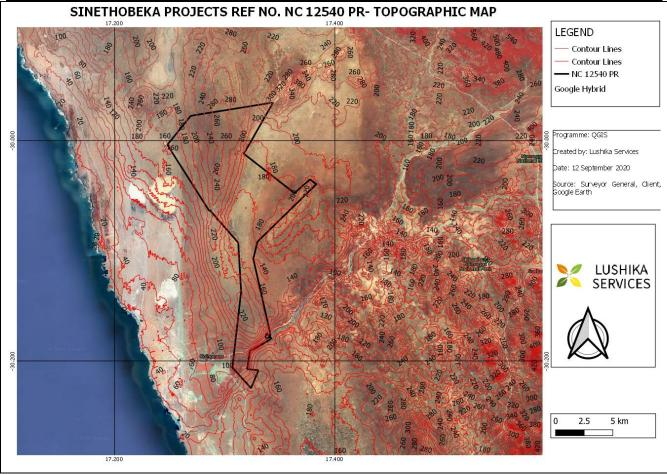


Figure 5: Topographic Map

11.3 Geology

Soils throughout the study area are very consistent, and are all derived from the underlying granites and gneisses that form such prominent features in the landscape. Convex slopes tend to have deeper colluvial soils, and the deepest soils (sandy loams) are found in the valleys and on the plateaus, where there may be accumulations of fine-grained silts as well as some areas of kaolinization of subsoils. The convex slopes are typically very rocky, with shallow, often coarse-grained, sandy soils. The nearest mountain Fynbos areas (some 180km to the south, with poorly defined outliers on the escarpment west of Springbok, some 40km to the northwest) are all found on sandstone or quartzite derived soils. On the Namaqualand coastal plain are scattered Sand Fynbos areas, but these are found on leached sands of marine origin. The nearest Fynbos on granite soils is in the Tulbagh area, some 350km to the south.

The regional geology of the west coast of South Africa consists of thin and narrow elevated Cenozoic marine and aeolian strata draped uniformly onto an undulating Proterozoic basement. The oldest rocks in the immediate area include diverse basement lithologies of the mainly Mesoproterozoic Namaqualand Metamorphic Province intersheeted with thrust-related slices of the Neoproterozoic Gariep Supergroup and fringes of the Cambrian Vanrhynsdorp Group volcano-sedimentary lithologies that were metamorphosed during the Kibaran cycle and the Pan African orogeny, respectively

The earliest remaining, unconsolidated coastal sediments of the West Coast Group are associated with a series of braided, fluvial paleochannels that were deeply incised into weathered basement rocks and occur mainly

north of the Olifants River along the coast (Fig. 5; Rogers et al., 1990). The infills of these paleochannels are kaolinized and consist of quartzose paraconglomerates, in some places highly diamondiferous, which grade upward into clayey, carbonaceous sands (Philander, 1999; De Villiers and Cadman, 2001; Elferink, 2005).

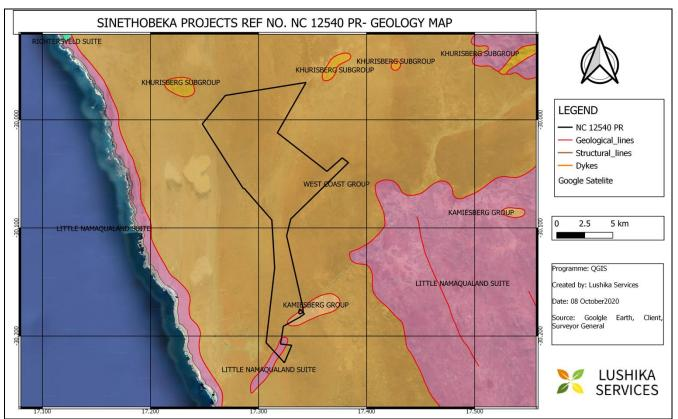


Figure 6: Geological Map of the Western part of Namaqualand

11.4 Soil

Observations on the study site indicate that a large quantity of the white, wind- blown sand that has given rise to low dunes has been deposited recently due to disturbance associated with diamond mining on the coast. The earliest remaining, unconsolidated coastal sediments of the West Coast Group are associated with a series of braided, fluvial paleochannels that were deeply incised into weathered basement rocks and occur mainly north of the Olifants River along the coast. The infills of these paleochannels are kaolinized and consist of quartzose paraconglomerates, in some places highly diamondiferous, which grade upward into clayey, carbonaceous sands (Philander, 1999; De Villiers and Cadman, 2001; Elferink, 2005). De Beer.

The Namakwaland has low agricultural yield and potential due to receiving intermittent rainfall, the proposed project would be ideal for prospecting project as this would mean the soil will have alternative use than to agriculture.

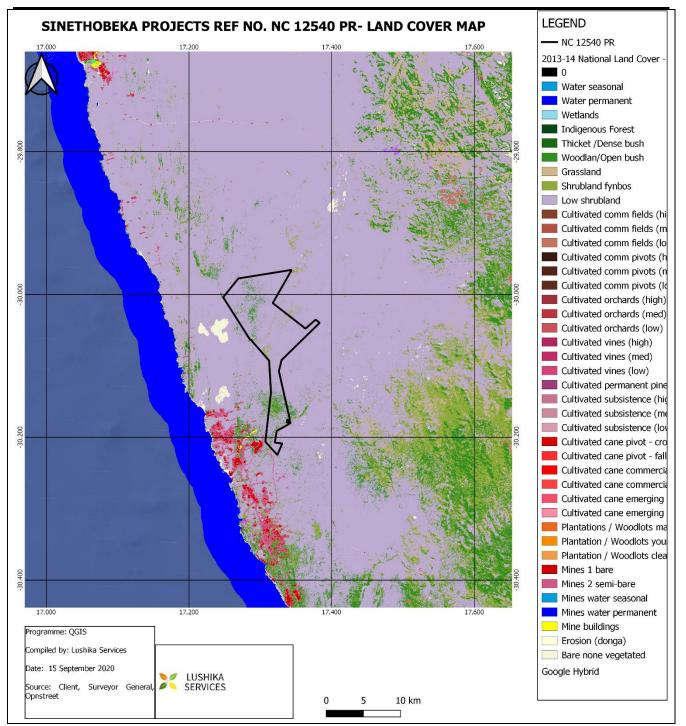


Figure 7: Agricultural potential map

11.5 Biodiversity

11.5.1 Vegetation

Vegetation in a broad sense

The study area falls within the extensive, arid Succulent Karoo Biome (Rutherford & Westfall, 1994; Mucina et al. 2006 in Mucina & Rutherford, 2006) and regionally within the Namaqualand Sandveld Bioregion that lies parallel to the west coast in the western part of the Succulent Karoo Biome (Rutherford, Mucina & Powrie, 2006 in Mucina & Rutherford, 2006; Desmet, Turner & Helme, 2009) (Figure 8). The Succulent Karoo Biome has high levels of plant diversity and endemism and is one of the earth's 'hotspots' of plant diversity and the only entirely arid hotspot in the world (Van Wyk & Smith, 2001). Four vegetation types are found in or near

the study area. They are (1) azonal Namaqualand Seashore Vegetation (AZd2) along the coast; (2) azonal Namaqualand Salt Pans (AZi2); (3) Namaqualand Coastal Duneveld (SKs8) on the semi-mobile coastal dunes and (4) Namaqualand Strandveld (SKs7) found on red to yellow stabilized aeolian sand overlying a basement of marine sediments and granite-gneisses.

Kamiesberg Granite Fynbos

This is the only vegetation type restricted to the Kamiesberg Uplands. The Fynbos vegetation is very seldom found below 1200m, and only in the vicinity of the Rooiberg peak are there fairly extensive Fynbos patches below 1200m. Due to the bulk of the Rooiberg (the so-called "mass-effect"), and its position as the most southwesterly high peak, without significant peaks between it and the sea, it attracts more cloud and moisture than elsewhere, and is also cooler, all factors which contribute to the lower Fynbos boundary in this area. The lower boundary occasionally extends as far down as 1000m, especially on the eastern and southeastern side of Rooiberg (upper Langkloof area). In the drier eastern fringes of the Kamiesberg the Fynbos is restricted to the few summit ridges above 1300m.

Namaqualand Granite Renosterveld

This vegetation type is well represented on the upper plateaus of the Kamiesberg (at 1000 – 1300m), but is also found elsewhere in Namaqualand, mainly on the western escarpment from Skilpad (Namaqua National Park) north to Steinkopf. Renosterveld is typically found on the flat, deeper soils of the plateaus (see Plate 3), and has thus been heavily transformed by agriculture, primarily by ploughing for cereals and the planting of grazing. Over 20% of the Renosterveld on the Kamiesberg has been transformed, although the NSBA figures for the vegetation type indicate that only 5% has been lost throughout the greater Namaqualand region (Rouget et al 2004).

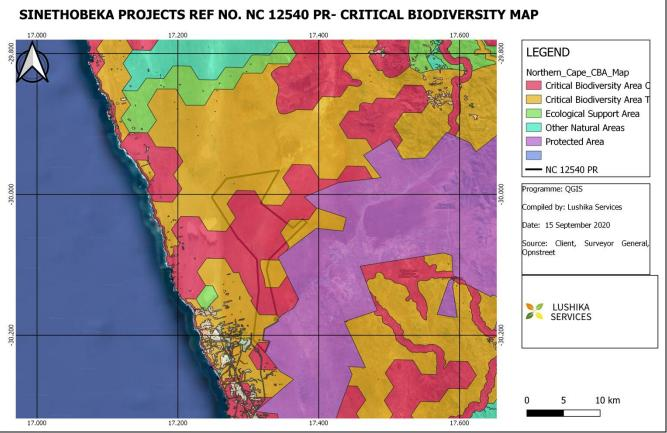


Figure 8: Vegetation map

11.5.2 Avifauna

The overall landscape of the area is dominated by a flat to slightly undulating coastal peneplain, bordered to the west by the cold Benguela coast. Three avifaunal habitats could be distinguished based on the primary habitat preferences by birds, namely (i) the coastal shore (high-water mark to the offshore surf), (ii) succulent shrubland of the interior sandy plains, and (iii) small pans and water bodies (mostly artificial slimes dams and rain-filled mining voids).

The interior plains of the study area support a succulent-dominated shrubland, described as Namagualand Coastal Duneveld (Mucina & Rutherford, 2006). Within the study area, this habitat has been largely altered by mining, with numerous mining voids, tailings and slimes dams scattered throughout. Nonetheless, this habitat still supports a significant diversity of bird species (102) comprising mostly small passerines (63 species). While none of these passerines are Red Listed, 14 species are endemic and 22 are near- endemic to South Africa (Taylor et al., 2015). The most commonly encountered and typical species include the following: Pied Starling (Lamprotornis bicolor), African Stonechat (Saxicola torquatus), Bokmakierie (Telophorus zeylonus), Yellow Canary (Crithagra flaviventris), Karoo Scrub-robin (Cercotrichas coryphoeus), Anteating Chat (Myrmecocichla formicivora), Grey-backed Cisticola (Cisticola subruficapilla), Cape Long- billed Lark (Certhilauda curvirostris), Karoo Prinia (Prinia maculosa), Malachite Sunbird (Nectarinia famosa), Southern Double-collared Sunbird (Cinnyris chalybeus), White- throated Canary (Crithagra albogularis), Cape Bunting (Emberiza capensis), Tractrac Chat (Cercomela tractrac), Cape Weaver (Ploceus capensis), Cape Bulbul (Pycnonotus capensis), Karoo Lark (Calendulauda albescens), and Chat Flycatcher (Bradornis infuscatus). Species of special concern within the succulent shrubland include large terrestrial birds (5 species) and raptors (11 species), with the following species being of particular importance (with Red List status): the Endangered Ludwig's Bustard (Neotis ludwigii), Martial Eagle (Polemaetus bellicosus), Black Harrier (Circus maurus), the Vulnerable Secretarybird (Sagittarius serpentarius), Lanner Falcon (Falco biarmicus), Southern Black Korhaan (Afrotis afra), and the Nearthreatened Kori Bustard (Ardeotis kori).

11.5.3 Critical Biodiversity

Portion of the mapped Critical Biodiversity Areas (CBA's) and Ecological Support Areas (ESAs) for Namaqua District Municipality on the coast. The purple shading represents Critical Biodiversity Areas (1); the light blue areas are Critical Biodiversity Areas (2), the green areas are Ecological Support Areas (ESAs) and the red area is a protected area, in this case Namaqua National Park.

The Proposed site within the Critical Biodiversity Areas 1.

Critical Biodiversity Areas (CBAs) within the Namaqua District Municipality (NDM) were mapped by Desmet and Marsh (2008). Subsequently Critical Biodiversity Areas maps have been developed and are available for the whole of the Northern Cape Province. The map was sourced from a report by Bergwind report by McDonald J.

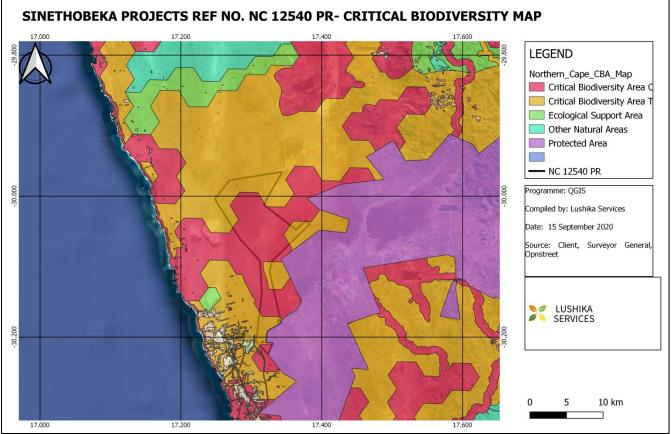


Figure 9: Critical Biodiversity Map

11.5.4 Protected Areas

The proposed prospecting project falls outside the protected areas, based on the based on Figure 9.

11.6 Hydrology

The study area falls within WMA 14 - Lower Orange. WMA14 includes the following major rivers: Ongers, Hartbees and Orange.

The geographic extent of the Lower Orange WMA largely corresponds to that of the Northern Cape Province. It is situated in the western extremity of South Africa and borders on Botswana, Namibia and the Atlantic Ocean. According to the National Water Resource Strategy (2004), region's economy within the WMA14 depends

extensively on mining and irrigation agricultural activities. Most of the mining activities are mainly extraction of alluvial diamonds and a variety of other minerals from locations both inland and along the coast. Climate over the region is harsh semi-desert to desert. Rainfall is minimal, ranging from 20mm/a to a 400mm/a and is characterised by prolonged droughts. Because of the low rainfall, groundwater resources are also limited (National Water Resource Strategy, 2004).

The WMA14 has been dived into 3 sub-water management areas, which are Orange Coastal, Orange, and Orange Tributaries. For this specific study the sub area of interests is the Orange Coastal as all the quaternary catchments within the study area, namely F40A, F40D and F40F, fall in respectively.

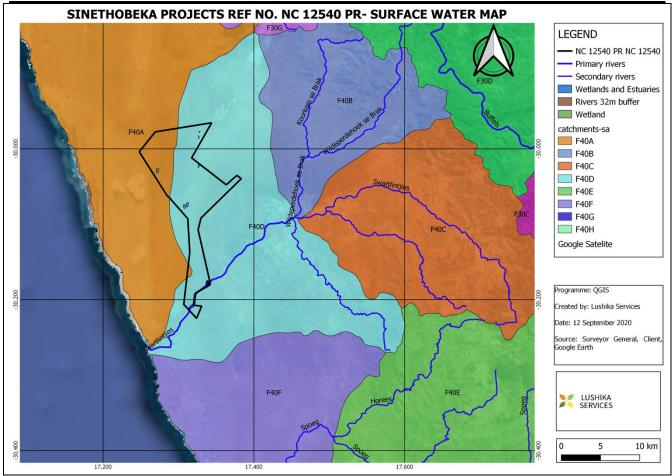


Figure 10: Surface Water Map

11.7 Cultural Heritage

The region is known for its cultural history, which was preserved by the Nama and Khoisan tribes. The Nama people are the largest group of Khoikhoi people. About 80% of the population were sadly killed by the German Empire between 1904 and 1907 in a racial extermination during the Herero and Namaqua genocide. Nama people traditionally speak the Khoekhoe language.

Namaqualand is a place that does not readily reveal its treasures. One has to look closely and the course of the history of Namaqualand shows us that it was possible for the indigenous people to survive off the harsh land by listening to nature and reacting to its cycles.

The traditional "Kookskerm" (kitchen) at the stock post is still a regular site in the Kamiesberg. Veldkos and sourdough bread from the outside oven is an everyday practice while traditional music and dance is still very much alive. These cultural activities provide the basis for an exceptional cultural experience.

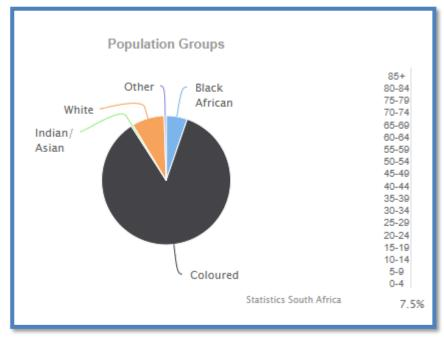
11.8 Socio-economy

11.8.1 Spatial context

Kamieskroon Local Municipality lies in the foothills of the Kamiesberge at an elevation of approximately 800m. The town is more or less at the center of Namaqualand about 73 km from to the South of Springbok Northern Cape. It is mainly known for abundance of wildflowers in spring. Majority of the people speak Afrikaans, and the areas found within the Kamieskroon Municipality are Hondeklip Bay, Soebatsfontein, Spoegriveier, Kamieskroon, Garies, and Kheis. The biggest contributors to the local economy in the area is Agriculture, Forestry and fishing and Mining and quarrying.

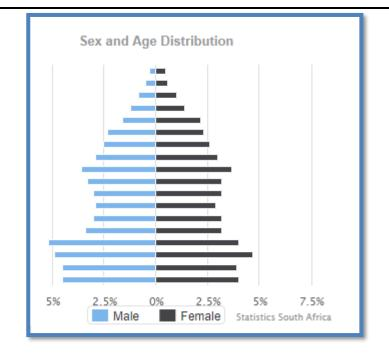
11.8.1.1 Population

The Kamiesberg Local Municipality covers a geographical area of 14,210 km² which is approximately 9% of Namakwa's total. The Municipality has a population density of 1.1 people per km² and a household density of 0.3 households per km². The most significant portion of Namakwa's population (10%) resides in this Municipality.



11.8.1.2 Age Profile

The AbaQulusi Municipality is characterized with a fairly young population based on the table below. However, this places an additional amount of pressure on the municipality in terms of providing employment, educational facilities, health care, etc. The characterization of the Age Distribution is as follows:



11.9 Description of specific environmental features and infrastructure on the site.

The current infrastructure on the site are mostly related to the agricultural operations and include farm offices, houses, storerooms, etc. other infrastructure include telephonic and electric cables (transmission towers), access rad. Only the access road will be disturbed by the proposed prospecting activities. In terms of the environmental features, refer to Baseline Environment section above.

12 IMPACTS AND RISKS IDENTIFIED

Table 4: Impacts identified

Impacts	Phase	Description
Flora	Establishment	Destruction / loss of indigenous natural vegetation
		due to site preparation activities.
Fauna	Establishment, Operational	Disturbance of species habitats (i.e. snake holes,
		spiders, reptiles, etc.)
Groundwater	Establishment and Operational	Spillage of fuels, lubricants
		and other chemicals
Geology	Operational	Removal of rocks and debris for analysis,
		disturbance of local geological formation.
Soils	Establishment and operational	Disturbance of soils during site clearance and during
		drilling operations

Air Quality	Establishment and Operational	Dust stemming from drilling and vehicles going		
		site		
Traffic	Establishment and	Increase of traffic in the area as vehicles access and		
	decommissioning	exit the site		
Noise nuisance	Establishment and Operational	Noise caused by moving vehicles and drill rigs		
Economic	Operational	Project expenditure (incl. direct capital investment)		
Visual	Establishment, Operational and	Visual disturbances with all the vehicles, signs and		
	Decommissioning	drilling rigs.		
Cultural/Heritage -	Establishment and Operational	Disturbance of artefacts of cultural and heritage		
historical		importance (i.e. unidentified grave sites).		
Waste	Establishment and Operational	Generation of solid waste on site.		
	Phase			

- 12.1 Methodology used in determining and ranking the nature, significance, consequences, extent, duration and probability of potential environmental impacts and risks
- (Describe how the significance, probability, and duration of the aforesaid identified impacts that were identified through the consultation process was determined in order to decide the extent to which the initial site layout needs revision).

The potential environmental impacts associated with the project will be evaluated according to its nature, extent, duration, intensity, probability and significance of the impacts, whereby:

- **Status:** determines whether the potential impact is positive, negative, or neutral (i.e. no perceived cost or benefit to the environment). A positive impact will have a low score value as the impact is considered favourable to the environment;
- **Extent:** The area over which the impact will be expressed. Typically, the severity and significance of an impact have different scales and as such bracketing ranges are often required. This is often useful during the detailed assessment phase of a project in terms of further defining the determined significance or intensity of an impact. For example, high at a local scale, but low at a regional scale;
- Duration: Indicates what the lifetime of the impact will be;
- Severity: quantifies the impact in terms of the magnitude of effect on environment (receptor) and is derived by consideration of points 1, 2 and 3 above; and
- **Probability** quantifies the impact in terms of the likelihood of the impact occurring on a percentage scale of <5% (improbable) to >95% (definite).

rasie of status of impact			
Rating	Description	Quantitative Rating	
Positive	A to the receiving environment (positive impact)	+	
Neutral	No determined cost or benefit to the receiving environment	Ν	
Negative	At cost the receiving environment (negative impact)	-	

Table 5: Status of impact

Table 6: Extent of Impacts

Rating	Description	Quantitative
		Rating

Very Low	Site specific – Impacts confined within the project site boundary	1
Low	Proximal – Impacts extend to within 1 km of the project site boundary	2
Medium	Local – Impacts extend beyond to within 5 km of the project site boundary	3
High	Regional - Impacts extend beyond the site boundary and have a	4
	widespread effect- i.e. >5 km from project site boundary	
Very High	Global – Impacts extend beyond the site boundary and have a national or	5
	global effect	

Table 7: Duration of impacts

Rating	Description	Quantitative
		Rating
Very Low	Project duration – impacts expected only for the duration of the project	1
	or not greater than 1 year	
Low	Short term – impacts expected on a duration timescale of 1 to 2 years	2
Medium	Medium term – impacts expected on a duration timescale of 2-5 years	3
High	Long term – impacts expected on a duration timescale of 5-15 years	4
Very High	Permanent – impacts expected on a duration timescale exceeding 15 years	5

Table 8: Severity of Impacts

Rating	Description	Quantitative
		Rating
Very Low	Negligible – zero or very low impact	1
Low	Site specific and short-term impacts	2
Medium	Local scale and / or short-term impacts	3
High	Regional and / or long-term impacts	4
Very High	Global scale and / or permanent environmental change	5

Table 9: Probability of impacts

Rating	Description	Quantitative
		Rating
Highly	Likelihood of the impact arising is estimated to be negligible; <5%.	1
Improbable		
Improbable	Likelihood of the impact arising is estimated to be 5-35%.	2
Possible	Likelihood of the impact arising is estimated to be 35-65%	3
Probable	Likelihood of the impact arising is estimated to be 65-95%.	4
Very High	Likelihood of the impact arising is estimated to be > 95%.	5

These five criteria are combined to describe the overall significance rating (Table 10). Calculated significance of impact – determines the overall impact on (or risk to) a specified receptor and is calculated as: the product of the probability (P) of the impact occurring and the severity (S) of the impact if it were to occur (Impact = P \times S). This is a widely accepted methodology for calculating risk and results in an overall impact rating of Low (L), Low/Medium (LM), Medium (M), Medium/High (MH) or High (H). The significance of a particular impact is depicted in and assigned a particular colour code in relation to its severity (Table 11).

Table 10: Significance of Impacts				
Rating	Description	Quantitative Rating		
Low	P x S=1-3 (low impact significance)	L		
Low/Medium	P x S= 4-5 (low/medium impact	LM		
	significance)			
Medium	P x S=6-9 (medium impact significance)	М		
Medium High	P x S=10-14 (medium/high impact	M/H		
	significance)			
High	P x S=15-25 (High impact significance)	Н		
Positive	P x S= (Positive impact significance)	Positive		

Table 11: Perceived Significance of Impacts

Probability (P)	Severity (S)				
	1	2	3	4	5
1	L	L	L	LM	LM
2	L	LM	М	М	MH
3	L	М	М	MH	Н
4	LM	М	MH	Н	Н
5	LM	MH	Н	Н	Н

The impact significance rating should be considered by authorities in their decision-making process based on the implications of ratings ascribed below:

- **Insignificant**: the potential impact is negligible and will not have an influence on the decision regarding the proposed development;
- Low: the potential impact is very small and should not have any meaningful influence on the decision regarding the proposed development;
- Low/Medium: the potential impact may not have any meaningful influence on the decision regarding the proposed activity/development;
- **Medium**: the potential impact should influence the decision regarding the proposed activity/development;
- **Medium/High**: the potential impact will affect the decision regarding the proposed activity/development; and
- **High**: the proposed activity should only be approved under special circumstances.

Practicable mitigation and optimisation measures are recommended and impacts are rated in the prescribed way both without and with the assumed effective implementation of the recommended mitigation (and/or optimization) measures. Mitigation and optimization measures are either:

- Essential: measures that must be implemented and are non-negotiable; or
- Best Practice: recommended to comply with best practice, with adoption dependent on the proponent's risk profile and commitment to adhere to best practice, and which must be shown to have been considered and sound reasons provided by the proponent if not implemented.

12.2 The positive and negative impacts that the proposed activity (in terms of the initial site layout) and alternatives will have on the environment and the community that may be affected.

(Provide a discussion in terms of advantages and disadvantages of the initial site layout compared to alternative layout options to accommodate concerns raised by affected parties).

Impacted	Impact	Status of
Environment		impact
ESTABLISHMENT PHA	ASE	
Fauna and Flora	Destruction / loss of indigenous natural vegetation and plant species	Negative
	during site preparation	
	Impact on animal species	Negative
	Establishment and spread of declared weeds and alien invader	Negative
	plants	
Groundwater	Damage/contamination of groundwater resulting in hydrological	Negative
	impacts	
Air Quality	Dust emissions	Negative
Surface water	Deterioration of surface water from contaminated top soil run-off	Negative
Noise generation	Nuisance to surrounding landowners	Negative
	Disturbance of animals in surrounding game lodges	Negative
Soils	Physical disturbance of soils during land clearing	Negative
Socio Economic	Direct employment and skills development	Positive
Visual aspect	Visual Disturbance (vegetation clearance and temporary	Negative
	infrastructures including equipment on site)	
Cultural/Heritage-	Potential impact on heritage and archaeological resources	Undetermined
historical resources		at this stage
Waste generation	Generation of solid waste (e.g. littering)	Negative
Traffic	Increase of traffic in the area as vehicles access the sites	Negative
OPERATIONAL PHAS	E	
Soils	Physical disturbance of soils during land clearing	Negative
Social	Disturbance of surrounding landowners and local businesses	Negative
	Direct employment and skills development	Positive
Water resource	Damage to groundwater and surface water resulting in hydrological	Negative
	impacts	
Geology	Physical removal of rock material for logging and sampling purposes	Negative
	during drilling phase	
Noise generation	Nuisance to surrounding landowners and local businesses	Negative
	Disturbance of animals	Negative
Cultural-historical	Potential impact on heritage resources and archaeological	Undetermined
resources	resources	at this stage
DECOMMISSIONING		
Air quality	Dust emissions	Negative
Soil	Soil degradation	Negative
Noise generation	Nuisance to surrounding landowners	Negative
	Disturbance of wild animals on surrounding farms	Negative

Table 12 Positive and Negative impacts

Impacted	Impact	Status	of
Environment		impact	
Traffic	Increase of traffic in the area as vehicles exit the site	Negative	

12.3 The possible mitigation measures that could be applied and the level of risk.

(With regard to the issues and concerns raised by affected parties provide a list of the issues raised and an assessment/ discussion of the mitigations or site layout alternatives available to accommodate or address their concerns, together with an assessment of the impacts or risks associated with the mitigation or alternatives considered).

The mitigation measures have addressed in the Section 13 under Environmental Impact Assessment **12.4** Motivation where no alternative sites were considered.

- The proposed prospecting site, is targeted because of the historic data, current scientific data, of the alluvial diamonds, occurrence. The geological literature also indicates that certain specific environment setting should occur for the alluvial diamond to be deposited in an area, and geological desktop data support that the proposed site, had the required environmental setting for alluvial diamonds to be deposited, hence the application on this specific site only.
- The proposed prospecting license area is therefore regarded as the preferred site and alternative site have not been considered.

12.5 Statement motivating the alternative development location within the overall site.

(Provide a statement motivating the final site layout that is proposed)

Each of the prospecting phases is dependant in the results of the preceding phase. The location and layout of drill sites will be determined based on information derived from the desktop and geophysical surveys (non-invasive activities). Proposed drill sites will be selected so as to avoid known heritage sites, water courses, dwellings and infrastructure where practicable

12.6 Full description of the process undertaken to identify, assess and rank the impacts and risks the activity will impose on the preferred site.

(In respect of the final site layout plan) through the life of the activity. (Including (i) a description of all environmental issues and risks that were identified during the environmental impact assessment process and (ii) an assessment of the significance of each issue and risk and an indication of the extent to which the issue and risk could be avoided or addressed by the adoption of mitigation measures.)

In order to identify the potential impacts associated with the proposed prospecting activities the following steps were undertaken:

• The stakeholder consultation process is currently undertaken in a manner to be interactive, providing landowners and identified stakeholders with the opportunity to provide input into the project. This is a key focus, as the local residence has capabilities of providing site specific information, which may not be available in desktop research material. Stakeholders are requested to provide their views on the project and any potential concerns which they may have. All comments and concerns are captured and formulated into the impact assessment.

- A detailed desktop investigation was undertaken to determine the environmental setting in which the project is located. Based on the desktop investigations various resources were used to determine the significance and sensitivity of the various environmental parameters. The desktop investigation involved the use of:
 - > Detailed mapping based on existing data sources applicable to the study area
 - Geographic Information System base maps;
 - Literature and existing data/reports for the study area
- A site visit was conducted on the 11 of August 2020. The site visit was to ensure that the information gathered as part of the Desktop investigation reflects the current status of the land.
- The ratings of the identified impacts were undertaken in a quantitative manner as provided in Impact Assessment Section. The ratings were undertaken in a manner to calculate the significance of each of the impacts. The EAP also assesses the outcomes of the calculation to determine whether the outcome reflects the perceived and the actual views.
- The identification of management measures are done based on the significance of the impacts and measures that have been considered appropriate and successful, specifically as Best Practical and Economical Options.

13 ASSESSMENT OF EACH IDENTIFIED POTENTIALLY SIGNIFICANT IMPACT AND RISK

(This section of the report must consider all the known typical impacts of each of the activities (including those that could or should have been identified by knowledgeable persons) and not only those that were raised by registered interested and affected parties).

Table 13: Impact Assessment

NAME OF ACTIVITY	POTENTIAL IMPACT	ASPECTS	SIGNIFICANCE	MITIGATION TYPE	SIGNIFICANCE
		AFFECTED	If not		if mitigated
Site Establishment and drilling.	Disruption/alteration of ecological life cycles) due to noise, dust and lighting	Flora and fauna	mitigated Medium (-)	 Equipment with low noise emissions must be used. A dust monitoring system should be implemented. Reduce exterior lighting to that necessary for safe operation, and implement operational strategies to reduce spill light. Keep noise levels down as per the local municipality or national standards. 	Low (-)
Drill site	Loss of natural habitat/sensitivity	Flora and fauna	High (-)	 Clearings associated with core drilling should occur in as small a footprint as possible. The surrounding natural area that is not part of the layout design may not be disturbed or damaged. The site camps and laydown areas should be located in low sensitivity areas and should be demarcated. Core drilling should occur within disturbed areas or areas indicated as low sensitivity. Drilling should not take place within 30m of a watercourse/wetland. Re-vegetation where required after clearance should commence immediately after drilling. An environmental induction for all staff members must be mandatory. 	Low (-)
Prospecting activity	Conflict amongst community members and landowners. (the proposed project is located in an area that some local work in the mines and some are in the tourism sector) so a difference in lifestyle maybe a challenge. Especially considering project location.		Medium/high	 Community members in the tourism and nature conservation must be further engaged (preferably virtually), to address their concerns about prospecting and also highlight the importance Social measures to mitigate conflict around the project must be explored, seeking to address all comments made by the community. 	Low
Prospecting operational activities	Staff and drilling contractors poaching and hunting fauna	Fauna and flora	Medium (-)	 An environmental induction for all staff members must be mandatory. No animals may be harmed or killed during the operation of this project. Several staff members should complete a snake handling course in order to safely remove snakes from designated areas. Snakes should only be handled after inductions have taken place due to the risks of envenomation. 	Low (-)
Access roads, site establishment	Fauna mortality due to collisions with vehicles	Flora and fauna	Medium (-)	 An environmental induction for all staff members must be mandatory. All vehicle speeds associated with the project should be monitored and should be limited to 40 km/h (maximum). 	Low (-)

				 The ECO should monitor live animal observations in order to monitor trends in animal populations and thus implement proactive adaptable mitigation of vehicle movements. The ECO should ensure that often used access roads are watered in order to reduce dust 	
Drilling	Fauna mortality due to vegetation and ground clearing	Fauna and flora	Medium (-)	 An environmental induction for all staff members must be mandatory. Should holes or burrows be located at the drilling sites, it is suggested to either avoid these areas, or if this is not possible, to contact a zoological specialist to investigate and possibly remove any species located within them. Layout design should exclude natural areas, especially breeding habitat 	Low (-)
Drilling	Disruption/alteration of ecological life cycles) due to noise, dust and lighting	Flora and fauna	Medium (-)	 Equipment with low noise emissions must be used. A dust monitoring system should be implemented. Reduce exterior lighting to that necessary for safe operation, and implement operational strategies to reduce spill light. Keep noise levels down as per the local municipality or national standards. 	Low (-)
Drilling	Alien Invasive species management	Fauna and Flora	Medium (-)	 An environmental induction for all staff members must be mandatory. Alien vegetation control should take place during all phases of the proposed operation. Disturbance of natural areas should be avoided and the spread of alien flora into natural areas should be controlled. Continuous monitoring of the growth and spread of alien and invasive flora coupled with an adaptive management approach to identify suitable control mechanisms (e.g. mechanical, chemical or biological control). Mechanical control is preferred for this project. Cleaning of vehicles and equipment before entering natural areas to remove large deposits of foreign soils and plant material sourced from elsewhere 	Low (-)
Drilling	Loss of wetland habitat	Aquatic and wetlands	High (-)	 Prospecting activities undertaken within a watercourse or buffer area as determined by wetland specialist will result in application of a water use licence. Driving through wetland areas must be avoided when navigating towards drilling locations. All wetlands and associated 30 m buffer areas should be avoided If not possible, the soil disturbance and clearance of vegetation at drill pad areas must be limited to the absolute minimum required. 	Low (-)
0 Page	Hydrocarbon spillage	Aquatic and wetlands	High (-)	 Vehicles and equipment must be regularly serviced and maintained. Refuelling of vehicles and equipment must be done with care to minimise the chance of spillages. A spill kit must be available on each site where prospecting activities are in progress. 	Low (-)

				Any spillages must be cleaned up immediately to prevent further contamination	
	Destruction of graveyards/graves	Heritage	Medium (-)	Avoid destroying or damaging any graves/graveyards during prospecting operations. All graves/graveyards must be protected <i>in situ</i> .	Low (-)
Socio-economic	Creation of temporary jobs	Economic	Positive		Positive
	Determining viability of economic	Socio-	Positive		Positive
	resources	economic			
	Investment and growth in the	Socio-	Positive	Drilling contractors must use local companies to cater for their needs during the drilling activities (i.e.	
	local economy	economic		accommodation and food).	
Drilling and	Disturbance of landowner's daily	Socio-	Medium (-)	• Personnel are not permitted on other properties without permission.	Low (-)
decommissioning	operations.	economic		 No interference with daily farm operations. 	
				Compensate the landowner where necessary	
Drilling	Surrounding neighbours	Socio-	Medium (-)	Personnel are not permitted on other properties without permission.	Low (-)
		economic		Avoid conflict with surrounding landowners	
Drilling	Spillage of hydrocarbons and	Groundwater	Medium/High	Regular service of vehicles and machinery.	Low (-)
	other chemicals			 No storage or service of vehicles/machinery close to wetlands/watercourse. 	
				Monitoring of groundwater during drilling	
Drilling	Spillage of hudrocarbons and	Soil	Medium/High	Contaminated soil must be rehabilitated immediately	Low (-)
	other chemicals. No clear scraping			• The contractor must have spill kits, for soil remediation.	
	(dozing) be carried out unless			• Instead of dozing, rather that surface vegetation be cleared to make way for the drilling rig	
	absolutely necessary to establish			leaving the roots intact so that vegetation can coppice and regrow.	
	a level drill pad.			• Prior to any work commence all vehicles should be checked for leaks, and vehicles needing	
				to be fixed it should be done so, with drip trays underneath, to contain oil.	
Drilling	Spillage and runoff of fuel and	Surface Water		• Extra care must be taken when re-fueling to ensure that fuel doesn't over spill and reach the	Low (-)
	hydrocarbons			surface water bodies.	
				• The contractor must have spill kits, to contain spillages.	
				All spillages must be cleaned - up immediately	
Drilling	Generated from vehicles	Dust Pollution	Medium (-)	• The removal of vegetation will be minimized during stripping to reduce the effects of dust	Low (-)
	movements and drilling activities			pollution.	
				• Dust monitoring must be undertaken should dust emitted exceed the ambient dust levels.	
Drilling	Permanent removal of potential	Geology	High (-)	• Return cores that was drilled as material for drill whole rehabilitation.	Medium (
	ore material and geological				
	formations				
Decommissioning	Loss of Temporary job	Socio-	High (-)	• Train temporary personnel above management skills that can be transferred to other	Medium (
		economic		available jobs	
	Rehabilitation of drill sites	Flora and	Medium/High	Site must be rehabilitated as close as possible to its pre-drilling conditions	Low (+)
		fauna	_		

a) Summary of specialist reports.

(This summary must be completed if any specialist reports informed the impact assessment and final site layout process and must be in the following tabular form):-

13.1 Environmental impact statement

13.1.1 Summary of the key findings of the environmental impact assessment

In prospecting of this nature, majority of the activities are non-invasive, hence both environmental and socio economic impacts are low in terms of their significance. The invasive activities are limited to the boreholes that would be drilled, camp site and access roads which are very small when viewed in the context of the size of the farm.

The proposed prospecting have potential impact on soil, groundwater, archeological resources, flora, fauna, community, local business and watercourse. When mitigation measures are applied appropriately and as described on table 13, the potential impacts are low in significance, although the potential impacts are low, monitoring is still highly recommended to ensure compliance with the granted prospecting right conditions and to ensure mitigation measures are implemented appropriately.

All the impacts identified will occur for a limited period and the impacts will be localized to an area where drilling occurred. After drilling activities have been completed and the drill pads rehabilitated to predrilling status, the impacts will cease to exist.

13.1.2 Final Site Map

Provide a map at an appropriate scale which superimposes the proposed overall activity and its associated structures and infrastructure on the environmental sensitivities of the preferred site indicating any areas that should be avoided, including buffers .Attach as Appendix 4

The exact location of drilling points have not been identified. The sensitive areas will be identified during the planning phase of the project and no activities will be undertaken at any sensitive area. A detailed map can be produced after the geophysical surveys has been undertaken, although the map will be subjected to changes depending on the results of the preliminary drilling and assaying. Preliminary drilling points have been identified by the geologist, however, the points are subject to changes depending on the desktop and geophysical studies planned.

13.1.3 Summary of the positive and negative impacts and risks of the proposed activity and identified alternatives;

Positive and negative impacts associated with the proposed prospecting activities include:

- Destruction / loss of indigenous natural vegetation during site preparation;
- Impacts on plant species of concern during site preparation;
- Impacts on fauna;
- Establishment and spread of declared weeds and alien invader plants;
- Physical disturbance of soils during land clearing;
- Dust nuissance;
- Disturbance of the geological formation due to removal of rock material;
- Direct employment and skills development;
- Impact on groundwater system during invasive phase of the proposed development;
- Impact on surface water;
- Visual Disturbance ;
- Physical disturbance of soils during land clearing;

- Disturbance of surrounding landowners activities and/or livelihoods;
- Direct employment and skills development; and
- Potential impacts on heritage resources and archaeological resources

The proposed activities have low significance since these are short term activities, however socio-economic impacts such as employment has a medium significance. The probability of occurrence of an impact was determined and most of these activities can be controlled and impacts can be reduced or avoided. Generally prospecting activities have low impact on the environment. The planned activities negative impacts can be controlled and avoided or minimized therefore the layout does not require revision. Mitigation measures will be utilized to control, avoid and/or minimize all identified potential impacts.

14 PROPOSED IMPACT MANAGEMENT OBJECTIVES AND THE IMPACT MANAGEMENT OUTCOMES FOR INCLUSION IN THE EMPR

Based on the assessment and where applicable the recommendations from specialist reports, the recording of proposed impact management objectives, and the impact management outcomes for the development for inclusion in the EMPr as well as for inclusion as conditions of authorization.

Impact management objectives are described in terms of the Mitigation Hierarchy of the Lushika Services Impact Assessment Standard. The mitigation hierarchy is as follows:

- Avoid at Source: Reduce at Source: avoiding or reducing at source through the design of the Project (e.g., avoiding by placing or re-routing activity away from sensitive areas or reducing by restricting the working area or changing the time of the activity).
- Abate on Site: add something to the design to abate the impact (e.g., pollution control equipment, installation of noise silencers, operate in daylight hours).
- Abate at Receptor: if an impact cannot be abated on-site then control measures can be implemented off-site (e.g., noise barriers to reduce noise impact at a nearby residence or fencing to prevent animals straying onto the site).
- **Repair or Remedy:** some impacts involve unavoidable damage to a resource (e.g. agricultural land due to creating access, work camps or materials storage areas) and these impacts can be addressed through repair, restoration or reinstatement measures.
- **Compensate in Kind; Compensate Through Other Means:** where other mitigation approaches are not possible or fully effective, then compensation for loss, damage and disturbance might be appropriate (e.g., planting to replace damaged vegetation, financial compensation for damaged crops or providing community facilities for loss of resources, recreation and amenity space)

The EMPr will seek to achieve a required end state and describe how activities could have an adverse impact on the environment will be mitigated, controlled and monitored. The EMPr will address the environmental impacts during the Site establishment, Operational, and Decommissioning Phases of the proposed project. Due regard will be given to environmental protection during the entire project. A number of environmental recommendations will therefore be made to achieve environmental protection. The environmental and social objectives will be set to allow prospecting in an environmental and socially responsible manner while ensuring that sustainable closure can be achieved. To achieve closure, the correct decisions need to be taken during the planning phase of the project.

The overall goal for environmental management for the proposed is to construct and operate the project in a manner that:

- Minimizes the ecological footprint of the project on the local environment;
- Facilitates harmonious co-existence between the project and other land uses in the area;

• Contributes to the environmental baseline and understanding of environmental impacts of Prospecting activities in a South African context.

The following environmental management objectives are recommended for the proposed mineral prospecting development and associated infrastructure:

- Monitor soils so as to avoid unnecessary erosion, and implement erosion control measures to preserve the quality of the soil for rehabilitation;
- Development planning must restrict the area of impact to minimum and designated areas only;
- Monitor and prevent contamination, and undertake appropriate remedial actions;
- Limit the visual and noise impact on receptors;
- Avoid impact on possible heritage and archaeological resources;
- Promote health and safety of workers; and
- Limit dust and other emissions to within allowable limits.

15 ASPECTS FOR INCLUSION AS CONDITIONS OF AUTHORISATION.

Any aspects which must be made conditions of the Environmental Authorisation

Sinethobeka Projects (Pty) Ltd should comply with all Environmental legislations. Specific environmental legislation to be adhered to include; National Environmental Management Act, Act 107 of 1998 (NEMA) as amended in 2017 and Minerals and Petroleum Resources Development Act, Act 28 of 2002 (MPRDA)

- Notice must be given to landowners and surrounding landowners 1 month prior to any prospecting activities;
- Landowners and land occupiers should be engaged (re-consulted) at least 1 month prior to any site activities being undertaken once drill sites are known;
- A map detailing the drilling locations should be provided to the landowners as well as the DMR prior to commencement of prospecting activities;
- A record must be kept of the implementation of the EMPr measures and monitoring of the efficiency of the implemented measures;
- A buffer of 32m from wetlands and 100m from streams should be established during the site establishment and operational phase;
- Measures and recommendations suggested by specialist should be followed;
- An Environmental Control Officer should be appointed to do regular monitoring as suggested in the EMPr;
- All graves/graveyards should be protected in situ and a 30m buffer area should be applied where no prospecting activities may take place;
- All wetlands and watercourses should be protected in situ and a 30m buffer area should be applied where no prospecting activities may take place; The combined sensitivity map should be followed where no activity may take place within high sensitive areas; and
- Rehabilitation of drill holes should take place immediately after work has ceased and should be done in a responsible manner.

16 DESCRIPTION OF ANY ASSUMPTIONS, UNCERTAINTIES AND GAPS IN KNOWLEDGE.

(Which relate to the assessment and mitigation measures proposed)

- The EAP does not accept any responsibility in an event that additional information comes to light at a later stage of the process
- All information provided by the EAP was correct at the time it was provided
- The data from unpublished researches is valid and accurate
- The scope of this investigation is limited to accessing the potential environmental impacts associated with the proposed project;
- The public participation process has sought to involve key stakeholders and individual landowners. It is assumed that where participation has been sought from the organizational representative/s, that these parties have the authority to comment on behalf of their organisations;
- Third party information provided by the applicant is correct at the time of writing this report;
- Prospecting activities will take place in Phases and each phase is determined and dependent on the previous phase. Accordingly, the final drilling locations will only be determined later.

17 REASONED OPINION AS TO WHETHER THE PROPOSED ACTIVITY SHOULD OR SHOULD NOT BE AUTHORISED

17.1 Reasons why the activity should be authorized or not.

- Without implementation of prospecting activities the knowledge concerning the potential mineral resource within the prospecting right area will not be confirmed.
- With implementing the appropriate rehabilitation activities, the impacts associated with the drilling activities can be reversed
- With appropriate care and consideration the impacts resulting from drilling can be suitably avoided, minimized or mitigated ;

It is opinion of the EAP that the proposed activity be authorized, on the assumption that the environmental and social management commitments included in this BA/EMPr are adhered to, the project description remains as per the description provided in this document and considering the positive social impacts associated with the project. It should also be ensured that proper rehabilitation is provided for and that risks are controlled by having emergency plans in place.

17.2 Conditions that must be included in the authorization

Based on the site investigations and analysis of the EAP it is suggested that the proposed activity should be authorized due to the following:

- Monitoring of the required mitigation measures is to take place on site daily by the site Geologist, Annual monitoring audits are to take place by an appointed independent Environmental Assessment Practitioner (EAP) to compile the required annual environmental compliance report required by the DMR;
- The environmental impacts associated with the limited drilling activities are minimal provided that the proposed mitigation measures are implemented;
- The desktop studies have proven that the site is located on a mineralized zone, prospecting activities must be undertaken to confirm availability of alluvial diamonds;
- The option of not approving the activities will result in a significant loss to valuable information regarding the status of the alluvial diamonds present on these properties;

- In addition to this, should economically viable diamonds be present and the applicant does not have the opportunity to prospect, the opportunity to utilize these reserves for future phases will be lost as well;
- With appropriate care and consideration, the impacts resulting from drilling can be suitably avoided, minimized or mitigated;
- It has also been noted that mining sector is the pillar of South African economy and also provides employment opportunities for many; and

18 PERIOD FOR WHICH THE ENVIRONMENTAL AUTHORISATION IS REQUIRED.

The Prospecting Right has been applied for a period of five (5) years. The Environmental Authorisation should therefore allow for the five years of prospecting and one year for decommissioning and rehabilitation.

19 UNDERTAKING

Confirm that the undertaking required to meet the requirements of this section is provided at the end of the EMPr and is applicable to both the Basic assessment report and the Environmental Management Programme report.

The EAP undertakes that the information provided is correct, and that the comments and inputs from stakeholders and Interested and Affected parties have been correctly recorded in the report.

20 FINANCIAL PROVISION

State the amount that is required to both manage and rehabilitate the environment in respect of rehabilitation.

Operational rehabilitation has been catered for in budget lodged with the application in the PWP. In terms of the decommissioning rehabilitation (Rehabilitation quantum) the amount to be provided by bank guarantee or cash deposit is R40 603,40.

20.1 Explain how the aforesaid amount was derived.

			CALCULATIC	N OF THE QU	JANTUM		
Applicant: EAPs:	SINETHOBEKA (PTY) LTD LUSHIKA SERVICES			Ref No.: Date:		NC 30/5/1/1/2/12540 PR Sep-20	
			Α	В	С	D	E=A*B*C*D
No.	Description	Unit	Quantity	Master Rate	Multiplication factor	Weighting factor 1	Amount (Rands)
1	Dismantling of processing plant and related structures (including overland conveyors and powerlines)	m3	0	14,45	1	1	0
2 (A)	Demolition of steel buildings and structures	m2	0	201,35	1	1	0
2(B)	Demolition of reinforced concrete buildings and structures	m2	0	296,72	1	1	0
3	Rehabilitation of access roads	m2	5000	36,03	1	1	180150
4 (A)	Demolition and rehabilitation of electrified railway lines	m	0	349,71	1	1	0
4 (A)	Demolition and rehabilitation of non-electrified railway lines	m	0	190,75	0,52	2	0
5	Demolition of housing and/or administration facilities	m2	0	402,7	1	1	0
6	Opencast rehabilitation including final voids and ramps	ha	0	204951,85	1	1	0
7	Sealing of shafts adits and inclines	m3	0	108,09	1	1	0
8 (A)	Rehabilitation of overburden and spoils	ha	0	140732,19	1	1	0
8 (B)	Rehabilitation of processing waste deposits and evaporation ponds (non-polluting potential)	ha	0	175279,4	1	1	Page 2
8 (C)	Rehabilitation of processing waste deposits and evaporation ponds (polluting potential)	ha	0	509094,45	1	1	0
9	Rehabilitation of subsided areas	ha	0	117842,01	1	1	0
10	General surface rehabilitation	ha	0,98	111483,63	1	1	109253,9574
11	River diversions	ha	0	111483,63	1	1	0
12	Fencing	m	0	127,17	1	1	0
13	Water management	ha	0	42389,21	1	1	0
14	2 to 3 years of maintenance and aftercare	ha	0	14836,22	1	1	0
15 (A)	Specialist study	Sum	0	65000	1	1	0
15 (B)	Specialist study	Sum	0	0	1	1	0
					Sub Tota	al 1	289403,9574
1	Preliminary and General		34728	,47489	weighting fa	actor 2	34728,47489
2	Contingencies			28940	0,39574		28940,39574
					Subtota	12	353072,83
					VAT (15	%)	52960,92
					Grand To	otal	406034

Figure 11: Sinethobeka Projects (Pty) Ltd quantum calculations.

20.2 Confirm that this amount can be provided for from operating expenditure.

(Confirm that the amount, is anticipated to be an operating cost and is provided for as such in the Mining work programme, Financial and Technical Competence Report or Prospecting Work Programme as the case may be).

The Applicant has direct access to sufficient financial resources required as per the budget to enable it to conduct the proposed prospecting operation optimally in accordance with the Prospecting Work Program. The applicant has provided proof of financial ability during the application phase on the DMR SAMRAD system.

21 SPECIFIC INFORMATION REQUIRED BY THE COMPETENT AUTHORITY

21.1 Compliance with the provisions of sections 24(4) (a) and (b) read with section 24 (3) (a) and (7) of the National Environmental Management Act (Act 107 of 1998). The EIA report must include the:-

21.1.1 Impact on the socio-economic conditions of any directly affected person.

Provide the results of Investigation, assessment, and evaluation of the impact of the mining, bulk sampling or alluvial diamond prospecting on any directly affected person including the landowner, lawful occupier, or, where applicable, potential beneficiaries of any land restitution claim, attach the investigation report as an Appendix.

The farm owners will be affected during drilling as there will be restricted to the drilling site, potentially they might have to adjust their work on the farm that might affect the income negatively. Directly opposite the farmers may require to be compensated for the time at which drilling is happening on their farms, and this may be a positive impact, economically.

21.1.2 Impact on any national estate referred to in section 3(2) of the National Heritage Resources Act.

Provide the results of Investigation, assessment, and evaluation of the impact of the mining, bulk sampling or alluvial diamond prospecting on any national estate referred to in section 3(2) of the National Heritage Resources Act, 1999 (Act No. 25 of 1999) with the exception of the national estate contemplated in section 3(2)(i)(vi) and (vii) of that Act, attach the investigation report as Appendix 2.19.2 and confirm that the applicable mitigation is reflected in 2.5.3; 2.11.6.and 2.12.herein).

Mitigation measures proposed in this report include that no drill site will be located within 100 m of any identified heritage site (which may occur during the prospecting programme) based on the desktop work undertaken. Should any paleontological or cultural artefacts be discovered work at the point of discovery must stop, the location be clearly demarcated and SAHRA and NCHRA contacted immediately. Work at the discovery site may only be recommenced on instruction from SAHRA.

21.1.3 Other matters required in terms of sections 24(4) (a) and (b) of the Act.

(the EAP managing the application must provide the competent authority with detailed, written proof of an investigation as required by section 24(4)(b)(i) of the Act and motivation if no reasonable or feasible alternatives, as contemplated in sub-regulation 22(2)(h), exist. The EAP must attach such motivation as **Appendix**).

This Draft BAR and EMPr has been compiled in accordance with the NEMA (1998), EIA Regulations (2014, amended April 2017) and MPRDA (2002). The EAP managing the application confirms that this BAR and EMPr is being submitted for Environmental Authorisation in terms of the National Environmental Management Act, 1998 in respect of listed activities that have been triggered by application in terms of the Mineral and Petroleum Resources Development Act, 2002 (MPRDA) (as amended). Should the DMR require any additional information, this will be provided upon request. No reasonable or feasible alternatives exist for this Prospecting Right Application and as such, motivation for no alternatives has been provided in the relevant sections above.

1 DETAILS OF THE EAP

(Confirm that the requirement for the provision of the details and expertise of the EAP are already included in PART A, section 1(a) herein as required).

The details of the EAP are provided in section 1.1 of part A of this document.

2 DESCRIPTION OF THE ASPECTS OF THE ACTIVITY

(Confirm that the requirement to describe the aspects of the activity that are covered by the final environmental management programme is already included in PART A, section (1) (h) herein as required).

The requirement to describe the aspects of the activity that are covered by the final environmental management programme is already included in PART A.

3 COMPOSITE MAP

(Provide a map **(Attached as an Appendix**) at an appropriate scale which superimposes the proposed activity, its associated structures, and infrastructure on the environmental sensitivities of the preferred site, indicating any areas that any areas that should be avoided, including buffers)

There is no composite map given the phased activities required to determine the location of the drilling holes. Once the drilling holes have been determined and the temporary infrastructure location has been determined can a composite map be created. The location of the drill sites as well as the infrastructure may not be located in sensitive areas or within their respective boundaries. Refer to Appendix 2 and Appendix 3 for maps created.

4 DESCRIPTION OF IMPACT MANAGEMENT OBJECTIVES INCLUDING MANAGEMENT STATEMENTS

4.1Determination of closure objectives.

(Ensure that the closure objectives are informed by the type of environment described)

- Rehabilitation of areas disturbed as a consequence of prospecting to a land capability that will support and sustain a predetermined post-closure land uses;
- Removal of all infrastructure/equipment that cannot be beneficially re-used, as per agreements established, and returning the associated disturbed land to the planned final land use;
- Removal of existing contaminated material from affected areas;
- Establishment of final landforms that are stable and safe in the long run; Establishment and implementation of measures that meet specific closure related performance
- objectives

Environmental management must be integrated, acknowledging that all elements of the environment are linked and interrelated, and it must take into account the effects of decisions on all aspects of the environment and all people in the environment by pursuing the selection of the best practicable environmental option.

4.2 Volumes and rate of water use required for the operation.

Volumes of water cannot be determined at this point.

4.3 Has a water use license has been applied for?

Water Use Licence has not been applied for at this stage of the project.

5 IMPACTS TO BE MITIGATED IN THEIR RESPECTIVE PHASES

Measures to rehabilitate the environment affected by the undertaking of any listed activity.

Table 14: Impacts to be mitigated

POTENTIAL IMPACT	ASPECTS AFFECTED	MITIGATION MEASURES	COMPLIANCE WITH STANDARDS	TIME PERIOD FOR IMPLEMENTATION		STANDARD TO BE ACHIEVED
SITE ESTABLISHMENT PHASE	•			•		
Site Establishment- access roads	s, to prospecting sites	s, establishment of the campsite, physical surveying of the site and p	egging of drilling boreholes			
Loss of top soils and soil erosion		Topsoil must be stored separately from subsoil and all soils must be stored in a way that there will be no erosion, also be less susceptible to being washed away.	NEMA principles. Applicable guidelines from NEM:BA and Department of Agriculture, Forestry and Fisheries (DAFF) and Conservation of	Establishment	Control	Return as close as possible to pre-prospecting environment
			AgriculturalResourcesAct(CARA)regarding removal of speciesGeneral implementation of activities takingMining and Biodiversity Guidelines intoaccount			
Loss of natural vegetation in the affected areas.	Flora.	Site clearance will be limited to only areas where invasive prospecting activities will be undertaken Ensure minimal disturbance of vegetation when conducting geophysical surveys and geological mapping. No vegetation clearance or tree removal should take place prior to a suitable qualified specialist have identified the species and the necessary permits and licenses have been obtained for removal of	species in terms of NEM:BA General implementation of activities taking Mining and Biodiversity Guidelines into	Establishment	Control through visual monitoring and inspection	Adhere to rehabilitation standards and Biodiversity Guidelines
Migration of animal life due to disturbance caused proposed project	Fauna	protected or endangered species. Use sites with most degraded environment for the site development. Trapping and killing of fauna is prohibited at the prospecting site. Prospecting activities must be done within working hours to ensure birds that nest in around the farm are less impacted by noise and dust.	Biodiversity Act and its guidelines into account.	During Establishment phase	Control through visual monitoring and inspection	Minimize impact on fauna
Deterioration of water quality in the nearby Water courses and within the groundwater regime.	Surface and Ground Water.	Only well maintained equipment may be used on site, to ensure less contamination of water bodies by hydrocarbons and oils as a result of spillages. The drilled boreholes must be appropriately capped.	compliance with NWA, 1998 and DWS	During Establishment Phase	Avoid	Minimize the impacts on sensitive areas such as wetlands and streams.
Air pollution through emissions from the vehicles and equipment used on the drilling site.	Air quality.	Dust suppression will be conducted in areas with excessive dust emissions. Traffic will be restricted to demarcated areas. Traffic volumes and speeds within the drilling site will be controlled.	National Environmental Management Air Quality Act.	Throughout Site establishment Phase	Minimize impact	The dust emissions are not to exceed the ambient air quality standards for rural areas
Increased noise levels.	Noise aspects	Limit the maximum speed to 30 km/h or less, subject to risk assessment.	National Noise Control Regulations, SANS10103:2008 guidelines.	Throughout the Site Establishment phase	Minimize impacts	The noise levels from the drilling sites will be managed and levels will be within the

		Less noisy equipment will be used, the equipment will be kept in good working order and the equipment will be fitted with correct and appropriate noise abatement measures.				regulated noise levels as set by the regulations
Visual impacts on the surrounding communities, from the site establishment.	Visual aspects. Neighboring occupants	Lighting will be conducted in a way that will decrease the impacts on visual aspects at night times.	Measures will be undertaken to ensure that the visual aspects from the site comply with the relevant visual standards and objectives including Municipal By Laws.	Throughout the duration of the Site establishment phase	Minimize impact	Ensure that all operations during the site establishment phase do not result in detrimental visual impacts on surrounding properties, communities and road
Impact from the influx of job seekers and employment of farm laborers.		Recruitment will not be undertaken on site. Farm laborers will not employed unless agreed to with the farm owners. Ensure that all laborers are trained and adhere to all health and safety standards	Measures taken will be in line with the company's recruitment policies. Occupational Health and Safety Act	Throughout Site establishment Phase	Control	Comply with all national health and safety standards as well as adhere to the company's recruitment policies.
Excessive Waste generation	Soil and Visual impacts	Minimize littering on site and ensure that all laborers are trained in environmental awareness. Bins (sufficient number and capacity) to store general and hazardous produced on a daily basis shall be provided at each drilling site. The waste bins must be sealed to avoid, leakage of leachate material and must be waterproof so that rain water cannot enter into them. Bins shall be emptied on a weekly basis or if there is a nauseous smell coming from them or vectors are breading within them, at a registered landfill site An integrated waste management approach shall be used, based on the principles of waste minimization, reduction, re-use and recycling of materials.		Throughout the site establishment phase	Avoid	Avoid the excessive generation of general waste during this phase
POTENTIAL IMPACT	ASPECTS AFFECTED	MITIGATION MEASURES	COMPLIANCE WITH STANDARDS	TIME PERIOD FOR IMPLEMENTATION		STANDARD TO BE ACHIEVED
OPERATIONAL PHASE			·			
Exploration: Diamond Core drilli	ng of the exploration	boreholes, stockpiling, Drilling, use of campsite and rehabilitation of	f the drilling sites			
of the Soil profile Disturbance of ecological systems through destruction of natural vegetation. Disturbance to current land use	Land Capability and natural vegetation	Ensure that the land owners' borehole yield is observed during the drilling operation. Should it be proven that the operation is indeed affecting the quantity and quality of groundwater available to users and surrounding water resources, the affected parties must be compensated	leak handling). Incident Reporting System; Environmental Inspections; Planned Maintenance System; water quantity (abstraction) monitoring; continued communication with surrounding landowners.	Throughout operational phase	Control	Return as close as possible to pre-prospecting environment
Establishment of campsite and drilling operation may result in contamination of surface	Surface and water	All the machinery on site must inspected on twice a day (before and after use). All vehicles that needs to be fixed, it must be done off site. A designated person within the team must be tasked to	Water management measures in compliance with NWA (National Water Act) 1998 and GN 704, 1999.	Throughout operational phase	Minimize	Maintain groundwater quality

water run-off by hydrocarbon		ensure health and safety, also responsible for refueling of vehicles,				
fluids and sedimentation		he/she must ensure there are no spillages on site.				
Air pollution caused by vehicle	Air Quality	Dust suppression should be practiced during the operational	National Environmental Management Air	Throughout the	Control and	Maintain air quality
emissions and dust		phase	Quality Act	operational phase	minimize	
		Drilling vehicles should be regularly maintained in order to				
		minimize greenhouse gas emission				
Water coursesdestruction	Aquatic and	A buffer of 32m from wetlands and 100m from watercourses	National Environmental Management Act	Throughout the	Avoid	Protect aquatic and terrestria
and loss of aquatic habitat	terrestrial	should be maintained during the all prospecting activities.	National Environmental Management	operational phase		ecosystems in as far as possible
	components	Remove or eradicate all alien invasive vegetation growing on	Waste t Act			
		stockpiles or in any area of the drilling site footprint.	National Water Act (NWA)			
			National Environmental Management:			
			Biodiversity Act (NEMBA)			
Noise impacts	Fauna and	Provide employees with ear plugs	National Noise Control Regulations	Throughout the	Minimize	Minimal noise
	Adjacent	Use equipment that produces minimal noise as far as possible	SANS 10103:2008	operational phase		
	landowners/	Avoid working outside normal working hours (i.e. 08:00 to 17:00)				
	occupants	and during weekends				
	occupanto	All machinery and equipment must be maintained in good working				
		order, and fitted with approved and specified muffler systems.				
		Compliance with local by-laws and regulations regarding the noise				
		and hours of operation				
Visual impacts	Neighbouring	Visual screening methods could be used on site to reduce visual	National Road Traffic Act	Throughout the	Control	Minimize visual impacts
visual impacts		_		operational phase	Control	
	occupants	impacts.		operational phase		
		Lighting will be conducted in a manner that will reduce the visual				
land the set of the se	llesitere fretunes	impact at night times.	Couth African Haritage Decourses Agener	Thursday the	Cham and avaid	
Impacts on heritage features	Heritage features	If item(s) of historical importance/archeological resource is		e e	Stop and avoid	Protect heritage features
	on-site	intercepted during drilling, all drilling activities must stop		operational phase		
		immediately, and SAHRIS must be contacted and an archeologist				
		must be brought on site to make assessment on such item(s), and				
		seek recommendations from SAHRIS on the process of its removal				
		and the removal must be monitored by an archeologist and he/she				
		can give a directive if prospecting can continue or not.				
Health and safety impacts	Socio economic	Neighboring occupants should be warned about any disruptions	Occupational Health and Safety Act	•	Avoid	Avoid health risks and injury
	aspects	prior the commencement of the activity		operational phase		incidents
	Employees and	Ensure that health and safety measures are put in place to protect				
	land occupants	employees and Neighboring occupants				
		Provide employees with personal protective Equipment (PPE)				
Traffic impacts	Traffic movement	Prospecting vehicles must be restricted to the site and must	National Traffic Act	Throughout the	Avoid	Avoid traffic congestion
		adhere to designated speed limit at all times.		operational phase		
Introduction of weeds and	Flora	All sites disturbed by prospecting activities must be monitored for	NEM:BA	Throughout the	Control and	Control in order to avoid alier
alien invasive plants		exotic or invasive plant species and weeds.	CARA	operational phase	avoid	plants invasion
		Site clearance will encourage the introduction of alien invasive				
		plant species; Sinethobeka Contractor should train the laborers on				
		the removal and disposal of alien vegetation (mechanical and				
		chemical).				
		Chemical (herbicides) or mechanical removal may be used. If				
		chemical methods are used the method of use is to be undertaken				

		in accordance with manufacturer's specification for the weeds and			
		this method and management is to be approved by the ECO			
		Any eradicated exotic/invasive plant or weed vegetation must be			
		removed from site and disposed of at an approved waste disposal			
		facility or an alternative eradication method approved by the			
		competent authority			
Soil erosion	Soil	Erosion protection measures are to be undertaken. Daily erosion	Rehabilitation in terms of MPRDA and	Throughout the Control	and Ensure that soil erosion is
		protection monitoring is to take place at each drilling site prior to	NEMA principles.	operational phase Remedy	minimized
		commencement of the daily works. If any erosion is identified it is	General implementation of activities taking		
		to be remediated prior to the commencement of works.	National Environmental Management		
		Daily erosion checks are to be undertaken on the sump area. If	Biodiversity Act and its guidelines into		
		cracks or erosion is identified the side walls are to be battered back			
		to ensure a safe environment for all.			
		Drainage channels must be kept free draining at all times.			
		No pooling of water will be allowed, drainage diversions must be			
		provided to prevent scour of the site, and this is also to direct			
		water away from the impacted area to prevent erosion.			
Waste generation	Soil and Visual	Minimize littering on site and ensure that all laborers are trained	_	Throughout the Avoid	Avoid the excessive generation
	impacts	in environmental awareness.	Waste Management Act	operational phase	of general waste during this
		Bins (sufficient number and capacity) to store general and			phase
		hazardous produced on a daily basis shall be provided at each			
		drilling site.			
		The bins are to be vandal proof; sealed bins that cannot leak			
		leachate material and waterproof that rain water cannot enter			
		into them.			
		Bins shall be emptied on a weekly basis or if there is a nauseous			
		smell coming from them or vectors are breading within them.			
		An integrated waste management approach shall be used, based			
		on the principles of waste minimization, reduction, re-use and			
		recycling of materials.			
POTENTIAL IMPACT	ASPECTS	MITIGATION MEASURES	COMPLIANCE WITH STANDARDS	TIME PERIOD FOR MITIGATION	STANDARD TO BE ACHIEVED
	AFFECTED			IMPLEMENTATION TYPE	
DECOMMISSIONING PHASE					
Removal of temporary infrastru	cture and final rehab	ilitation of disturbed areas			
Compaction and	Soil	All vehicles and machinery used at the rehabilitation site must be	Rehabilitation in terms of MPRDA and	Throughout the Avoid	Rehabilitation of drilling sites
contamination of soils within		kept in good working order.	NEMA principles.	Decommissioning	shall be undertaken in line with
the rehabilitation site.		No repairs of vehicles or machinery will be conducted at the		Phase	closure objectives and in
		rehabilitation site unless it is emergency repairs, which will be			consultation with landowners.
		conducted on protected ground.	account.		
		Movement of vehicles and machinery should be limited to			
		demarcated routes, which will be rehabilitated when no longer in			
De instatement of the	C - 11	USE			
	Soil	Ensure that the soil in the vicinity of the rehabilitation site is not		Throughout the Avoid	Rehabilitation of drilling sites
productivity, land capability,		detrimentally impacted.	NEMA principles	Decommissioning	shall be undertaken in line with
land use and topographical		All the waste from demolition must collected from site for		Phase	closure objectives and in
patterns.		disposal.			consultation with landowners.

				•	•	
		Once the area is shaped correctly the compacted areas are to be	General implementation of activities taking			
		ripped at 300mm and topsoil is to be replaced.	Biodiversity Act and its guidelines into			
		Areas that have not had topsoil striped are to be monitored for	account.			
		alien plant growth and vegetation recovery. If after a year the				
		vegetation has not recovered the area is to be hand seeded with a				
		Highveld indigenous grass				
Pollution of surface	Surface water	Ensure that the rehabilitation of the site does not have	The surface water leaving the rehabilitation	Throughout the	Avoid	Rehabilitation of drilling sites
water environment		detrimental impacts on the surface water environment.	site will comply with the Department of	Decommissioning		shall be undertaken in line with
			Water and Sanitation target of water	Phase		closure objectives and in
			quality parameters.			consultation with landowners.
Potential injuries to fauna and	Geology and social	Ensure that all drill holes have been refilled with rocks and or	Rehabilitation in terms of MPRDA and	Decommissioning	Avoid	Rehabilitation of drilling sites
residents due to Geological		cement to avoid potential injuries to fauna and residents.	NEMA principles	Phase		shall be undertaken in line with
instability.			Occupational Health and safety Act			closure objective
Air pollution from rehabilitation site.	Air Quality	Where necessary, wet suppression will be conducted at areas with excessive dust emissions. Vehicles and machinery will be well maintained. The traffic volumes and speed within the rehabilitation site will be controlled	_	Throughout the Decommissioning Phase	Avoid	Rehabilitation of drilling sites shall be undertaken in line with closure objectives and in consultation with landowners.
Migration of animal life due to	Fauna	Use sites with most degraded environment for the site	General implementation of activities taking	During Drilling	Control through	Minimize impact on fauna
disturbance caused proposed		development.	Biodiversity Act and its guidelines into	phase	visual	
project		Trapping and killing of fauna will be prohibited at the prospecting			monitoring and	
		site.			inspection	
Generated noise from the	Noise	Smaller or less disruptive equipment should, where possible, be	National Noise Control Regulations,	Throughout the	Avoid	Rehabilitation of drilling sites
rehabilitation site		used when working near receptors.	SANS10103:2008 guidelines.	Decommissioning		shall be undertaken in line with
		Equipment will be well maintained and fitted with the correct and	-	Phase		closure objectives and in
						•
		appropriate noise abatement measures.				consultation with landowners.
		appropriate noise abatement measures.				Ensure that the rehabilitation
		appropriate noise abatement measures.				

6 FINANCIAL PROVISION

6.1Determination of the amount of Financial Provision.

A total of R 40 603.40 is required to both manage and rehabilitated the environment in respect of rehabilitation. Sinethobeka Projects must update and review the quantum of the financial provision annually.

6.2Describe the closure objectives and the extent to which they have been aligned to the baseline environment described under the Regulation.

For a prospecting operation such as this, the primary closure and environmental objectives are to:

- Minimize the area to be disturbed and to ensure that the areas disturbed during the prospecting activities are rehabilitated and stable, as per the commitments made in this EMP;
- Sustain the pre-prospecting land use; and
- To record and communicate the results of the monitoring programme during decommissioning to the participating stakeholders.

The closure objectives for mining internationally and in South Africa focuses on the restoration of previous land use capabilities, the zero-net loss of biodiversity, and the satisfaction of community requirements.

Rehabilitation measures have been designed to meet closure objectives: The objectives of rehabilitation and closure are:

- To ensure closure complies with the Mineral and Petroleum Resources Development Act 28 of 2002;
- To ensure that the mining footprints are rehabilitated to an acceptable standard, where there is ecosystem functioning and that all environmental and social risks have been reduced and do not pose any threat to the environment post mine-closure;
- To ensure that the goals which were specified in the rehabilitation plan have been met and that the land may have a sustainable use;
- To implement management strategies that will ensure that the negative impacts (risks) associated with the Borrow pit is eliminated or minimized to acceptable standards;
- To leave the area in a manner that is environmentally safe and does not pose any health risks to the Neighbouring communities.

7 CONFIRM SPECIFICALLY THAT THE ENVIRONMENTAL OBJECTIVES IN RELATION TO CLOSURE HAVE BEEN CONSULTED WITH LANDOWNER AND INTERESTED AND AFFECTED PARTIES.

The environmental objectives in relation to closure will be consulted with the farmers and affected parties. It will be explained that should the prospecting yield negative results, then the end use for area will revert to its pre-prospecting land use (minutes to be incorporated on the final report). The end-use of the area will therefore not be changed by the prospecting operations.

8 PROVIDE A REHABILITATION PLAN THAT DESCRIBES AND SHOWS THE SCALE AND AERIAL EXTENT OF THE MAIN MINING ACTIVITIES, INCLUDING THE ANTICIPATED MINING AREA AT THE TIME OF CLOSURE.

Aspect/ Impact	Rehabilitation Measure	Monitoring Frequency & Responsibility
Removal of drilling infrastructure structures	 Clear and completely remove from site all storage containers, signage, temporary services, fixtures and any other temporary works; and Ensure that all access roads utilized during site establishment (which are not earmarked for closure and rehabilitation) are returned (as far as possible) to their state prior to site establishment. 	Once-off; Sinethobeka projects .
Vegetation clearing/Replanting	 Remove any emerging alien and invasive vegetation to prevent further establishment; All planting work is to be undertaken by suitably qualified personnel making use of the appropriate equipment; Transplant during the winter (between April and September); and Plant indigenous plants to minimize the spread of alien and invasive vegetation. 	When re- vegetation is done and in blooming season; Sinethobeka projects or sub- contractor appointed
Topsoil replacement	 Replace and redistribute stockpiled topsoil together with herbaceous vegetation, overlying grass and other fine organic matter in all disturbed areas of the prospecting site, including temporary access routes and roads. Replace topsoil to the original depth. Prohibiting the use of topsoil suspected to be contaminated with the seed of alien vegetation. Alternatively, the soil is to be sprayed with specified herbicides. Where local soil has poor drainage, broken rock (Approx. 75 mm in diameter) must be placed to a depth of 150mm at the bottom of the planting hole prior to planting and backfilling with approved plant medium mixture. 	Once-off; Sinethobeka projects.
Waste and Rubble Removal	 Remove from site all domestic waste and dispose of in the approved manner at a registered waste disposal site. 	Once-Off; Sinethobeka projects

Table 15: Rehabilitation Plan

Aspect/ Impact	Rehabilitation Measure	Monitoring Frequency & Responsibility
Solid and Hazardous Waste	 Dispose of all hazardous waste not earmarked for reuse, recycling or resale at a registered hazardous waste disposal site. Remove from site all temporary fuel stores, hazardous substance stores, hazardous waste stores and pollution control sumps. Dispose of hazardous waste in the approved manner. Do not hose oil or fuel spills into a storm water drain or sewer, or into the surrounding natural environment. Dispose of all visible remains of excess cement and concrete after the completion of tasks. Dispose of in the approved manner (drilling cores). 	Once-off; Sinethobeka projects
Erosion protection	 Protect all areas susceptible to erosion and ensure that there is no undue soil erosion resultant from activities within and adjacent to the drilling site. Retain shrubbery and grass species wherever possible. Perform regular monitoring and maintenance of erosion control measures. 	After rainfall events; Sinethobeka projects. or sub- contractor appointed

8.1 Explain why it can be confirmed that the rehabilitation plan is compatible with the closure objectives.

Sinethobeka Projects is required to make the prescribed financial provision for the rehabilitation or management of negative environmental impacts. If the Sinethobeka Projects fails to rehabilitate or manage any negative impact on the environment, the DMRE may, upon written notice to the company, use all or part of the financial provision to rehabilitate or manage the negative environmental impact in question. Sinethobeka Projects will specify that the appointed contractor is required to comply with all the environmental measures specified in the EMP. This will include avoiding unnecessary disturbance of natural vegetation and the rehabilitation of each drill site, immediately after drilling has been completed. All tracks to the drill sites must be rehabilitated at the end of the prospecting programme. The financial provision provides for the final checking of all sites before site clearance

8.2Calculate and state the quantum of the financial provision required to manage and rehabilitate the environment in accordance with the applicable guideline.

Operational rehabilitation has been catered for in the Budget lodged with the application in the Prospecting Work Programme. In terms of decommissioning rehabilitation (or the so-called Rehabilitation Quantum

8.3Confirm that the financial provision will be provided as determined.

The Budget has been prepared by the applicant as part of the Prospecting Work Programme and that includes a provision for Rehabilitation in the prospecting budget. The applicant confirms herewith that the amount can be (and will be) provided from operating expenditure. The quantum must be approved by the DMR after which the applicant will provide for the quantum by way of bank guarantee.

9 MECHANISMS FOR MONITORING COMPLIANCE WITH AND PERFORMANCE ASSESSMENT AGAINST THE ENVIRONMENTAL MANAGEMENT PROGRAMME AND REPORTING THEREON, INCLUDING

- a) Monitoring of Impact Management Actions
- b) Monitoring and reporting frequency
- c) Responsible persons
- d) Time period for implementing impact management actions
- e) Mechanism for monitoring compliance

Table 16: Mechanisms for monitoring compliance

SOURCE ACTIVITY	IMPACTS REQUIRING	FUNCTIONAL REQUIREMENTS FOR	ROLES AND RESPONSIBILITIES	FREQUENCY AND TIME
MONITORING AND	MONITORING PROGRAMMES	MONITORING		PERIODS FOR
REPORTING				IMPLEMENTING IMPACT
				MANAGEMENT ACTIONS
Site Establishment	• Dust	Daily dust suppression	Geologist and Project	Daily and monthly
/construction.	Noise	Monthly dust bucket	Manager	
	 removal of vegetation 	monitoring		
	• disruption of animal life			
	 habitat destruction 			
	 loss of geology 			
	 change in topography 			

Traffic management	 Dust noise animal life disruption Traffic Congestion 	 Monitor dust fallout levels monthly and Noise level Monitor the time frames in which heavy vehicles travel on main roads and national roads. Geologist and Project Manager 	Monthly and when necessary
Ablution Facility	Land contaminationWater contaminationhealth hazard	 service the toilet facility Geologist and Project monitor water quality Manager 	When necessary and monthly
Existing/Access routes	 dust animal life disruption Monitor dust. 	 Monitor dust fall out Geologist and Project levels Monitor speed on the road 	Monthly and when necessary

10 INDICATE THE FREQUENCY OF THE SUBMISSION OF THE PERFORMANCE ASSESSMENT/ ENVIRONMENTAL AUDIT REPORT.

Regular monitoring of all the environmental management procedures and mitigation measures shall be carried out by Sinethobeka Projects in order to ensure that the provisions of this EMPr are adhered to. Formal monitoring and performance assessment of the EMP will be undertaken on an annual basis.

11 ENVIRONMENTAL AWARENESS PLAN

11.1 Manner in which the applicant intends to inform his or her employees of any environmental risk which may result from their work.

The following Environmental Awareness Training that will be implemented by Sinethobeka Projects in order to inform employees and contractors of the environmental risk that may result from their work, or the risk of their interaction with the sensitive environment. The training will be conducted as part of the induction process for all new employees (including contractors) that will perform work in terms of the proposed activities. Proof of all training provided must be kept on-site. The Environmental Awareness Training will, as a minimum cover the following topics within Table 17

Tuble 17. Environmentul Awareness Flan	
Air Quality	 Activities that may result or mitigate impact on air quality; speeding on roads, the requirements for dust suppression, etc. Negative impacts on the receiving environment if mitigation measures are not implemented.
Surface and groundwater	 Risks to surface and groundwater, e.g. fuel and chemical handling and further risks of erosion or damage to riparian vegetation. How incidents should be reported, and emergency requirements. The importance to reuse water and to prevent spillages.
Cultural Heritage	 To respect all cultures and believes. How to report any sightings of heritage importance as identified during operation activities (e.g. fossils)
Fauna	 Overview of the fauna found on/around site and the uniqueness thereof. Mitigation measures that all contractors and employees need to abide by. No contractor or personnel allowed to catch or kill any species, and how any sightings should be reported if further actions are required (e.g. to catch and release).
Flora	 Overview of the flora diversity on site, and the rare and endangered nature thereof.

Table 17: Environmental Awareness Plan

	 Measures taken by the company to protect species. No contractor or personnel allowed to remove, harvest or destroy any flora species unless clearly instructed based on the operational plans.
Waste management	 Measures to avoid waste generation and to participate in waste minimization/reduction.
Traffic strategies.	 To stay on designated roads and not create new roads on areas that will not be used for prospecting purposes. To be aware of the fauna species and to be on the lookout and avoid collisions.
Emergency Preparedness and Response	 How to report any emergency or incident. Incident and emergency reporting requirements
General rules and conduct	 Respect for the sensitive environment. Do not litter. Respect for each other and for different cultures. Safety and health requirements

11.2 Manner in which risks will be dealt with in order to avoid pollution or the degradation of the environment.

All employees must be provided with environmental awareness training to inform them of any environmental risks which may result from their work and the manner in which the risks must be dealt with in order to avoid pollution or the degradation of the environment. Employees should be provided with environmental awareness training before prospecting operations start. All new employees should be provided with environmental environmental awareness training. Induction courses will be provided to all employees by a reputable trainer.

12 SPECIFIC INFORMATION REQUIRED BY THE COMPETENT AUTHORITY

(Among others, confirm that the financial provision will be reviewed annually).

All potential risks have been identified within this document and are to be communicated to all contractors and all contractors and is indicated in the EMPr which will be available to all staff. Environmental training needs for each section should be identified and addressed to ensure environmental management is part of day to day operations. The environmental risk responsibilities guide the training requirements of each individual. Environmental training recommended for the different levels of management guide the training needs identification process. This is a minimum guideline and any additional training can be added where section specific issues or high risk items require training and awareness. It is the responsibility of the line manager to ensure environmental training needs for individual staff members are identified, agreed to, facilitated and tracked.

An environmental audit report will be submitted annually as per DMR requirements.

13 UNDERTAKING

The EAP herewith confirms

- f) the correctness of the information provided in the reports \bigotimes
- g) the inclusion of comments and inputs from stakeholders and I&APs ;
- h) the inclusion of inputs and recommendations from the specialist reports where relevant; and
- That the information provided by the EAP to interested and affected parties and any responses by the EAP to comments or inputs made by interested and affected. Parties are correctly reflected herein.

Signature of the environmental assessment practitioner:

Lushika Services (Pty) Ltd Name of company:

30 October 2020 Date:

-END-

14 APPENDICES

Appendix 1: Qualifications of EAP Appendix 2: C.V of EAP Appendix 3: Locality Map Appendix 4: Final Site Map Appendix 5: Public Participation