HERITAGE SURVEY OF THE PROPOSED SIBAYA NODE 6 DEVELOPMENT, UMDLOTI, KWAZULU NATAL.

FOR TONGAAT HULETT

DATE: 5 JUNE 2018

By Gavin Anderson

Umlando: Archaeological Surveys and Heritage

Management

PO Box 102532, Meerensee, 3901

Phone: 035-7531785

Cell: 0836585362




TABLE OF CONTENT

INTRODUCTION	5
KWAZULU-NATAL HERITAGE ACT NO. 4 OF 2008	10
METHOD	.12
Defining significance	13
RESULTS	16
DESKTOP STUDY	16
Colonial history of the general area	16
Archival Maps	. 19
PALAEONTOLOGICAL IMPACT ASSESSMENT	
FIELD SURVEY	
2931CA 080	
2931CA 081	
2931CA 082	
2931CA 084	
UMDL01	
UMDL02	
UMDL03	
UMDL04	
UMDL05	
UMDL06	
UMDL07	
UMDL08	
BUILDINGS	
MANAGEMENT PLAN	
CONCLUSION	
REFERENCES EXPERIENCE OF THE HERITAGE CONSULTANT	
DECLARATION OF INDEPENDENCE	
APPENDIX A	
PALAEONTOLOGICAL IMPACT ASSESSMENT	
PALAEONTOLOGICAL IIVIPACT ASSESSIVIENT	. 50
TABLE OF FIGURES	
TABLE OF FIGURES	
FIG. 1 GENERAL LOCATION OF THE STUDY AREA	6
FIG. 2: AERIAL OVERVIEW OF THE STUDY AREA	
FIG. 3: TOPOGRAPHICAL OVERVIEW OF THE STUDY AREA	
FIG. 4: SCENIC VIEWS OF THE PIPELINE ROUTE	9
TABLE 1: SAHRA GRADINGS FOR HERITAGE SITES	15
FIG. 5: LOCATION OF KNOWN HERITAGE SITES NEAR THE STUDY AREA	
Fig. 6: SURVEYOR GENERAL MAP OF COTTONLANDS (1862)	
FIG. 7: STUDY AREA IN 1937	
FIG. 8: STUDY AREA IN 1969	
FIG. 9: PALAEONTOLOGICAL SENSITIVITY MAP	
TABLE 2: LOCATION OF RECORDED SITES AND FEATURES:	27
FIG. 10: LOCATION OF RECORDED SITES	28
FIG. 11: LOCATION OF FEATURES AND ARTEFACT CONCENTRATIONS AT 2931CA 080.	31
FIG. 12: ARTEFACTS FROM 2931CA 080	32
FIG. 13: PARTIAL SUGARCANE COVERING AT OF 2931CA 082	34
FIG. 14: POTTERY AND OTOLITH AT UMDL01	
FIG. 15: POTTERY SHARDS AT UMDLO02	37
FIG. 16: LOCATION OF UMDL03	38
FIG. 17: ARTEFACTS AT UMDL04	40
FIG. 18: ARTEFACTS FROM UMDL05	41
FIG. 19: SHELL MIDDEN AND POTTERY AT UMDL06	43

Page 3 of 74 FIG. 20: LOCATION OF VARIOUS FEATURES AT UML007 45 FIG. 21: SURFACE OF A SHELL MIDDEN AT UML07 46 FIG. 22: VIEW OF UMDL08 47 FIG. 23: LOCATION OF BUILDINGS AT SIBAYA NODE 6 49 FIG. 24: BUILDINGS AT THE EQUESTRIAN CENTRE 50 FIG. 25: REMAINING HOUSES FROM THE 'COMPOUND' 51

Abbreviations

HP	Historical Period
IIA	Indeterminate Iron Age
LIA	Late Iron Age
EIA	Early Iron Age
ISA	Indeterminate Stone Age
ESA	Early Stone Age
MSA	Middle Stone Age
LSA	Late Stone Age
HIA	Heritage Impact Assessment
PIA	Palaeontological Impact Assessment

INTRODUCTION

Umlando was appointed by Tongaat Hulett (Pty) Ltd to undertake a heritage survey of the proposed Sibaya Node 6 development. The development is located at eMdloti, along the inland dune system and just south of the Mdloti River (see fig.'s 1-4). A university will form part of the first phase for which the Basic Assessment is being applied. The remainder of Node 6 will be mixed use development and the framework plan for that is being finalised.

Development will consist of:

- deep excavations (1.5m+)
- pipelines
- roads
- buildings

The area has been under cultivation since the 1890s and initially formed part of Cotton Lands Farm. More recently it has been under sugar cane cultivation.

The heritage survey recorded twelve archaeological sites of which three require mitigation and four require re-assessment after the sugar cane has been removed. The palaeontology of the area falls under the highly to very highly sensitive category. The development will probably affect these layers during construction and will require some form of mitigation.

FIG. 1 GENERAL LOCATION OF THE STUDY AREA

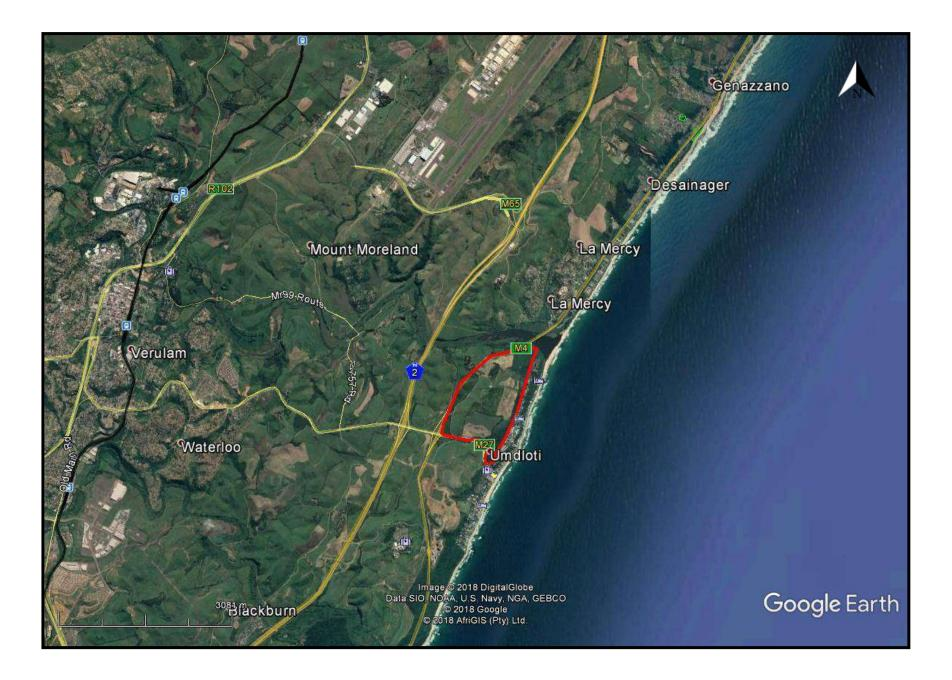


FIG. 2: AERIAL OVERVIEW OF THE STUDY AREA



FIG. 3: TOPOGRAPHICAL OVERVIEW OF THE STUDY AREA



FIG. 4: SCENIC VIEWS OF THE PIPELINE ROUTE



KWAZULU-NATAL HERITAGE ACT NO. 4 OF 2008

"General protection: Structures.—

- No structure which is, or which may reasonably be expected to be older than 60 years, may be demolished, altered or added to without the prior written approval of the Council having been obtained on written application to the Council.
- Where the Council does not grant approval, the Council must consider special protection in terms of sections 38, 39, 40, 41 and 43 of Chapter 9.
- The Council may, by notice in the Gazette, exempt—
- A defined geographical area; or
- defined categories of sites within a defined geographical area, from the provisions of subsection where the Council is satisfied that heritage resources falling in the defined geographical area or category have been identified and are adequately protected in terms of sections 38, 39, 40, 41 and 43 of Chapter 9.
- A notice referred to in subsection (2) may, by notice in the *Gazette*, be amended or withdrawn by the Council.

General protection: Graves of victims of conflict.—No person may damage, alter, exhume, or remove from its original position—

- the grave of a victim of conflict;
- a cemetery made up of such graves; or
- any part of a cemetery containing such graves, without the prior written approval of the Council having been obtained on written application to the Council.
- General protection: Traditional burial places.—
- No grave—
- not otherwise protected by this Act; and
- not located in a formal cemetery managed or administered by a local authority, may be damaged, altered, exhumed, removed from its original position, or otherwise disturbed without the prior written approval of the Council having been obtained on written application to the Council.

The Council may only issue written approval once the Council is satisfied that—

- the applicant has made a concerted effort to consult with communities and individuals who by tradition may have an interest in the grave; and
- the applicant and the relevant communities or individuals have reached agreement regarding the grave.

General protection: Battlefield sites, archaeological sites, rock art sites, palaeontological sites, historic fortifications, meteorite or meteorite impact sites.—

- No person may destroy, damage, excavate, alter, write or draw upon, or otherwise disturb any battlefield site, archaeological site, rock art site, palaeontological site, historic fortification, meteorite or meteorite impact site without the prior written approval of the Council having been obtained on written application to the Council.
- Upon discovery of archaeological or palaeontological material or a
 meteorite by any person, all activity or operations in the general vicinity of
 such material or meteorite must cease forthwith and a person who made
 the discovery must submit a written report to the Council without delay.
- The Council may, after consultation with an owner or controlling authority, by way of written notice served on the owner or controlling authority, prohibit any activity considered by the Council to be inappropriate within 50 metres of a rock art site.
- No person may exhume, remove from its original position or otherwise disturb, damage, destroy, own or collect any object or material associated with any battlefield site, archaeological site, rock art site, palaeontological site, historic fortification, meteorite or meteorite impact site without the prior written approval of the Council having been obtained on written application to the Council.
- No person may bring any equipment which assists in the detection of metals and archaeological and palaeontological objects and material, or excavation equipment onto any battlefield site, archaeological site, rock art site, palaeontological site, historic fortification, or meteorite impact site, or

- use similar detection or excavation equipment for the recovery of meteorites, without the prior written approval of the Council having been obtained on written application to the Council.
- The ownership of any object or material associated with any battlefield site, archaeological site, rock art site, palaeontological site, historic fortification, meteorite or meteorite impact site, on discovery, vest in the Provincial Government and the Council is regarded as the custodian on behalf of the Provincial Government." (KZN Heritage Act of 2008)

METHOD

The method for Heritage assessment consists of several steps.

The first step forms part of the desktop assessment. Here we would consult the database that has been collated by Umlando. These databases contains archaeological site locations and basic information from several provinces (information from Umlando surveys and some colleagues), most of the national and battlefields in Southern Africa and provincial monuments (http://www.vuvuzela.com/googleearth/monuments.html) and cemeteries southern Africa (information supplied by the Genealogical Society of Southern Africa). We use 1st and 2nd edition 1:50 000 topographical and 1937 aerial photographs where available, to assist in general location and dating of buildings and/or graves. The database is in Google Earth format and thus used as a quick reference when undertaking desktop studies. Where required we would consult with a local data recording centre, however these tend to be fragmented between different institutions and areas and thus difficult to access at times. We also consult with an historical architect, palaeontologist, and an historian where necessary.

The survey results will define the significance of each recorded site, as well as a management plan. All sites are grouped according to low, medium, and high

significance for the purpose of this report. Sites of low significance have no diagnostic artefacts or features. Sites of medium significance have diagnostic artefacts or features and these sites tend to be sampled. Sampling includes the collection of artefacts for future analysis. All diagnostic pottery, such as rims, lips, and decorated sherds are sampled, while bone, stone, and shell are mostly noted. Sampling usually occurs on most sites. Sites of high significance are excavated and/or extensively sampled. Those sites that are extensively sampled have high research potential, yet poor preservation of features.

Defining significance

Heritage sites vary according to significance and several different criteria relate to each type of site. However, there are several criteria that allow for a general significance rating of archaeological sites. These criteria are:

1. State of preservation of:

- 1.1. Organic remains:
- 1.1.1. Faunal
- 1.1.2. Botanical
- 1.2. Rock art
- 1.3. Walling
- 1.4. Presence of a cultural deposit
- 1.5. Features:
- 1.5.1. Ash Features
- 1.5.2. Graves
- 1.5.3. Middens
- 1.5.4. Cattle byres
- 1.5.5. Bedding and ash complexes

2. Spatial arrangements:

- 2.1. Internal housing arrangements
- 2.2. Intra-site settlement patterns
- 2.3. Inter-site settlement patterns

3. Features of the site:

- 3.1. Are there any unusual, unique or rare artefacts or images at the site?
- 3.2. Is it a type site?
- 3.3. Does the site have a very good example of a specific time period, feature, or artefact?

4. Research:

- 4.1. Providing information on current research projects
- 4.2. Salvaging information for potential future research projects

5. Inter- and intra-site variability

- 5.1. Can this particular site yield information regarding intra-site variability, i.e. spatial relationships between various features and artefacts?
- 5.2. Can this particular site yield information about a community's social relationships within itself, or between other communities?

6. Archaeological Experience:

6.1. The personal experience and expertise of the CRM practitioner should not be ignored. Experience can indicate sites that have potentially significant aspects, but need to be tested prior to any conclusions.

7. Educational:

- 7.1. Does the site have the potential to be used as an educational instrument?
- 7.2. Does the site have the potential to become a tourist attraction?
- 7.3. The educational value of a site can only be fully determined after initial test-pit excavations and/or full excavations.

8. Other Heritage Significance:

- 8.1. Palaeontological sites
- 8.2. Historical buildings
- 8.3. Battlefields and general Anglo-Zulu and Anglo-Boer sites
- 8.4. Graves and/or community cemeteries

- 8.5. Living Heritage Sites
- 8.6. Cultural Landscapes, that includes old trees, hills, mountains, rivers, etc related to cultural or historical experiences.

The more a site can fulfill the above criteria, the more significant it becomes. Test-pit excavations are used to test the full potential of an archaeological deposit. This occurs in Phase 2. These test-pit excavations may require further excavations if the site is of significance (Phase 3). Sites may also be mapped and/or have artefacts sampled as a form of mitigation. Sampling normally occurs when the artefacts may be good examples of their type, but are not in a primary archaeological context. Mapping records the spatial relationship between features and artefacts.

The above significance ratings allow one to grade the site according to SAHRA's grading scale. This is summarised in Table 1.

TABLE 1: SAHRA GRADINGS FOR HERITAGE SITES

SITE SIGNIFICANCE	FIELD RATING	GRADE	RECOMMENDED MITIGATION		
High	National	Grade 1	Site conservation / Site		
Significance	Significance	development			
High	Provincial	Grade 2	Site conservation / Site		
Significance	Significance		development		
High	Local	Grade 3A /			
Significance	Significance	3B			
High /	Generally		Site conservation or		
Medium	Protected A		mitigation prior to development		
Significance			/ destruction		
Medium	Generally		Site conservation or		
Significance	Protected B		mitigation / test excavation /		
			systematic sampling /		
			monitoring prior to or during		
			development / destruction		
Low	Generally		On-site sampling		
Significance	Protected C		monitoring or no archaeological		
			mitigation required prior to or		
			during development /		
			destruction		

RESULTS

DESKTOP STUDY

Colonial history of the general area

"Verulam inland from the Umdloti River some 26.8 km north of Durban was founded by a party of 400 Wesleyan Methodists who immigrated to Natal from Britain in 1850, and named after the Earl of Verulam, patron of the party and by 1860 had become the third largest town in the Colony.

Mount Moreland was also established at that time by Byrnes emigration agent John Moreland and named Mount Moreland in his honour. After the initial establishment of a church and other dwellings the land remained largely undeveloped due to the fact that cotton crops were unsuccessful. It was only in 1870 that Mt Moreland was established as a township.

In March 1850 the first 25 Mauritians arrived to work in the sugar mills followed, in the 1870s, by a more significant influx many of whom settled in the Verulam area bringing with them their expertise in sugar farming from Mauritius.

Amongst them was Hippolyte Lavoipierre who purchased an established sugar estate near the mouth of the Umdloti River known as Stonehenge. Unfortunately for the new owner the price of sugar dropped about 30 % into the late 1880's, outbreaks of horse and cattle sickness occurred as well as several years of drought. Some of the European

population in the Verulam area left during this difficult period to find opportunities elsewhere, but the Lavoipierres remained and would later play a role in the development of Umdloti.

The four large agricultural plots of the Cottonlands Scheme on Umdloti Beach, which had not been taken up by Bynre Settlers in 1850, were then consolidated into a single unit of 1,072 acres and sold to John Lake Crompton in 1864, Archibald Robertson in 1872 and to the property speculator Melidor Cheron in 1890. Umdloti remained undeveloped during this time.

Between 1888 and 1892 the businessman and mayor of Durban, William Arbuckle, who could be said to have been the founder of Umdhloti Beach, purchased the 1,072 acre plot from Cheron and several neighbouring ones which created a holding of 1,301 acres. He installed a manager on the farm, known as Bellamont Estate, and signed on indentured labour to establish several hundred acres under sugarcane. In 1895 Arbuckle sub-divided the northern three quarters of the land on the Umdloti beachfront into 16 five acre plots and a larger plot of 65 acres. He sold the first five-acre plots to Ada Dumat and Marguerite Michel in September 1895. The following year plots were sold to Morris Pollock (who bought four), Samuel Bacon (two) and Max Pinens. The remaining plots were slowly sold between 1898 and 1912 to R.M.K Chadwick, John William Moor, G Wilkinson, William Starr (two) and Edward G.A. Saunders. One five-acre plot was retained by the Arbuckles and sub-divided into four in 1921.

Early access to Umdloti Beach area was by road from Durban along the North Coast Road to Verulam then down a farm road to the coast along a dirt track in the mangroves on the south bank of the Umdloti Estuary.

The Lavoipierre heirs created a new road servitude to the beach through the middle of their Estate to make the beachfront lands which they owned more accessible and began selling beach plots for holiday cottages.

Formerly quite isolated Umdloti Beach began its development into a seaside resort, Hippolyte Lavoipierre's widow, Pauline, describing the change in 1927:

"Every Sunday... we go by car for a drive along our sea side which has become a fashionable beach since we had a road built in order to sell our lots. There is on Sunday a crowd of cars and bathers and under the large trees they set up small tables and chairs for tea. We leave this crowd behind and go further away and, having brought enough to read, breathe the sea air.

The old five-acre plots on the north beach were also beginning to be sub-divided by their owners and two small hotels were built on some of these sub-divisions during the 1930s....

Development of Umdloti was slow due to the fact that early residents were entirely dependent on rainwater stored from roof run-off into storage tanks. Later provision was made to capture spring water from the sweetwater stream which runs down the small valley into Umdloti near the Umdloti Traffic Circle.

There was also no public sewage-disposal scheme so conditions were primitive although electricity was later supplied by the Durban Corporation. The sale of new plots from the Bellamont Estate and the five-acre plots continued through the 1930s and 40s. The construction of holiday cottages seems to have started after 1919 and progressed slowly; the valuation role of 1948-49 indicates there were 50 dwellings, two hotels and one shop. 'Old-timers' will remember how humble some of these 'dwellings' were; true fisherman's cottages under

Milkwood trees, the last of which disappeared in the re-developments of the 1990s" (https://www.emdlotiuip.co.za/history/)

Archival Maps

The desktop study consisted of analysing various maps for evidence of prior habitation in the study area, as well as for previous archaeological surveys. The archaeological database indicates that there are archaeological sites in the general area (fig. 5). These sites include all types of Stone Age and Iron Age sites. No sites occur in the study area.

No national monuments, battlefields, or historical cemeteries are known to occur in the study area. There are several cemeteries outside of the study area.

As noted in the previous section, the area was first surveyed in as Cottonlands in 1862 (fig. 6), and then further subdivided into various plots. The 1937 aerial photograph shows the eMdloti area in the late 1930's (the time the above text mentions). On this photograph (fig. 7), one can see various buildings, presumably the two hotels, to the east of the study area. There are two area of interest inside the study area. The first occurs in the northeastern corner where a road ends by a cleared area with some houses. Parts of these houses occur in the study area. Second, there area several patches of open sand to the west of the coastal forest. Some of these are irregular shaped while a few are lineal in outline. These could be old camping grounds or middnes, or as the text notes" "humble...fisherman cottages". It is important to note that there are no buildings in the study area.

FIG. 5: LOCATION OF KNOWN HERITAGE SITES NEAR THE STUDY AREA



Fig. 6: SURVEYOR GENERAL MAP OF COTTONLANDS (1862)

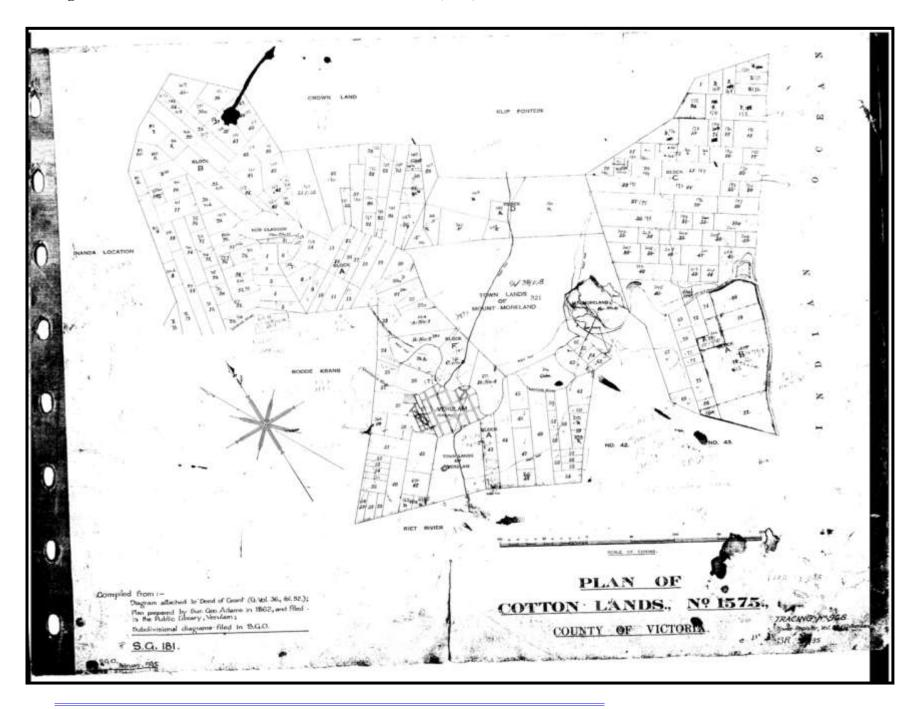
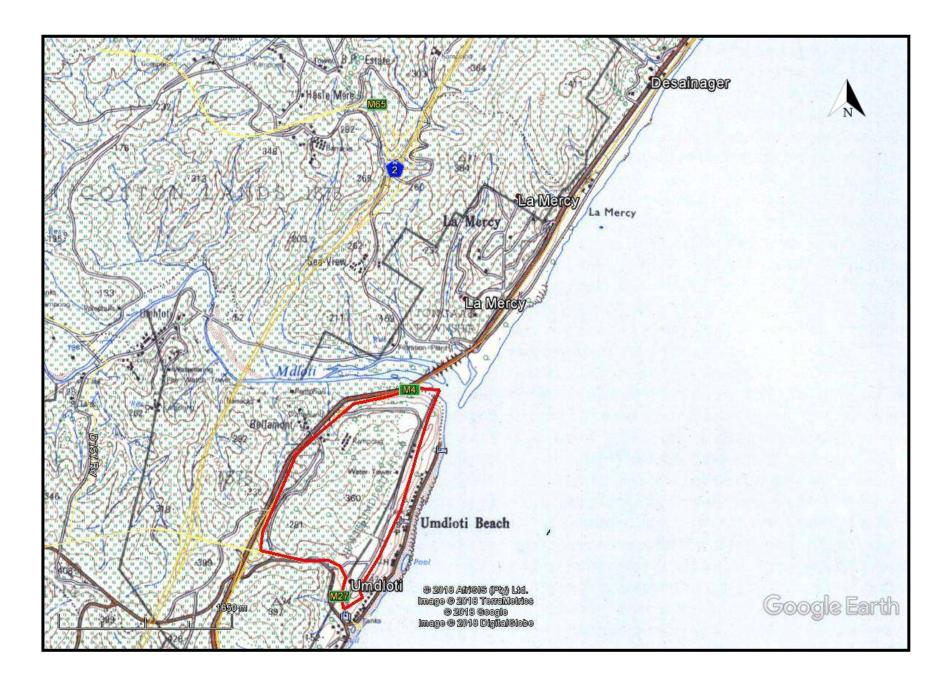


FIG. 7: STUDY AREA IN 1937



FIG. 8: STUDY AREA IN 1969



The 1969 1:50 000 topographical map indicates that several buildings have been erected since 1937, as well as a water tower. The map also shows that the open areas still occur, and the forest regrowth happened more recently.

PALAEONTOLOGICAL IMPACT ASSESSMENT

A desktop palaeontological impact assessment was undertaken by Dr Gideon Groenewald (Appendix A). The desktop notes:

"The development site... is underlain by Very Highly and Highly to Moderate sensitive rocks for Palaeontological Heritage.

No significant fossils are expected in any formation at this stage of the development and it is very important to note that a suitably qualified palaeontologist must visit all the sites indicated as Very Highly and Highly significant during the first month of excavations.

If excavation expose fossils, it will be very important that a suitably qualified Palaeontological Specialist be appointed to do a Phase 1 PIA and to develop a "Chance Find Protocol" document. The CFP document must then be included as part of the EMPr of this project, to record all unexpected fossils associated with the geological formations on site.

It is recommended that:

 The EAP and ECO must be informed of the fact that a Very High and High sensitivity for Palaeontological sensitivity is allocated to large parts of study area underlain by Vryheid Formation as well as a High sensitivity to the Berea Formation sediments, with a Moderate sensitivity to alluvium.

- No further mitigation for Palaeontological Heritage is recommended for this project before excavation of deeper than 1.5m is done.
- In areas where excavations will exceed 1,5m (see geotechnical reports) in the sections allocated a Very High, High and Moderate sensitivity, a suitably qualified palaeontologist must do a Phase 1 PIA and develop a "Chance Find Protocol" (CFP). This study must be done during the first month of the planned excavation.
- Recommendations contained in the resultant Phase 1 PIA and CFP must be approved by AMAFA and SAHRA for inclusion in the EMPr of the project.
- These recommendations must be included in the EMPr of this project."

The palaeosensitivity is shown in fig. 9.

FIG. 9: PALAEONTOLOGICAL SENSITIVITY MAP



COLOUR	SENSITIVITY	REQUIRED ACTION		
RED	VERY HIGH	field assessment and protocol for finds is required		
ORANGE/YELLOW	HIGH	desktop study is required and based on the outcome of the desktop study, a field assessment is likely		
GREEN	MODERATE	desktop study is required		
BLUE	LOW	no palaeontological studies are required however a protocol for finds is required		
GREY	INSIGNIFICANT/ZERO	no palaeontological studies are required		
WHITE/CLEAR	UNKNOWN	these areas will require a minimum of a desktop study. As more information comes to light, SAHRA will continue to populate the map.		

Sibaya Node 6 HIA v2 <u>Umlando</u> 23/09/2019

FIELD SURVEY

The field survey was undertaken in May 2018. Most of the sugar cane had not been cut and this resulted in general poor visibility. In one area eh sugar cane had been but, but not collected and thus it covered the floor. However, this was offset by tracks running along the larger hills and thus a good sample from some sites could be taken. Other sites will need to be resurveyed when the sugar cane has been cut and cleared. These are discussed per site below.

The location of the sites are given in Table 2 and Figure 10.

TABLE 2: LOCATION OF RECORDED SITES AND FEATURES:

Name	Latitude	Longitude	Description	Significance	Mitigation
2931CA 080	-29.659722222	31.117222222	MSA, LSA, EIA, LIA	High	Test-pit excavations
2931CA 081	-29.651944444	31.124166667	MSA, LSA, EIA, LIA	Re-assess	Pending
2931CA 082	-29.662500000	31.116666667	MSA, LSA, EIA, LIA	Re-assess	Pending
2931CA 084	-29.664444444	31.117500000	MSA, LSA, EIA, LIA	Re-assess	Pending
Buildings	-29.654381017	31.114836423	Post 1940 buildings	Low	None
Compound	-29.654693500	31.116891879	Post 1940 buildings	Low	None
UMDL01	-29.660517974	31.111907959	LIA	Low	None
UMDL02	-29.661681324	31.111358086	LIA	Re-assess	Pending
UMDL03	-29.660960035	31.114076022	LIA	Re-assess	Pending
UMDL04	-29.657778013	31.121485038	EIA,LIA,HP	High	Test-pit excavations
UMDL05	-29.657258047	31.111909839	LIA	Low	None
UMDL06	-29.656162988	31.112866011	LIA	Re-assess	Pending
UMDL07	-29.655273209	31.119761316	LIA	High	Test-pit excavations
UMDL08	-29.652905026	31.120145023	LIA	Low	None

FIG. 10: LOCATION OF RECORDED SITES



2931CA 080

The site is located on the main hill of the proposed development. The site was first recorded in 1934 (Schofield 1935, 1936) and then later by Galloway (1936) and Davies (1948 – Natal Museum Site record forms). The recordings are of several sites along the study area and not clearly demarcated, nonetheless I will retain the numbers on the KwaZulu-Natal Museum Database. The early recordings note that the site consists of the following:

- LSA
 - o Burin
 - Scrapers
 - Flakes
 - Bored stone
- MSA
 - Flakes
 - Cores
- EIA
 - Pottery (Mzonjani?)
- LIA
 - Pottery
 - Spearhead
- General
 - Shell middens

The current survey noted the EIA and LIA material but not the MSA and LSA artefacts. Since the sugar cane was very dense, I walked the tracks recording concentrations of artefacts, shell middens, bone, etc. (fig. 11). This allowed for a sense of artefact density and site extent to be determined. It is also an indicator of what could be found within the sugar cane.

The survey indicated that there is a high concentration of artefacts and features along this hill. Shell middens are located mostly on the edge of the site.

The middens represent the outer part of a house, but are also located in the main cattle byre. There is thus a large spatial component at this site. The artefacts include (fig. 12):

- Shell
 - Brown mussel
 - Limpets
 - Oyster
 - Key-hole limpets
 - o Whelk
- Pottery
 - Wide variety of thickness and colour
 - No decorated sherds observed
- Slag
- Stone
 - o Upper grinding stones
 - Lower grinding stones
- Bone
 - Large bovid
 - Small bovid
 - 1 possible human bone
- Possible human remains

•

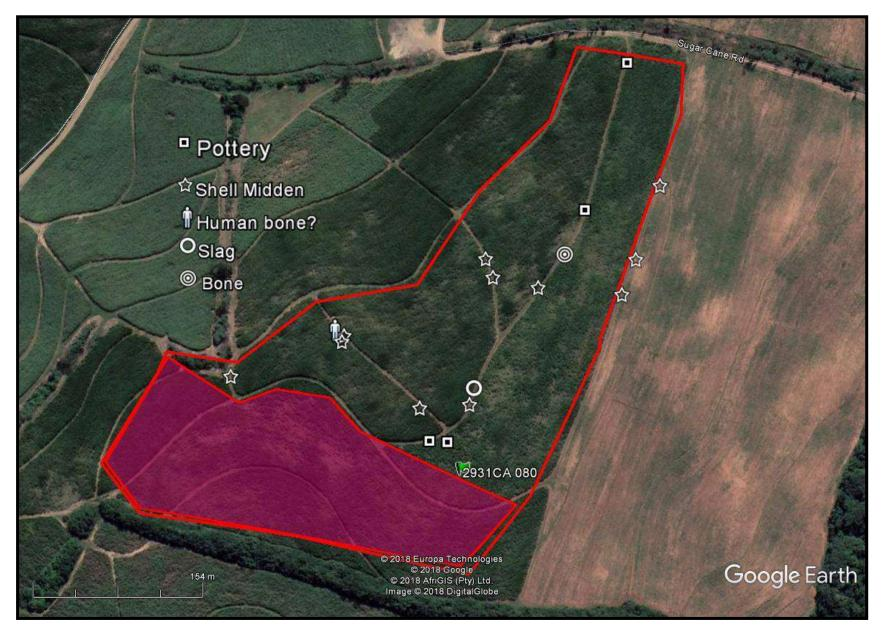
The organic remains were well preserved and it appears as if just the appear layers of the middens have been touched by sugar cane farming.

Significance: The size, spatial component and human bone make the site highly sensitive.

Mitigation: The site will require test-pit excavations to determine its full potential. Further excavations might be required thereafter.

SAHRA Rating: 3A

FIG. 11: LOCATION OF FEATURES AND ARTEFACT CONCENTRATIONS AT 2931CA 0801



¹ Shaded area was not surveyed

FIG. 12: ARTEFACTS FROM 2931CA 080









2931CA 081

The site is located in the northeastern part of the study area. The site was not surveyed due to the dense vegetation. The area was clear in 1937, and might have had some buildings. Oliver Davies recorded the site in 1960s (KZN Museum Database) and notes the site consists of:

- LSA
 - Duckbill scrapers
 - End scrapers
 - Thumb nail scrapers
 - Adze
 - General debitage
- LIA
 - Undecorated pottery shards
 - Possible spear head

Significance: The site will need to be re-assessed if the area will be developed.

Mitigation: Pending assessment

SAHRA Rating: Pending assessment

2931CA 082

The site is located along the southeastern part of the main hill. The site appears to be associated with 2931CA 080 recording and survey and the artefact description is the same. The site is probably an extension of the main site.

The survey could not fully assess this area as the sugarcane had been cut, but the area not cleared, resulting in very poor visibility (fig. 13). No artefacts noted from the previous surveys could be seen.

Significance: The site will need to be re-assessed if the area will be developed.

Mitigation: Pending assessment

SAHRA Rating: Pending assessment

FIG. 13: PARTIAL SUGARCANE COVERING AT OF 2931CA 082



2931CA 084

The site is located in the southeastern part of the study area. The site was

covered in dense coastal vegetation and could not be assessed. The site was

recorded by Schofield (ibid.) in 1935 and there appears to be 20 "sites" or

concentrations of artefacts on this hill. These include LSA and LIA shell middens.

MSA and LSA stone tools, and LIA pottery. There is, however, some confusion in

the database regarding this site and 2931CA 080, where later archaeologists

seem to think they are the same site with features along the hill.

Significance: The site will need to be re-assessed if the area will be

developed.

Mitigation: Pending assessment

SAHRA Rating: Pending assessment

UMDL01

The site is located on the western side of the development. The site is under

sugar cane making a full assessment difficult. The tracks along the sugar

indicated that the site is a small scatter of pottery and brown mussel. A single

otolith was found near the pottery (fig. 14). The site might be an extension of

UMDL02.

Significance: The site is of low significance.

Mitigation: No further mitigation is required

SAHRA Rating: 3C

Umlando Sibaya Node 6 HIA v2 23/09/2019

FIG. 14: POTTERY AND OTOLITH AT UMDL01²



² Arrow indicates otolith

The site is located along the spur and top of the hill. There is dense sugar cane across the site and it could not be assessed adequately. The main track up the hill was followed and several pottery shards and shell fragments were noted (fig. 15). The artefacts are spread along the length of the track indicating more of the site occurs within the sugar cane.

Significance: To be assessed once sugar cane is cleared.

Mitigation: Pending assessment, possible test-pit excavations

SAHRA Rating: Pending assessment

FIG. 15: POTTERY SHARDS AT UMDLO02



The site is located along the southern part of the hill where 2931CA 080 is located. There is an apparent gap between the two sites, and they have been kept separate for now. The site, as with 2931CA 082 was covered in cut sugar cane; however in this area there was a dense scatter of artefacts along the spur of the hill (fig. 16). The artefacts consist of pottery, marine shell, grinding stones and faunal remains.

Significance: To be assessed once sugar cane is cleared.

Mitigation: Pending assessment, possible test-pit excavations

SAHRA Rating: Pending assessment

FIG. 16: LOCATION OF UMDL03



The site is located on the eastern edge of the property, at the base of the hill near the water tower and coastal forest. The site is 50m x 20m in diameter and consists of several artefacts from various periods. There are several concentrations of recent historical artefacts in the area. These are (fig. 17):

- EIA
 - Ntshekane pottery
- LIA/HP
 - Pottery
 - Daga flooring?
- Colonial period (late 19th to early 20th century)
 - White glass beads
 - Ceramic beads for (probably) a Victorian water filter
 - Medicinal bottle (cobalt blue)
 - Generic bottle (opaque)
 - Beer bottle
 - Coral
 - Marine shell
 - Faunal remains


The site mainly dates to the late 19th to early 20th century and may be representative of the rudimentary houses mentioned in the above in the history of eMdloti. This would be a unique opportunity to salvage one of the early 'recreational houses' of eMdloti, or the rubbish dump from these houses.

Significance: The site is unique for its possible connection to early 'camp sites' at eMdloti. It is of high local significance.

Mitigation: Test pit excavations should occur at the site to determine its full potential.

SAHRA Rating: 3A

FIG. 17: ARTEFACTS AT UMDL04



The site is located on the western side of the development along a small spur of the hill. The site is an ephemeral scatter of pottery and upper grinding stones (fig. 18). The pottery is undecorated but probably dates to the LIA or HP.

Significance: The site is of low significance **Mitigation**: No further mitigation is required

SAHRA Rating: 3C

FIG. 18: ARTEFACTS FROM UMDL05



The site is located on the spur of the hill to the north of UML05. This spur is

much larger than UML05. Most of the site was covered with sugar cane and

could not be properly assessed. The site contains an extensive scatter of

artefacts noted at various places along the track. This suggests that the site is

about 150m x 80m in size.

The artefacts include (fig. 19):

Pottery

marine shell

grinding stones

LSA stone tools.

Significance: The site has the potential for spatial patterns and to be used as

a comparison for 2030CA 80 and UML007.

Mitigation: The site should be re-assessed when the sugar cane has been

cleared. It might require minimal test-pit excavations.

SAHRA Rating: Pending.

FIG. 19: SHELL MIDDEN AND POTTERY AT UMDL06



The site is located to the north of 2930CA 080 and is separated from it by a

~100m break in artefacts. The site extends for 250m x 220m and is on the

northern part of the hill. The site consists of several shell middens and scatters of

pottery, bone and grinding stones. Figure 19 shows the location of some of these

shell middens, while the general artefacts occur between the middens (fig. 20).

There is a spatial component to the site in terms of the various shell middens and

there is most probably an archaeological deposit.

Significance: The site is of high significance due to its size, deposit and

spatial component,

Mitigation: Test-pit excavations to determine the full significance of the site

SAHRA Rating: 3A

UMDL08

The site is located on the northernmost hill of the study area overlooking the

Mdloti River. The site is an ephemeral scatter of artefacts that include a lower

grinding stone, a few pottery shards and brown mussel (fig. 21)). There are the

remnants of a stone wall, or field clearance along the site in terms of small rocks

that have been aligned to form a row. This appears to follow a contour. It does

not feature on any of the maps and might be a recent feature.

Significance: The site is of low significance

Mitigation: No further mitigation is required

SAHRA Rating: 3C

Umlando Sibaya Node 6 HIA v2 23/09/2019

FIG. 20: LOCATION OF VARIOUS FEATURES AT UML007



FIG. 21: SURFACE OF A SHELL MIDDEN AT UML07



FIG. 22: VIEW OF UMDL08



BUILDINGS

Two sets of buildings were noted in the study area (fig.23). The buildings consist of a shed and smaller sheds for the equestrian centre (fig. 24) and then the remains of two houses from the 'compound' that has been recently demolished (fig. 25). The buildings do not appear on the 1937 photograph, but do occur on the 1969 topographical map. The buildings are thus recent in age and most likely do not fall under the 60 year protection clause.

Significance: The buildings are of low significance.

Mitigation: No further mitigation is required, however Amafa KZN might require some form of documentation regarding the age of the buildings. If the buildings predate 1958 then they might need to be assessed by a specialist.

SAHRA Rating: 3C

FIG. 23: LOCATION OF BUILDINGS AT SIBAYA NODE 6

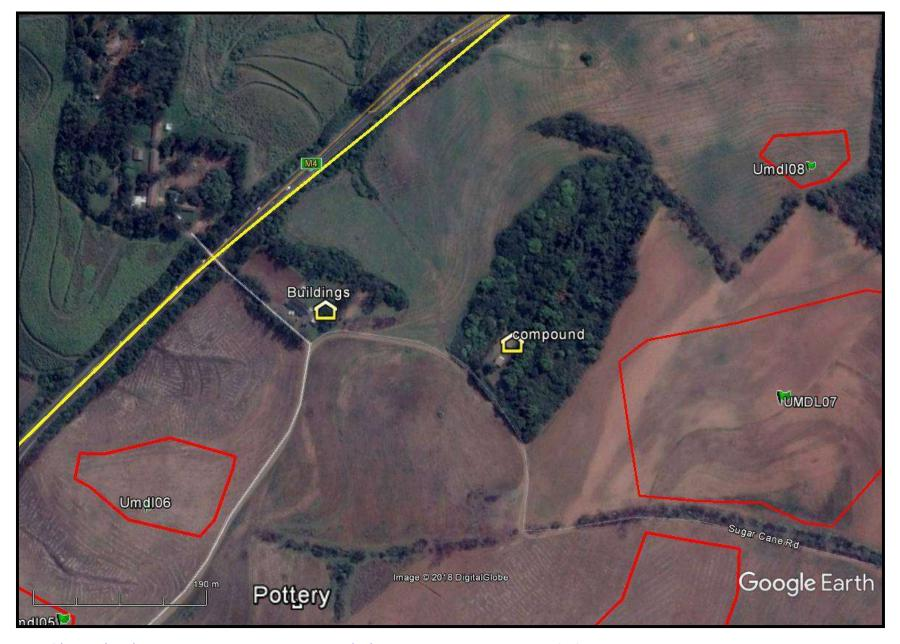


FIG. 24: BUILDINGS AT THE EQUESTRIAN CENTRE



FIG. 25: REMAINING HOUSES FROM THE 'COMPOUND'



MANAGEMENT PLAN

The proposed development appears to occur on an area of high archaeological sensitivity. The main hill consists of several sites and/or features that have been gradually exposed by sugar cane farming. My experience is that the farming activity does not destroy the sites, but tends to effect the upper 5cm of the deposit. Thus while the shell middens may appear to be ephemeral scatters of shell, a complete midden exists approximately 20cm below the surface. The main sites represent LIA settlements that would include houses, cattle byres, rubbish dumps and human remains. These thus require some form of mitigation.

I tend to use test-pit excavations to determine the full extent and significance of the site. This involves gridding the site and excavating various squares within this grid. The number of squares varies according to the size of the site but they would concentrate on shell middens and other features or concentrations of artefacts. If the excavations yield well preserved features and material, then further excavations might be required and/or intensive monitoring during the construction phase. The latter will be specifically for human remains that might be missed during excavations. The aim of the excavations is to obtain a representative sample of the site before it is removed.

Some of the sites could not be fully assessed due to the dense sugar cane. These will need to be re-assessed at a later stage when the area has been cleared of sugar cane. If any of these sites require further mitigation it would then be in lines with test-pit excavations and/or monitoring.

All excavations deeper than 1.5m will require a qualified palaeontologist to insect the trenches. This could be a once off inspection or one at regular intervals.

All sites will require a permit from Amafa KZN to be destroyed or partially damaged if they are affected by the proposed development. The archaeologist undertaking the mitigation requires a separate permit.

CONCLUSION

Umlando undertook a heritage survey of the proposed Sibaya Node 6 development. The development is for a proposed university and a mixed node development. The area was first surveyed by Schofield in the 1930s where several sites, or features, were noted. Later Davies, in the 1960s, tried to consolidate their notes and findings, and concluded with four sites within the

study area. Since then some of the sites have been overgrown by reforestation, while the others are now under sugar cane.

The heritage survey recorded eleven archaeological sites. Eight of these occur on the main hill and could be part of the same site, or different sites through time. The main hill is of high archaeological sensitivity and several test-pit excavations will be required before construction begins. On-site monitoring will be required for these sites as well, in case human remains are exposed during construction.

One small site, UMDL04 is unique in that it could be representative of early holiday makers at eMdloti.

The entire development is located on high sensitive palaeontological formations... Any excavations deeper than 1.5m will require a qualified palaeontologist to inspect the excavations.

A permit to destroy/damage archaeological and palaeontological sites will be required before development begins. This is a legal requirement.

REFERENCES

117B_053_54265 2931CA Stanger 1969, 2002

Natal Museum Site Record Database SAHRIS Database Umlando Database

Schofield, J.F. 1936. An hitherto undescribed Pebble Industry of the Later Stone Age from the Natal coast. Annals of Durban Museum 3: 82.

Schofield, J.F. 1935. Natal Coastal pottery from the Durban district: a preliminary survey. South African Journal of Science 32: 508., fig 1: 31, 36.

Galloway, A. 1936. Transactions of the Royal Society of South Africa. 23: 277.

EXPERIENCE OF THE HERITAGE CONSULTANT

Gavin Anderson has a M. Phil (in archaeology and social psychology) degree from the University of Cape Town. Gavin has been working as a professional archaeologist and heritage impact assessor since 1995. He joined the Association of Professional Archaeologists of Southern Africa in 1998 when it was formed. Gavin is rated as a Principle Investigator with expertise status in Rock Art, Stone Age and Iron Age studies. In addition to this, he was worked on both West and East Coast shell middens, Anglo-Boer War sites, and Historical Period sites.

DECLARATION OF INDEPENDENCE

I, Gavin Anderson, declare that I am an independent specialist consultant and have no financial, personal or other interest in the proposed development, nor the developers or any of their subsidiaries, apart from fair remuneration for work performed in the delivery of heritage assessment services. There are no circumstances that compromise the objectivity of my performing such work.

Gavin Anderson Archaeologist/Heritage Impact Assessor

APPENDIX A PALAEONTOLOGICAL IMPACT ASSESSMENT

DESKTOP PALAEONTOLOGICAL ASSESSMENT AND FOR THE PROPOSED SIBAYA NODE 6 DEVELOPMENT IN THE ITHEKWINI METROLPOLITAN MUNICIPALITY IN THE KWAZULUNATAL PROVINCE.

FOR

Umlando

DATE: 6 June 2018

By

Gideon Groenewald
Cell: 078 713 6377

EXECUTIVE SUMMARY

Gideon Groenewald was appointed to undertake a Desktop Palaeontological Assessment Survey for the proposed Sibaya Node 6 Development in the iThekwini Metrolpolitan Municipality in the Kwazulu-Natal Province.

The development is a mixed residential and advanced urban development that includes a proposed new University Complex that will include several story buildings with extensive excavations for foundations.

This Palaeontological Assessment forms part of the Heritage Impact Assessment (HIA) and complies with the requirements of the South African National Heritage Resource Act No 25 of 1999 (revised 2017) as well as the KwaZulu-Natal Heritage Act No 4 of 2008. In accordance with Section 38 of the National Resources Act No 25 of 1999 (Heritage Resources Management), a HIA is required to assess any potential impacts to palaeontological heritage within the development footprint.

The development site applicable to the application for the proposed Sibaya Node 6 Development in the iThekwini Metrolpolitan Municipality in the Kwazulu-Natal Province is underlain by Very Highly and Highly to Moderate sensitive rocks for Palaeontological Heritage.

No significant fossils are expected in any formation at this stage of the development and it is very important to note that a suitably qualified palaeontologist must visit all the sites indicated as Very Highly and Highly significant during the first month of excavations.

If excavation expose fossils, it will be very important that a suitably qualified Palaeontological Specialist be appointed to do a Phase 1 PIA and to develop a "Chance Find Protocol" document. The CFP document must then be included as part of the EMPr of this project, to record all unexpected fossils associated with the geological formations on site.

It is recommended that:

The EAP and ECO must be informed of the fact that a Very High and High sensitivity for Palaeontological sensitivity is allocated to large parts of study area underlain by Vryheid Formation as well as a High

- sensitivity to the Berea Formation sediments, with a Moderate sensitivity to alluvium.
- No further mitigation for Palaeontological Heritage is recommended for this project before excavation of deeper than 1.5m is done.
- In areas where excavations will exceed 1,5m (see geotechnical reports) in the sections allocated a Very High, High and Moderate sensitivity, a suitably qualified palaeontologist must do a Phase 1 PIA and develop a "Chance Find Protocol" (CFP). This study must be done during the first month of the planned excavation.
- Recommendations contained in the resultant Phase 1 PIA and CFP must be approved by AMAFA and SAHRA for inclusion in the EMPr of the project.

These recommendations must be included in the EMPr of this project.

TABLE OF CONTENT

EXECUTIVE SUMMARY	58
TABLE OF CONTENT	60
INTRODUCTION	
Legal Requirements	61
Aims and Methodology	61
Scope and Limitations of the Desktop Study	
Locality and Proposed Development	
<u>GEOLOGY</u>	
Karoo Supergroup	
Ecca Group	68
Maputuland Group	68
Alluvium	68
PALAEONTOLOGY	68
Karoo Supergroup	68
Ecca Group	
The Vryheid Formation (Pv)	68
The Maputuland Group	
Berea Formation	
Alluvium	
PALAEONTOLOGICAL IMPACT AND MITIGATION	
CONCLUSION	
REFERENCES	73
QUALIFICATIONS AND EXPERIENCE OF THE AUTHOR	74
DECLARATION OF INDEPENDENCE	
TABLE OF FIGURES	
Figure 1 Locality of the Sibaya Node 6 Development site	67
Figure 2 The study site is ubderlain by rocks of the Vryheid Forma	
well as deep sandy substrate of the Berea Formation (Qb) a	
Figure 2. Polescontological constituity of the Siboya Node 6 Dayal	
Figure 3 Palaeontological sensitivity of the Sibaya Node 6 Devel	
For colour coding see Table 1	70
LIST OF TABLES	
LIST OF TABLES	
Table 1 Palaeontological sensitivity analysis outcome classification	63

INTRODUCTION

Gideon Groenewald was appointed to undertake a Desktop Palaeontological Assessment Survey for the proposed Sibaya Node 6 Development in the iThekwini Metrolpolitan Municipality in the Kwazulu-Natal Province.

The development is a mixed residential and advanced urban development that includes a proposed new University Complex that will include several story buildings with extensive excavations for foundations.

Legal Requirements

This Palaeontological Assessment forms part of the Heritage Impact Assessment (HIA) and complies with the requirements of the South African National Heritage Resource Act No 25 of 1999 (revised 2017) as well as the KwaZulu-Natal Heritage Act No 4 of 2008. In accordance with Section 38 of the National Resources Act No 25 of 1999 (Heritage Resources Management), a HIA is required to assess any potential impacts to palaeontological heritage within the development footprint.

Categories of heritage resources recognised as part of the National Estate in Section 3 of the Heritage Resources Act, and which therefore fall under its protection, include:

geological sites of scientific or cultural importance;

objects recovered from the soil or waters of South Africa, including archaeological and palaeontological objects and material, meteorites and rare geological specimens; and

objects with the potential to yield information that will contribute to an understanding of South Africa's natural or cultural heritage.

Aims and Methodology

A Desktop investigation is often the only opportunity to record the fossil heritage within the development footprint. These records are very important to understand the past and form an important part of South Africa's National Estate.

Following the "SAHRA APM Guidelines: Minimum Standards for the Archaeological & Palaeontological Components of Impact Assessment Reports" the aims of the palaeontological impact assessment are:

 to identifying exposed and subsurface rock formations that are considered to be palaeontologically significant;

- to assessing the level of palaeontological significance of these formations;
- to comment on the impact of the development on these exposed and/or potential fossil resources and
- to make recommendations as to how the developer should conserve or mitigate damage to these resources.

Prior to a field investigation, a preliminary assessment (desktop study) of the topography and geology of the study area is made, using appropriate 1:250 000 geological information (2930 Durban) in conjunction with Google Earth. Potential fossiliferous rock units (groups, formations etc) are identified within the study area and the known fossil heritage within each rock unit is inventoried from the published scientific literature, previous palaeontological impact studies in the same region and the author's field experience.

Priority palaeontological areas are identified within the development footprint to focus the field investigator's time and resources. The aim of the desktop survey is to document any exposed fossil material and to assess the palaeontological potential of the region in terms of the type and extent of rock outcrop in the area.

The likely impact of the proposed development on local fossil heritage is determined on the basis of the palaeontological sensitivity of the rock units concerned and the nature and scale of the development itself, most notably the minimal extent of fresh bedrock excavation envisaged. The different sensitivity classes used are explained in Table 1 below.

Page 63 of 74

Table 1 Palaeontological sensitivity analysis outcome classification

PALAEONTOLOGICAL SIGNIFICANCE/VULNERABILITY OF ROCK UNITS

The following colour scheme is proposed for the indication of palaeontological sensitivity classes. This classification of sensitivity is adapted from that of Almond et al (2008) and Groenewald et al., (2014)

RED

Very High Palaeontological sensitivity/vulnerability. Development will most likely have a very significant impact on the Palaeontological Heritage of the region. Very high possibility that significant fossil assemblages will be present in all outcrops of the unit. Appointment of professional palaeontologist, desktop survey, phase I Palaeontological Impact Assessment (PIA) (field survey and recording of fossils) and phase II PIA (rescue of fossils during construction) as well as application for collection and destruction permit compulsory.

ORANGE

High Palaeontological sensitivity/vulnerability. High possibility that significant fossil assemblages will be present in most of the outcrop areas of the unit. Fossils most likely to occur in associated sediments or underlying units, for example in the areas underlain by Transvaal Supergroup dolomite where Cenozoic cave deposits are likely to occur. Appointment of professional palaeontologist, desktop survey and phase I Palaeontological Impact Assessment (field survey and collection of fossils) compulsory. Early application for collection permit recommended. Highly likely that a Phase II PIA will be applicable during the construction phase of projects.

GREEN

Moderate Palaeontological sensitivity/vulnerability. High possibility that fossils will be present in the outcrop areas of the unit or in associated sediments that underlie the unit. For example areas underlain by the Gordonia Formation or undifferentiated soils and alluvium. Fossils described in the literature are visible with the naked eye and development can have a significant impact on the Palaeontological Heritage of the area. Recording of fossils will contribute significantly to the present knowledge of the development of life in the geological record of the region. Appointment of a

professional palaeontologist, desktop survey and phase I PIA (ground proofing of desktop survey) compulsory.

BLUE

Low Palaeontological sensitivity/vulnerability. possibility that fossils that are described in the literature will be visible to the naked eye or be recognized as fossils by untrained persons. Fossils of for example small domal Stromatolites as well as micro-bacteria are associated with these rock units. Fossils of micro-bacteria are extremely important for our understanding of the development of Life, but are only visible under large magnification. Recording of the fossils will contribute significantly to the present knowledge and understanding of the development of Life in the region. Where geological units are allocated a blue colour of significance, and the geological unit is surrounded by highly significant geological units (red or orange coloured units), a palaeontologist must be appointed to do a desktop survey and to make professional recommendations on the impact of development on significant palaeontological finds that might occur in the unit that is allocated a blue colour. An example of this scenario will be where the scale of mapping on the 1:250 000 scale maps excludes small outcrops of highly significant sedimentary rock units occurring in dolerite sill outcrops. Collection of a representative sample of potential fossiliferous material recommended. At least a Desktop Survey and "Chance Find Protocol" is compulsory. The Chance Find Protocol must be included in the EMPr for the project.

low possibility that significant fossils will be present in the bedrock of these geological units. The rock units are associated with intrusive igneous activities and no life would have been possible during implacement of the rocks. It is however essential to note that the geological units mapped out on the geological maps are invariably overlain by Cenozoic aged sediments that might contain significant fossil assemblages and archaeological material. Examples of significant finds occur in areas underlain by granite, just to the west of Hoedspruit in the Limpopo Province, where significant assemblages of fossils and clay-pot fragments are associated with large termite mounds. Where geological units are allocated a grey colour of significance, and the geological unit is surrounded by very high and highly significant geological units (red or orange coloured units), a palaeontologist must be appointed to do a desktop survey and to make professional recommendations on the impact of development on significant palaeontological finds that might occur in the unit that is allocated a grey colour. An example of this scenario will be where the scale of mapping on the 1:250 000 scale maps excludes small outcrops of highly significant sedimentary rock units occurring in dolerite sill outcrops. It is important that the report should also refer to archaeological reports and possible descriptions palaeontological finds in Cenozoic aged surface deposits. At least a Desktop Survey and "Chance Find Protocol"

document is compulsory. The Chance Find Protocol must

Very Low Palaeontological sensitivity/vulnerability. Very

GREY

When rock units of Moderate to Very High Palaeontological sensitivity are present within the development footprint, palaeontological mitigation measures must be incorporated into the Environmental Management Plan. A suitably qualified Palaeontologist must clear all projects falling on Low to Very Low Palaeontological sensitive geology.

be included in the EMPr of the project.

Scope and Limitations of the Desktop Study

The study will include: i) an analysis of the area's stratigraphy, age and depositional setting of fossil-bearing units; ii) a review of all relevant

palaeontological and geological literature, including geological maps, and previous palaeontological impact reports; iii) data on the proposed development provided by the developer (e.g. location of footprint, depth and volume of bedrock excavation envisaged) and iv) where feasible, location and examination of any fossil collections from the study area (e.g. museums).

The key assumption for this scoping study is that the existing geological maps and datasets used to assess site sensitivity are correct and reliable. However, the geological maps used were not intended for fine scale planning work and are largely based on aerial photographs alone, without ground-truthing. There is also an inadequate database for fossil heritage for much of the RSA, due to the small number of professional palaeontologists carrying out fieldwork in RSA and the Kingdom of Lesotho. Most development study areas have never been surveyed by a palaeontologist.

These factors may have a major influence on the assessment of the fossil heritage significance of a given development and without supporting field assessments may lead to either:

- an underestimation of the palaeontological significance of a given study area due to ignorance of significant recorded or unrecorded fossils preserved there, or
- an overestimation of the palaeontological sensitivity of a study area, for example when originally rich fossil assemblages inferred from geological maps have in fact been destroyed by weathering, or are buried beneath a thick mantle of unfossiliferous "drift" (soil, alluvium etc.).

Locality and Proposed Development

The proposed proposed Sibaya Node 6 Development in the iThekwini Metrolpolitan Municipality in the Kwazulu-Natal Province is situated west of Umdloti to the north of Durban.

The development falls in peri-urban undisturbed terrain underlain by sandy and clayey soils of mainly weathered rocks of the Karoo Supergroup and Quaternary aged rocks of the Maputuland Group (Figure 1).



Figure 1 Locality of the Sibaya Node 6 Development site

GEOLOGY

The site of the development falls on very deep sand and clay from either weathered rocks of Permian aged mudstone, shale and sandstone of the Vryheid Formation, Ecca Group, Karoo Supergroup as well as deep sand of the Berea Formation of the Maputuland Group (Figure 2) (Johnson et al, 2009; Groenewald, 2012). The project spans a simple geology and but is dominated by very large areas that are disturbed by agriculture.

Figure 2 The study site is ubderlain by rocks of the Vryheid Formation (Pv) as well as deep sandy substrate of the Berea Formation (Qb) and alluvium



Karoo Supergroup

Ecca Group

Vryheid Formation (Pv)

The Permian aged Vryheid Formation is a dominantly coarse-grained sandstone with interbedded dark coloured shales and coal beds. The Formation is interpreted as a near-shore sandbar and in some cases deltaic deposit into the ancient Ecca sea that existed in this part of Gondwanaland (Johnson et al, 2009).

Maputuland Group

Berea Formation

The Quaternary aged Berea Formation comprises dune sand and palaeosols that represent local wind-blown deposits of Cenozoic age in this part of KwaZulu-Natal (Johnson et al, 2009; Groenewald 2012). The field inspection confirmed the presence of the Berea Formation (also referred to as the "Red Berea Sand") on site and very little true alluvial material is present on site. Most of the area is highly disturbed by agricultural activity and formal peri-urban development.

Alluvium

The river valleys in the northern part of the development is underlain by recent alluvium.

PALAEONTOLOGY

Karoo Supergroup

Ecca Group

The Vryheid Formation (Pv)

The Vryheid Formation is well-known for the occurrence of coal beds that resulted from the accumulation of plant material over long periods of time. Plant fossils described by Bamford (2011) from the Vryheid Formation are;

Azaniodendron fertile, Cyclodendron leslii, Sphenophyllum hammanskraalensis, Annularia sp., Raniganjia sp., Asterotheca spp., Liknopetalon enigmata, Glossopteris > 20 species, Hirsutum 4 spp., Scutum 4 spp., Ottokaria 3 spp., Estcourtia sp., Arberia 4 spp., Lidgetonnia sp., Noeggerathiopsis sp. and Podocarpidites sp.

According to Bamford (2011) "Little data have been published on these potentially fossiliferous deposits. Around the coalmines there is most likely to be good material and yet in other areas the exposures may be too poor to be of interest. When they do occur fossil plants are usually abundant and it would not be feasible to preserve and maintain all the sites, however, in the interests of heritage and science such sites should be well recorded, sampled and the fossils kept in a suitable institution.

Although no vertebrate fossils have been recorded from the Vryheid Formation, invertebrate trace fossils have been described in some detail by Mason and Christie (1985). It should be noted, however, that the aquatic reptile, *Mesosaurus*, which is the earliest known reptile from the Karoo Basin, as well as fish (*Palaeoniscus capensis*), have been recorded in equivalent-aged strata in the Whitehill Formation in the southern part of the basin (MacRae, 1999; Modesto, 2006). Indications are that the Whitehill Formation in the main basin might be correlated with the mid-Vryheid Formation. If this assumption proves correct, there is a possibility that Mesosaurus could be found in the Vryheid Formation (Catuneanu et al 2005).

The late Carboniferous to early Jurassic Karoo Supergroup of South Africa includes economically important coal deposits within the Vryheid Formation of Natal. The Karoo sediments are almost entirely lacking in body fossils but ichnofossils (trace fossils) are locally abundant. Modern sedimentological and ichnofaunal studies suggest that the north-eastern part of the Karoo basin was marine. In KwaZulu-Natal a shallow basin margin accommodated a prograding fluviodeltaic complex forming a broad sandy platform on which coal-bearing sediments were deposited. Ichnofossils include U-burrows (formerly *Corophioides*) which are assigned to ichnogenus *Diplocraterion* (Mason and Christie, 1985).

The Maputuland Group

Berea Formation

The Bluff Formation contains very little fossil heritage. Fossils are restricted to fossil wood and casts of root structures. Any new fossil discovery will contribute significantly to the Palaeontological Heritage of South Africa.

Alluvium

No fossils have up to date been recorded from the alluvium in this region of the KwaZulu-Natal Province.

PALAEONTOLOGICAL IMPACT AND MITIGATION

The predicted palaeontological impact of the development is based on the initial mapping assessment and literature reviews as well as information gathered during the desktop investigation. The desktop investigation confirms that the study area is underlain by relatively deep (>2m) clay soil associated with the large range of geological formations from Permian aged highly fossilliferous rocks to most recent Quaternary sands of the Maputuland Group with varying degrees of sensitivity for Palaeontological sensitivity (Figure 3).



Figure 3 Palaeontological sensitivity of the Sibaya Node 6 Development site. For colour coding see Table 1

The areas underlain by Very Highly sensitive rocks for Palaeontological Heritage underlies the most north-western part of the development (Figure 3). The rest of the study area is underlain by Highly sensitive sands of the Berea Formation (Figure 3). The most northwestern corner is underlain by deep alluvial sand with a Moderate sensitivity for Palaeontological Heritage.

The fact that the development entails low impact excavation for the installation of pipelines and local excavation that will exceed 1,5m, parts of the development will result in deep (>1.5m) excavations into the sandy soil, for trenching for infrastructure.

It is not recommended that a phase 1 PIA be done **before** excavation exposed significant trenching deeper than 1,5m. It is important that the ECO reports any suspicious looking material for inspection by a suitably qualified HIA and/or PIA specialist.

No further mitigation for Palaeontological Heritage is recommended at this stage for this project. It is however recommended that a suitably qualified Palaeontologist be appointed to do a Phase 1 PIA during the time of excavation into the subsoils and rocks on site. The ECO must be very vigilant and the appointed Palaeontologist must be on site at least **once a month during large scale excavations** into any of the formations on site.

If any fossils are unexpectedly recorded during excavations of more than 1.5m depth, and specifically in sections allocated a red Very Highly sensitive and orange Highly sensitive geological (Figure 3) the palaeontologist must prepare a "Chance Find Protocol" (CFP) within the first week of exposure of these rocks in the entire study area. This CFP report must be included into the EMPr of the project and upgraded continuously during the construction phase where excavations of deeper than 1,5m are planned for this project.

CONCLUSION

The development site applicable to the application for the proposed Sibaya Node 6 Development in the iThekwini Metrolpolitan Municipality in the Kwazulu-Natal Province is underlain by Very Highly and Highly to Moderate sensitive rocks for Palaeontological Heritage.

No significant fossils are expected in any formation at this stage of the development and it is very important to note that a suitably qualified palaeontologist must visit all the sites indicated as Very Highly and Highly significant during the first month of excavations.

If excavation expose fossils, it will be very important that a suitably qualified Palaeontological Specialist be appointed to do a Phase 1 PIA and to develop a "Chance Find Protocol" document. The CFP document must then be included as part of the EMPr of this project, to record all unexpected fossils associated with the geological formations on site.

It is recommended that:

- The EAP and ECO must be informed of the fact that a Very High and High sensitivity for Palaeontological sensitivity is allocated to large parts of study area underlain by Vryheid Formation as well as a High sensitivity to the Berea Formation sediments, with a Moderate sensitivity to alluvium.
- No further mitigation for Palaeontological Heritage is recommended for this project **before excavation of deeper than 1.5m is done**.
- In areas where excavations will exceed 1,5m (see geotechnical reports) in the sections allocated a Very High, High and Moderate sensitivity, a suitably qualified palaeontologist must do a Phase 1 PIA and develop a "Chance Find Protocol" (CFP). This study must be done during the first month of the planned excavation.
- Recommendations contained in the resultant Phase 1 PIA and CFP must be approved by AMAFA and SAHRA for inclusion in the EMPr of the project.

These recommendations must be included in the EMPr of this project.

REFERENCES

Almond J.E. and Pether J. 2008. Palaeontological Heritage of the Western Cape. Internal Report Heritage Western Cape.

Almond J.E., De Klerk B. and Gess R., 2009. Palaeontological Heritage of the Eastern Cape. Internal Report, SAHRA.

Bordy, E.M. and Prevec, R. 2008.Sedimentology, palaeontology and palaeo-environments of the Middle (?) to Upper Permian Emakwezini Formation (Karoo Supergroup, South Africa). South African Journal of Geology 111(4): 429-458.

Groenewald GH., 2012. Palaeontological Technical Report for Kwazulu-Natal. Internal Report, AMAFA.

Groenewald G.H., Groenewald D.P. and Groenewald S.M., 2014. Palaeontological Heritage of the Free State, Gauteng, Limpopo, Mpumalanga and North West Provinces. Internal Palaeotechnical Reports, SAHRA.

Johnson MR, **Anhaeusser CR** and **Thomas RJ** (Eds). 2009. The Geology of South Africa. GSSA, Council for Geoscience, Pretoria.

Linstrom W. 1987 Die Geologie van die gebied Durban.. Explanation Sheet 2930 (1:250 000). Geological Survey of South. Africa.

MacRae C. 1999. Life Etched in Stone. Geological Society of South Africa, Linden, South Africa.

McCarthy T and Rubidge BS. 2005. Earth and Life. 333pp. Struik Publishers, Cape Town.

QUALIFICATIONS AND EXPERIENCE OF THE AUTHOR

Dr Gideon Groenewald has a PhD in Geology from the University of Port Elizabeth (Nelson Mandela Metropolitan University) (1996) and the National Diploma in Nature Conservation from Technicon RSA (the University of South Africa) (1989). He specialises in research on South African Permian and Triassic sedimentology and macrofossils with an interest in biostratigraphy, and palaeoecological aspects. He has extensive experience in the locating of fossil material in the Karoo Supergroup and has more than 20 years of experience in locating, collecting and curating fossils, including exploration field trips in search of new localities in the southern, western, eastern and north-eastern parts of the country. His publication record includes multiple articles in internationally recognized journals. Dr Groenewald is accredited by the Palaeontological Society of Southern Africa (society member for 25 years).

DECLARATION OF INDEPENDENCE

I, Gideon Groenewald, declare that I am an independent specialist consultant and have no financial, personal or other interest in the proposed development, nor the developers or any of their subsidiaries, apart from fair remuneration for work performed in the delivery of palaeontological heritage assessment services. There are no circumstances that compromise the objectivity of my performing such work.

Dr Gideon Groenewald Geologist

Umlando Sibaya Node 6 HIA v2 23/09/2019